EXECUTIVE SUMMARY

FOR OBTAINING

Environmental Clearance under EIA Notification – 2006 Schedule Sl. No. 1 (a) (i): Mining Project

"B1" CATEGORY (Cluster) – MINOR MINERAL – CLUSTER –

PATTA LAND - EXISTING QUARRY

THIRU. S. A. RAMACHANDRAN ROUGH STONE AND GRAVEL QUARRY

Cluster Extent – 12.45.0Ha Project Proponent Thiru. S. A. Ramachandran

S/o. Arumugam, Earanthottam, Chengadurai, Sulur Taluk, Coimbatore District – 641 401

PROJECT LOCATION

S.F.Nos. 220/1A, 220/1C & 223/2F Ichipatti Village, Palladam Taluk, Tiruppur District

Extent: 3.21.5Ha

PROPOSED PRODUCTION

Reserves: 2,57,985m³ of Rough Stone, 4,611m³ of Weathered Rock & 3,584m³ of Gravel

Peak Production = $53,850m^3$ of Rough Stone

Proposed Depth = 45m bgl

ToR obtained vide

Lr No. SEIAA-TN/F.No.9652/SEAC/1(a)ToR-1648/2023 Dated:09.01.2024

GEMS

Environmental Consultant GEO EXPLORATION AND MINING SOLUTIONS

> Old No. 260-B, New No. 17, Advaitha Ashram Road, Alagapuram, Salem – 636 004, Tamil Nadu, India

Accredited for sector 1 Cat 'A', sector 31 & 38 Cat 'B' Certificate No : NABET/EIA/2225/RA 0276 Phone: 0427-2431989,

Phone: 0427-2431989, Email: infogeoexploration@gmail.com **Web: www.gemssalem.com** Laboratory EHS 360 LABS PRIVATE LIMITED,

10/2 Ground floor, 50th street, 7th Avenue, Ashok Nagar, Chennai – 600 083.

Baseline Monitoring Period

MARCH – MAY 2024

JUNE 2024

* Calculated as per MoEF & CC Notification – S.O. 2269(E) Dated: 01.07.2016

1. INTRODUCTION

The project proponent Thiru. S. A. Ramachandran applied for Rough stone and Gravel quarry over an extent of 3.21.5Ha in S.F.Nos. 220/1A, 220/1C & 223/2F of Ichipatti Village, Palladam Taluk, Tiruppur District.

- Proponent applied for Rough stone and Gravel quarry lease on 09.12.2020.
- Precise area communication letter was issued by the Assistant Director vide Rc.No.1595/Mines/2020, Dated: 26.09.2022.
- The Mining plan has been prepared by the Qualified person and got approval vide Letter Rc.No. 1595/Mines/2020 Dated: 14.10.2022.
- The Mining plan has been approved for the quantity of 2,57,985m³ of Rough stone, 4,611m³ of Weathered Rock & 3,584m³ of Gravel up to the depth of 45m bgl for the period of five years.

As per the EIA Notification, 2006 and subsequent amendments and OM The proposal falls in the B1

Category (Cluster quarries – 2 proposal and 5 Existing quarries forming Cluster Category {Total Extent of the Cluster is 12.45.0Ha}- Cluster area calculated as per MoEF & CC Notification S.O. 2269(E) Dated 1st July 2016).

- Proponent applied for Terms of Reference vide Proposal No. SIA/TN/MIN/410467/2023 dated 15.12.2022 and the ToR Was Granted vide Lr No. SEIAA-TN/F.No.9652/SEAC/1(a)ToR-1648/2023 Dated:09.01.2024
- Based on the ToR Baseline Monitoring study has been carried out for one season i.e., March May 2024 and this EIA and EMP report is prepared for considering cumulative impacts arising out of these projects, the Cumulative Environmental Impact Assessment study is undertaken, which is followed by preparation of a detailed Environmental Management Plan (EMP) to minimize those adverse impacts.

1.1 DETAILS OF PROJECT PROPONENT -

Name of the Project Proponent	Thiru.S.A.Ramachandran			
Address	S/o. Arumugam, Earanthottam, Chengadurai, Sulur Taluk, Coimbatore District – 641 401			
Mobile	+91 98658 99551			
Email	prathiencrusher@gmail.com			
Status	Individual			

Source: Approved Mining Plan of Respective Proposal

1.2 QUARRY DETAILS WITHIN 500 M RADIUS

	PROPOSED QUARRIES					
Code	Name of the Owner	Village	S.F. Nos	Extent in Ha	Status	
P1	Thiru.S. A. Ramachandran	Ichipatti	220/1A, 220/1C& 223/2F	3.21.5	Lr No. SEIAA-T. N/F.No.9652/SEAC/1(a)ToR-1648/2023 Dated:09.01.2024	
P2	Thiru.S. A. Ramachandran	Ichipatti	223/2C, 223/2A& 223/1B	1.64.0	Nearby Applied Area	
		ТО	TAL EXTENT	4.85.5		
	EXISTING QUARRIES					
Code	Name of the Owner	Village	S.F. Nos	Extent in Ha	Status	

E-1	Thiru.M. Thangavel	Ichipatti	208/1,2,3	1.52.0	EC granted Lr.No.SEIAA- TN/F.No.6913/l(a)/EC. No: 4957/2021 dated: 02.02.2022
E-2	Thiru.S.P. Palanisamy	Ichipatti	221/1B, 223/2E2	1.87.5	EC granted Lr.No.SEIAA- TN/F.No.6923/EC.No: 4911/2020 dated: 03.11.2021
E-3	Tmt.R. Gowri @ Baby	Ichipatti	206/1	157.5	EC granted Lr.No.SEIAA- TN/F.No.6924/EC.No: 4958/2020 dated: 28.01.2022
E-4	Thiru.M. Muthurathinam	Ichipatti	215/4A, 3A	1.81.5	EC granted Lr.No.SEIAA- TN/F.No.7981/EC.No: 4956/2020 dated: 28.01.2022
E-5	Thiru.C. Rakkiappan	Ichipatti	216/2B2	0.81.0	EC granted Lr.No.SEIAA- TN/F.No.7215/EC.No: 4912/2020 dated: 03.11.2021
		EXTENT		7.59.5	
		ANDONED /]	EXPIRED QUAL	1	
Code	Name of the Owner	Village	S.F. Nos	Extent in Ha	Status
A-1	C. Thangaraj	Ichipatti	207/1A(P)	1.92.0	13.10.2017-12.10.2022
		TO	TAL EXTENT	1.92.0	
	TOTAL CLUSTER EXTENT			12.45.0Ha	

Note: -Cluster area is calculated as per MoEF & CC Notification – S.O. 2269 (E) Dated: 01.07.2016

1.2 SALIENT FEATURES OF THE PROPOSAL

DESCRIPTION OF THE PROJECT

Name of the Project	Thiru. S.A. Ramachandran Rough stone and Gravel quarry
S.F. No.	220/1A, 220/1C & 223/2F
Extent	3.21.5 ha
Village Taluk and District	Ichipatti Village, Palladam Taluk, Tiruppur District.
Land Type	Proponent own patta land
Land Ownership	It is a Patta lands. Registered in the name of the applicant (Thiru. S.A. Ramachandran), vide Patta Nos. 1611 & 1365.
	Lessee Name – Thiru. S. A. Ramachandran
	Lease Period: 23.09.2016 to 22.09.2021
	S.F.Nos: 220/1A & 223/2F
Evisting quantum enanction	Extent: 2.02.5 Ha
Existing quarry operation	Rc.No. 430/Mines/2015, Dated: 23.09.2016
	Lease Period: 23.09.2016 to 22.09.2021
	EC: SEIAA-TN/F.No.5480/1(a)/EC. No:3543/2016, Dated: 10.08.2016
	<u>S.F.No: 220/1C</u>

	Extent: 1.19.0Ha	16 Date 1, 22.00	2016	
	Rc.No. 41/Mines/2016, Dated: 23.09.2016 EC: SEIAA-TN/F.No.5481/1(a)/EC. No:3541/2016, Dated: 10.08.20			Datad: 10.08 2016
	Selva Nandhini			
Explosive certificate	Selva Nandhini Explosives and Chemicals Licence No- E/SC/TN/22/654(E85920)			
Toposheet No	58 - E/04			
Latitude between	11° 03' 16.64"N to 11° 03' 24.76"N			
Longitude between	77° 11' 53.17"E to 77° 12' 00.98"E			
Elevation of the area	355m(Max) AMSL			
Lease period	5 Years			
Mining Plan period	5 years			
Proposed Depth of Mining			n Bgl	
	Rough Stone in m ³	Weathered R		Gravel m ³
Geological Resources	6,62,765	9,162	2	6,108
Mineable Reserves	2,57,985	4,61		3,584
Year wise Production	2,57,985	4,61		3,584
Peak Production	53,850	4,61		3,584
		I: 202m(L) x 158		
Ultimate Pit Dimension		t II: 65m(L) x 42i		
		I: 202m(L) x 158		
Existing Pit Dimension		t II: 65m(L) x 42i		
Water Level in the region			m bgl	, 6
	Opencast Mech		-	g small drilling and
Method of Mining		trolled blasting us		
Topography	sloping towards Northeastern side. The altitude of the area is 355m (mat above Mean Sea level. The area is covered by 2m thickness of Grav formation and 3m of Weathered Rock. Massive Charnockite is found after 5 (2m Gravel + 3m Weathered Rock) which is clearly inferred from the existin quarry pits.			2m thickness of Gravel nockite is found after 5m
	Jack Hammer 6 Nos			6 Nos
			2 Nos	
Machinery proposed	Excavator with Bucket and Rock Breaker 1 No			
	Tipper			3 Nos
Blasting Method		proposed to be us	ed for shattering	d small dia of 25mm ng and heaving effect nole drilling is proposed.
Proposed Manpower Deployment		28	Nos	
Project Cost		Rs.70,2	21,000/-	
EMP Cost			30,000/-	
Total Project cost			01,000/-	
CER Cost			0,000/-	
	Odai		*	320m_NW
	Samalapura			1.6Km_N
Nearby Water Bodies	Noyyal R			2.5Km_NW
	Sulur La			
	Kowshika			9.2Km_NE
				Nos of trees/ Ha criteria
Greenbelt Development Plan	The plantation will be developed around the project site and nearby village roads			

Nearest Habitation	350m – South West
Nearest Reserve Forest	Thadagam Block IV R.F – 32.0 km - West
Nearest Wild Life Sanctuary	Sathiyamangalam Tiger Reserve – 46.0km - NW

Source: Approved Mining Plan

1.3 STATUTORY DETAILS

SCREENING:

- Proponent applied for Rough stone and Gravel quarry lease on 09.12.2020.
- Precise area communication letter was issued by the Assistant Director vide Rc.No.1595/Mines/2020, Dated: 26.09.2022.
- The Mining plan has been prepared by the Qualified person and got approval vide Letter Rc.No. 1595/Mines/2020 Dated: 14.10.2022.
- The proposed project falls under "B1" Category as per Order Dated: 04.09.2018 & 13.09.2018 passed by Hon'ble National Green tribunal, New Delhi in O.A. No. 173 of 2018 & O.A. No, 186 of 2016 and MoEF & CC Office Memorandum F. No. L-11011/175/2018-IA-II (M) Dated: 12.12.2018.
- Proponent applied for ToR for Environmental Clearance vide online Proposal No. SIA/TN/MIN/410467/2022 dated 15.12.2022.

SCOPING:

- The proposal was placed in 347th SEAC meeting held on 13.01.2023 & 430th SEAC meeting held on 14.12.2023 and the committee recommended for issue of ToR.
- The proposal was considered in 687th SEIAA meeting held on 09.01.2024, issued ToR vide Lr No. SEIAA-TN/F.No.9652/SEAC/1(a)ToR-1648/2023 Dated:09.01.2024

2. PROJECT DESCRIPTION

The proposed projects are site specific and there is no additional area required for this project. There is no effluent generation/discharge from the proposed quarries.

Method is mining is common for all the quarries in the cluster. Rough Stone is proposed to be excavated by opencast mechanized method involving splitting of rock mass of considerable volume from the parent rock mass by jackhammer drilling and blasting, hydraulic excavators are used for loading the Rough Stone from pithead to the needy crushers and rock breakers to avoid secondary blasting.

2.1 SITE CONNECTIVITY TO THE PROJECT AREA

Nearest Roadway	NH (81) - Coimbatore – Trichy - 4.5 km – South West SH (165) - Kamanaikenpalayam – Annur Road- 830m – West
Nearest Village	Kombakadu 450m-W
Nearest Town	Sulur – 9.0 km-SW
Nearest Railway	Somanur – 4.0 km – North West
Station	
Nearest Airport	Coimbatore- 27.0 km -South West
Seaport	Kochi–161.0 km – South West

Source: Survey of India Toposheet

2.2 LAND USE PATTERN OF THE LEASE APPLIED AREA

Description	Present area (Ha)	Area at the end of this quarrying period (Ha)
Quarrying Pit	2.70.0	2.70.0
Infrastructure	Nil	0.01.0
Roads	0.02.0	0.02.0
Green Belt	Nil	0.15.0
Unutilized Area	0.49.5	0.33.5
Grand Total	3.21.5	3.21.5

Source: Approved Mining Plans of Proposal

2.3 OPERATIONAL DETAILS OF LEASE APPLIED AREA

	DETAILS			
PARTICULARS	Rough Stone in m ³	Weathered Rock in m ³ (1 year)	Gravel in m ³ (1 year)	
Geological Resources	6,62,765	9,162	6,108	
Mineable Reserves	2,57,985	4,611	3,584	
Production for five-year plan period	2,57,985	4,611	3,584	
Peak Production	53,850	4,611	3,584	
Mining Plan Period / Lease Applied Period	5 Years			
Number of Working Days	300 Days			
Production per day	180	15	12	
No of Lorry loads (12m ³ per load)	15	1	1	
Total Depth of Mining	45m below ground level			

Source: proposed mining plan

2.4 YEAR-WISE PRODUCTION PLAN

Year	Rough Stone in m ³	Weathered Rock in m ³	Gravel in m ³
Ι	47,510	4,611	3,584
п	51,950	-	-
III	53,850	-	-
IV	53,175	-	-
V	51,500	-	-
Total	2,57,985	4,611	3,584

Source: Approved Mining Plan



FIGURE – 1: GOOGLE IMAGE OF THE PROJECT AREA

Source: Google Earth Imagery

Executive Summary

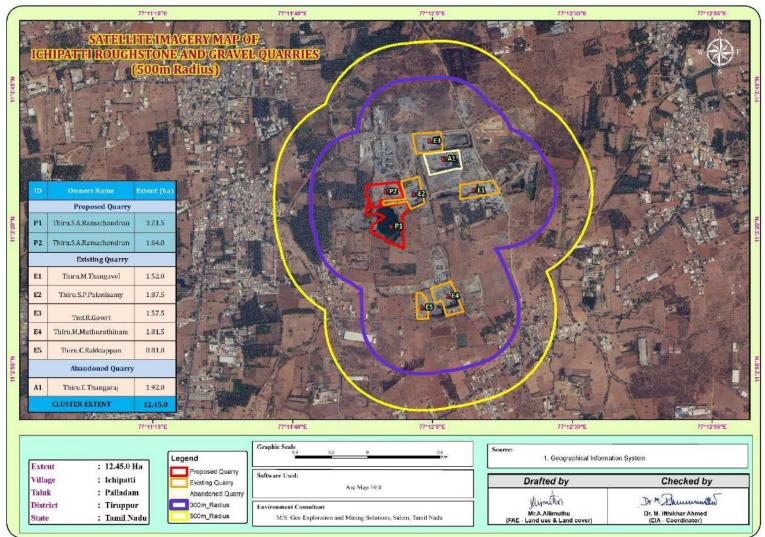
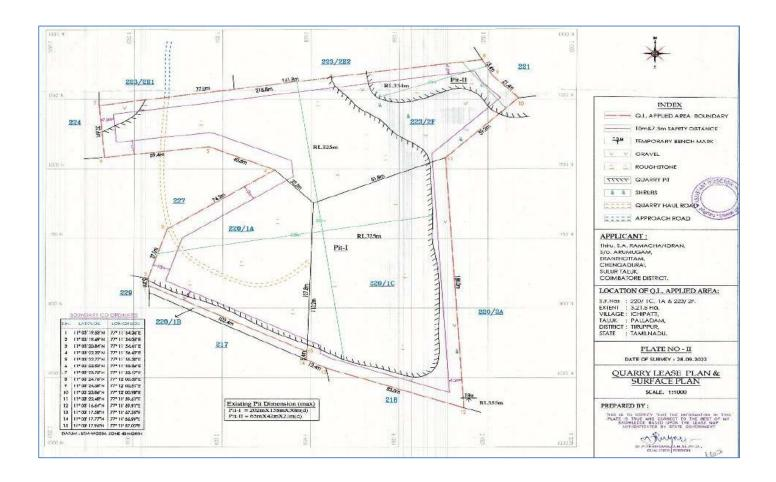


FIGURE – 2: SATELLITE IMAGERY CLUSTER QUARRIES

Executive Summary

FIGURE 3: QUARRY LEASE PLAN / SURFACE PLAN



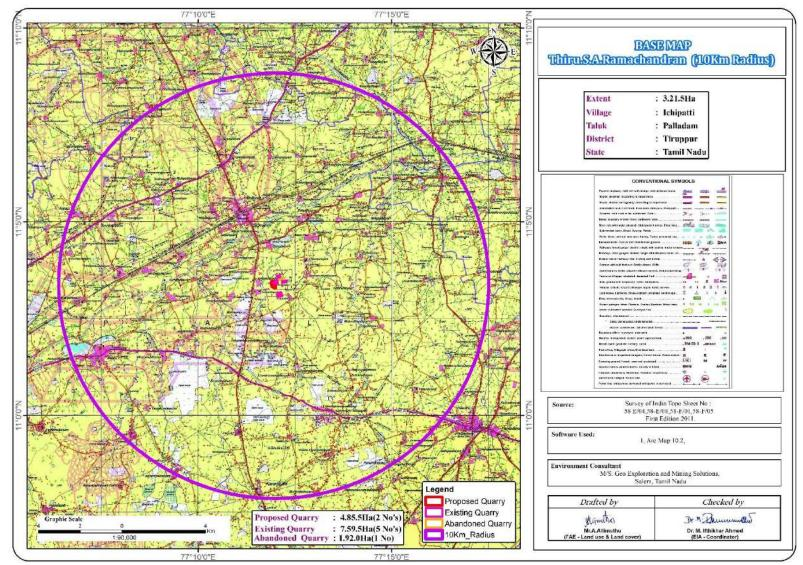


FIGURE - 4: TOPOSHEET MAP OF THE STUDY AREA 10 KM RADIUS

2.5 METHOD OF MINING

Proposed Method of Mining is common for all the Proposed Projects – The method of mining is Opencast Mechanized Mining Method is being proposed by formation of 5.0-meter height bench with a bench width not less than the bench height. However, as far as the quarrying of Rough Stone is concerned, observance of the provisions of Regulation 106 (2) (b) as above is seldom possible due to various inherent petro genetic factors coupled with mining difficulties. Hence it is proposed to obtain relaxation to the provisions of the above regulation 106 (2) (b) of MMR-1961, under Mine Act – 1952.

The Rough Stone is a batholith formation and the splitting of rock mass of considerable volume from the parent rock mass will be carried out by deploying jackhammer drilling and Slurry Explosives will be used for blasting. Hydraulic Excavators attached with Rock Breakers unit will be deployed for breaking large boulders to required fragmented sizes to avoid secondary blasting and hydraulic excavators attached with bucket unit will be deployed for loading the Rough Stone into the tippers and then the stone is transported from pithead to the nearby crushers.

S.NO.	ТҮРЕ	NOS	SIZE/CAPACITY	MOTIVE POWER
1	Jack hammers	6	1.2m to 2.0m	Compressed air
2	Compressor	2	400psi	Diesel Drive
3	Excavator with Bucket and Rock Breaker	1	300 HP	Diesel Drive
4	Tippers	3	20 Tonnes	Diesel Drive

2.6 PROPOSED MACHINERY DEPLOYMENT

Source: Approved Mining Plans

2.7 CONCEPTUAL MINING PLAN/ FINAL MINE CLOSURE PLAN

- ♣ At the end of life of mine, the excavated mine pit / void will act as artificial reservoir for collecting rain water and helps to meet out the demand or crises during drought season.
- After mine closure the greenbelt developed along the safety barrier and top benches and temporary water reservoir will enhance the ecosystem
- Mine Closure is a process of returning a disturbed site to its natural state or which prepares it for other productive uses that prevents or minimizes any adverse effects on the environment or threats to human health and safety.
- The principal closure objectives are for rehabilitated mines to be physically safe to humans and animals, geo-technically stable, geo-chemically non-polluting/ non-contaminating, and capable of sustaining an agreed post-mining land use.

3. DESCRIPTION OF THE ENVIRONMENT

Field monitoring studies to evaluate the base line status of the project site were carried out during Mar 2024 to May 2024 as per CPCB guidelines. Environmental Monitoring data has been collected with reference to proposed mine by EHS 360 labs Pvt Ltd, – An accredited by ISO/IEC 17025:2017 (NABL) Laboratory.

Attribute	Parameters	Frequency of Monitoring	No. of Locations	Protocol
Land-use Land cover	Land-use Pattern within 10 km radius of the study area	Data from census handbook 2011 and from the satellite imagery	Study Area	Satellite Imagery Primary Survey
*Soil	Physio-Chemical Characteristics	Once during the study period	6 (1 core & 5 buffer zone)	IS 2720 Agriculture Handbook - Indian Council of Agriculture Research, New Delhi

3.1 ENVIRONMENT MONITORING ATTRIBUTES

*Water Quality	Physical, Chemical and Bacteriological Parameters	Once during the study period	6 (2 surface water & 4 ground water)	IS 10500& CPCB Standards
Meteorology	Wind Speed Wind Direction Temperature Cloud cover Dry bulb temperature Rainfall	1 Hourly Continuous Mechanical/Aut omatic Weather Station	1	Site specific primary data& Secondary Data from IMD Station
*Ambient Air Quality	PM10 PM2.5 SO2 NOX Fugitive Dust	24 hourlies twice a week (March to May 2024)	7 (1 core & 6 buffer)	IS 5182 Part 1-23 National Ambient Air Quality Standards, CPCB
*Noise Levels	Ambient Noise	Hourly observation for 24 Hours per location	7 (1 core & 6 buffer zone)	IS 9989 As per CPCB Guidelines
Ecology	Existing Flora and Fauna	Through field visit during the study period	Study Area	Primary Survey by Quadrate & Transect Study Secondary Data – Forest Working Plan
Socio Economic Aspects	Socio–Economic Characteristics, Population Statistics and Existing Infrastructure in the study area	Site Visit & Census Handbook, 2011	Study Area	Primary Survey, census handbook & need based assessments.

Source: On-site monitoring/sampling by EHS 360 labs Pvt Ltd in association with GEMS

* All monitoring and testing have been carried out as per the Guidelines of CPCB and MoEF & CC..

3.2 LAND ENVIRONMENT

S.No	CLASSIFICATION	AREA_HA	AREA_%				
	BUILTUP						
1	Builtup Urban	2245.24	7.01				
2	Builtup Rural	3074.90	9.60				
3	Builtup Mining	566.42	1.77				
	AGRICULTURAL LAND						
4	Agricultural Land	2570.26	8.02				
5	Crop Land	12131.63	37.87				
6	Fallow Land	9391.44	29.32				
	BARREN/WAS	STE LANDS					
7	Barren Rocky	70.32	0.22				
8	Scrub Land	1447.70	4.52				
WETLANDS/ WATER BODIES							
9	Waterbodies	536.91	1.68				
	TOTAL 31904.02 32034.83						

From the above table, pie diagram and land use map it is inferred that the majority of the land in the study area is Agriculture and fallow land (includes crop land) 75.21 % followed by Built-up Lands -18.38 %, Scrub land -4.74%, and Water bodies 1.68%.

The total mining area within the study area is 566.42 ha i.e., 1.77%. The cluster area of 12.45.0ha contributes about 2.19% of the total mining area within the study area. This small percentage of Mining Activities shall not have any significant impact on the environment.

3.3 SOIL ENVIRONMENT

Physical Characteristics -

The physical properties of the soil samples were examined for texture, bulk density, porosity and water holding capacity. The soil texture found in the study area is Clay (25.9 % to 33.9%) to Sandy Loam Soil and Bulk Density of Soils in the study area varied between 0.97-1.14 g/cc. The Water Holding Capacity is found to be medium i.e., ranging from 48.8-46.2 %.

Chemical Characteristics –

- The nature of soil is slightly alkaline to strongly alkaline with pH range 8.35 to 8.61
- The available Nitrogen content range between 388.1 to 471 mg/kg
- The available Phosphorus content range between 3.05to 6.26 mg/kg
- The available Potassium range between 13.7 mg/kg to 31.0 meq/l

3.4 WATER ENVIRONMENT

Surface Water

The pH varied from 7.59 to 7.97 while turbidity found within the standards (Optimal pH range for sustainable aquatic life is 6.5 to 8.5 pH).

Total Dissolved Solids:

Total Dissolved Solids varied from 428 to 511 mg/l, the TDS mainly composed of carbonates,

bicarbonates, Chlorides, phosphates and nitrates of calcium, magnesium, sodium and other organic matter.

Other parameters:

Chloride content is 87.1 - 110.5 mg/l. Nitrates varied from 8.64 to 11.0 mg/l, while sulphates varied from 51.0 to 61.2 mg/l.

Ground Water

The pH of the water samples collected ranged from 6.82 to 7.95 and within the acceptable limit of 6.5 to 8.5. pH, Sulphates and Chlorides of water samples from all the sources are within the limits as per the Standard. On Turbidity, the water samples meet the requirement. Total Dissolved Solids were found in the range of 488 – 623 mg/l in all samples. Total hardness varied between 158.12–203.35mg/l for all samples.

On Microbiological parameters, the water samples from all the locations meet the requirement. The parameters thus analysed were compared with IS 10500:2012 and are well within the prescribed limits.

3.5 AIR ENVIRONMENT

The baseline studies on air environment include identification of specific air pollution parameters and their existing levels in ambient air. The ambient air quality with respect to the study zone of 10 km radius around the proposed quarry forms the baseline information.

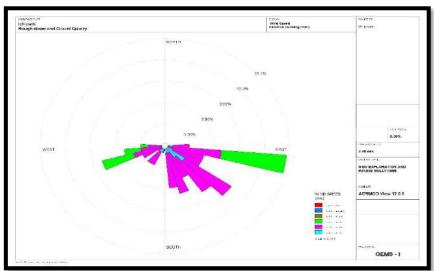
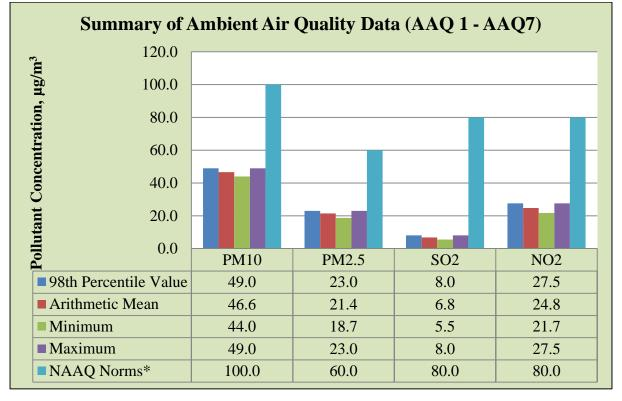


FIGURE – 5: WIND ROSE DIAGRAM

FIGURE - 6. BAR DIAGRAM OF SUMMARY OF AAQ 1 - AAQ7



The results of ambient air quality monitoring for the period (Mar 2024 to May 2024) are presented in the report. Data has been complied for three months.

Interpretations & Conclusion

As per monitoring data, PM10 ranges from 43.0 μ g/m3 to 49.0 μ g/m3, PM2.5 data ranges from 18.1 μ g/m3 to 23.1 μ g/m3, SO2 ranges from 5.0 μ g/m3 to 8.0 μ g/m3 and NO2 data ranges from 19.1 μ g/m3 to 28.6 μ g/m3. The concentration levels of the above criteria pollutants were observed to be well within the limits of NAAQS prescribed by CPCB

3.6 NOISE ENVIRONMENT

Ambient noise levels were measured at 7 (Seven) locations around the proposed project area. Noise levels recorded in core zone during day time were from 40.8 dB (A) Leq and during night time were from 36.0 dB (A) Leq. Noise levels recorded in buffer zone during day time were from 39.7 to 42.4 dB (A) Leq and during

night time were from 36.5 to 38.1 dB (A) Leq. Thus, the noise level for Industrial and Residential area meets the requirements of CPCB.

3.7 ECOLOGICAL ENVIRONMENT

The study involved in the collection of primary data by conducting a survey in the field, examination of floral and faunal records in previously published reports and records. Analysis of the information is the view of the possible alteration in the environment of the project site. For the survey of fauna, both direct and indirect observation methods were used.

There is no schedule I species of animals observed within study area as per Wildlife Protection Act 1972 as well as no species is in vulnerable, endangered or threatened category as per IUCN. There is no endangered red list species found in the study area. Hence this small operation over short period of time will not have any significant impact on the surrounding flora and fauna.

3.8 SOCIO ECONOMIC ENVIRONMENT

It includes demographic structure of the area, provision of basic amenities viz., housing, education, health and medical services, occupation, water supply, sanitation, communication, transportation, prevailing diseases pattern as well as feature like temples, historical monuments etc., at the baseline level. This will help in visualizing and predicting the possible impact depending upon the nature and magnitude of the project.

The socio-economic study of surveyed villages gives a clear picture of its population, average household size, literacy rate and sex ratio etc. It is also found that a part of population is suffering from lack of permanent job to run their day-to-day life. Their expectation is to earn some income for their sustainability on a long-term basis. The proposed projects will aim to provide preferential employment to the local people there by improving the employment opportunity in the area and in turn the social standards will improve.

4. ANTICIPATED ENVIRONMENTAL IMPACTS AND MITIGATION MEASURES

In order to maintain the environmental commensuration with the mining operation, it is essential to undertake studies on the existing environmental scenario and assess the impact on different environmental components. This would help in formulating suitable management plans sustainable resource extraction.

4.1 LAND ENVIRONMENT:

ANTICIPATED IMPACT

- 2.70.0Ha of the land will be under mining sine the Permanent or temporary change on land use and land cover will occur
- Movement of heavy vehicles sometimes cause problems to agricultural land, human habitations due to dust, noise and it also causes traffic hazards.
- Due to degradation of land by pitting the aesthetic environment of the core zone may be affected.
- Earthworks during the rainy season increase the potential for soil erosion and sediment laden water entering the water ways.
- If no due care is taken wash off from the exposed working area may choke the water course & can also causes the siltation of water course.

MITIGATION MEASURES

- The 2.70.0Ha of the land will be converted into temporary reservoir which will full fill the water scarcity in the drought season and the nearby agriculture land will benefitted by the supply of water
- About 1600 Nos of trees will be planted in the lease area and approach road will retain the ecosystem
- The mining activity will be gradual confined in blocks and excavation will be undertaken progressively along with other mitigative measures like phase wise development in the production
- Construction of garland drains all around the quarry pits and construction of silt trap at strategic location in lower elevations to prevent erosion due to surface runoff during rainfall and also to collect the storm water for various uses within the proposed area.
- Green belt development along the boundary within safety zone. The small quantity of water stored in the mined-out pit will be used for greenbelt.
- Thick plantation will be carried out on unutilized area, top benches of mined out pits, on safety barrier, etc.,

• Fencing will be constructed before starting the mining operation and it will be maintained in the conceptual stage Security will be posted round the clock, to prevent inherent entry of the public and cattle.

4.2 WATER ENVIRONMENT

ANTICIPATED IMPACT

- The major sources of water pollution normally associated due to mining and allied operations are:
 - Generation of waste water from vehicle washing.
 - Washouts from surface exposure or working areas
 - o Domestic sewage
 - Disturbance to drainage course in the project area
 - Mine Pit water discharge
- Increase in sediment load during monsoon in downstream of lease area
- This being a mining project, there will be no process effluent. Waste from washing of machinery may result in discharge of Oil & grease, suspended solids.
- The sewage from soak pit may percolate to the ground water table and contaminate it.
- Surface drainage may be affected due to Mining
- Abstraction of water may lead to depletion of water table

MITIGATION MEASURES

- Water for the quarrying operation such as sprinkling on haul roads, Greenbelt development will be sourced from the lower part of the mine pit which is specifically allotted to collect the rain water.
- Garland drain, settling tank will be constructed along the proposed mining lease area. The Garland drain will be connected to settling tank and sediments will be trapped in the settling traps and only clear water will be discharged out to the natural drainage
- Rainwater will be collected in sump in the mining pits and will be allowed to store and pumped out to surface setting tank of 15 m x 10m x 3m to remove suspended solids if any. This collected water will be judiciously used for dust suppression and such sites where dust likely to be generated and for developing green belt. The proponent will collect and judicially utilize the rainwater as part of rainwater harvesting system.
- Periodic (every 6 month once) analysis of quarry pit water and ground water quality in nearby villages.
- Domestic sewage from site office & urinals/latrines provided in ML is discharged in septic tank followed by soak pits.
- Waste water discharge from mine will be treated in settling tanks before using for dust suppression and tree plantation purposes.
- De-silting will be carried out before and immediately after the monsoon season.

4.3 AIR ENVIRONMENT

ANTICIPATED IMPACT

- During mining, at various stages activities such as excavation, drilling, blasting, and transportation of materials, particular matter (PM), gases such as Sulphur dioxide, oxides of Nitrogen from vehicular exhaust are the main air pollutants.
- Emissions of noxious gases due to incomplete detonation of explosive may sometimes pollute the air.
- The fugitive dust released from the mining operations may cause effect on the mine workers who are directly exposed to the fugitive dust.
- Simultaneously, the air-borne dust may travel to longer distances and settle in the villages located near the mine lease area.

MITIGATION MEASURES

Drilling – To control dust at source, wet drilling will be practiced. Where there is a scarcity of water, suitably designed dust extractor will be provided for dry drilling along with dust hood at the mouth of the drill-hole collar.

Advantages of Wet Drilling:

- In this system dust gets suppressed close to its formation. Dust suppression become very effective and the work environment will be improved from the point of occupational comfort and health.
- Due to dust free atmosphere, the life of engine, compressor etc., will be increased.
- The life of drill bit will be increased.
- The rate of penetration of drill will be increased.
- Due to the dust free atmosphere visibility will be improved resulting in safer working conditions.

Blasting

- Establish time of blasting to suit the local conditions and water sprinkling on blasting face
- Avoid blasting i.e., when temperature inversion is likely to occur and strong wind blows towards residential areas
- Controlled blasting includes Adoption of suitable explosive charge and short delay detonators, adequate stemming of holes at collar zone and restricting blasting to a particular time of the day i.e., at the time lunch hours, controlled charge per hole as well as charge per round of hole
- Before loading of material water will be sprayed on blasted material
- Dust mask will be provided to the workers and their use will be strictly monitored

Haul Road & Transportation

- Water will be sprinkled on haul roads twice a day to avoid dust generation during transportation
- Transportation of material will be carried out during day time and material will be covered with taurpaulin
- The speed of tippers plying on the haul road will be limited below 20 km/hr to avoid generation of dust.
- Water sprinkling on haul roads & loading points will be carried out twice a day
- Main source of gaseous pollution will be from vehicle used for transportation of mineral; therefore weekly maintenance of machines improves combustion process & makes reduction in the pollution.
- The un-metalled haul roads will be compacted weekly before being put into use.
- Over loading of tippers will be avoided to prevent spillage.
- It will be ensured that all transportation vehicles carry a valid PUC certificate
- Grading of haul roads and service roads to clear accumulation of loose materials.

Green Belt

- Planting of trees all along main mine haul roads and regular grading of haul roads will be practiced to prevent the generation of dust due to movement of dumpers/trucks
- Green belt of adequate width will be developed around the project areas

Occupational Health

- Dust mask will be provided to the workers and their use will be strictly monitored.
- Annual medical check-ups, trainings and campaigns will be arranged to ensure awareness about importance of wearing dust masks among all mine workers & tipper drivers.
- Ambient Air Quality Monitoring will be conducted six months once to assess effectiveness of mitigation measures proposed.

4.4 NOISE ENVIRONMENT

ANTICIPATED IMPACT

Noise pollution poses a major health risk to the mine workers. Following are the sources of noise in the existing open cast mine project are being observed such as Drilling, & Blasting, Loading and during movement of vehicles.

MITIGATION MEASURES

- Usage of sharp drill bits while drilling which will help in reducing noise;
- Secondary blasting will be totally avoided and hydraulic rock breaker will be used for breaking boulders;
- Controlled blasting with proper spacing, burden, stemming and optimum charge/delay will be maintained;
- The blasting will be carried out during favourable atmospheric condition and less human activity timings by using nonelectrical initiation system;
- Proper maintenance, oiling and greasing of machines will be done every week to reduce generation of noise;
- Provision of sound insulated chambers for the workers working on machines (HEMM) producing higher levels of noise;
- Silencers / mufflers will be installed in all machineries;
- Green Belt/Plantation will be developed around the project area and along the haul roads. The plantation minimizes propagation of noise;
- Personal Protective Equipment (PPE) like ear muffs/ear plugs will be provided to the operators of HEMM and persons working near HEMM and their use will be ensured though training and awareness.
- Regular medical check-up and proper training to personnel to create awareness about adverse noise level effects.

4.5 **BIOLOGICAL ENVIRONMENT**

ANTICIPATED IMPACT

There are no National Park and Archaeological monuments within project area. There are no migratory corridors, migratory avian-fauna, rare endemic and endangered species. There are no wild animals in the area. No breeding and nesting site were identified in project site. No National Park and Wildlife Sanctuary found within 10km radius. The dumps / bunds around the mine itself act as a good barrier for entry of stray animals. In the post mining stage, barbed wire fencing is proposed all around the mined-out void to prevent fall of animals in the mine pits.

MITIGATION MEASURES

To reduce the adverse effects on natural flora/fauna status of the area due to deposition of dust generated from mining operations, water sprinkling and water spraying systems will be ensured in all dust prone areas to arrest dust generation. Methodical and well-planned plantation scheme will be carried out.

No. of tress Considering survival rate Area to be covered in Year proposed to be of 80% additionally 20% Name of the species m^2 planted of plantation is proposed The safety zone along the boundary barrier has been identified to Neem, Pongamia I 1600 1300 be utilized for Pinnata etc., Greenbelt development.

4.5.1 GREENBELT DEVELOPMENT PLAN

4.6 SOCIO ECONOMIC ENVIRONMENT

ANTICIPATED IMPACT

Employment generation due to the project will provide direct employment for about 28 persons.

MITIGATION MEASURES

- Good maintenance practices will be adopted for plant machinery and equipment, which will help to avert potential noise problems.
- Green belt will be developed in and around the project site as per Central Pollution Control Board (CPCB) guidelines.
- Appropriate air pollution control measure will be taken to minimize the environmental impact within the core zone.
- For the safety of workers, personal protective appliances like hand gloves, helmets, safety shoes, goggles, aprons, nose masks and ear protecting devices will be provided as per mines act and rules.
- Benefit to the State and the Central governments through financial revenues by way of royalty, tax, DMF, NMET etc, from this project directly and indirectly.

5. ANALYSIS OF ALTERNATIVES (TECHNOLOGY AND SITE)

The site has been selected based on geological investigation and exploration as below:

- Occurrence of minerals at the specific site.
- Transportation facility for materials & manpower.
- Overall impact on environment and mitigation feasibility
- Socio economic background.

The mineral deposits are site specific in nature; hence question of seeking alternate site does not arise for this project.

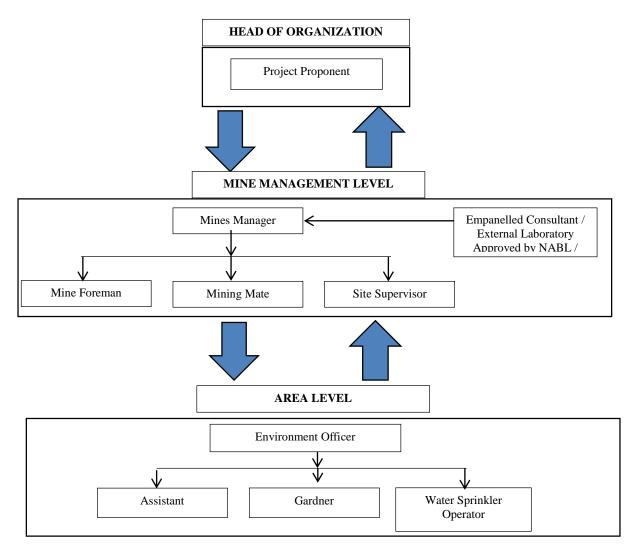
6. ENVIRONMENT MONITORING PROGRAM

Usually, an impact assessment study is carried over short period of time and the data cannot bring out all variations induced by natural or human activities. Hence regular monitoring program of Environmental parameters is essential to take into account the changes in the Environment.

The Objective of Monitoring -

- ↓ To check or assess the efficiency of the controlling measures;
- **4** To establish a data base for future impact assessment studies.

6.1 PROPOSED ENVIRONMENTAL MONITORING CELL



6.2 POST ENVIRONMENTAL CLEARANCE MONITORING SCHEDULE

S.No.	Environment	Location	Mo	onitoring	Parameters	
5.110.	Attributes	Location	Duration	Frequency	1 al aniciel 5	
1	Air Quality	2 Locations	24 hours	Once in 6 months	Fugitive Dust, PM _{2.5} ,	
1	All Quality	(1 Core & 1 Buffer)	24 110015	Once in 0 months	PM ₁₀ , SO ₂ and NO _x .	
		At mine site before start of			Wind speed, Wind	
2	Meteorology	Air Quality Monitoring &	Hourly /	Continuous	direction, Temperature,	
2	Meteorology	IMD Secondary Data	Daily	online monitoring	Relative humidity and	
		IND Secondary Data			Rainfall	
	Water Quality	2 Locations			Parameters specified	
3	Monitoring	(1 SW & 1 GW)	-	Once in 6 months	under IS:10500, 1993 &	
	Monitoring	(15W & 10W)			CPCB Norms	
		Water level in open wells				
4	Hydrology	in buffer zone around 1 km	-	Once in 6 months	Depth in bgl	
		at specific wells				
5	Noise	2 Locations	Hourly - 1	Once in 6 months	L eq, L max, L min, L eq	
5	INDISE	(1 Core & 1 Buffer)	Day	Once in o monuis	Day & L eq Night	
6	Vibration	At the nearest habitation		During blasting	Paak Particle Velocity	
0	violation	(in case of reporting)	—	Operation	Peak Particle Velocity	

7	Soil	2 Locations (1 Core & 1 Buffer)	_	Once in six months	Physical and Chemical Characteristics
8	Greenbelt	Within the Project Area	Daily	Monthly	Maintenance

7. ADDITIONAL STUDIES

7.1 RISK ASSESSMENT

The methodology for the risk assessment has been based on the specific risk assessment guidance issued by the Directorate General of Mine Safety (DGMS), Dhanbad, vide Circular No.13 of 2002, dated 31st December, 2002. The DGMS risk assessment process is intended to identify existing and probable hazards in the work environment and all operations and assess the risk levels of those hazards in order to prioritize those that need immediate attention. Further, mechanisms responsible for these hazards are identified and their control measures, set to timetable are recorded along with pinpointed responsibilities.

The whole quarry operation will be carried out under the direction of a Qualified Competent Mine Manager holding certificate of competency to manage a metalliferous mine granted by the DGMS, Dhanbad. Risk Assessment is all about prevention of accidents and to take necessary steps to prevent it from happening.

7.2 DISASTER MANAGEMENT PLAN

The Disaster Management Plan is aimed to ensure safety of life, protection of environment, protection of installation, restoration of production and salvage operations in this same order of priorities. The objective of the Disaster Management Plan is to make use of the combined resources of the mine and the outside services to achieve the following:

- **4** Rescue and medical treatment of casualties;
- Safeguard other people;
- 4 Minimize damage to property and the environment;
- ↓ Initially contain and ultimately bring the incident under control;
- ↓ Secure the safe rehabilitation of affected area; and
- Preserve relevant records and equipment for the subsequent inquiry into the cause and circumstances of the emergency.

7.3 CUMULATIVE IMPACT STUDY

CUMULATIVE PRODUCTION LOAD OF ROUGH STONE

Quarry	Production for five- year plan period	Per Year Production in m ³	Per Day Production in m ³	Number of Lorry Load Per Day
P1	2,57,985	51,597	172	12
P2	-	-	-	-
Total	2,57,985	51,597	172	12
E1	125710	25142	84	7
E2	181905	36,381	121	10
E3	13410	2,682	9	1
E4	59,525	11,905	40	3
E5	40,900	8,180	27	2
Total	4,21,450	84,290	281	23
Grand Total	6,79,435	1,35,887	453	35

CUMULATIVE PRODUCTION LOAD OF GRAVEL

Quarry	Production for one / three-year plan period	Per Year Production in m ³	Per Day Production in m ³	Number of Lorry Load Per Day
P1	3,584	3,584	12	1
P2	-	-	-	-
Total	3,584	3,584	12	1
E1	16,510	5,503	18	2
E2	10,794	3,598	12	1
E3	62,167	20,722	69	6
E4	20,480	6,827	23	2
E5	7,410	2,470	8	1

Total	1,17,361	39,120	130	11
Grand Total	1,20,945	42,704	142	12

CUMULATIVE PRODUCTION LOAD OF WEATHRED ROCK

Quarry	Production for one year plan period	Per Year Production in m ³	Per Day Production in m ³	Number of Lorry Load Per Day
P1	4,611	4,611	15	1
P2	-	-	-	-
Total	4,611	4,611	15	1

SOCIO ECONOMIC BENEFITS FROM CLUSTER QUARRIES

Location ID	Project Cost	CER
P1	Rs.70,21,000/-	Rs.5,00,000
E1	Rs.50,35,040/-	Rs.5,00,000
E2	Rs. 64,36,945/-	Rs.5,00,000
E3	Rs. 53,86,825/-	Rs.5,00,000
E4	Rs. 41,59,000/-	Rs.5,00,000
E5	Rs. 53,86,825/-	Rs.5,00,000
Total	Rs. 3,34,25,635/-	Rs.30,00,000

EMPLOYMENT BENEFITS FROM 4 MINES

Description	Employment
P1	28
Total	28
E1	18
E2	20
E3	14
E4	14
E5	12
Total	78
Grand Total	106

A total of 28 people will get employment due to one proposed mines in cluster and 78 people are already employed at existing mines

GREENBELT DEVELOPMENT BENEFITS FROM CLUSTER QUARRIES

CODE	No of Trees proposed to be planted	Survival %	Area Covered Sq.m	Name of the Species
P1	1600			
Total	1600			
E1	760	- 80%	The safety zone along the boundary barrier has been identified to be	Neem, Causarina Pongamia, etc.,
E2	950			
E3	800			
E4	910		utilized for Greenbelt	Fonganna, etc.,
E5	410		development	
Total	3,830			
G. Total	5,430			

Based on the Proposed Mining Plans it's anticipated that there shall growth of native species of Neem, Causarina etc., in the Cluster at a rate of 5,430 Trees Planted over a period of 5 Years with Survival Rate of 80%.

8. PROJECT BENEFITS

The Proposed Project for Quarrying Rough Stone and gravel at Ichipatti Village aims to produce about 2,57,985m³ Rough Stone over a period of 5 Years and Gravel 3,584m³ and Weathered Rock 4,611 m³ for period

of One year. This will enhance the socio-economic activities in the adjoining areas and will result in the following benefits.

- o Increase in Employment Potential
- o Improvement in Socio-Economic Welfare
- o Improvement in Physical Infrastructure
- Improvement in Social infrastructure

9. ENVIRONMENT MANAGEMENT PLAN

The Environment Monitoring Cell formed by the mine management will ensure effective implementation of environment management plan and to ensure compliance of environmental statutory guidelines through Mine Management Level.

The said team will be responsible for:

- Honitoring of the water/ waste water quality, air quality and solid waste generated
- Analysis of the water and air samples collected through external laboratory
- Implementation and monitoring of the pollution control and protective measures/ devices which shall include financial estimation, ordering, installation of air pollution control equipment, waste water treatment plant, etc.
- 4 Co-ordination of the environment related activities within the project as well as with outside agencies
- 4 Collection of health statistics of the workers and population of the surrounding villages
- Green belt development
- **4** Monitoring the progress of implementation of the environmental monitoring programme
- Compliance to statutory provisions, norms of State Pollution Control Board, Ministry of Environment and Forests and the conditions of the environmental clearance as well as the consents to establish and consents to operate.

10. CONCLUSION

It can be concluded from overall assessment of the impacts, in terms of positive and negative effects on various environmental components, that the mining activities will not have any adverse effect on the surrounding environment.

To mitigate any impacts due to the mining activities, a well-planned EMP and a detailed post project monitoring system is provided for regular monitoring and immediate rectification at site. Due to the cluster quarrying activities, socio economic conditions in and around the project site will be improved substantially. Hence, the Prior Environmental Clearance shall be granted at the earliest.