EXECUTIVE SUMMARY

THIRU. M.GUNASEKARAN ROUGH STONE & GRAVEL QUARRY

"B1" CATEGORY - MINOR MINERAL - CLUSTER - NON-FOREST LAND

CLUSTER EXTENT = 9.16.0 ha

at

Kuppam Village, Pugalur Taluk, Karur District, Tamil Nadu State.

Project Proponent

Project Proponent	Proposed Project	Extent
THIRU. M.GUNASEKARAN,		
S/o Muthusamy,	S.F.Nos: 710/3,712/2	
No 3/37, Karaippalayam, Thirukkatuthurai,	Kuppam Village, Pugalur Taluk,	1.92.5 ha
Pugalur Taluk, Karur District,	Karur District, Tamil Nadu State	
Tamil Nadu State – 639 117		

Complied as per ToR obtained

Lr.No. SEIAA-TN/F.No.9576/SEAC/ToR-1353/Dated: 10.02.2023

Environmental Consultant

GEO EXPLORATION AND MINING SOLUTIONS



Old No. 260-B, New No. 17,
Advaitha Ashram Road, Alagapuram,
Salem – 636 004, Tamil Nadu, India
Accredited for sector 1 Category 'A', 31 Category 'B' & 38 Category 'B'

Certificate No: NABET/EIA/2225/RA 0276 Dated: 06.08.2025



Phone: 0427-2431989, Email: ifthiahmed@gmail.com, geothangam@gmail.com **Web:** www.gemssalem.com

Environmental Lab

EHS 360 LABS PRIVATE LIMITED,

10/2 Ground floor, 50th street, 7th Avenue, Ashok Nagar, Chennai – 600 083.

Baseline Monitoring Period – March - May 2023

JUNE 2023

1. INTRODUCTION

Rough Stone & Gravel is the major requirements for construction industry. This EIA report is prepared by considering Cumulative load of all proposed & existing quarries of M. Gunasekaran Rough Stone & Gravel Quarries Cluster consisting of 2 Proposed and 2 Existing Quarries with total extent of Cluster of 9.16.0 ha in Kuppam Village, Pugalur Taluk, Karur District, Tamil Nadu State., cluster area calculated as per MoEF & CC Notification S.O. 2269(E) Dated 1st July 2016

This EIA Report is prepared in compliance with ToR obtained vide Lr. No. SEIAA-TN/F.No.9576/SEAC/ToR-1353/ Dated:10.02.2023 2023 for Proposed Lease area.

The Baseline Monitoring study has been carried out during the period of **March to May 2023** and this EIA and EMP report is prepared for considering cumulative impacts arising out of these projects, the Cumulative Environmental Impact Assessment study is undertaken, which is followed by preparation of a detailed Environmental Management Plan (EMP) individually to minimize those adverse impacts.

"Draft EIA report prepared on the basis of ToR Issued & Standard ToR for carrying out Public Hearing for the Grant of Environmental Clearance from SEIAA, - Tamil Nadu"

1.1 DETAILS OF PROJECT PROPONENT

PROPOSAL			
Name of the Proponent Thiru. M.Gunasekaran			
Address	No 3/37, Karaippalayam, Thirukkatuthurai, Pugalur Taluk, Karur District		
Mobile	+91 97879 11811		
Status	Proprietor		

Source: Approved Mining Plan of Respective Proposal

1.2 QUARRY DETAILS WITHIN 500 M RADIUS

	PROPOSED QUARRIES					
Code	Name of the Owner	S.F. Nos	Extent (ha)	Status		
P1	THIRU. M.GUNASEKARAN, S/o Muthusamy, No 3/37, Karaippalayam, Thirukkatuthurai, Pugalur Taluk, Karur District, Tamil Nadu State – 639 117	710/3,712/2	1.92.50	TOR Obtained: Lr.No. SEIAA- TN/F.No.9576/SEAC/ToR- 1353/Dated: 10.02.2023		
	Nearby Proposed Quarry					
P2	M/s Annai Blue Metals, S.F.No.451, Kaalipalayam, Kuppam Village, Pugalur Taluk, karur District.	682(P)	1.92.0	TOR Obtained: Lr No.SEIAA- TN/F.No.8693/SEACIToR- 1 0771202 I Dated : 01.03.2022		
	TOTAL					
	EXISTING QUARRIES					
Code	Name of the Owner	S.F. No	Extent (ha)	Status		
E 1	Tmt. S. Tamilselvi, W/o. Sapapathi,	706 (P)	3.36.0	18.08.2017 To		

	Ganesa Nagar,			17.08.2022
	1 st Street Enam Karur,			
	Karur Taluk & District.			
	Thiru S.K. Krishnamurthy,			
E2	1/22 Kavadikaranur,	670 690/1 (D)	1.95.5	04.07.2018 to 03.07.2023
E2	Thangayur village,	679,680/1 (P)		
	Edapati Taluk, Karur District.			
TOTAL			5.31.5 ha	
TOTAL CLUSTER EXTENT			9.16.0 ha	

Note: -Cluster area is calculated as per MoEF & CC Notification - S.O. 2269 (E) Dated: 01.07.2016

1.2 SALIENT FEATURES OF THE PROPOSAL

DESCRIPTION OF THE PROJECT – P1

Name of the Quarry	Thiru. M.Gunasekaran Rough Stone & Gravel Quarry			
Toposheet No	58 - F/13			
Latitude between	10°58'49.04"N to 10°58'55.76"N			
Longitude between	77°55'56.49"E to 77°56'02.53"E			
Highest Elevation	179m AMSL			
Proposed Depth of Mining	37m (2m Gravel + 3	35m Roug	h Stone)	
Geological Resources	Rough Stone in m ³		Gravel m ³	
Geological Resources	7,24,430		29,112	
Mineable Reserves	Rough Stone in m ³		Gravel m ³	
Willeadie Reserves	1,60,982		11,446	
Vacantica anadystica for five years	Rough Stone in m ³		Gravel m ³	
Yearwise production for five years	1,40,607		11,446	
Ultimate Pit Dimension	170m (L) * 114 n			
Water Level in the surrounds area	The Water table is found at a depth of seaso		nmmer and at 65m in rainy	
Method of Mining	Opencast Mechanized Mining Metl		ing drilling and blasting	
Topography	The lease applied area is exhibits plain terrain. The area has gentle sloping towards North East side. The altitude of the area is 179m (max) above Mean Sea level. The area is covered by 2m thickness of Gravel formation. Massive Charnockite which is clearly inferred from the existing quarry pits.			
	Jack Hammer		4 Nos	
M 1:	Compressor		1 No	
Machinery proposed	Excavator with Bucket and Rock Breaker		1 No	
	Tippers		2 Nos	
Blasting Method	Controlled Blasting Method by shot hole drilling and small dia of 25mm slurry explosive are proposed to be used for shattering and heaving effect for removal and winning of Rough Stone. No deep hole drilling is proposed.			
Proposed Manpower Deployment	20 N	los		
Project Cost	Rs.47,30),000/-		
CER Cost	Rs.5,0	0,000		
	Thathampalayam Lake		8.5Km_SE	
Nagrast water Radios	Odai		7Km_SE	
Nearest water Bodies	Odai		6Km_NW	
	Kaveri Rver		9Km_N	
Greenbelt Development Plan	Proposed to plant 1200 trees in Safety 2	Zone, appr	oach road and Village roads	
Proposed Water Requirement	1.5 KLD			
Nearest Habitation	640m -North			

Source: Approved Mining Plan

1.4 STATUTORY DETAILS

SCREENING -

- The proponent applied for Rough Stone and Gravel Quarry Lease Dated: 23.07.2021
- Precise Area Communication Letter was issued by the District Collector, Karur Rc.No.297/Mines/2021, Dated: 04.03.2022
- The Mining Plan was prepared by Recognized Qualified Person and approved by Deputy Director, Geology and Mining, Karur District, vide Rc.No.297/Mines/2021, Dated: 27.05.2022.
- The proposed project falls under "B1" Category as per Order Dated: 04.09.2018 & 13.09.2018 passed by Hon'ble National Green tribunal, New Delhi in O.A. No. 173 of 2018 & O.A. No, 186 of 2016 and MoEF & CC Office Memorandum F. No. L-11011/175/2018-IA-II (M) Dated: 12.12.2018
- Proponent applied for ToR for Environmental Clearance vides online Proposal No. SIA/TN/MIN/404784/2022, Dated: 03.11.2022

SCOPING -

- The proposal was placed in 346th SEAC meeting held on 12.01.2023 and the committee recommended for issue of ToR.
- The proposal was considered in 591th SEIAA meeting held on 10.02.2023 and issued ToR vide Lr.No. SEIAA-TN/F.No.9576/SEAC/ToR-1353/ Dated:10.02.2023

2. PROJECT DESCRIPTION

The proposed projects is site specific and there is no additional area required for this project. There is no effluent generation/discharge from the proposed quarries.

Method is mining is common for all the proposed quarries in the cluster. Rough Stone is proposed to be excavated by opencast mechanized method involving splitting of rock mass of considerable volume from the parent rock mass by jackhammer drilling and blasting, hydraulic excavators are used for loading the Rough Stone from pithead to the needy crushers and rock breakers to avoid secondary blasting.

2.1 SITE CONNECTIVITY TO THE PROJECT AREA

Nearest Roadway	NH81 - Coimbatore – Trichy Road - 2.0km-S SH84 - Erode – Karur Road – 6.0km-NE
Nearest Village	Kuppam – 3.0Km - NW
Nearest Town	K. Paramathi – 4.0km-SW
Nearest Railway	Noyal – 8.0km-N
Nearest Airport	Trichy – 86.0km – SE
Seaport	Kochi 216km – SW
Interstate Boundary	Tamilnadu-Karnataka -102km-NW Tamilnadu-Kerala -114km-W

2.2 LAND USE PATTERN OF THE LEASE APPLIED AREA

Description	Present area in (ha)	Area at the end of this quarrying period (ha)
Quarrying Pit	0.45.5	0.88.0
Infrastructure	Nil	0.01.0
Roads	0.02.0	0.02.0
Green Belt	Nil	0.10.0

Unutilized Area	1.45.0	0.91.5
Grand Total	1.92.5	1.92.5

Source: Approved Mining Plans of respective Proposal

2.3 OPERATIONAL DETAILS OF LEASE APPLIED AREA

	DETAILS			
PARTICULARS	Rough Stone (5Year Plan period)	Gravel (3 Years Plan period)		
Geological Resources in m ³	7,24,430	29,112		
Mineable Reserves in m ³	1,60,982	11,446		
Yearwise reserves in m ³	1,40,607	11,446		
Mining Plan Period	5 Y	ears		
Number of Working Days	300	Days		
Production per day in m ³	94	12		
No of Lorry loads (6m ³ per load)	7	1		
Total Depth of Mining	37m (2m Gravel + 35m Rough Stone)			

Source: Respective proposed quarries mining plan

2.4 YEAR-WISE PRODUCTION PLAN

ROUGH STONE PRODUCTION FROM THE PROPOSAL

Production for five-year plan period considering safety parameters	YEARWISE Reserves	Per Year Production in m ³	Per Day Production in m ³	Number of Lorry Load Per Day @ 6m³ per load
	I	29,232		
	II	27,375		
1,40,607	III	27,000	94	16 Load /Day
	IV	29,600		
	V	27,400		
	Total	1,40,607		

Source: Approved Mining Plan

TABLE 2.7: GRAVEL PRODUCTION FROM THE PROPOSAL

Mineable Reserves in m ³	YEARWISE Reserves	Per Year Production in m ³	Per Day in m ³	Number of Lorry Load @ 6m ³ per load
	I	2,806		
	II	3,040		
11,446	III	5,600	13	2 Load per day
	IV	-		
	V	-		

Source: Approved Mining Plan

LEASE BOUNDARY MAP KUPPAM ROUGH STONE AND GRAVEL QUARRY (500m Radius) **BOUNDARY CO-DRDINATES** LONGITUDE LATITUDE 77" 55" 56.49"E 77" 55 57.67"E 77" 56' 02.53"E DATUM: UTM-WGS84, ZONE 43 NORTH Graphic Scale 1. Geographical Information System ; 22.62.5Ha Cluster Extent Software Used: Village : Kuppam Drafted by Checked by Legend Arc Mag 10.8 Taluk : Pugalur Coordinates District : Karur Environment Consultant Proposed Quarry State : Tamil Nadu M/S. Geo Exploration and Mining Solutions, Salern, Tamil Nada

FIGURE - 1: GOOGLE IMAGE SHOWING APPLIED QUARRY LEASE AREA - P1

Source: Google Earth Imagery

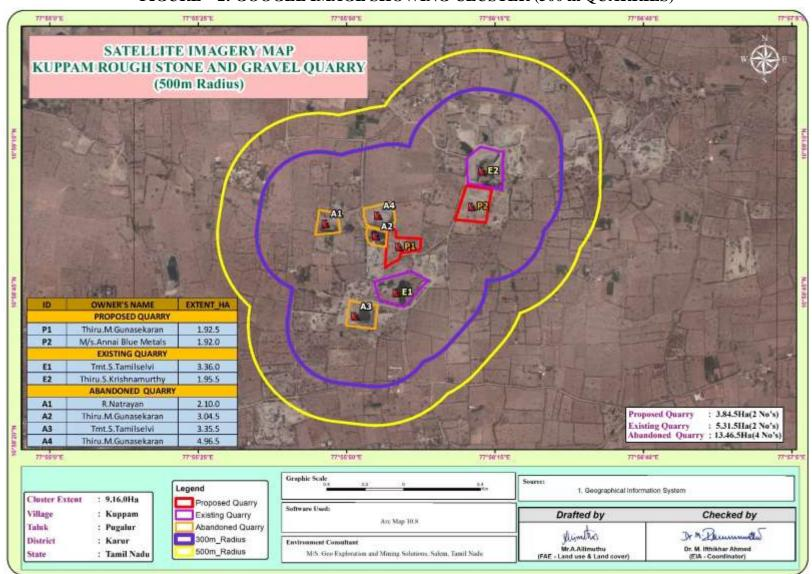


FIGURE - 2: GOOGLE IMAGE SHOWING CLUSTER (500 m QUARRIES)

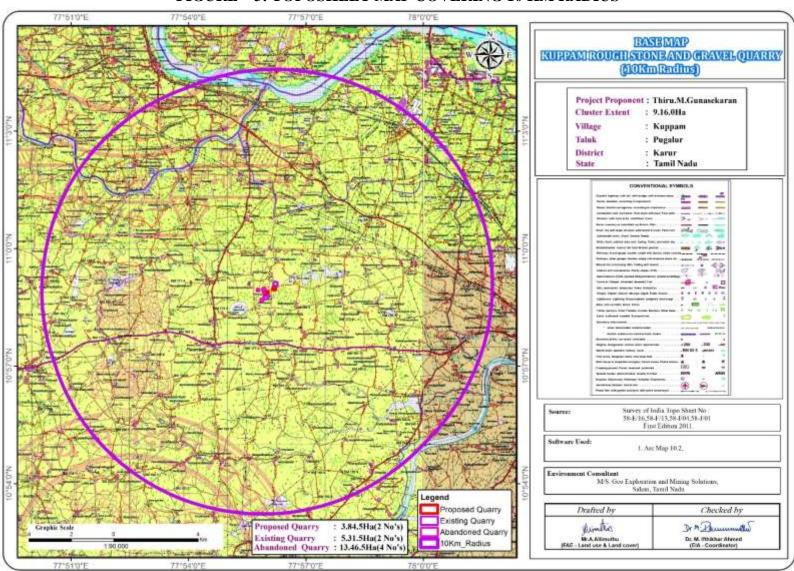


FIGURE - 3: TOPOSHEET MAP COVERING 10 KM RADIUS

2.5 METHOD OF MINING

Proposed Method of Mining is common for all the Proposed Projects – The method of mining is Opencast Mechanized Mining Method is being proposed by formation of 5.0-meter height bench with a bench width not less than the bench height. However, as far as the quarrying of Rough Stone is concerned, observance of the provisions of Regulation 106 (2) (b) as above is seldom possible due to various inherent petro genetic factors coupled with mining difficulties. Hence it is proposed to obtain relaxation to the provisions of the above regulation from the Director of Mines Safety for which necessary provision is available with the Regulation 106 (2) (b) of MMR-1961, under Mine Act – 1952.

The Rough Stone is a batholith formation and the splitting of rock mass of considerable volume from the parent rock mass will be carried out by deploying jackhammer drilling and Slurry Explosives will be used for blasting. Hydraulic Excavators attached with Rock Breakers unit will be deployed for breaking large boulders to required fragmented sizes to avoid secondary blasting and hydraulic excavators attached with bucket unit will be deployed for loading the Rough Stone into the tippers and then the stone is transported from pithead to the nearby crushers.

2.6 PROPOSED MACHINERY DEPLOYMENT

S.NO.	ТҮРЕ	NOS	SIZE/CAPACITY	MOTIVE POWER
1	Jack hammers	4	1.2m to 2.0m	Compressed air
2	Compressor	1	400psi	Diesel Drive
3	Excavator with Bucket / Rock Breaker	1	300	Diesel Drive
4	Tippers / Dumpers	2	20 Tonnes	Diesel Drive

Source: Approved Mining Plans

2.7 CONCEPTUAL MINING PLAN/ FINAL MINE CLOSURE PLAN

- 4 At the end of life of mine, the excavated mine pit / void will act as artificial reservoir for collecting rain water and helps to meet out the demand or crises during drought season.
- ♣ After mine closure the greenbelt developed along the safety barrier and top benches and temporary water reservoir will enhance the ecosystem
- Mine Closure is a process of returning a disturbed site to its natural state or which prepares it for other productive uses that prevents or minimizes any adverse effects on the environment or threats to human health and safety.
- ♣ The principle closure objectives are for rehabilitated mines to be physically safe to humans and animals, geo-technically stable, geo-chemically non-polluting/ non-contaminating, and capable of sustaining an agreed post-mining land use.

2.8 ULTIMATE PIT DIMENSION

PROPOSAL – P1						
Pit	Pit Length (Max) (m) Width (Max) (m) Depth (Max)					
I	I 170 114 37m bgl					

Source: Approved Mining Plan

3. DESCRIPTION OF THE ENVIRONMENT

The baseline environment quality represents the background environmental scenario of various environmental components such as Land, Water, Air, Noise, Biological and Socio-economic status of the study area. Field monitoring studies to evaluate the base line status of the project site were carried out covering March, April and May 2023 with CPCB guidelines. Environmental data has been collected with reference to cluster quarries by EHS 360 Labs Pvt Ltd Approved by (Approved by ISO/IEC 17025:2017), for the below attributes.

- **♣** Land
- ♣ Water
- ♣ Air
- Noise
- Biological
- ♣ Socio-economic status

3.1 ENVIRONMENT MONITORING ATTRIBUTES

Attribute	Parameters	Frequency of Monitoring	No. of Locations	Protocol
Land-use Land cover	Land-use Pattern within 10 km radius of the study area	Data's from census handbook 2011 and from the satellite imagery	Study Area	Satellite Imagery Primary Survey
*Soil	Physio-Chemical Characteristics	Once during the study period	6 (1 core & 5 buffer zone)	IS 2720 Agriculture Handbook - Indian Council of Agriculture Research, New Delhi
*Water Quality	Physical, Chemical and Bacteriological Parameters	Once during the study period	6 (1 surface water & 5 ground water)	IS 10500& CPCB Standards
Meteorology	Wind Speed Wind Direction Temperature Cloud cover Dry bulb temperature Rainfall	1 Hourly Continuous Mechanical/Automatic Weather Station	1	Site specific primary data& Secondary Data from IMD Station
*Ambient Air Quality	$PM_{10} \ PM_{2.5} \ SO_2 \ NO_X \ Fugitive Dust$	24 hourly twice a week (March to May 2023)	8 (2core & 6 buffer)	IS 5182 Part 1-23 National Ambient Air Quality Standards, CPCB
*Noise Levels	Ambient Noise	Hourly observation for 24 Hours per location	8 (2 core & 6 buffer zone)	IS 9989 As per CPCB Guidelines
Ecology	Existing Flora and Fauna	Through field visit during the study period	Study Area	Primary Survey by Quadrate & Transect Study Secondary Data – Forest Working Plan
Socio Economic Aspects	Socio–Economic Characteristics, Population Statistics and Existing Infrastructure in the study area	Site Visit & Census Handbook, 2011	Study Area	Primary Survey, census handbook & need based assessments.

Source: Onsite Monitoring Data/Sampling by EHS Laboratories

The data has been collected as per the requirement of the ToR issued by SEIAA – TN.

3.2 LAND ENVIRONMENT

S.No	Classification	Area_Ha	Area_%
	BU	JILTUP	
1	Builtup Urban	919.60	2.77
2	Builtup Rural	1589.35	4.78
3	Builtup Mining	756.52	2.27
•	AGRICUL	TURAL LAND	
4	Crop Land	14057.11	42.27
5	Agricultural Plantation	902.47	2.71
6	Fallow Land	13177.96	39.63
•	FO	OREST	
7	Forest Plantation	686.58	2.06
	BARREN	WASTELAND	
8	Scrub Land	448.50	1.35
9	Barren Rocky	167.83	0.50
	WATI	ERBODIES	
10	Waterbodies	548.98	1.65
		33254.89	100.00

LU/LC Interpretation

- Muppam village Rough stone and gravel quarry has proposed Project. It is a Patta land.
- Total project area is 33254..89 ha around 10km radius.
- As new Proposed mine is coming in the area, percentage of human settlement will be increased in surrounding of project site and Infrastructure facilities also will be developed on the basis of requirement.
- The 10 km radius study area mainly comprises of crop land & Agriculture Plantation land accounting of 42.27% & 2.71% of the total study area. The study area also consists of fallow land of 39.63%.
- The buffer zone studied has no ecological sensitive area (National Park, Wildlife Sanctuary, Biosphere Reserve/ etc.).
- Water Bodies such as ponds/ lakes comprises of 1.65% of the total buffer area. The two seasonal rivers such as Kaveri River at 9Km in N direction, Thathampalayam Lake 8.5km in E and Aathupalayam dam at 9.5km in NW direction of the total study area.
- End accounts of 1.35%. As per the primary survey, it was observed the scrub land is mainly occupied by the stony waste and left-over domestic waste generated by the nearby areas.
- 2.27% of the total study area is occupied by mines. The area occupied by Mainly Roughstone and gravel of the total buffer area. As also observed within the primary survey, the 10 km buffer area is also occupied by the medium scaled granite and small Brick kiln industries also located in the study area.
- ₹ 7.5% of the area is covered under the Builtup Land. The nearest village within the 3 km radius from the project site boundary is observed to be villages Kuppam, Salipalayam, Karudayampalayam, K.Paramathi etc.,

3.3 SOIL ENVIRONMENT

Physical Characteristics -

The physical properties of the soil samples were examined for texture, bulk density, porosity and water holding capacity. The soil texture found in the study area is Clay Loam Soil 32.7-37.8 and Bulk Density of Soils in the study area varied between 1.09-1.28 g/cc. The Water Holding Capacity 43.1-412% and Porosity of the soil samples is found to be medium i.e. ranging from 41.3-45.1%.

Chemical Characteristics –

- The nature of soil is slightly alkaline to strongly alkaline with pH range 7.89 to 8.57
- The available Nitrogen content range between 275to 362kg/ha
- The available Phosphorus content range between 1.47 to 2.07 kg/ha
- The available Potassium range between 31.2 to 48.4 mg/kg

3.4 WATER ENVIRONMENT

Surface Water

Ph:

The pH 7.83 while turbidity found within the standards (Optimal pH range for sustainable aquatic life is 6.5 to 8.5 pH).

Total Dissolved Solids:

Total Dissolved Solid 610 mg/l, the TDS mainly composed of carbonates, bicarbonates, Chlorides, phosphates and nitrates of calcium, magnesium, sodium and other organic matter.

Other parameters:

Chloride content is 110 mg/l. Nitrates 13.2 mg/l, while sulphate 48.2 mg/l.

Ground Water

The pH of the water samples collected ranged from 7.36to 7.87and within the acceptable limit of 6.5 to 8.5. PH, Sulphates and Chlorides of water samples from all the sources are within the limits as per the Standard. On Turbidity, the water samples meet the requirement. The Total Dissolved Solids were found in the range of 515- 685mg/l in all samples. Total hardness varied between 208 – 252mg/l for all samples.

On Microbiological parameters, the water samples from all the locations meet the requirement. The parameters thus analysed were compared with IS 10500:2012 and are well within the prescribed limits.

3.5 AIR ENVIRONMENT

The baseline studies on air environment include identification of specific air pollution parameters and their existing levels in ambient air. The ambient air quality with respect to the study zone of 10 km radius around the proposed quarry forms the baseline information.

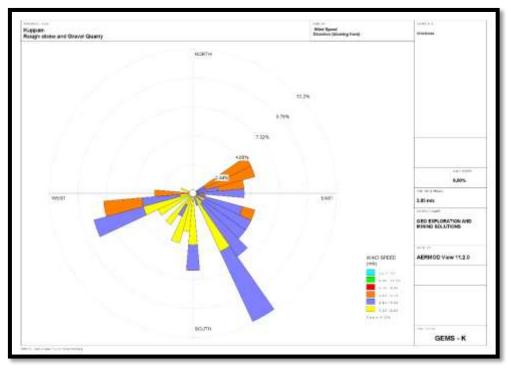
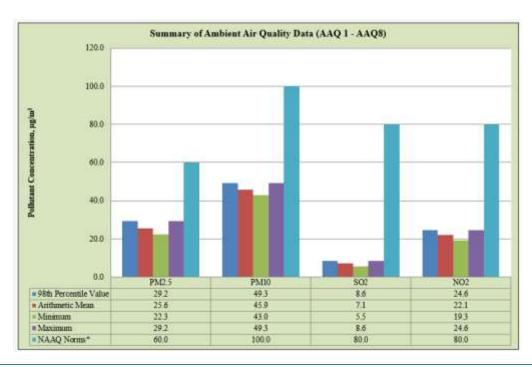


FIGURE – 4: WIND ROSE DIAGRAM

The results of ambient air quality monitoring for the period (March 2023 to May 2023) are presented in the report. Data has been complied for three months.



As per monitoring data, PM_{10} ranges from 41.2 $\mu g/m^3$ to 49.3 $\mu g/m^3$, $PM_{2.5}$ data ranges from 20.3 $\mu g/m^3$ to 29.3 $\mu g/m^3$, SO_2 ranges from 6.8 $\mu g/m^3$ to 8.8 $\mu g/m^3$ and NO_2 data ranges from 21.6 $\mu g/m^3$ to 25.6 $\mu g/m^3$. The concentration levels of the above criteria pollutants were observed to be well within the limits of NAAQS prescribed by CPCB.

3.6 NOISE ENVIRONMENT

Ambient noise levels were measured at 8 (Eight) locations around the proposed project area. Noise levels recorded in core zone during day time were from 42.9 dB (A) Leq and during night time were is 37.5 dB (A) Leq. Noise levels recorded in buffer zone during day time were from 37.3 to 41.7 dB (A) Leq and during night time were from 35.0 to 37.0 dB (A) Leq Thus, the noise level for Industrial and Residential area meets the requirements of CPCB.

3.7 ECOLOGICAL ENVIRONMENT

The study involved in the collection of primary data by conducting a survey in the field, examination of floral and faunal records in previously published reports and records. Analysis of the information is the view of the possible alteration in the environment of the project site. For the survey of fauna, both direct and indirect observation methods were used.

There is no schedule I species of animals observed within study area as per Wildlife Protection Act 1972 as well as no species is in vulnerable, endangered or threatened category as per IUCN. There is no endangered red list species found in the study area. Hence this small operation over short period of time will not have any significant impact on the surrounding flora and fauna.

3.8 SOCIO ECONOMIC ENVIRONMENT

It includes demographic structure of the area, provision of basic amenities viz., housing, education, health and medical services, occupation, water supply, sanitation, communication, transportation, prevailing diseases pattern as well as feature like temples, historical monuments etc., at the baseline level. This will help in visualizing and predicting the possible impact depending upon the nature and magnitude of the project.

The socio-economic study of surveyed villages gives a clear picture of its population, average household size, literacy rate and sex ratio etc. It is also found that a part of population is suffering from lack of permanent job to run their day-to-day life. Their expectation is to earn some income for their sustainability on a long-term basis.

The proposed projects will aim to provide preferential employment to the local people there by improving the employment opportunity in the area and in turn the social standards will improve.

4. ANTICIPATED ENVIRONMENTAL IMPACTS AND MITIGATION MEASURES – IN COMMON FOR ALL PROPOSED QUARRIES

In order to maintain the environmental commensuration with the mining operation, it is essential to undertake studies on the existing environmental scenario and assess the impact on different environmental components. This would help in formulating suitable management plans sustainable resource extraction.

4.1 LAND ENVIRONMENT:

ANTICIPATED IMPACT

- Permanent or temporary change on land use and land cover.
- Change in Topography: Topography of the ML area will change at the end of the life of the mine.
- Movement of heavy vehicles sometimes cause problems to agricultural land, human habitations due to dust, noise and it also causes traffic hazards.
- Due to degradation of land by pitting the aesthetic environment of the core zone may be affected.
- Earthworks during the rainy season increase the potential for soil erosion and sediment laden water entering the water ways.
- If no due care is taken wash off from the exposed working area may choke the water course & can also
 causes the siltation of water course.

MITIGATION MEASURES

- The mining activity will be gradual confined in blocks and excavation will be undertaken progressively
 along with other mitigative measures like phase wise development of greenbelt etc.
- Construction of garland drains all around the quarry pits and construction of check dam at strategic location
 in lower elevations to prevent soil erosion due to surface runoff during rainfall and also to collect the storm
 water for various uses within the proposed area
- Green belt development along the boundary within safety zone. The small quantity of water stored in the mined out pit will be used for greenbelt
- Thick plantation will be carried out on unutilized area, top benches of mined out pits, on safety barrier, etc.,
- At conceptual stage, the land use pattern of the quarry will be changed into Greenbelt area and temporary reservoir
- In terms of aesthetics, natural vegetation surrounding the quarry will be retained (such as in a buffer area i.e., 7.5 m safety barrier and other safety provided) so as to help minimise dust emissions.
- Proper fencing will be carried out at the conceptual stage, Security will be posted round the clock, to
 prevent inherent entry of the public and cattle.

4.2 WATER ENVIRONMENT

ANTICIPATED IMPACT

- The major sources of water pollution normally associated due to mining and allied operations are:
 - o Generation of waste water from vehicle washing.
 - o Washouts from surface exposure or working areas
 - Domestic sewage
 - Disturbance to drainage course in the project area
 - Mine Pit water discharge
- Increase in sediment load during monsoon in downstream of lease area
- This being a mining project, there will be no process effluent. Waste from washing of machinery may result in discharge of Oil & grease, suspended solids.
- The sewage from soak pit may percolate to the ground water table and contaminate it.

- Surface drainage may be affected due to Mining
- Abstraction of water may lead to depletion of water table.

MITIGATION MEASURES

- Garland drains, settling tank will be constructed along the individual mining leases. The Garland drains
 of the individual leases will be connected to settling tank and after settling the water will be discharged
 out to the natural drainage.
- Rainwater will be collected in sump in the mining pits and will be allowed to store and pumped out to surface setting tank of 15 m x 10m x 3m to remove suspended solids if any. This collected water will be judiciously used for dust suppression onwards and such sites where dust likely to be generated and for developing green belt. The proponent will collect and judicially utilize the rainwater as part of rainwater harvesting
- Providing benches with inner slopes and through a system of drains and channels, allowing rain water
 to descent into surrounding drains, so as to minimize the effects of erosion & water logging arising out
 of uncontrolled descent of water.
- Reuse the water collected during storm for dust suppression and greenbelt development within the mines
- Installing interceptor traps/oil separators to remove oils and greases. Water from the tipper wash-down
 facility and machinery maintenance yard will pass through interceptor traps/oil separators prior to its
 reuse;
- Using flocculating or coagulating agents to assist in the settling of suspended solids during monsoon seasons;
- Periodic analysis of quarry pit water and ground water quality in nearby villages
- Domestic sewage from site office & urinals/latrines provided in ML is discharged in septic tank followed by soak pits
- Waste water discharge from mine will be treated in settling tanks before using for dust suppression and tree plantation purposes
- De-silting will be carried out before and immediately after the monsoon season
- Regular monitoring and analysing the quality of water in open well, bore wells and surface water

4.3 AIR ENVIRONMENT

ANTICIPATED IMPACT

- During mining, at various stages activities such as excavation, drilling, blasting, and transportation of materials, particular matter (PM), gases such as Sulphur dioxide, oxides of Nitrogen from vehicular exhaust are the main air pollutants.
- Emissions of noxious gases due to incomplete detonation of explosive may sometimes pollute the air.
- The fugitive dust released from the mining operations may cause effect on the mine workers who are directly exposed to the fugitive dust.
- Simultaneously, the air-borne dust may travel to longer distances and settle in the villages located near
 the mine lease area.

•

MITIGATION MEASURES

Drilling – To control dust at source, wet drilling will be practiced. Where there is a scarcity of water, suitably designed dust extractor will be provided for dry drilling along with dust hood at the mouth of the drill-hole collar.

Advantages of Wet Drilling:-

- In this system dust gets suppressed close to its formation. Dust suppression become very effective and the work environment will be improved from the point of occupational comfort and health.
- Due to dust free atmosphere, the life of engine, compressor etc., will be increased.
- The life of drill bit will be increased.
- The rate of penetration of drill will be increased.
- Due to the dust free atmosphere visibility will be improved resulting in safer working conditions.

Blasting -

- Establish time of blasting to suit the local conditions and water sprinkling on blasting face
- Avoid blasting i.e., when temperature inversion is likely to occur and strong wind blows towards residential areas
- Controlled blasting include Adoption of suitable explosive charge and short delay detonators, adequate stemming of holes at collar zone and restricting blasting to a particular time of the day i.e. at the time lunch hours, controlled charge per hole as well as charge per round of hole
- Before loading of material water will be sprayed on blasted material
- Dust mask will be provided to the workers and their use will be strictly monitored

Haul Road & Transportation -

- Water will be sprinkled on haul roads twice a day to avoid dust generation during transportation
- Transportation of material will be carried out during day time and material will be covered with taurpaulin
- The speed of tippers plying on the haul road will be limited below 20 km/hr to avoid generation of dust.
- Water sprinkling on haul roads & loading points will be carried out twice a day
- Main source of gaseous pollution will be from vehicle used for transportation of mineral; therefore, weekly maintenance of machines improves combustion process & makes reduction in the pollution.
- The un-metalled haul roads will be compacted weekly before being put into use.
- Over loading of tippers will be avoided to prevent spillage.
- It will be ensured that all transportation vehicles carry a valid PUC certificate
- Grading of haul roads and service roads to clear accumulation of loose materials.

Green Belt -

- Planting of trees all along main mine haul roads and regular grading of haul roads will be practiced to prevent the generation of dust due to movement of dumpers/trucks
- Green belt of adequate width will be developed around the project areas

Occupational Health -

- Dust mask will be provided to the workers and their use will be strictly monitored
- Annual medical check-ups, trainings and campaigns will be arranged to ensure awareness about importance of wearing dust masks among all mine workers & tipper drivers
- Ambient Air Quality Monitoring will be conducted six months once to assess effectiveness of mitigation measures proposed

4.4 NOISE ENVIRONMENT

ANTICIPATED IMPACT

Noise pollution poses a major health risk to the mine workers. Following are the sources of noise in the existing open cast mine project are being observed such as Drilling, & Blasting, Loading and during movement of vehicles.

MITIGATION MEASURES

- Usage of sharp drill bits while drilling which will help in reducing noise;
- Secondary blasting will be totally avoided and hydraulic rock breaker will be used for breaking boulders;
- Controlled blasting with proper spacing, burden, stemming and optimum charge/delay will be maintained;
- The blasting will be carried out during favourable atmospheric condition and less human activity timings by using nonelectrical initiation system;
- Proper maintenance, oiling and greasing of machines will be done every week to reduce generation of noise;
- Provision of sound insulated chambers for the workers working on machines (HEMM) producing higher levels of noise;
- Silencers / mufflers will be installed in all machineries;
- Green Belt/Plantation will be developed around the project area and along the haul roads. The plantation minimizes propagation of noise;
- Personal Protective Equipment (PPE) like ear muffs/ear plugs will be provided to the operators of HEMM and persons working near HEMM and their use will be ensured though training and awareness.
- Regular medical check-up and proper training to personnel to create awareness about adverse noise level effects.

4.5 BIOLOGICAL ENVIRONMENT

ANTICIPATED IMPACT

There are no National Park and Archaeological monuments within project area. There are no migratory corridors, migratory avian-fauna, rare endemic and endangered species. There are no wild animals in the area. No breeding and nesting site were identified in project site. No National Park and Wildlife Sanctuary found within 10km radius. The dumps / bunds around the mine itself act as a good barrier for entry of stray animals. In

the post mining stage, barbed wire fencing is proposed all around the mined-out void to prevent fall of animals in the mine pits.

MITIGATION MEASURES

To reduce the adverse effects on natural flora/fauna status of the area due to deposition of dust generated from mining operations, water sprinkling and water spraying systems will be ensured in all dust prone areas to arrest dust generation. Methodical and well-planned plantation scheme will be carried out.

4.5.1 GREENBELT DEVELOPMENT PLAN

	PROPOSAL FOR P1					
Year	No. of trees proposed to be planted	Survial %	Area to be planted	Name of the species		
Ι	1200	80 %	7.5m Safety barrier, Panchayat Road and nearby village roads	Neem, Pongamia, Pinnata, Causarina etc.,		

4.6 SOCIO ECONOMIC ENVIRONMENT

ANTICIPATED IMPACT

Employment generation due to the project will provide direct employment for about 14 persons.

MITIGATION MEASURES

- Good maintenance practices will be adopted for plant machinery and equipment, which will help to avert potential noise problems.
- Green belt will be developed in and around the project site as per Central Pollution Control Board (CPCB) guidelines.
- Appropriate air pollution control measure will be taken to minimize the environmental impact within the core zone.
- For the safety of workers, personal protective appliances like hand gloves, helmets, safety shoes, goggles, aprons, nose masks and ear protecting devices will be provided as per mines act and rules.
- Benefit to the State and the Central governments through financial revenues by way of royalty, tax,
 DMF, NMET etc, from this project directly and indirectly.

5. ANALYSIS OF ALTERNATIVES (TECHNOLOGY AND SITE)

The site has been selected based on geological investigation and exploration as below:

- Occurrence of minerals at the specific site.
- Transportation facility for materials & manpower.
- Overall impact on environment and mitigation feasibility
- Socio economic background.

The mineral deposits are site specific in nature; hence question of seeking alternate site does not arise for this project.

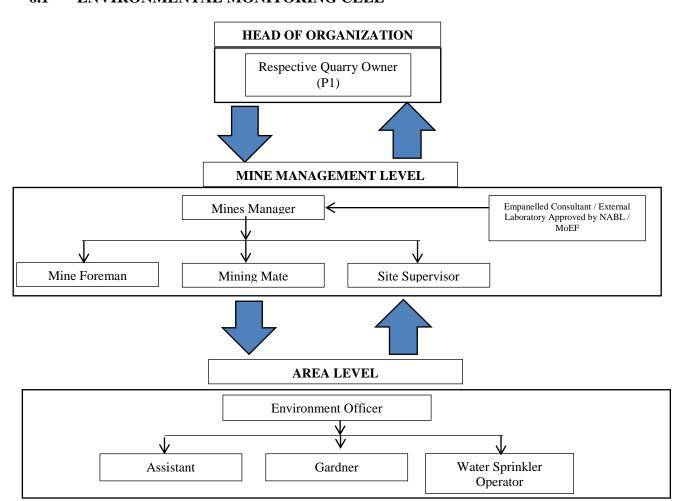
6. ENVIRONMENT MONITORING PROGRAM

Usually, an impact assessment study is carried over short period of time and the data cannot bring out all variations induced by natural or human activities. Hence regular monitoring program of Environmental parameters is essential to take into account the changes in the Environment.

The Objective of Monitoring -

- ♣ To check or assess the efficiency of the controlling measures;
- **♣** To establish a data base for future impact assessment studies.

6.1 ENVIRONMENTAL MONITORING CELL



6.2 POST ENVIRONMENTAL CLEARANCE MONITORING SCHEDULE

	Proposal						
S. No.	Environment	Location	Mon	itoring	Parameters		
	Attributes		Duration	Frequency			
1	Air Quality	2 Locations (1 Core & 1 Buffer)	24 hours	Once in 6 months	Fugitive Dust, PM _{2.5} , PM ₁₀ , SO ₂ and NO _x .		

2	Meteorology	At mine site before start of Air Quality Monitoring & IMD Secondary Data	Hourly / Daily	Continuous online monitoring	Wind speed, Wind direction, Temperature, Relative humidity and Rainfall
3	Water Quality Monitoring	2 Locations (1SW & 1 GW)	-	Once in 6 months	Parameters specified under IS:10500, 1993 & CPCB Norms
4	Hydrology	Water level in open wells in buffer zone around 1 km at specific wells	-	Once in 6 months	Depth in bgl
5	Noise	2 Locations (1 Core & 1 Buffer)	Hourly – 1 Day	Once in 6 months	Leq, Lmax, Lmin, Leq Day & Leq Night
6	Vibration	At the nearest habitation (in case of reporting)	_	During blasting Operation	Peak Particle Velocity
7	Soil	2 Locations (1 Core & 1 Buffer)	_	Once in six months	Physical and Chemical Characteristics
8	Greenbelt	Within the Project Area	Daily	Monthly	Maintenance

7. ADDITIONAL STUDIES

7.1 RISK ASSESSMENT FOR P1

The methodology for the risk assessment has been based on the specific risk assessment guidance issued by the Directorate General of Mine Safety (DGMS), Dhanbad, vide Circular No.13 of 2002, dated 31st December, 2002. The DGMS risk assessment process is intended to identify existing and probable hazards in the work environment and all operations and assess the risk levels of those hazards in order to prioritize those that need immediate attention. Further, mechanisms responsible for these hazards are identified and their control measures, set to timetable are recorded along with pinpointed responsibilities.

The whole quarry operation will be carried out under the direction of a Qualified Competent Mine Manager holding certificate of competency to manage a metalliferous mine granted by the DGMS, Dhanbad. Risk Assessment is all about prevention of accidents and to take necessary steps to prevent it from happening.

7.2 DISASTER MANAGEMENT PLAN FOR P1

The Disaster Management Plan is aimed to ensure safety of life, protection of environment, protection of installation, restoration of production and salvage operations in this same order of priorities. The objective of the Disaster Management Plan is to make use of the combined resources of the mine and the outside services to achieve the following:

- Rescue and medical treatment of casualties;
- **♣** Safeguard other people;
- Minimize damage to property and the environment;
- ♣ Initially contain and ultimately bring the incident under control;
- Secure the safe rehabilitation of affected area; and
- Preserve relevant records and equipment for the subsequent inquiry into the cause and circumstances of the emergency.

7.3 CUMULATIVE IMPACT STUDY

CUMULATIVE PRODUCTION LOAD OF ROUGH STONE

		PROPOSED PRODUCTION DETAILS						
Quarry	5 Years in m ³	Per Year in m ³	Per Day in m ³	Number of Lorry Load/6m ³ per day				
P1	1,60,982	32,196	107	18				
P2	2,27,340	45,468	152	25				
		List of Exis	sting Quarry					
E1	3,49,706	69,941	233	39				
E2	1,75,435	35,087	117	10				
Total	9,13,463	1,82,692	609	92				

CUMULATIVE PRODUCTION LOAD OF GRAVEL

	PROPOSED PRODUCTION DETAILS						
Quarry	1 - 3 Years in m ³	Per Year in m ³	Per Day in m ³	Number of Lorry Load Per Day			
P1	11,446	3,815	13	2			
P2	15,256	5,085	17	2			
		List of Exis	ting Quarry				
E1	445	445	1	1			
E2	15400	5,133	17	2			
Total	42,547	14,077	48	7			

SOCIO ECONOMIC BENEFITS FROM CLUSTER

	PROPOSA	L QUARRY	
Code	Employment	Project Cost	CER
P1	20	Rs.47,30,000/-	Rs 5,00,000/-
P2	15	Rs.48,60,000/-	Rs 5,00,000/-
	EXISTING	G QUARRY	
Code	Employment	Project Cost	CER
E1	18	Rs.22,25,000/-	Rs. 5,00,000/-
E2	17	Rs.35,00,000/-	Rs.70,000/-
Total	70	Rs. 1,53,15,000/-	Rs 11,14,500/-
Grand Total	70	Rs. 1,53,15,000/-	Rs 11,14,500/-

EMPLOYMENT BENEFITS

Description	Employment
P1	20
P2	15
Total	35
E1	18
E2	17
Total	70
Grand Total	70

GREENBELT DEVELOPMENT BENEFITS FROM CLUSTER

CODE	No of Trees proposed to be planted	Survival %	Area Covered Sq.m	Name of the Species	No. of Trees expected to be grown
P1	1200	80%		Neem, Pungam, etc.,	960
P2	250	80%	Cofotzi zono	Neem, Pungam, etc.,	200
E1	150	80%	Safety zone, village roads	Neem, Pungam, etc.,	120
E2	100	80%	village roads	Neem, Pungam, etc.,	80
Total	1700				1360

8. PROJECT BENEFITS

The Proposed Project for Quarrying Rough Stone and Gravel at Kuppam Village aims to produce cumulatively 1,60,982m³ Rough Stone over a period of 5 years & 11,446 m³ of Gravel over a period of 3 Years. This will enhance the socio-economic activities in the adjoining areas and will result in the following benefits,

- ♣ Increase in Employment Potential
- ♣ Improvement in Socio-Economic Welfare
- ♣ Improvement in Physical Infrastructure
- ♣ Improvement in Social infrastructure

9. ENVIRONMENT MANAGEMENT PLAN FOR PROPOSED QUARRY

The Environment Monitoring Cell formed by the mine management will ensure effective implementation of environment management plan and to ensure compliance of environmental statutory guidelines through Mine Management Level.

The said team will be responsible for:

- Monitoring of the water/ waste water quality, air quality and solid waste generated
- Analysis of the water and air samples collected through external laboratory
- ♣ Implementation and monitoring of the pollution control and protective measures/ devices which shall include financial estimation, ordering, installation of air pollution control equipment, waste water treatment plant, etc.
- ♣ Co-ordination of the environment related activities within the project as well as with outside agencies
- Collection of health statistics of the workers and population of the surrounding villages
- Green belt development
- Monitoring the progress of implementation of the environmental monitoring programme
- Compliance to statutory provisions, norms of State Pollution Control Board, Ministry of Environment and Forests and the conditions of the environmental clearance as well as the consents to establish and consents to operate.

10. CONCLUSION

It can be concluded from overall assessment of the impacts, in terms of positive and negative effects on various environmental components, that the mining activities will not have any adverse effect on the surrounding environment.

To mitigate any impacts due to the mining activities, a well-planned EMP and a detailed post project monitoring system is provided for regular monitoring and immediate rectification at site. Due to the cluster quarrying activities, socio economic conditions in and around the project site will be improved substantially. Hence, the Prior Environmental Clearance shall be granted at the earliest.