# **Draft Environmental Impact** Assessment Report

For

Thiru.S.M.Harish Rough Stone Quarry – 2.00.0 Ha

at

S.F. No. 755 (Part) of Panchakshipuram Village, Hosur Taluk, Krishnagiri District, Tamil Nadu State

Sector No. 1(a) (Sector No. 1 as per NABET) Category of the Project: B1 Cluster Mining Baseline Period: July - September 2022

**Environmental Consultant** & Laboratory details: Ecotech Labs Pvt Ltd,



No 48, 2nd Main road, South extension Ram nagar, Pallikaranai, Chennai -600100.

**Proponent details:** Thiru.S.M.Harish, S/o.Muniraj, D.No.2/159, H-Settipalli Village, J.Karupalli Post, Denkanikottai Taluk, Krishnagiri District – 635 113.

Thiru.S.M.Harish, S/o.Muniraj, D.No.2/159, H-Settipalli, J.Karupalli Post, Denkanikottai Taluk Krishnagiri District-635 113.

# UNDERTAKING

I, Thiru.S.M.Harish, undertaking that the Draft Environmental Impact Assessment (EIA) Report for 'Thiru.S.M.Harish Rough Stone Quarry' over an extent of 2.00.0 Ha at S.F.No. 755 (Part) in Panchakshipuram Village, Hosur Taluk, Krishnagiri District, Tamil Nadu State under project category B1 and Schedule S.No.1 (a). TOR issued by the State Expert Appraisal Committee, TN vide Lr.No.SEIAA-TN/F.No.9295/SEAC/TOR-1241/2022, Dated 29.08.2022.

I, hereby assure that all the information and data provided in the EIA report is accurate, true and correct and owns responsibility for the same.

Place: Krishnagiri

Yours faithfully Thiru.S.M.Harish

Date:

Plat No. 48A, 2nd Main Road, Ram Nagar, South Extension, Pallikkaronal, Chennal - 600 100 GST ND. 33AADCEB103A22H PAN NO. AADCEB103A



Coll No. 98400 57542 Email: Info@ecotechtatis.m Website: www.ecotechtatis.m CIN: U74990TN2014PTC054895

Eco Tech Labs Pvt Ltd

#### UNDERTAKING

I, Dr. A. Dhamodharan, Managing Director confirms that this Draft EIA Report of 'Thiru.S.M.Harish Rough Stone Quarry' over an extent of 2.00.0 Ha at S.F.No. 755 (Part) in Panchakshipuram Village, Hosur Taluk, Krishnagiri District, Tamil Nadu State has been prepared at M/s. Ecotech Labs Pvt. Ltd., Chennai.

I also confirm that I shall be fully accountable for any miss-leading information mentioned in this Report.

A. Manue

Signature:

Name: Dr. A. Dhamodharan Designation: Managing Director

Name of the EIA Consultant Organization: M/s. Ecotech Labs Pvt Ltd.,

Chennai. NABET Certificate No: NABET/EIA/2124/SA 0147

Date: 21.11.2022

Place: Chennai

Project	Thiru.S.M.Harish Rough Stone Quarry - 2.00.0 Ha	Draft EIA Report
Project Proponent	Thiru.S.M.Harish	5
<b>Project Location</b>	Panchakshipuram Village, Hosur Taluk, Krishnagiri District.	
	Contents	
Functional Area	a Experts	11
Executive Summ	nary	
1 INTRODUCTIO	۷	
		-
	RMATION ON MINING OF MINERALS	
	AL CLEARANCE	
1.4 TERMS OF REF	erence (TOR)	34
1.5 POST ENVIRON	IMENTAL CLEARANCE MONITORING	34
1.5.1 Metho	dology adopted	
1.6 GENERIC STRU	CTURE OF THE EIA DOCUMENT	34
1.7 DETAILS OF PR	OJECT PROPONENT	36
1.8 BRIEF DESCRIP	TION OF THE PROJECT	
1.8.1 Projec	t Nature, Size & Location	
2 PROJECT DESCI		
2.1 0		20
	······	
-	for the project:	
	TION OF THE PROJECT	
	onnectivity:	
	AILS:	
	notographs	
2.3.2 Land L	Ise Breakup of the Mine Lease Area	47
2.3.3 Huma	n Settlement	47
2.4 LEASEHOLD AF	EA	47
2.5 GEOLOGY		48
2.6 QUALITY OF RE	SERVES:	49
2.6.1 Estimo	ition of Reserves	50
2.6.2 Geolog	gical Reserves	
2.6.3 Minea	ble Reserves	51
2.6.4 Year w	vise Production Plan	52
2.7 TYPE OF MININ	۱G	55

Project	Thiru.S.M.Harish Rough Stone Quarry - 2.00.0 Ha	Draft EIA Report
Project Prop Project Loca		
Frojeci Loca	itom Panchaksnipuram vittage, Hosur Tatuk, Krishnagiri District.	
2.7.1	Method of Working:	
2.7.2	Overburden	
2.7.3	Machineries to be used	
2.7.4	Blasting:	
2.8 Man	Power Requirements	
2.8.1	Water Requirement	
2.9 Proji	ect Implementation Schedule	57
2.10 So	DLID WASTE MANAGEMENT	
2.11 N	line Drainage	
2.12 Po	ower Requirement	58
2.13 Pi	ROJECT COST	
2.14 G	REENBELT	
3 DESCRI	PTION OF THE ENVIRONMENT	61
5 DESCRI		
3.1 Gene	RAL:	61
3.1.1	Study Area:	
3.1.2	Instruments Used	
3.1.3	Baseline Data Collection Period:	
3.1.4	Frequency of Monitoring	
3.1.5	Secondary data Collection	
3.1.6	Study area details	
3.1.7	Site Connectivity:	
3.2 LAND	USE ANALYSIS	
3.2.1	Land Use Classification	
3.2.2	Methodology	
3.2.3	Satellite Data	
3.2.4	Scale of mapping	
3.2.5	Interpretation Technique	
3.2.6	Field Verification	
3.2.7	Description of the Land Use / land cover classes	
3.3 WAT	ER ENVIRONMENT	66
3.3.1	Contour & Drainage	
3.3.2	Geomorphology	
3.3.3	Geology:	
3.3.4	Hydrogeology	

P <sub>v</sub>	ojeci	+		Thiru.S.M.Harish Rough Stone Quarry - 2.00.0 Ha	Draft EIA Report
_	~	t Propo	nent	Thiru.S.M.Harish	Diuji ΕΙΑ Κεροπ
Pr	ojeci	t Locat	ion	Panchakshipuram Village, Hosur Taluk, Krishnagiri District.	
	3.			d water quality monitoring	
	3.	3.6	Interp	retation of results:	77
	3.	3.7	Surfac	e Water Analysis	
	3.	3.8	Climat	ology & Meteorology:	80
	3.	3.9	Selecti	on of Sampling Locations:	83
3	8.4	Амвіе	NT AIR (	QUALITY	83
	3.	4.1	Ambie	nt Air Quality: Results & Discussion	
	3.	4.2	Interp	retation of ambient air quality:	
3	8.5	Noise	Enviro	NMENT:	
	3.	5.1	Day N	oise Level (Leq day)	
	3.	5.2	Night	Noise Level (Leg Night)	
3	8.6	SOIL E	NVIRONI	MENT	90
	3.	6.1	Baseliı	ne Data:	
3	3.7			BIODIVERSITY	
5				ads available for floral analysis:	
				tudy& Methodology adopted:	
	-			outcome:	
				ation of species diversity by Shannon – wiener Index, Evenness and richness by Margalef: .	
				ation of species diversity by Shannon – wiener Index, Evenness and richness by Margalef f	
	-			study in the Buffer Zone:	
	_			l Communities	
-	8.8			AND SOCIO ECONOMICS	
3	3.9	TRAFF	ΙΟ ΙΜΡΑΟ	T ASSESSMENT	
4	A	NTICIP	ATED E	NVIRONMENTAL IMPACTS & MITIGATION MEASURES	
4	1.1	Intro	DUCTION	۱	
4	1.2			ONMENT:	
4	1.3			RONMENT:	-
4	14			IMENT:	
-			-	characterization	-
Λ	4. 1.5			RONMENT:	
	1.5 1.6			ENVIRONMNENT:	
	4.0 4.7			OMIC ENVIRONMNENT:	
4	1.8	UTHEF	K IMPAC	rs:	123

Proj	ect	Thiru.S.M.Harish Rough Stone Quarry - 2.00.0 Ha	Draft EIA Report
	ect Prop	onent Thiru.S.M.Harish	_
Proj	ect Loca	ion Panchakshipuram Village, Hosur Taluk, Krishnagiri District.	
5	ANALYS	IS OF ALTERNATIVES	
5.1	Gene	AL	124
	5.1.1	Analysis for Alternative Sites and Mining Technology	
	-		
6	ENVIRO	NMENTAL MONITORING PROGRAM	126
6.1	Gene	RAL	
7	ADDITIC	NAL STUDIES	130
7.1	Gene	RAL	
	7.1.1	Public Hearing:	
	7.1.2	Risk assessment:	
	7.1.3	Identification of Hazard	
	7.1.4	General Precautionary measures for the Risk involved in the proposed mine:	
	7.1.5	Safety Team:	
	7.1.6	Emergency Control Centre	
7.2	2 Disas	FER MANAGEMENT:	
	7.2.1	Emergency Management Plan For Proposed Mines On Site- Offsite Emergency Preparedness F	Plan:134
	7.3.2	Onsite off-site emergency Plan:	
	7.3.3	Emergency Plan:	
	7.3.4	Emergency Control:	135
7.3	β Νάτυ	RAL RESOURCE CONSERVATION	
7.4	RESET	TLEMENT AND REHABILITATION:	
8	PROJEC	「BENEFITS	136
8.1	Gene	RAL	
	8.1.1	Physical Benefits	
8.2	Socia	L BENEFITS	
8.3		ct Cost / Investment Details	
9		NMENTAL COST BENEFIT ANALYSIS	138
10	ENVIRO	NMENTAL MANAGEMENT PLAN	138
10	.1 INTRC	DUCTION	
10	.2 Subsi	DENCE	
10	.3 Mine	DRAINAGE	
	10.3.1	Storm water Management	139

Project		Thiru.S.M.Harish Rough Stone Quarry - 2.00.0 Ha	Draft EIA Report
Project Pr	oponent	Thiru.S.M.Harish	
Project Lo	ocation	Panchakshipuram Village, Hosur Taluk, Krishnagiri District.	
10.3.2	2 Draine	1ge	
10.3.	3 Admir	istrative and Technical Setup	
11 SUMI	WARY & C	ONCLUSION	
11.1	INTRODUC	FION	144
11.2	PROJECT C	VERVIEW	144
11.3	JUSTIFICAT	ION OF THE PROPOSED PROJECT	145
12 DISCLO	SURE OF (	CONSULTANT	
12.1	INTRODUC	FION	149
12.2	Есо Тесн	Labs Pvt. Ltd – Environment Consultant	149
12.2.	1 The Q	uality policy	

Project	Thiru.S.M.Harish Rough Stone Quarry - 2.00.0 Ha	Draft EIA Report
Project Proponent	Thiru.S.M.Harish	
<b>Project Location</b>	Panchakshipuram Village, Hosur Taluk, Krishnagiri District.	

# List Of Tables

TABLE 1-1: POST ENVIRONMENTAL CLEARANCE MONITORING	34
TABLE 2-1: QUARRY WITHIN 500M RADIUS	39
TABLE 2-2 SALIENT FEATURES OF THE PROJECT	40
TABLE 2-3: LOCATION DETAILS	44
TABLE 2-4: LAND USE PATTERN	47
TABLE 2-5: HABITATION	47
TABLE 2-6: DETAILS OF MINING	49
TABLE 2-7: GEOLOGICAL RESERVES	50
TABLE 2-8: MINEABLE RESERVES	51
TABLE 2-9: YEAR WISE PRODUCTION PLAN.	52
TABLE 2-10: LIST OF MACHINERIES USED	55
TABLE 2-11: MAN POWER REQUIREMENTS.	56
TABLE 2-12: WATER REQUIRMENT	57
TABLE 2-13: MINING SCHEDULE	57
TABLE 2-14: SOLID WASTE MANAGEMENT	58
TABLE 2-15: PLANTATION/AFFORESTATION PROGRAM	58
TABLE 3-1: FREQUENCY OF SAMPLING AND ANALYSIS	62
TABLE 3-2 STUDY AREA DETAILS	64
TABLE 3-3 LAND USE PATTERN IN KRISHNAGIRI DISTRICT	71
TABLE 3-4 GROUND WATER QUALITY ANALYSIS	75
TABLE 3-5: STANDARD PROCEDURE	75
TABLE 3-6 GROUND WATER SAMPLING RESULTS	76
TABLE 3-7 SURFACE WATER SAMPLE RESULTS	80
TABLE 3-8: SELECTION OF SAMPLING LOCATION	83
TABLE 3-9 AMBIENT AIR QUALITY	84
TABLE 3-10 NOISE ANALYSIS	88
TABLE 3-11 DAY NOISE LEVEL (LEQ DAY)	89
TABLE 3-12 NIGHT NOISE LEVEL (LEQ NIGHT)	89
TABLE 3-13 SOIL QUALITY ANALYSIS	90
TABLE 3-14 SOIL QUALITY ANALYSIS RESULTS	91
TABLE 3-15 CALCULATION OF DENSITY, FREQUENCY (%), DOMINANCE, RELATIVE DENSITY, RELATIVE FREQUENCY	,
RELATIVE DOMINANCE & IMPORTANT VALUE INDEX	94
TABLE 3-16 TREE SPECIES IN THE CORE ZONE	95
TABLE 3-17 Shrubs in the Core Zone	97

Project	Thiru.S.M.Harish Rough Stone Quarry - 2.00.0 Ha	Draft EIA Report
Project Proponent	Thiru.S.M.Harish	
<b>Project Location</b>	Panchakshipuram Village, Hosur Taluk, Krishnagiri District.	

TABLE 3-18 HERBS & GRASSES IN THE CORE ZONE	98
TABLE 3-19 CALCULATION OF SPECIES DIVERSITY	99
TABLE 3-20 FREQUENCY PATTERN	99
Table 3-22: Demography Survey Study	. 105
TABLE 3-23: NO. OF VEHICLES PER DAY	. 107
TABLE 3-24: EXISTING TRAFFIC SCENARIO AND LOS	. 107
TABLE 4-1 CONTROLLED EMISSION CALCULATION (24HOUR- AVERAGE MODELING INPUTS)	. 118
TABLE 5-1: ALTERNATIVE FOR TECHNOLOGY AND OTHER PARAMETERS	.124
TABLE 6-1: Environmental Monitoring Programme	.126
Table 6-2: Monitoring Schedule during Mining	.129
TABLE 10-1: IMPACTS AND MITIGATION MEASURES	.141
TABLE 10-2: BUDGETARY ALLOCATION FOR EMP DURING MINING	.143
Table 11-1: Project Overview	.144
TABLE 11-2: ANTICIPATE IMPACTS & APPROPRIATE MITIGATION MEASURES	.146

Project	Thiru.S.M.Harish Rough Stone Quarry - 2.00.0 Ha	Draft EIA Report
Project Proponent	Thiru.S.M.Harish	
Project Location	Panchakshipuram Village, Hosur Taluk, Krishnagiri District.	

#### LIST OF FIGURES

FIGURE 1-1: LOCATION MAP OF THE PROJECT SITE	37
FIGURE 2-1: LOCATION MAP OF THE PROJECT SITE	42
FIGURE 2-2: GOOGLE EARTH IMAGE OF THE PROJECT SITE	43
FIGURE 2-3: SITE CONNECTIVITY	44
FIGURE 2-4: TOPO MAP OF PROJECT SITE	45
FIGURE 2-5: ENVIRONMENTAL SENSITIVITY WITHIN 15KM RADIUS	46
Figure 2-6: Site Photographs	46
FIGURE 2-7: GEOMORPHOLOGY	48
FIGURE 2-8 LITHOLOGY	49
FIGURE 2-9 YEAR WISE PRODUCTION PLAN	54
FIGURE 3-1: SITE CONNECTIVITY	66
FIGURE 3-2 FLOW CHART SHOWING METHODOLOGY OF LAND USE MAPPING	68
Figure 3-3 Land use classes around 10 km radius from the project site	71
FIGURE 3-4 GEOMORPHOLOGY WITHIN 10KM FROM THE PROJECT SITE	73
FIGURE 3-5 GROUND WATER PROSPECTS WITHIN 5 KM RADIUS OF THE PROJECT SITE	74
Figure 3-7 Concentration of PM10 ( $\mu$ G/m3) in Study Area	85
FIGURE 3-8 CONCENTRATION OF PM2.5 (μg/m3) IN STUDY AREA	86
FIGURE 3-9 CONCENTRATION OF SOX (μG/M3) IN STUDY AREA	87
FIGURE 3-10 CONCENTRATION OF NOX (µG/M3) IN STUDY AREA	88
FIGURE 3-11: SITE CONNECTIVITY	07

Project	Thiru.S.M.Harish Rough Stone Quarry - 2.00.0 Ha	Draft EIA Report
Project Proponent	Thiru.S.M.Harish	
<b>Project Location</b>	Panchakshipuram Village, Hosur Taluk, Krishnagiri District.	

# Abbreviation

LU -Land use

AP – Air Pollution monitoring, prevention and control

AQ- Meteorology, Air quality modeling and prediction

WP – Water pollution monitoring, prevention and control

EB- Ecology and Biodiversity

NV- Noise & Vibration

SE- Socio-economics

HG- Hydrology, ground water and water conservation

GEO –Geology

RH - Risk assessment and hazards management

SHW –Solid and Hazardous waste management

SC- Soil conservation

Project	Thiru.S.M.Harish Rough Stone Quarry - 2.00.0 Ha	Draft EIA Report
Project Proponent	Thiru.S.M.Harish	
Project Location	Panchakshipuram Village, Hosur Taluk, Krishnagiri District.	

# **Declaration of Experts contributing to the EIA**

Declaration by experts contributing to the EIA report for Proposed Rough Stone Quarry mining project of Thiru.S.M.Harish Rough Stone Quarry over an extent of 2.00.0 Ha is situated at Survey No. 755 (Part) of Panchakshipuram Village, Hosur Taluk, Krishnagiri District, Tamil Nadu State.

I, hereby certify that I was a part of the EIA team in the following capacity that developed the above EIA.

Project	Thiru.S.M.Harish Rough Stone Quarry - 2.00.0 Ha
Type & Category	1 (a) Mining of Minerals
Project Proponent	Thiru.S.M.Harish
Environment	M/s. Eco Tech Labs Pvt. Ltd.,
Consultant with their	QCI Accreditated
Accreditation Status	
NABET Certificate No.	NABET/ EIA/2124/ SA 0147
EIA Coordinator	Dr. A. Dhamodharan (Mining of Minerals)
Name	A. 5Den
Signature Period of Involvement	Dr. A. DHAMODHARAN (NABET APPROVED EIA COORDINATOR) NABET/EIA/2124/SA 0147 Environmental Consultant Eco Tech Labs Pvt. Ltd Piot He.48A, 2nd Main Road, Ram Nagar South Extr. Pattharanal, Chennal - 600 100.
	July to September 2022
Contact Information	M/s. Eco Tech Labs Pvt. Ltd.
	No. 48, 2nd Main Road,
	Ram Nagar South Extension
	Pallikaranai, Chennai - 600 100
	Mobile: +91 9789906200
	E-mail: dhamo@ecotechlabs.in

Project	Thiru.S.M.Harish Rough Stone Quarry - 2.00.0 Ha	Draft EIA Report
Project Proponent	Thiru.S.M.Harish	
<b>Project Location</b>	Panchakshipuram Village, Hosur Taluk, Krishnagiri District.	

#### Functional Area Experts

The basic fact division that environment and laboratory are accredited by NABL and Ministry of Environment and Forests, India and by other international bodies, stand testimony to its emphasis.

S. No.	Functi onal areas	Name of the experts	Involvement (period and task)	Signature and date
1	AP	Mrs. K. Vijayalakshmi	<ol> <li>Selection of Baseline Monitoring stations based on the wind direction</li> <li>Interpretation of Baseline data by comparing it with standards prescribed by CPCB against the type of area</li> <li>Identification of sources of air pollution and suggesting mitigation measures to minimize impact</li> <li>Period: July 2022 – Till now</li> </ol>	, SAF
2	WP	Dr. A. Dhamodharan	<ol> <li>Selection of baseline Monitoring Locations for Ground water analysis and also identifying nearest surface water to be studied.</li> <li>Interpretation of baseline data collected</li> <li>Identification of impacts based on the baseline study conducted and also to the ground water and nearby surface water due to the proposed project</li> <li>Preparation of suitable and appropriate mitigation plan.</li> <li>Period: July 2022 – Till now</li> </ol>	Am
3	SHW	Dr. A. Dhamodharan	<ol> <li>Identification of nature of solid waste generated</li> <li>Categorization of the generated waste and estimating the quantity of waste to be generated based on the per capita basis. Identification of impacts of SHW on Environment</li> <li>Suggesting suitable mitigation measures by recommending appropriate disposal method for each category of waste generated</li> </ol>	A

Project	Thiru.S.M.Harish Rough Stone Quarry - 2.00.0 Ha	Draft EIA Report
Project Proponent	Thiru.S.M.Harish	
<b>Project Location</b>	Panchakshipuram Village, Hosur Taluk, Krishnagiri District.	

			4. Top soil and refuse management	
			Period: July 2022 – Till now	
4	SE	Mr. S. Pandian	<ol> <li>Primary data collection through the census questionnaire</li> <li>Obtaining Secondary data from authenticated sources and incorporating the same in EIA report.</li> <li>Impact assessment &amp; proposing suitable mitigation plan</li> <li>CSR budget allocation by discussing with the local body and allotting the same for need based activity.</li> </ol>	
			Period: July 2022 – Till now	
			*Involves Public Hearing	
5	EB	Dr. A. Dhamodharan	<ol> <li>Primary data collection through field survey and sheet observation for ecology and biodiversity</li> <li>Secondary Collection through various authenticated sources</li> </ol>	Asplan
			<ul> <li>authenticated sources</li> <li>3. Prediction of anticipated impacts and suggesting appropriate mitigation measures.</li> <li><i>Period: July 2022 – Till now</i></li> </ul>	
6	HG	Dr. T. P. Natesan	<ol> <li>Study of existing surface drainage arrangements in the core and buffer zone, impact due to mining on these drainage courses and suggestion of mitigative measures</li> <li>Determination of groundwater use pattern, development of rainwater harvesting program.</li> <li>Storm water management through garland drainage system.</li> <li>Period: July 2022 – Till now</li> </ol>	
7	GEO	Dr. T. P. Natesan	1. Field survey for assessing regional and local geology, aquifer distribution, Determination of groundwater use pattern, development of rainwater harvesting program. <i>Period: July 2022 – Till now</i>	

Project	Thiru.S.M.Harish Rough Stone Quarry - 2.00.0 Ha	Draft EIA Report
Project Proponent	Thiru.S.M.Harish	
<b>Project Location</b>	Panchakshipuram Village, Hosur Taluk, Krishnagiri District.	

			1. Interpretation of baseline report	100
8	SC	Dr. A.	2. Identification of possible impacts on soil,	A. Shawar
		Dhamodharan	prediction of soil conservation and suggesting	No. 19 Sec.
			suitable mitigation measures.	
			Period: July 2022 – Till now	
			1. Collection of Meteorological data for the	
9	AQ	Mrs. K.	baseline study period	0.0415 19632
	-	Vijayalakshmi	2. Plotting wind rose plot and thereby selecting	CA-F
		vijayalaksiiiii	the monitoring locations based on the wind	Cal
			pattern	
			3. Estimation of sources of air emissions and air	
			quality modeling is done	
			4. Interpretation of the results obtained	
			5. Identification of the impacts and suggesting	
			suitable mitigation measures.	
			Period: July 2022 – Till now	
			1. Selection of monitoring locations	
10	NV	Mrs. K.	2. Interpretation of baseline data	Alex
		Vijayalakshmi	3. Prediction of impacts due to noise pollution	
		vijayalaksiiiii	and suggestion of appropriate mitigation	
			measures	
			Period: July 2022 – Till now	
			1. Collection of Remote sensing satellite data to	
11	LU	Dr. T. P.	study the land use pattern.	Constraint (MAN)
		Natesan	2. Primary field survey and limited field	Contract (1)
		Natesan	verification for land categorization in the study	
			area	
			3. Preparation of Land use map using Satellite	
			data for 10km radius around the project site.	
			Period: July 2022 – Till now	
			1. Identification of the risk	
12	RH	Mrs. K.	2. Interpreting consequence contours	4101
		Vijayalakshmi	3. Suggesting risk mitigation measures	
		, ijayaiaKSiiiiii	Period: July 2022 – Till now	

Project	Thiru.S.M.Harish Rough Stone Quarry - 2.00.0 Ha	Draft EIA Report
Project Proponent	Thiru.S.M.Harish	
<b>Project Location</b>	Panchakshipuram Village, Hosur Taluk, Krishnagiri District.	

#### Declaration by the Head of the accredited consultant organization/ authorized person

I, Dr. A. Dhamodharan, hereby confirm that the above mentioned experts prepared the EIA report of mining project at Survey number 755 (Part) of Panchakshipuram Village, Hosur Taluk, Krishnagiri District, Tamil Nadu State.

I also confirm that the consultant organization shall be fully accountable for any misleading information mentioned in this statement.



Signature:

Name: Dr.A.Dhamodharan Designation: Managing Director Name of the EIA consultant organization: M/s. Eco Tech Labs Private Limited NABET Certificate No: NABET/EIA/2124/SA 0147

Project	Thiru.S.M.Harish Rough Stone Quarry - 2.00.0 Ha	Draft EIA Report
Project Proponent	Thiru.S.M.Harish	
<b>Project Location</b>	Panchakshipuram Village, Hosur Taluk, Krishnagiri District.	

# **EXECUTIVE SUMMARY**

#### 1. Project Background:

The Proposed project total extent area is 2.00.0 Ha, Government land in Panchakshipuram Village of Hosur Taluk, Krishnagiri District. The category of project is B1, It is a Rough stone quarry in Panchakshipuram village. The area is situated on undulated terrain sloping towards Eastern covered with Rough stone which does not sustain any type of vegetation.

The quarry operation is proposed to carry out with conventional open cast semi mechanized mining with 7.0 meter vertical bench with a bench width of 5.0 meter. The Quarry operation involves shallow jack hammer drilling, slurry blasting, loading and transportation.

The quarry operation is proposed up to depth for 50 m below ground level. The Total Geological resources is about 1003534 m<sup>3</sup> of Rough stone. The Mineable Reserves of Rough stone is 552891 m<sup>3</sup>. The year wise production of Rough stone for 5 years is 509227 m<sup>3</sup>.

Mining plan was approved by the Assistant Director (Addl.Charge) Dept. of Geology and Mining, Krishnagiri District vide letter Rc.No.214/2019/Mines dated 11.11.2019. The project area does not fall in Hill Area Conservation Authority region. There is no interstate boundary, CRZ zone, Western Ghats, notified Bird sanctuaries, wild life sanctuaries as per Wild life protection Act 1972, within the radius of 15Km.

#### 2. Nature & Size of the Project

The proposed Rough Stone Quarry over an extent of 2.00.0 Hectares, Government land is located at Panchakshipuram Village of Hosur Taluk, Krishnagiri District.

Mineral intends to quarry	: Rough Stone
District	: Krishnagiri
Taluk	: Hosur
Village	: Panchakshipuram
S. F. Nos.	: 755 (Part)

Project	Thiru.S.M.Harish Rough Stone Quarry - 2.00.0 Ha	Draft EIA Report
Project Proponent	Thiru.S.M.Harish	
<b>Project Location</b>	Panchakshipuram Village, Hosur Taluk, Krishnagiri District.	

Extent

: 2.00.0 Hectares

Table 1:	<b>Brief De</b>	scription	of the	Project
----------	-----------------	-----------	--------	---------

S. No.	Particulars	Details
1	Latitude	12° 35' 17.41" N to 12° 35' 14.55" N
2	Longitude	77° 47' 45.28" E to 77° 47' 40.35" E
3	Site Elevation above MSL	877 m
4	Topography	Undulated terrain
5	Land use of the site	Government Poramboke land
6	Extent of lease area	2.00.0 Ha
7	Nearest highway	SH 17A – Hosur – Denkanikottai – 1.57 km, W
8	Nearest railway station	Kelamangalam Railway Station – 8.15 km, ENE
9	Nearest airport	Hosur Airport – 9.17 km, NNW Kempegowda International Airport – 68.16 km, N
10	Nearest town / city	Town - Denkanikottai (6.57 km, S) City – Hosur (17.15 km, N) District – Krishnagiri (46.01 km, ESE)
11	Rivers / Canal	Nil
12	Lake	<ul> <li>Devaganapalli Lake, 5.87 km, N</li> <li>Denkanikottai Lake, 6.62 km, S</li> <li>Pattlamma Cheruvu Lake, 6.85 km, ENE</li> <li>Pattalamman Lake, 7.24 m, S</li> <li>Nagandahally Lake, 8.56 km, N</li> <li>Achettapalli Lake, 11.13 km, NNE</li> <li>Vannama Lake, 12.04 km, SW</li> <li>Navadhi Lake, 13.11 km, NNE</li> <li>Duglipuram Lake, 13.86 km, S</li> <li>NB Agraharam Lake, 14.25 km, NNE</li> <li>Karapalli Lake, 14.41 km, NNE</li> <li>Thally Lake, 14.81 km, W</li> </ul>

Project	Thiru.S.M.Harish Rough Stone Quarry - 2.00.0 Ha	Draft EIA Report
Project Proponent	Thiru.S.M.Harish	
<b>Project Location</b>	Panchakshipuram Village, Hosur Taluk, Krishnagiri District.	

13	Hills / valleys	Nil in 15 km radius
14	Archaeologically places	Nil in 15 km radius
15	National parks / Wildlife Sanctuaries	Nil in 15 Km radius
16	Reserved / Protected Forests	<ul> <li>Sanamavu R.F., 12.57km, ENE</li> <li>Denkanikottai R.F., 9.92 km, SSE</li> <li>Udedurgam R.F., 12.37km, SE</li> </ul>
17	Seismicity	Proposed Lease area come under Seismic zone-II (low risk area)
18	Defense Installations	Nil in 15 Km radius

#### 3. Need for the Project

- The mining activities as proposed are the backbone of all construction and infrastructure projects as the raw material for construction is available only from such mining. The Rough stone extracted will be transported to be Stone crusher of district Krishnagiri.
- The raw Rough stone as well as the crushed material of stone is in high demand in real estate, construction projects as well as in building construction projects.
- Rough stone is quarried for producing crusher aggregates to the nearby building contractors, road contractors and nearby villagers.
- After quarrying the entire reserves mined out, the area will be used as water reservoir to have an artificial recharge to the nearby wells.
- No damage to the land is caused, no reclamation or back filling is required.

Project	Thiru.S.M.Harish Rough Stone Quarry - 2.00.0 Ha	Draft EIA Report
Project Proponent	Thiru.S.M.Harish	
<b>Project Location</b>	Panchakshipuram Village, Hosur Taluk, Krishnagiri District.	

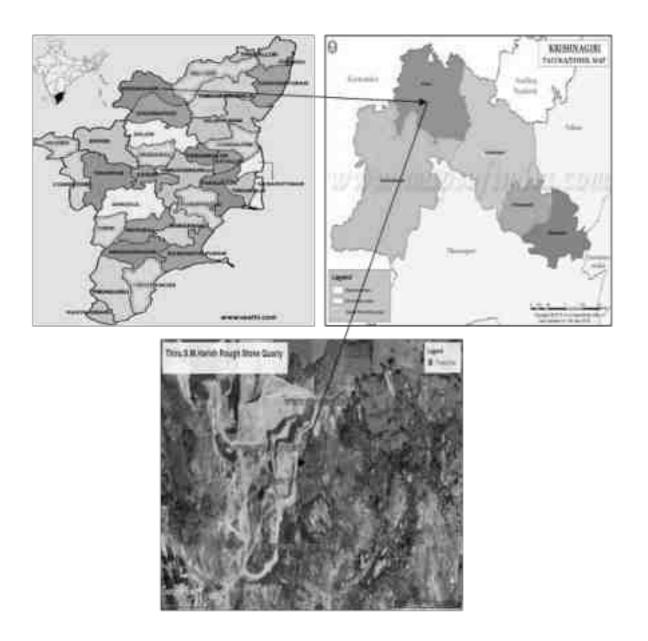


Figure 1: Location Map of the Project Site

Project	Thiru.S.M.Harish Rough Stone Quarry - 2.00.0 Ha	Draft EIA Report
Project Proponent	Thiru.S.M.Harish	
<b>Project Location</b>	Panchakshipuram Village, Hosur Taluk, Krishnagiri District.	



Figure 2: Google Image of the Project Site

#### 4. Charnockite

Charnockite and granitic gneisses are extensively quarried as Rough stone which is used as aggregates for construction of building, laying of roads and for preparation of value added products like hollow blocks, pillar stones, M-sand etc. Charnockite occurs as massive bodies, greyish colour, medium to coarse grained, composed quartz, feldspar and orthopyroxene. At places, metamorphic gneissic banding (alternate dark and black colour) in charnockite is noticed. Top portion, it gives gneissic appearance but 1-5m depth below it is typical charnockite of grey colour.

#### 5. Geological Resources

The Geological Reserve is estimated as 1003534 m3 respectively. The Geological reserve of Rough stone and Top soil is calculated upto a depth of 57m (1m top soil + 56m Rough Stone). Surface Ground Level Above is 9m and Surface Ground Level Below is 48m.

Project	Thiru.S.M.Harish Rough Stone Quarry - 2.00.0 Ha	Draft EIA Report
Project Proponent	Thiru.S.M.Harish	
Project Location	Panchakshipuram Village, Hosur Taluk, Krishnagiri District.	

			(	GEOLO	GICAL RES	SERVES		
Section	Bench	L (m)	W (m)	D (m)	Volume (m <sup>3</sup> )	Reserves in m3 @ 95%	Mine waste in m3 @ 5%	Top Soil in m <sup>3</sup>
	Ι	70	157	1				10990
	II	70	96	3	20160	19152	1008	
	III	70	157	7	76930	73084	3846	
	IV	70	157	7	76930	73084	3846	
XY-AB	V	70	157	7	76930	73084	3846	
	VI	70	157	7	76930	73084	3846	
	VII	70	157	7	76930	73084	3846	
	VIII	70	157	7	76930	73084	3846	
	IX	70	157	7	76930	73084	3846	
	ТО	TAL			558670	530740	27930	10990
	I	64	131	1				8384
	II	64	76	7	34048	32346	1702	
	III	64	131	7	58688	55754	2934	
	IV	64	131	7	58688	55754	2934	
XY-CD	V	64	131	7	58688	55754	2934	
	VI	64	131	7	58688	55754	2934	
	VII	64	131	7	58688	55754	2934	
	VIII	64	131	7	58688	55754	2934	
	IX	64	131	7	58688	55754	2934	
	ТО	TAL		•	444864	422624	22240	8384
	GRANI	D TOT	AL		1003534	953364	50170	19374

Project	Thiru.S.M.Harish Rough Stone Quarry - 2.00.0 Ha	Draft EIA Report
Project Proponent	Thiru.S.M.Harish	
<b>Project Location</b>	Panchakshipuram Village, Hosur Taluk, Krishnagiri District.	

Table 5. Milleable Reserves	Table 3.	Mineable Reserves
-----------------------------	----------	-------------------

MINEABLE RESERVES								
Section	Bench	L (m)	W (m)	D (m)	Volume in m <sup>3</sup>	Recoverable Reserves in m <sup>3</sup> @ 95%	Mine waste in m <sup>3</sup> @ 5%	Top Soil in m <sup>3</sup>
	Ι	70	157	1				10990
	II	70	96	3	20160	19152	1008	
	III	70	137	7	67130	63774	3356	
	IV	70	127	7	62230	59119	3111	
XY-AB	V	70	117	7	57330	54464	2866	
	VI	70	107	7	52430	49809	2621	
	VII	70	97	7	47530	45154	2376	
	VIII	70	87	7	42630	40499	2131	
	IX	70	77	7	37730	35844	1886	
	ТО	TAL		L	387170	367815	19355	10990
	Ι	64	131	1				8384
	II	64	76	7	34048	32346	1702	
	III	54	109	7	41202	39142	2060	
	IV	49	99	7	33957	32259	1698	
XY-CD	V	44	89	7	27412	26041	1371	
	VI	39	79	7	21567	20489	1078	
	VII	34	69	7	16422	15601	821	
	VIII	29	59	7	11977	11378	599	
	IX	24	49	7	8232	7820	412	
	TO	TAL			194817	185076	9741	8384
	GRANI	D TOT	AL		581987	552891	29096	19374

Project	Thiru.S.M.Harish Rough Stone Quarry - 2.00.0 Ha	Draft EIA Report
Project Proponent	Thiru.S.M.Harish	
<b>Project Location</b>	Panchakshipuram Village, Hosur Taluk, Krishnagiri District.	

	Y	EARWI	SE DE	VELO	PMENT AN	D PRODUCT	ION	
Section	Bench	L (m)	W (m)	D (m)	Volume in m <sup>3</sup>	Rough stone Reserves in m <sup>3</sup> @ 95%	<b>Mine</b> waste in m <sup>3</sup> @ 5%	Top Soil in m <sup>3</sup>
	Ι	70	157	1				10990
	II	70	96	3	20160	19152	1008	
I YEAR	III	70	137	7	67130	63774	3356	
TILAK	Ι	64	131	1				8384
	II	64	76	7	34048	32346	1702	
	III	54	109	7	41202	39142	2060	
	ТОТ	AL			162540	154414	8126	19374
II YEAR	IV	70	127	7	62230	59119	3111	
II I LAK	IV	49	99	7	33957	32259	1698	
	ТОТ	AL			96187	91378	4809	
III YEAR	V	70	117	7	57330	54464	2866	
III I LAK	V	44	89	7	27412	26041	1371	
	TOT	TAL			84742	80505	4237	
IV YEAR	VI	70	107	7	52430	49809	2621	
IV ILAK	VI	39	79	7	21567	20489	1078	
	TOT	TAL			73997	70298	3699	
	VII	70	97	7	47530	45154	2376	
	VIII	70	87	7	42630	40499	2131	
V YEAR	VII	34	69	7	16422	15601	821	
	VIII	29	59	7	11977	11378	599	
	ТОТ	AL	I	I	118559	112632	5927	
	GRAND	TOTA	Ĺ		536025	509227	26798	19374

 Table 4. Year wise Production Plan

Project	Thiru.S.M.Harish Rough Stone Quarry - 2.00.0 Ha	Draft EIA Report
Project Proponent	Thiru.S.M.Harish	
<b>Project Location</b>	Panchakshipuram Village, Hosur Taluk, Krishnagiri District.	

#### 6. Mining

#### **Opencast mining**

The quarry operation is proposed to carry out with conventional open cast semi mechanized mining with 7.0 meter vertical bench with a bench width of 5.0 meter. The Quarry operation involves shallow jack hammer drilling, slurry blasting, loading and transportation.

#### **Process Description**

- > The reserves and resource are arrived based upon the Geological investigation
- > Removal of Topsoil by Excavators and directly Loaded Into Tippers.
- > Removal of Rough stone & Gravel by Excavators by Drilling and Blasting.
- > Shallow Drilling With Jackhammer of 32mm Dia.
- > Minimum Blasting With Class 2 Explosives.
- > Loading of Rough stone & Gravel By Excavators Into Tippers.

#### 7. Water Requirement

Total water requirement for the mining project is 2.0 KLD. Domestic water will be sourced from nearby Panchakshipuram Village and other water will be source from nearby road tankers supply.

Purpose	Quantity	Source
Drinking Water	1.0 KLD	Packaged Drinking water vendors available in Panchakshipuram village which is about 2.48 Km NW from the project site.
Green belt	0.5 KLD	Other domestic activities through road tankers supply.
Dust suppression	0.5 KLD	From road tankers supply.
Total	2.0 KLD	

Table 4. Water Balance

Project	Thiru.S.M.Harish Rough Stone Quarry - 2.00.0 Ha	Draft EIA Report
Project Proponent	Thiru.S.M.Harish	
<b>Project Location</b>	Panchakshipuram Village, Hosur Taluk, Krishnagiri District.	

#### 8. Man Power

Total manpower required for the project is approximately 18 persons. Workers will be from nearby villages.

1.	Skilled	Operator	2 Nos			
		Mechanic	1 No.			
		Blaster/Mat	1 No.			
2.	Semi – skilled	Driver	2 Nos			
3.	Unskilled	Musdoor /	5 Nos			
		Labours				
	3 Nos					
	1 No					
4	3 Nos					
	Total					

#### Table 5. Man Power

No child less than 18 years will be entertained during quarrying operations.

### 9. Solid Waste Management

#### Table 6 Solid Waste Management

S. No	Туре	Quantity	Disposal Method	
1	Organic	3.24 kg/day	Municipal bin including	
			food waste	
2	Inorganic	4.86 kg/day	TNPCB authorized	
			recyclers	

As per CPCB guidelines: MSW per capita/day =0.45 kg/day

Project	Thiru.S.M.Harish Rough Stone Quarry - 2.00.0 Ha	Draft EIA Report
Project Proponent	Thiru.S.M.Harish	
<b>Project Location</b>	Panchakshipuram Village, Hosur Taluk, Krishnagiri District.	

#### Table 7 500m Radius Cluster Mine

#### 1) Existing quarries:

<b>S.</b>	Name of the lessee /	Village & Taluk	S. F. No.	Extent	Lease Period	
No.	Permit Holder	v mage & Taluk	<b>5. F. NO.</b>	Extent	Lease Periou	
1.	Tvl.M.M.Blue	Panchakshipuram	755 (Part 2)	4.80.0	22.08.2016 to	
	Metals	& Hosur			21.08.2026	

#### 2) Abandoned/Old quarries:

S. No.	Name of the applicant	Village & Taluk	<b>S. F. No.</b>	Extent	
Nil					

#### 3) Details of Proposed quarries:

S. No.	Name of the applicant	Village & Taluk	S. F. No.	Extent	Lease Status
1	Thiur.S.M.Harish	Panchakshipuram & Hosur	755 (Part)	2.00.0	Precise area given (Instant Proposal)

#### 4) Details of other proposed/applied area:

S. No.	Name of the applicant	Village & Taluk	S. F. No.	Extent	Lease Status
		Nil			

The Total extent of the Existing / Lease expired / Proposed quarries are 6.80.0 Ha

#### 10. Land Requirement

The total extent area of the project is 2.00.0 Ha, Government Poramboke land in Panchakshipuram Village of Hosur Taluk, Krishnagiri District.

#### Table 8 Land Use Breakup

Project	Thiru.S.M.Harish Rough Stone Quarry - 2.00.0 Ha	Draft EIA Report
Project Proponent	Thiru.S.M.Harish	
<b>Project Location</b>	Panchakshipuram Village, Hosur Taluk, Krishnagiri District.	

SL. NO.	LAND USE	PRESENT AREA (HECT)	AREA IN USE DURING THE QUARRYING PERIOD (HECT)
1.	Area under Quarrying	Nil	1.60.0
2.	Infrastructure	Nil	0.01.0
3.	Roads	0.01.0	0.01.0
4.	Green Belt	Nil	0.38.0
5.	Unutilized	1.99.0	Nil
	Total	2.00.0Ha	2.00.0Ha

#### 11. Human Settlement

There are no habitations within 500m radius. There are villages located in this area within 5km radius of the quarry.

#### Table 9 Habitation

S. No.	Direction	Name of the Village	Approximate	Approximate
5. INU.	Direction	Thank of the vinage	Distance	population
1	North	Nagappan Agraharam	350	1.8 Km
2	East	Anekollu	300	3.0 Km
3	South	Samy puram	250	3.3 km
4	West	Panchakshipuram	300	2.0 km

#### 12. Power Requirement

The proposed rough stone quarrying does not required any power supply for the quarrying operation.16 Litres diesel per hour required for excavator whenever needed.

#### 13. Scope of the Baseline Study

This chapter contains information on existing environmental scenario on the following parameters.

Project	Thiru.S.M.Harish Rough Stone Quarry - 2.00.0 Ha	Draft EIA Report
Project Proponent	Thiru.S.M.Harish	
Project Location	Panchakshipuram Village, Hosur Taluk, Krishnagiri District.	

- 1. Micro-Meteorology
- 2. Water Environment
- 3. Air Environment
- 4. Noise Environment
- 5. Soil / Land Environment
- 6. Biological Environment
- 7. Socio-economic Environment

#### 13.1 Micro - Meteorology

Meteorology plays a vital role in affecting the dispersion of pollutants, once discharged into the atmosphere. Since meteorological factors show wide fluctuations with time, meaningful interpretation can be drawn only from long-term reliable data.

- i) Average Minimum Temperature :  $28 \ {}^{0}C$
- ii) Average Maximum Temperature. :  $36 \, {}^{0}C$
- iii) Average Annual Rainfall of the area: 274.7 mm

#### 13.2 Air Environment

Ambient air monitoring was carried out on monthly basis in the surrounding areas of the Mine Lease area to assess the ambient air quality at the source. To know the ambient air quality at a larger distance i.e. in the study area of 5 km. radius, air quality survey has been conducted at 5 locations. Major air pollutants like Particulate Matter (PM10), Sulphur Dioxide (SO2), and Nitrogen Dioxide (NO2) were monitored and the results are summarized below.

The baseline levels of PM10 (63-39  $\mu$ g/m<sup>3</sup>), PM2.5 (30-17  $\mu$ g/m<sup>3</sup>), SO2 (13-4 $\mu$ g/m<sup>3</sup>), NO2 (29-10  $\mu$ g/m<sup>3</sup>), all the parameters are well within the standards prescribed by National Ambient Air Quality during the study period from July 2022 to September 2022.

#### 13.3 Noise Environment

Ambient noise levels were measured at 5 locations around the proposed project site. The maximum Day noise and Night noise were found to be 61 dB(A) and 49 dB(A) respectively in Alenatham Govt.

Project	Thiru.S.M.Harish Rough Stone Quarry - 2.00.0 Ha	Draft EIA Report
Project Proponent	Thiru.S.M.Harish	
<b>Project Location</b>	Panchakshipuram Village, Hosur Taluk, Krishnagiri District.	

School. The minimum Day Noise and Night noise were 38 dB(A) and 30 dB(A) respectively which was observed in Project Site.

#### 13.4 Water Environment

- The average pH ranges from 7.12-7.96
- TDS value varied from 651 mg/l to 830 mg/l
- Hardness varied from 374.2 to 479.2 mg/1
- Chloride varied from 64.6 to 127.2 mg/l

#### 13.5 Land Environment

The analysis results shows that the majority of soil in the project and surrounding area is slightly alkaline in nature and pH value ranges from 7.26 to 8.14 with organic matter 3.6 % to 5.2 %. The concentration of Nitrogen, Phosphorus & Potassium has been found to be in good amount in the soil samples.

#### 13.6 Biological Environment

The proposed Mining lease area is mostly dry barren ground with small shrubs and bushes. No specific endangered flora & fauna exist within the mining lease area.

#### 14. Rehabilitation/ Resettlement

- The overall land of the mine is Government Poramboke land. There are no displacement of the population within the project area and adjacent nearby area. Social development of nearby villages will be considered in this project.
- The mine area does not cover any habitation. Hence the mining activity does not involve any displacement of human settlement.

#### 15. Greenbelt Development

1. The development of greenbelt in the peripheral buffer zone of the mine area.

Project	Thiru.S.M.Harish Rough Stone Quarry - 2.00.0 Ha	Draft EIA Report
Project Proponent	Thiru.S.M.Harish	
<b>Project Location</b>	Panchakshipuram Village, Hosur Taluk, Krishnagiri District.	

2. Green belt has been recommended as one of the major component of Environmental Management Plan, which will improve ecology, environment and quality of the surrounding area.

3. Local trees like Casuarina & Tamarind etc. will be planted along the lease boundary and avenues as well as over Non-active dumps at a rate of 100 trees per annum with interval 5m.

4. The rate of survival expected to be 80% in this area

Year	Name of species	No of species	Spacing	Survival
2023	Casuarina & Tamarind	100	5m	80%
2024	Casuarina & Tamarind	100	5m	80%
2025	Casuarina & Tamarind	100	5m	80%
2026	Casuarina & Tamarind	100	5m	80%
2027	Casuarina & Tamarind	100	5m	80%
	Total	500		

#### Table 10 Plantation/ Afforestation Program

#### 16. Anticipated Environmental Impacts

#### 16.1 Air Environment and Mitigation Measures

- 1. Water sprinkling will be done on the roads & unpaved roads.
- 2. Proper mitigation measures like water sprinkling will be adopted to control dust emissions.
- 3. Plantation will be carried out on approach roads, solid waste site & nearby mine premises.
- 4. To control the emissions regular preventive maintenance of equipments will be carried out.

#### 16.2 Noise Environment and Mitigation Measures

- 1. Periodical monitoring of ambient noise will be done as per CPCB guidelines.
- 2. No other equipment except the transportation vehicles and excavator for loading will be allowed.

3. Noise generated by these equipments shall be intermittent and does not cause much adverse impact

## 17. Responsibilities for Environmental Management Cell (EMC)

The responsibilities of the EMC include the following:

Project	Thiru.S.M.Harish Rough Stone Quarry - 2.00.0 Ha	Draft EIA Report
Project Proponent	Thiru.S.M.Harish	
<b>Project Location</b>	Panchakshipuram Village, Hosur Taluk, Krishnagiri District.	

- i. Environmental Monitoring of the surrounding area
- ii. Developing the green belt/Plantation
- iii. Ensuring minimal use of water
- iv. Proper implementation of pollution control measures

#### 18. Environmental Monitoring Program

A monitoring schedule with respect to Ambient Air Quality, Water & Wastewater Quality, Noise Quality as per Tamil Nadu State Pollution Control Board (TNPCB), shall be maintained.

#### 19. Project Cost

The total project cost is **Rs.1,86,45,000** for deployment of machinery and creation of infrastructural facilities like approach road, Mine office / Workers Shed, First Aid Room etc., including electrifications and water supply

S. No.	Description	Cost	
1	Fixed Asset Cost	1,53,20,000	
2	Operational Cost	30,00,000	
3	EMP Cost	3,25,000	
	Total	1,86,45,000	

**Table 11 Project Cost details** 

#### 20. Corporate Environmental Responsibility

The Corporate Environment Responsibility (CER) fund will be provided to the below activity.

C No		CER
S.No.	CER Activity	(Rs.)
1	Providing Solar powered smart classroom, Computer, Plumbing	
1.	work for school, providing wash basins for school, Greenbelt	5,00,000

Table 12 CER Cost

Project	Thiru.S.M.Harish Rough Stone Quarry - 2.00.0 Ha	Draft EIA Report
Project Proponent	Thiru.S.M.Harish	
<b>Project Location</b>	Panchakshipuram Village, Hosur Taluk, Krishnagiri District.	

development, Toilet rooms for students in Panchayat Union Middle School, Karupalli Village, Krishnagiri District.

#### 21. Benefits of the Project

- There is positive impact on socio-economics of people living in the villages. Mining operations in the subject area has positive impact by providing direct and indirect jobs opportunities
- The project is environmentally compatible, financially viable and would be in the interest of construction industry thereby indirectly benefiting the masses.
- Quarrying in this area is not going to have any negative impact on the social or cultural life of the villagers in the near vicinity.

Project	Thiru.S.M.Harish Rough Stone Quarry - 2.00.0 Ha	Draft EIA Report
Project Proponent	Thiru.S.M.Harish	
<b>Project Location</b>	Panchakshipuram Village, Hosur Taluk, Krishnagiri District.	

# 1 Introduction

#### 1.1 Preamble

Environment Impact Assessment (EIA) is a process used to identify the environmental, social & economic impacts of a project prior to decision making. It is a decision-making tool, which guides the project proponent in taking appropriate decisions for proposed projects. It aims to predict environmental impacts at an early stage of project planning and design, find ways and means to reduce adverse impacts, shape projects to suit the local environment and present the prediction options to the proponent. By using EIA, both environmental & economic benefits can be achieved. By considering environmental effects - prediction & mitigation, early benefits in project planning, protection of the environment, optimum utilization of resources, thus saving overall time & cost of the project. EIA also lessens conflicts by promoting community participation, informs project proponent, and helps to lay the base for environmentally sound projects.

The Ministry of Environment & Forests, Govt. of India, made environmental clearance (EC) for certain development projects mandatory through its notification of 27/01/1994 under the Environment Protection Act, 1986 and subsequently the MoEF came out with Environment Impact Notification, S.O.1533(E), and dt.14/09/2006. It has been made mandatory to obtain environmental clearance for different kinds of developmental projects (Schedule-1 of notification). The proposed project falls under item 1(a) of the EIA notification, 2006.

#### **1.2 General Information on Mining of Minerals**

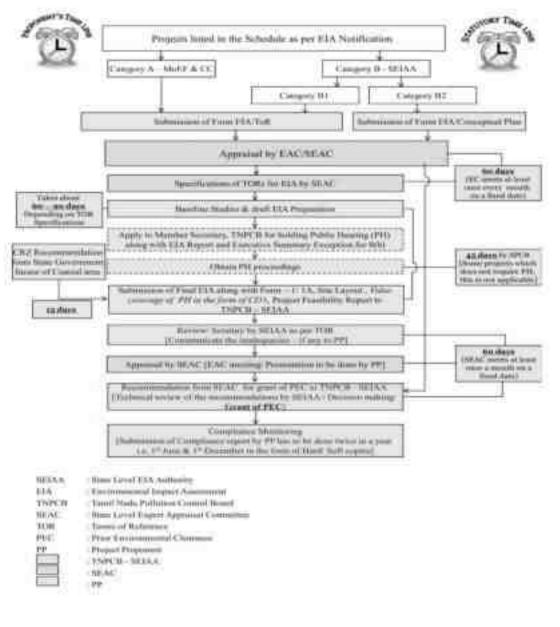
Krishnagiri District is covered with wide range of metamorphic rocks of peninsular gnessic complex. These rock formations occur as massive hillocks all over the district in government lands and patta lands, and extensively weathered formations are overlined by soil / alluvium deposits with an average thickness of 1 to 5mts. Granite deposits suitable for the production of Jelly, cut stones and Pillar Stones are available throughout the Krishnagiri District. Granites are widely used in this district as building stones, boulders, cut stones and for the production of Jelly, M.Sand, Crusher Dust. The rock products which are produced not only used in the Krishnagiri District alone but also transported to the neighboring districts. These products enter into the market in different parts of the country.

Project	Thiru.S.M.Harish Rough Stone Quarry - 2.00.0 Ha	Draft EIA Report
Project Proponent	Thiru.S.M.Harish	
<b>Project Location</b>	Panchakshipuram Village, Hosur Taluk, Krishnagiri District.	

#### **1.3 Environmental Clearance**

As per EIA Notification, 2006 and its subsequent amendments (O.M vide No.F.No.L-11011/175/2018-IA-II(M) Govt of India MOEF&CC on December 12th 2018) project comes under category B1 cluster & schedule 1(a) under item 1

The proposed project is categorized under Category "B1" 1(a) (Cluster) - {Mining of Minerals} as the 500m radius area is more than 5 Ha including the mine lease area. Hence, the project will be considered at SEAC, Tamil Nadu.



Project	Thiru.S.M.Harish Rough Stone Quarry - 2.00.0 Ha	Draft EIA Report
<b>Project Proponent</b>	Thiru.S.M.Harish	
<b>Project Location</b>	Panchakshipuram Village, Hosur Taluk, Krishnagiri District.	

#### 1.4 Terms of Reference (ToR)

The terms of Reference has been issued by SEAC TN vide Letter No. SEIAA-TN/F. No. 9295/SEAC/ToR-1241/2022 Dated: 29.08.2022. 44 additional ToR points were recommended by SEAC TN in addition to the Standard ToR Points. The replies for the same were addressed in this report.

1.5 Post Environmental Clearance Monitoring

# 1.5.1 Methodology adopted

Post project monitoring will be carried out as per conditions stipulated in environmental clearance letter issued by SEIAA, consent issued by SPCB as well as according to CPCB guidelines. The lease area is considered as core zone and the area lying within 10 km radius from the lease boundary is considered as buffer zone, where some impacts may be observed on physical and biological environment. In the buffer zone slight impact may be observed and that too is occasional.

S. No.	Description	Frequency of Monitoring
1.	Ambient Air Quality Monitoring	Quarterly/ Half Yearly
2.	Water level & Quality Monitoring	Quarterly/ Half Yearly
3.	Noise Level Monitoring	Quarterly/ Half Yearly
4.	Soil Quality Monitoring	Yearly
5.	Medical Check-up	Yearly

# Table 1-1: Post Environmental Clearance Monitoring

# 1.6 Generic Structure of the EIA Document

*Chapter 1:* Introduction. This chapter contains the general information on the mining of minerals, major sources of environmental impacts in respect of mining projects and details of environmental clearance process.

*Chapter 2:* Project Description. In this chapter the proponent should also furnish detailed description of the proposed project, such as the type of the project, need for the project, project location, layout, project activities during construction and operational phases, capacity of the project, project operation i.e., land availability, utilities (power and water supply) and infrastructure facilities such as roads, railways, housing and other requirements. If the project site is near a sensitive area it is to be mentioned clearly

Project	Thiru.S.M.Harish Rough Stone Quarry - 2.00.0 Ha	Draft EIA Report
Project Proponent	Thiru.S.M.Harish	
<b>Project Location</b>	Panchakshipuram Village, Hosur Taluk, Krishnagiri District.	

why an alternative site could not be considered. The project implementation schedule, estimated cost of development as well as operation etc should be also included.

*Chapter 3:* Analysis of Alternatives (Technology and Site). This chapter gives details of various alternatives both in respect of location of site and technologies to be deployed, in case the initial scoping exercise considers such a need.

*Chapter 4:* Description of Environment. This chapter should cover baseline data in the project area and study area.

*Chapter 5:* Impact Analysis and mitigation measures. This chapter describes the anticipated impacts on the environment and mitigation measures. The method of assessment of impacts including studies carried out, modelling techniques adopted to assess the impacts where pertinent should be elaborated in this chapter. It should give the details of the impacts on the baseline parameters, both during the construction and operational phases and suggests the mitigation measures to be implemented by the proponent.

*Chapter 6:* Environmental Monitoring Program. This chapter should cover the planned environmental monitoring program. It should also include the technical aspects of monitoring the effectiveness of mitigation measures.

*Chapter 7:* Additional Studies. This chapter should cover the details of the additional studies required in addition to those specified in the ToR and which are necessary to cater to more specific issues applicable to the particular project.

*Chapter 8:* Project Benefits. This chapter should cover the benefits accruing to the locality, neighbourhood, region and nation as a whole. It should bring out details of benefits by way of improvements in the physical infrastructure, social infrastructure, employment potential and other tangible benefits.

*Chapter 9:* Environmental Cost Benefit Analysis. This chapter should cover on Environmental Cost Benefit Analysis of the project.

*Chapter 10:* Environmental Management Plan. This chapter should comprehensively present the Environmental Management Plan (EMP), which includes the administrative and technical setup, summary matrix of EMP, the cost involved to implement the EMP, both during the construction and operational phase and provisions made towards the same in the cost estimates of project construction

Project	Thiru.S.M.Harish Rough Stone Quarry - 2.00.0 Ha	Draft EIA Report
Project Proponent	Thiru.S.M.Harish	
<b>Project Location</b>	Panchakshipuram Village, Hosur Taluk, Krishnagiri District.	

and operation. This chapter should also describe the proposed post-monitoring scheme as well as interorganizational arrangements for effective implementation of the mitigation measures.

*Chapter 11:* Summary and Conclusions. This chapter gives the summary of the full EIA report condensed to ten A-4 size pages at the maximum. It should provide the overall justification for implementation of the project and should explain how the adverse effects have been mitigated.

*Chapter 12:* Disclosure of Consultants. This chapter should include the names of the consultants engaged with their brief resume and nature of consultancy rendered.

**1.7 Details of Project Proponent** 

Project Proponent	: Thiru.S.M.Harish
Status of the Proponent	: Individual
Proponent's Name & Address	: Thiru.S.M.Harish,
	S/o. Muniraj,
	D.No.2/159, H-Settipalli Village,
	J.Karupalli Post,
	Denkanikottai Taluk
	Krishnagiri District-635 113.

#### 1.8 Brief Description of the Project

### 1.8.1 Project Nature, Size & Location

As per EIA Notification, 2006 and its subsequent amendments (O.M vide No.F.No.L-11011/175/2018-IA-II(M) Govt of India MOEF&CC on December 12th 2018) project comes under category B1 cluster & schedule 1(a) under item 1.

Proposed proposal pertains to rough stone mining project by semi mechanized open cast method on allotted mine lease area at Panchakshipuram Village, Hosur Taluk of Krishnagiri District, Tamil Nadu. It is an Undulated terrain. The total allotted mine lease for the proposed project is 2.00.0 Ha with their maximum production capacity i.e. 509227m<sup>3</sup> of Rough Stone for (Sixty months) Five years only.

Project	Thiru.S.M.Harish Rough Stone Quarry - 2.00.0 Ha	Draft EIA Report
<b>Project Proponent</b>	Thiru.S.M.Harish	
<b>Project Location</b>	Panchakshipuram Village, Hosur Taluk, Krishnagiri District.	

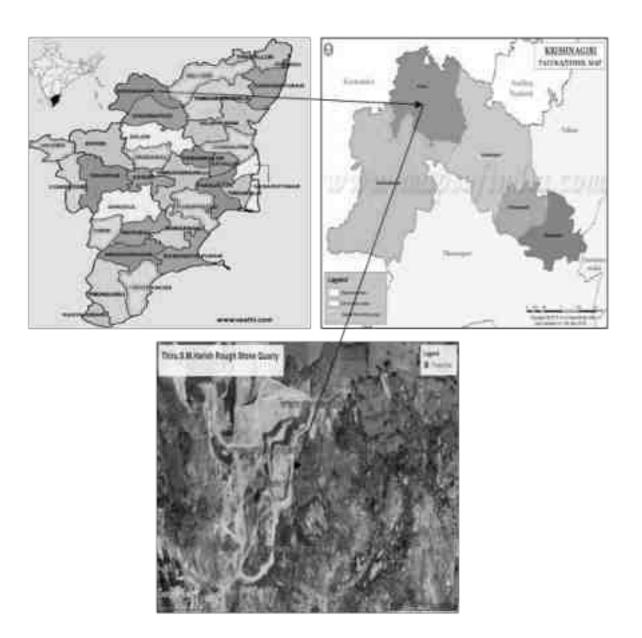


Figure 1-1: Location Map of the Project site

Project	Thiru.S.M.Harish Rough Stone Quarry - 2.00.0 Ha	Draft EIA Report
Project Proponent	Thiru.S.M.Harish	
Project Location	Panchakshipuram Village, Hosur Taluk, Krishnagiri District.	

# 2 **Project Description**

This chapter furnishes detailed description of the proposed project, such as the type of the project, need for the project, project location, layout, project activities during mining, capacity of the project, project operation i.e., land availability, utilities (power and water supply) and infrastructure facilities such as roads, railways, housing and other requirements. The project implementation schedule estimated cost for carrying out entire mining activity is included.

### 2.1 General

Proposed proposal pertains to rough stone mining project by open cast semi mechanized method on allotted mine lease area at Panchakshipuram Village, Hosur Taluk of Krishnagiri District, Tamil Nadu. It is an Undulated terrain. We have obtained mining plan approval from the Assistant Director (Addl.Charge) Dept. of Geology and Mining, Krishnagiri for 2.00.0 Ha land area in the S.F.No. 755 (Part) for a proposed mining depth of 50m below ground level and five years production of 5,09,227m<sup>3</sup> of Rough Stone.

# Type of the project:

As per EIA Notification, 2006 and its subsequent amendments (O.M vide No.F.No.L-11011/175/2018-IA-II(M) Govt of India MOEF&CC on December 12th 2018) project comes under category B1 cluster & schedule 1(a) under item 1. The project required to be appraised at state level by State Environment Impact Assessment Authority, Tamil Nadu. Environment Clearance study will involve preparation of final EIA report on the basis of baseline & impact assessment study is carried out. Also, before appraisal, under 7(III) of EIA notification 2006, the project involves the Public Consultation and the same will be conducted under SPCB (TN) in Krishnagiri District. The proceedings of the same has been incorporated in the Final EIA Report.

The mines within 500m radius from the project site is listed below.

Project	Thiru.S.M.Harish Rough Stone Quarry - 2.00.0 Ha	Draft EIA Report
Project Proponent	Thiru.S.M.Harish	
<b>Project Location</b>	Panchakshipuram Village, Hosur Taluk, Krishnagiri District.	

### Table 2-1: Quarry within 500m Radius

# 1) Existing quarries:

S. No	Name of the lessee / . Permit Holder	Village & Taluk	S. F. No.	Extent	Lease Period
1.	Tvl.M.M.Blue	Panchakshipuram	755 (Part 2)	4.80.0	22.08.2016 to
	Metals	& Hosur			21.08.2026

### 2) Details of abandoned/old quarries:

S. No.	Name of the lessee / Permit Holder	Village & Taluk	S. F. No.	Extent	Lease Period
		Nil			

# 3) Details of proposed quarries:

S.	Name of the lessee /	Village & Taluk	S. F. No.	Extent	Lease Period
No.	Permit Holder		<b>5. F.</b> INU.	Extent	Lease renou
1.	Thiru.S.M.Harish	Panchakshipuram	755 (Part)	2.00.0	Precise area
		& Hosur			given <b>Instant</b>
					Proposal

# 4) Details of applied area:

S. No.	Name of the lessee / Permit Holder	Village & Taluk	<b>S. F. No.</b>	Extent	Lease Period
		Nil			

The Total extent of the Existing / Lease expired / Proposed quarries are 6.80.0 Ha

Project	Thiru.S.M.Harish Rough Stone Quarry - 2.00.0 Ha	Draft EIA Report
Project Proponent	Thiru.S.M.Harish	
<b>Project Location</b>	Panchakshipuram Village, Hosur Taluk, Krishnagiri District.	

# 2.1.1 Need for the project:

The said project plays a significant role in the domestic as well as infrastructural market. To achieve a huge infrastructure being envisaged by Government of India, particularly in road and housing sector, there is a need for basic building materials, the Rough stone form the primary building material.

Rough stone is one of the most valuable natural building materials. Aggregates are mostly used for building roads and footpaths. Aggregates – stone used for its strong physical properties – crushed and sorted into various sizes for use in concrete, coated with bitumen to make asphalt or used 'dry' as bulk fill in construction. Mostly used in roads, concrete and building products. Aggregates represent about 98% of quarry output, most of which is used in road construction, maintenance and repair. Much of this goes to the production of asphalt; the remainder is used 'dry' without the addition of other materials to provide a sturdy base for roads.

A vast range of minerals of Economic importance are reported from the Krishnagiri District. They include Apatite, Corundum Copper, Gold, Iron Ore, Limestone, Kankar, Vermiculite and Dimensional Stones. Of them, the gold occurrence is in the Veppanapalli area. The gold mineralization in Veppanapalli area is studied in detail by the Geological Survey of India. The gold mineralization in Veppanapalli area is confined to the silicified zones showing gold values between 0.3 and 2.6 g/t. For good dimensional stones, this district is unique in possessing both Multi Coloured and black granite occurrences. The Multi Coloured granite named as "Paradiso" is extensively quarried in Chendarapalli – Sulamalai – Modikuppam - Velampatti belt. The Hosur- Denkanikottai belt is endowed with Multi Coloured granite deposits. The black granite deposits of Krishnagiri, Hosur and Denkanikottai taluks contains potential deposits of black granite.

### 2.2 Brief Description of the project

S. No.	Description	Details
1	Project Name	Proposed Rough Stone Quarry-2.00.0 Ha
2	Proponent	Thiru.S.M.Harish
3	Mining Lease Area Extent	2.00.0 Ha

Project	Thiru.S.M.Harish Rough Stone Quarry - 2.00.0 Ha	Draft EIA Report
Project Proponent	Thiru.S.M.Harish	
<b>Project Location</b>	Panchakshipuram Village, Hosur Taluk, Krishnagiri District.	

4	Location	S.F.No.755 (Part) of Panchakshipuram Village, Hosur Taluk, Krishnagiri District.
5	Latitude	12° 35' 17.41" N to 12° 35' 14.55" N
6	Longitude	77° 47' 45.28" E to 77° 47' 40.35" E
7	Topography	Undulated terrain
8	Site Elevation above MSL	≃ 877 m
9	Topo sheet No.	57-H/14
10	Minerals of Mine	Rough Stone
11	Proposed production of Mine	Proposed capacity of Rough Stone: 509227 m <sup>3</sup>
12	Ultimate depth of Mining	50 m below ground level (9 m AGL & 41 m BGL)
13	Method of Mining	Open cast semi-mechanized mining
14	Water demand	2.00 KLD
15	Source of water	Water will be supplied through tankers supply
16	Man power	18 Nos
17	Mining Lease	Precise Area Communication Letter received from District Collector, Krishnagiri vide letter Rc.No.214/2019/Mines, dated 13.06.2019
18	Mining Plan Approval	Mining Plan was approved by The Assistant Director (Addl.Charge), Dept. of Geology & Mining, Krishnagiri vide letter Rc.No.214/2019/Mines, dated 11.11.2019
19	Production details	Geological reserves of Rough Stone : 1003534 m <sup>3</sup> Proposed year wise production of Rough Stone : 509227 m <sup>3</sup>
20	Boundary Fencing	7.5m barrier all along the boundary, Fencing will be provided.
21	Disposal of overburden	The Top Soil of the lease area is 19374 m3. Topsoil will be utilized for the formation of mine roads, construction of bund and Afforestation purposes.
22	Ground water	The quarry operation is proposed up to a depth of <b>50m</b> below ground level (9 m AGL & 41 m

Project	Thiru.S.M.Harish Rough Stone Quarry - 2.00.0 Ha	Draft EIA Report
Project Proponent	Thiru.S.M.Harish	
<b>Project Location</b>	Panchakshipuram Village, Hosur Taluk, Krishnagiri District.	

		BGL). The water table is below <b>65m</b> from ground level which is observed from the nearby open wells and bore wells. Hence the ground water will not be affected in any manner due to the quarrying operation during	
23	Habitations within 500m	the entire lease period. There is no Habitation within 500m radius of	
23	radius of the Project Site	the project site.	
24	Drinking water	Water will be supplied through tankers from	
		Panchakshipuram Village which is 2.48 km,	
		NW from the project site.	

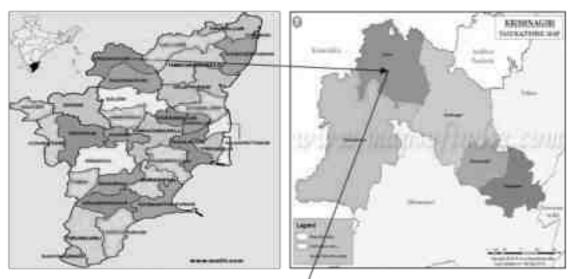




Figure 2-1: Location Map of the Project Site

Project	Thiru.S.M.Harish Rough Stone Quarry - 2.00.0 Ha	Draft EIA Report
Project Proponent	Thiru.S.M.Harish	
<b>Project Location</b>	Panchakshipuram Village, Hosur Taluk, Krishnagiri District.	



Figure 2-2: Google Earth Image of the Project Site

### 2.2.1 Site Connectivity:

The site is connected to SH 17A (Hosur-Denkanikottai) – 1.57 km towards West side.

Project	Thiru.S.M.Harish Rough Stone Quarry - 2.00.0 Ha	Draft EIA Report
Project Proponent	Thiru.S.M.Harish	
<b>Project Location</b>	Panchakshipuram Village, Hosur Taluk, Krishnagiri District.	



Figure 2-3: Site Connectivity

### 2.3 Location Details:

# Table 2-3: Location Details

S. No.	Particulars	Details
1.	Latitude	12° 35' 17.41" N to 12° 35' 14.55" N
2.	Longitude	77° 47' 45.28" E to 77° 47' 40.35" E
3.	Site Elevation above MSL	877 m
4.	Topography	Undulated terrain
5.	Land use of the site	Government Poramboke land
6.	Extent of lease area	2.00.0 На

Project	Thiru.S.M.Harish Rough Stone Quarry - 2.00.0 Ha	Draft EIA Report
Project Proponent	Thiru.S.M.Harish	
<b>Project Location</b>	Panchakshipuram Village, Hosur Taluk, Krishnagiri District.	

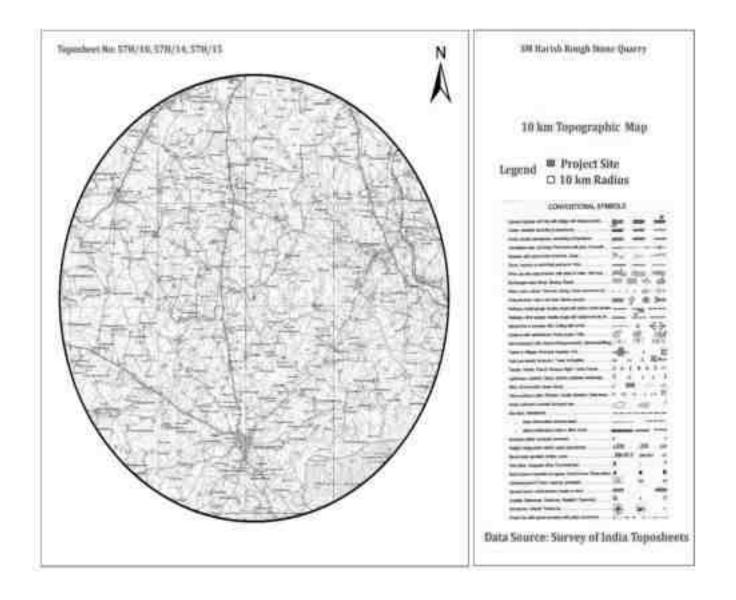


Figure 2-4: Topo Map of Project Site

Project	Thiru.S.M.Harish Rough Stone Quarry - 2.00.0 Ha	Draft EIA Report
Project Proponent	Thiru.S.M.Harish	
<b>Project Location</b>	Panchakshipuram Village, Hosur Taluk, Krishnagiri District.	




Figure 2-5: Environmental Sensitivity within 15km radius

### 2.3.1 Site Photographs

The site photographs of the project site are as follows.



Figure 2-6: Site Photographs

Project	Thiru.S.M.Harish Rough Stone Quarry - 2.00.0 Ha	Draft EIA Report
<b>Project Proponent</b>	Thiru.S.M.Harish	
<b>Project Location</b>	Panchakshipuram Village, Hosur Taluk, Krishnagiri District.	

#### 2.3.2 Land Use Breakup of the Mine Lease Area

The Mine Lease area is undulated terrain. The land use pattern of the mine lease area as follows.

#### Table 2-4: Land use pattern

		PRESENT AREA	AREA IN USE DURING
SL. NO.	LAND USE	(HECT)	THE QUARRYING
			PERIOD (HECT)
1.	Area under Quarrying	Nil	1.60.0
2.	Infrastructure	Nil	0.01.0
3.	Roads	0.01.0	0.01.0
4.	Green Belt	Nil	0.38.0
5.	Unutilized	1.99.0	Nil
	Total	2.00.0Ha	2.00.0Ha

#### 2.3.3 Human Settlement

There are no habitations within the radius of 500m. The nearby habitations are as follows

#### Table 2-5: Habitation

SL. NO.	DIRECTION	VILLAGE	POPULATION	DISTANCE
1	North	Nagappan Agraharam	350	1.8 Km
2	East	Anekollu	300	3.0 Km
3	South	Samy puram	250	3.3 km
4	West	Panchakshipuram	300	2.0 km

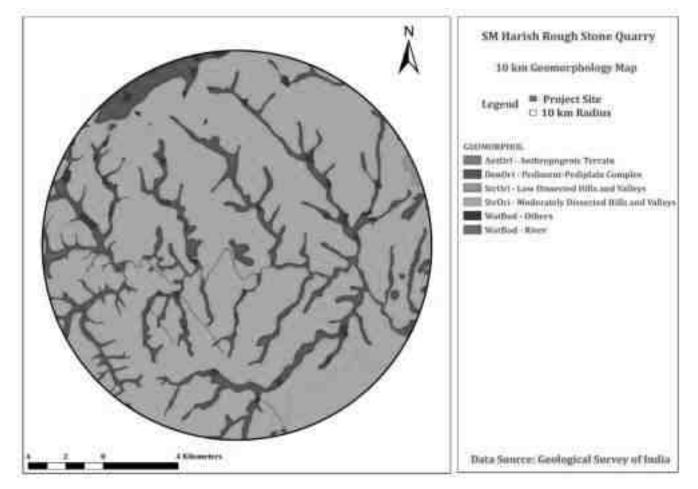
#### 2.4 Leasehold Area

The proposed rough stone quarry mine of 2.00.0 Ha is a Government Poramboke land. The lease area falls in S.F.No. 755 (P) of Panchakshipuram Village, Hosur Taluk, Krishnagiri District. There is no reserve forest or protected forest land within the lease area. There is neither human settlement within 500m radius from the lease area.

Project	Thiru.S.M.Harish Rough Stone Quarry - 2.00.0 Ha	Draft EIA Report
Project Proponent	Thiru.S.M.Harish	
<b>Project Location</b>	Panchakshipuram Village, Hosur Taluk, Krishnagiri District.	

# 2.5 Geology

KRISHNAGIRI District is underlined by the wide range of metamorphic rocks of peninsular gneissic complex. These rocks are extensively weathered and overlain by the recent valley fills and alluvium at places. The geological formations found in the District are Archaean rocks like Gneisses, Granites, Charnockite basic granulites and calc-gneisses. The younger formations are Quartz veins and pegmatite.

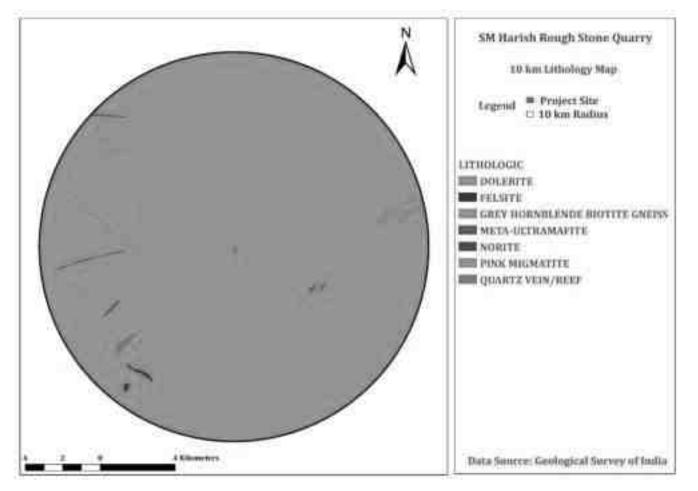


# Figure 2-7: Geomorphology

The area applied for quarry lease is an undulated terrain sloping towards Eastern side. The general geological sequences of the rocks in this area are given below.

Age	Rock Formation
Recent to Sub recent	- Soil, Alluvirum
Archaen	- Granites, Basic Granulites, Peninsular Gneiss, Calc Gneiss and
Charnockites	

Project	Thiru.S.M.Harish Rough Stone Quarry - 2.00.0 Ha	Draft EIA Report
<b>Project Proponent</b>	Thiru.S.M.Harish	
<b>Project Location</b>	Panchakshipuram Village, Hosur Taluk, Krishnagiri District.	



### Figure 2-8 Lithology

## 2.6 Quality of Reserves:

The mining lease area is of 2.00.0 Ha, with production capacity of **5,09,227**  $\mathbf{m}^3$  of Rough Stone, Due to significant role in the domestic as well as infrastructural market, making the mining of Stone along with associated minor minerals is economically viable.

<b>Table 2-6:</b>	Details	of Mining
		0

S. No.	Particulars	Details
1	Method of Mining	Open Cast Semi-mechanized
2	Geological Resources	Rough Stone – 1003534 m <sup>3</sup>
3	Mineable Reserves	Rough Stone – 552891 m <sup>3</sup>
4	Proposed Production	Rough Stone – 509227 m <sup>3</sup>

Project	Thiru.S.M.Harish Rough Stone Quarry - 2.00.0 Ha	Draft EIA Report
Project Proponent	Thiru.S.M.Harish	
<b>Project Location</b>	Panchakshipuram Village, Hosur Taluk, Krishnagiri District.	

5	Elevation Range of the Mine Site	877 m
	Wille Offe	

#### 2.6.1 Estimation of Reserves

The practical method of the systematic geological mapping and delineation of Rough stone (Charnockite) within the field was done and careful evaluation of body luster, physical properties, engineering properties, commercial aspects, etc. The Topographical, Geological plan and sections demarcated the commercial marketable Rough stone & Gravel (Charnockite) deposit has been prepared in 1:1000 scale and the estimated balance Geological Reserves as 1003534 m<sup>3</sup> of Rough stone.

### 2.6.2 Geological Reserves

The Geological Reserve is estimated as 1003534 m3 respectively. The Geological reserve of Rough stone and Top soil is calculated upto a depth of 57m (1m top soil + 56m Rough Stone). Surface Ground Level Above is 9m and Surface Ground Level Below is 48m.

	GEOLOGICAL RESERVES							
Section	Bench	L (m)	W (m)	D (m)	Volume (m <sup>3</sup> )	Reserves in m3 @ 95%	Mine waste in m3 @ 5%	Top Soil in m <sup>3</sup>
	Ι	70	157	1				10990
	II	70	96	3	20160	19152	1008	
	III	70	157	7	76930	73084	3846	
	IV	70	157	7	76930	73084	3846	
XY-AB	V	70	157	7	76930	73084	3846	
	VI	70	157	7	76930	73084	3846	
	VII	70	157	7	76930	73084	3846	
	VIII	70	157	7	76930	73084	3846	
	IX	70	157	7	76930	73084	3846	
	ТО	TAL			558670	530740	27930	10990

### Table 2-7: Geological Reserves

Project	Thiru.S.M.Harish Rough Stone Quarry - 2.00.0 Ha	Draft EIA Report
Project Proponent	Thiru.S.M.Harish	
<b>Project Location</b>	Panchakshipuram Village, Hosur Taluk, Krishnagiri District.	

	Ι	64	131	1				8384
	II	64	76	7	34048	32346	1702	
	III	64	131	7	58688	55754	2934	
	IV	64	131	7	58688	55754	2934	
XY-CD	V	64	131	7	58688	55754	2934	
	VI	64	131	7	58688	55754	2934	
	VII	64	131	7	58688	55754	2934	
	VIII	64	131	7	58688	55754	2934	
	IX	64	131	7	58688	55754	2934	
TOTAL					444864	422624	22240	8384
GRAND TOTAL					1003534	953364	50170	19374

### 2.6.3 Mineable Reserves

The mineable reserves and the recoverable reserves are 581987 m3 and 552891 m3 respectively. The mineable reserve of Rough stone and Top soil is calculated upto a depth of 57m (1m top soil + 56m Rough Stone). Surface Ground Level above is 9m and Surface Ground Level below is 48m.

<b>Table 2-8:</b>	Mineable	Reserves

	MINEABLE RESERVES									
Section	Bench	L (m)	W (m)	D (m)	Volume in m <sup>3</sup>	Recoverable Reserves in m <sup>3</sup> @ 95%	Mine waste in m <sup>3</sup> @ 5%	Top Soil in m <sup>3</sup>		
	Ι	70	157	1				10990		
	II	70	96	3	20160	19152	1008			
	III	70	137	7	67130	63774	3356			
	IV	70	127	7	62230	59119	3111			
XY-AB	V	70	117	7	57330	54464	2866			
	VI	70	107	7	52430	49809	2621			
	VII	70	97	7	47530	45154	2376			
	VIII	70	87	7	42630	40499	2131			
	IX	70	77	7	37730	35844	1886			

	-	
Project	Thiru.S.M.Harish Rough Stone Quarry - 2.00.0 Ha	Draft EIA Report
Project Proponent	Thiru.S.M.Harish	
<b>Project Location</b>	Panchakshipuram Village, Hosur Taluk, Krishnagiri District.	

	ТО	TAL			387170	367815	19355	10990
	Ι	64	131	1				8384
	II	64	76	7	34048	32346	1702	
	III	54	109	7	41202	39142	2060	
	IV	49	99	7	33957	32259	1698	
XY-CD	V	44	89	7	27412	26041	1371	
	VI	39	79	7	21567	20489	1078	
	VII	34	69	7	16422	15601	821	
	VIII	29	59	7	11977	11378	599	
	IX	24	49	7	8232	7820	412	
TOTAL					194817	185076	9741	8384
GRAND TOTAL					581987	552891	29096	19374

#### 2.6.4 Year wise Production Plan

The applicant has proposed to carry out 509227 m3 of Rough Stone of production for the period of Five years. The average proposed rate of production of Rough stone is about 101845 m3 per year at the rate of 95% recovery upto the permissible depth. Total Depth is 50m. (1m top soil+49m Rough Stone). Surface Ground Level Above is 9m and Surface Ground Level Below is 41m.

	YI	EARWI	ISE DE	VELO	PMENT AN	ND PRODUCT	ION	
Section	Bench	L (m)	W (m)	D (m)	Volume in m <sup>3</sup>	Roughstone Reserves in m <sup>3</sup> @ 95%	Mine waste in m <sup>3</sup> @ 5%	Top Soil in m <sup>3</sup>
	Ι	70	157	1				10990
	II	70	96	3	20160	19152	1008	
I YEAR	III	70	137	7	67130	63774	3356	
TILAK	Ι	64	131	1				8384
	II	64	76	7	34048	32346	1702	
	III	54	109	7	41202	39142	2060	
	ТОТ	AL	1	1	162540	154414	8126	19374

# Table 2-9: Year wise Production Plan

Project	Thiru.S.M.Harish Rough Stone Quarry - 2.00.0 Ha	Draft EIA Report
Project Proponent	Thiru.S.M.Harish	
<b>Project Location</b>	Panchakshipuram Village, Hosur Taluk, Krishnagiri District.	

(	GRAND	TOTA	Ĺ		536025	509227	26798	19374
	TOT	<b>TAL</b>			118559	112632	5927	
	VIII	29	59	7	11977	11378	599	
, 12/11	VII	34	69	7	16422	15601	821	
V YEAR	VIII	70	87	7	42630	40499	2131	
	VII	70	97	7	47530	45154	2376	
	TOT	<b>FAL</b>			73997	70298	3699	
, , , , , , , , , , , , , , , , , , ,	VI	39	79	7	21567	20489	1078	
IV YEAR	VI	70	107	7	52430	49809	2621	
	TOT	TAL			84742	80505	4237	
	V	44	89	7	27412	26041	1371	
III YEAR	V	70	117	7	57330	54464	2866	
	TOT	<b>FAL</b>	•		96187	91378	4809	
	IV	49	99	7	33957	32259	1698	
II YEAR	IV	70	127	7	62230	59119	3111	

Project	Thiru.S.M.Harish Rough Stone Quarry - 2.00.0 Ha	Draft EIA Report
Project Proponent	Thiru.S.M.Harish	
Project Location	Panchakshipuram Village, Hosur Taluk, Krishnagiri District.	

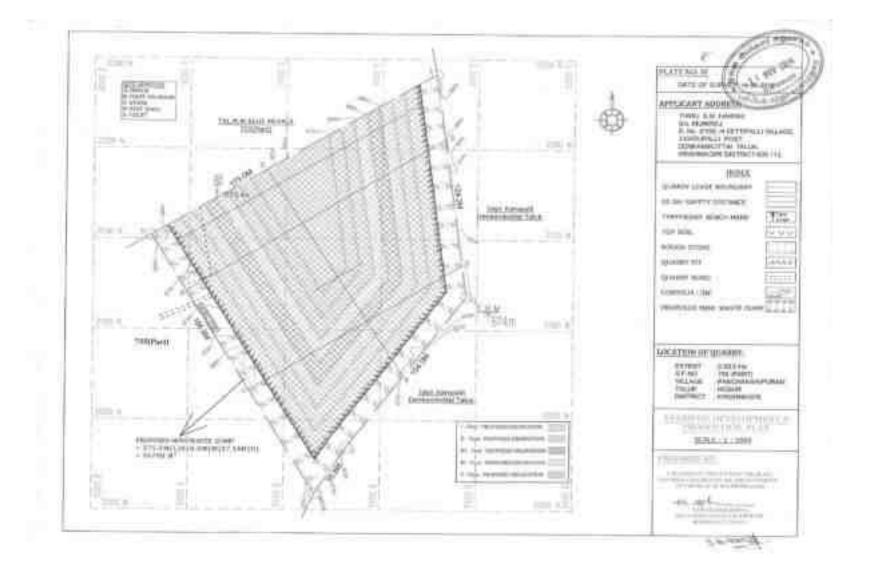


Figure 2-9 Year wise Production Plan

Project	Thiru.S.M.Harish Rough Stone Quarry - 2.00.0 Ha	Draft
Project Proponent	Thiru.S.M.Harish	EIA Report
<b>Project Location</b>	Panchakshipuram Village, Hosur Taluk, Krishnagiri District.	

### 2.7 Type of Mining

The proposed project is an open cast semi mechanized mining with 7.0m vertical bench with a bench width 5m. However, as far as the quarrying of Rough stone is concerned, observance of the provisions of regulations 106(2) (b) as above is seldom possible due to various inherent petro genetic factors coupled with mining difficulties. Hence, it is proposed to obtain relaxation to the provisions of the above regulation from the Director of Mines Safety for which necessary provision is available with the Regulation 106(2) (b) of MMR-1961, under Mines Act- 1952.

# 2.7.1 Method of Working:

The Rough stone is proposed to quarry at 7m bench height & 5m width with conventional Open cast semi mechanized method. The quarry operation involves Shallow jack hammer drilling, Slurry Blasting, Loading & transportation of Rough stone to the nearby crusher units/road formation works. The production of Rough stone in this quarry involves the following method which is typical for Rough stone quarrying in contrast to other major mineral mining.

Splitting of rock mass of considerable volume from the parent rocks by jackhammer drilling and blasting by manually braking and loading the Rough stone from pit head to the needy crushing units/civil works for the needy sectors.

# 2.7.2 Overburden

The Top Soil of the lease area is 19374 m3. Topsoil will be utilized for the formation of mine roads, construction of bund and Afforestation purposes.

# 2.7.3 Machineries to be used

Type of machineries proposed for quarrying operation for the entire project is listed below.

Туре	Nos	Dia of hole	Size / Capacity	Make	Motive power	H.P
Jack Hammer	5	25.5 mm	Hand held	Atlas copco 2Nos	Diesel	60
Hydraulic Excavator	1	-	1.2 m <sup>3</sup>	L&T or EX200	Diesel	120
Tipper	3	-	10 M.T	Ashok Leyland	Diesel	110

### Table 2-10: List of Machineries used

Project	Thiru.S.M.Harish Rough Stone Quarry - 2.00.0 Ha	Draft
Project Proponent	Thiru.S.M.Harish	EIA Report
<b>Project Location</b>	Panchakshipuram Village, Hosur Taluk, Krishnagiri District.	

# 2.7.4 Blasting:

# 2.7.4.1 Blasting Pattern:

The quarrying operation will be carried out by Semi Mechanized Opencast method in conjunction with conventional method of mining using jack hammer drilling and blasting for shattering effect and loosen the Rough stone.

# 2.7.4.2 Drilling & Blasting:

Controlled blasting measures will be adopted for minimizing ground vibration and fly rock. Shallow depths jackhammer drilling and blasting is proposed to be carried out with minimum use of explosive mainly to give shattering effect in rough stone for easy excavation and to control fly rock.

Diameter of the hole	:	32-36 mm
Spacing	:	60 Cms
Depth	:	1 to 1.5m
Pattern of hole	:	Zig Zag
Inclination of hole	:	70° from the horizontal.
Burden for hole	:	0.6m

# 2.7.4.3 Storage & Safety measures taken during blasting:

The project proponent "Thiru.S.M.Harish" will engage an authorized explosive agency to carry out the small amount of blasting and it will be supervised by Permit Mines Manager. The copy of the explosive certificate is attached as *Annexure*.

# 2.8 Man Power Requirements

The manpower requirement to meet out the production Schedule and the machinery strength envisaged in the mining plan and to comply with the statutory provisions of the Mines Safety Regulations is as follows.

1.	Skilled	Operator	2 Nos
		Mechanic	1 No.
		Blaster/Mat	1 No.

# Table 2-11: Man Power Requirements

Project	Thiru.S.M.Harish Rough Stone Quarry - 2.00.0 Ha	Draft
Project Proponent	Thiru.S.M.Harish	EIA Report
<b>Project Location</b>	Panchakshipuram Village, Hosur Taluk, Krishnagiri District.	

2.	Semi – skilled	Driver	2 Nos
3.	Unskilled	Musdoor /	5 Nos
		Labours	
		Cleaners	3 Nos
		Office Boy	1 No
4 Management & Supervisory Staff			3 Nos
	•	Total	18 Nos

No child less than 18 years will be entertained during quarrying operations.

#### 2.8.1 Water Requirement

Total water requirement for the mining project is 2.00 KLD. Domestic water will be sourced from nearby Panchakshipuram Village and other water will be source from nearby road tankers supply.

Purpose	Quantity	Sources
		Packaged Drinking water vendors available in
Drinking Water	1.0 KLD	Panchakshipuram Village which is about 2.48 km,
		NW from the project site.
Green belt	0.5 KLD	Other domestic activities through road tankers
		sunnly
Dust suppression	0.5 KLD	From road tankers supply
Total	2.0 KLD	

#### 2.9 Project Implementation Schedule

The implementation schedule of the proposed Mine Lease of Thiru.S.M.Harish (2.00.0 Ha) is as follows.

### Table 2-13: Mining Schedule

MINING SCHEDULE					
Activity	Aug-23	Aug-24	Aug-25	Aug-26	Aug-27
Site Clearance					

Project	Thiru.S.M.Harish Rough Stone Quarry - 2.00.0 Ha	Draft
Project Proponent	Thiru.S.M.Harish	EIA Report
<b>Project Location</b>	Panchakshipuram Village, Hosur Taluk, Krishnagiri District.	

Excavation - Top Soil Removal/Overburden			
I Year Production – 154414 Cum – Rough Stone			
II Year Production – 91378 Cum – Rough Stone			
III Year Production – 80505 Cum – Rough Stone			
IV Year Production - 70298 Cum – Rough Stone			
V Year Production - 112632 Cum – Rough Stone			

#### 2.10 Solid Waste Management

#### Table 2-14: Solid Waste Management

S.No	Туре	Quantity	Disposal Method		
1	Organic	3.24 kg/day	Municipal bin including food waste		
2	Inorganic	4.86 kg/day	TNPCB authorized recyclers		
A a par CDCB guidalinas: MSW par capita /day = 0.45 kg/day					

As per CPCB guidelines: MSW per capita/day = 0.45 kg/day

#### 2.11 Mine Drainage

The quarry operation is proposed up to a depth of 50m below ground level (9m AGL & 41m BGL). The water table is below 65m from the ground level which is observed from the nearby bore wells and bore wells of this area. Hence the ground water will not be affected in any manner due to the quarrying operation during the entire lease period.

#### 2.12 Power Requirement

The proposed Rough Stone quarrying does not required any power supply for the quarrying operation. **16 Liter** diesel per hour used for excavator whenever needed.

S.No.	Description of cost	Cost of lakhs	
Α	Fixed Asset cost:		
	Land cost (Leased tender amount for Government Poramboke Land)	Rs.1,50,00,000/-	
	Labours shed	Rs.1,30,000/-	
	Sanitary facility	Rs.90,000/-	

2.13 Project Cost

Project	Thiru.S.M.Harish Rough Stone Quarry - 2.00.0 Ha	Draft
Project Proponent	Thiru.S.M.Harish	EIA Report
<b>Project Location</b>	Panchakshipuram Village, Hosur Taluk, Krishnagiri District.	

	Total Project cost	Rs.1,86,45,000/-
	Total	3,25,000
	Noise/Vibration test	Rs.30,000/-
	Air Quality test	Rs.30,000/-
	Water Quality test	Rs.30,000/-
	Afforestation	Rs.25,000/-
	Water sprinkling	Rs.50,000/-
	Safety kits	Rs.60,000/-
	Drinking Water Facility	Rs.1,00,000/-
С	(I) EMP Cost:	
	Machinery cost	Rs.30,00,000/-
B	Operational cost:	
	Total Fixed Assest cost	Rs.1,53,20,000/-
	Fencing Cost	Rs.1,00,000/-

# Grand Total project Cost = Rs. 1,86,45,000/-

#### 2.14 Greenbelt

1. The development of greenbelt in the peripheral buffer zone of the mine area.

2. Green belt has been recommended as one of the major component of Environmental Management plan, which will improve ecology, environment and quality of the surrounding area.

3. Local trees like, Casuarina, Pungan etc. will be planted along the lease boundary and avenues as

well as over Non-active dumps at a rate of 100 trees per annum with interval 5m.

4. The rate of survival expected to be 80% in this area

Table. 2-15 Plantation/ Aft	fforestation Program
-----------------------------	----------------------

Year	Name of species	No of species	Spacing	Survival
2023	Casuarina & Tamarind	100	5m	80%
2024	Casuarina & Tamarind	100	5m	80%
2025	Casuarina & Tamarind	100	5m	80%
2026	Casuarina & Tamarind	100	5m	80%

Project	Thiru.S.M.Harish Rough Stone Quarry - 2.00.0 Ha	Draft
Project Proponent	Thiru.S.M.Harish	EIA Report
<b>Project Location</b>	Panchakshipuram Village, Hosur Taluk, Krishnagiri District.	

2027	Casuarina & Tamarind	100	5m	80%
Total		400		

Project	Thiru.S.M.Harish Rough Stone Quarry - 2.00.0 Ha	Draft
Project Proponent	Thiru.S.M.Harish	EIA Report
<b>Project Location</b>	Panchakshipuram Village, Hosur Taluk, Krishnagiri District.	

# **3** Description of the Environment

#### 3.1 General:

The method of mining for extracting rough stone quarry is required to be selected in such a manner to ensure sustainable development. Mining activities invariably affect the existing environmental status of the site. It has both adverse and beneficial effects. In order to maintain the environmental commensuration with the mining operation, it is essential to undertake studies on the existing environmental scenario and assess the impact on different environmental components. This would help in formulating suitable management plans and sustainable resource extraction.

To understand the existing environmental scenario, Baseline data helps in identification, prediction and evaluation of impacts in Environmental Impact assessment. Through field study, baseline data are collected considering various factors of the project. This includes-

- Physical- the area, the soil properties, the geological characteristics, the topography, etc
- Chemical- water, air, noise and soil pollution levels, etc.
- Biological- the biodiversity of the area, types of flora and fauna, species richness, species distribution, types of ecosystems, presence or absence of endangered species and/or sensitive ecosystems etc.
- Socioeconomic- demography, social structure, economic conditions, developmental capabilities, displacement of locals, etc.

### 3.1.1 Study Area:

The study area for the mining projects is as follows:

- Mine lease area as the "core zone"
- A study area of 10 km radius from the project boundary is designated as buffer Zone and for the study of Socio-economic status, 10 km radius from the boundary limits of the mine lease area has been selected.

We have obtained Terms of Reference from SEIAA vide Lr.No.SEIAA–TN/F.No.9295/SEAC/ToR-1241/2022 dated 29.08.2022. The baseline monitoring is carried out in July to September 2022 and the analysis is briefed in the EIA report. The proponent has engaged M/s. Ecotech labs Pvt. Ltd for carrying out the existing baseline study.

Project	Thiru.S.M.Harish Rough Stone Quarry - 2.00.0 Ha	Draft
Project Proponent	Thiru.S.M.Harish	EIA Report
<b>Project Location</b>	Panchakshipuram Village, Hosur Taluk, Krishnagiri District.	

### 3.1.2 Instruments Used

The following instruments were used at the site for baseline data collection.

 $1. \, Respirable \, Dust \, Sampler \, with \, attachment \, for \, gaseous \, Pollutants, \, Envirotech \, APM$ 

460, APM411.

- 2. Fine Particulate Matter (FPM) Sampler, APM 550
- 4. Sound Level Meter Model SL-4010
- 5. 2000 series watchdog automatic weathering monitoring station

### 3.1.3 Baseline Data Collection Period:

The baseline data is collected in accordance with the CPCB Guidelines. The Baseline study is carried out from July to September 2022.

### 3.1.4 Frequency of Monitoring

Attributes	Sampling	Frequency
Air environment – Meteorological	Project site	1 hourly continuous
(wind speed, wind direction, rainfall,		
humidity, temperature)		
Air environment – Pollutants	5 locations	24 hourly twice a week
PM 10		4 hourly.
PM 2.5		Twice a week, One non-monsoon season
SO <sub>2</sub>		8 hourly, twice a week
NO <sub>x</sub>		24 hourly, twice a week
Lead in PM		
Noise	5 locations	24 hourly Once in 5 locations
Water (Ground water)	5 locations	Once in 5 locations
pH, Temperature, Turbidity,		
Magnesium Hardness, Total		
Alkalinity, Chloride, Sulphate,		
Fluoride, Nitrate, Sodium, Potassium,		

# Table 3-1: Frequency of Sampling and Analysis

Project	Thiru.S.M.Harish Rough Stone Quarry - 2.00.0 Ha	Draft
Project Proponent	Thiru.S.M.Harish	EIA Report
<b>Project Location</b>	Panchakshipuram Village, Hosur Taluk, Krishnagiri District.	

Salinity, Total nitrogen, Total Coliforms, Fecal Coliforms		
Water (surface water) pH, Temperature, Turbidity, Magnesium Hardness, Total Alkalinity, Chloride, Sulphate, Fluoride, Nitrate, Sodium, Potassium, Salinity, Total nitrogen, Total Coliforms, Fecal Coliforms	Sample from nearby lakes/river	One-time Sampling
Soil (Organic matter, Texture, pH, Electrical Conductivity, Permeability, Water holding capacity, Porosity)	5 locations	Once in 5 locations
Ecology and biodiversity Study	Study area covering 10 km radius	One-time Sampling
Socio- Economic study (Population, Literacy Level, employment, Infrastructure like school, hospitals & commercial establishments)	Villages around 10 km radius	One-time Sampling

### 3.1.5 Secondary data Collection

Apart from the primary data, Secondary data is also used for the collection; collation; synthesis and interpretation

- Flora & Faunal Study
- Land use study
- Demography and socio-economic analysis
- Meteorological data, from Indian Meteorological Department (IMD)

Project	Thiru.S.M.Harish Rough Stone Quarry - 2.00.0 Ha	Draft
Project Proponent	Thiru.S.M.Harish	EIA Report
<b>Project Location</b>	Panchakshipuram Village, Hosur Taluk, Krishnagiri District.	

### 3.1.6 Study area details

# Table 3-2 Study area details

Description	Details	Source
Project Location	S.F.No.755 (Part), Panchakshipuram Village, Hosur Taluk, Krishnagiri District	Field Study
Latitude & Longitude	Latitude: N 12° 35' 17.41" to N 12° 35' 14.55" Longitude: E 77° 47' 45.28" to E 77° 47' 40.35"	Topo Sheet
Topo Sheet No.	57-H/14	Survey of India Toposheet
Mine Lease Area	2.00.0 Ha	
emography in the stu	dy area (as per Census 2011)	
Total Population	2873	Census Survey of India
Total Number of Households	650	
Maximum Temperature (°C)	34	IMD
Minimum Temperature (°C)	24	
Ecological Sensitive Areas - Wetlands, watercourses or other waterbodies, coastal zone, biospheres, mountains, forests	<ul> <li>Devaganapalli Lake, 5.87 km, N</li> <li>Denkanikottai Lake, 6.62 km, S</li> <li>Pattlamma Cheruvu Lake, 6.85 km, ENE</li> <li>Pattalamman Lake, 7.24 m, S</li> <li>Nagandahally Lake, 8.56 km, N</li> <li>Achettapalli Lake, 11.13 km, NNE</li> <li>Vannama Lake, 12.04 km, SW</li> <li>Navadhi Lake, 13.11 km, NNE</li> <li>Duglipuram Lake, 13.86 km, S</li> <li>NB Agraharam Lake, 14.25 km, NNE</li> <li>Karapalli Lake, 14.41 km, NNE</li> </ul>	Google Earth/Field Study
	Project Location  Latitude & Longitude  Topo Sheet No.  Mine Lease Area  cemography in the stu  Total Population Total Number of Households  Maximum Temperature (°C)  Minimum Temperature (°C)  Ecological Sensitive Areas - Wetlands, watercourses or other waterbodies, coastal zone, biospheres, mountains,	Project LocationS.F.No.755 S.F.No.755 (Part), Panchakshipuram Village, Hosur Taluk, Krishnagiri DistrictLatitude LongitudeLatitude: N 12° 35' 17.41" to N 12° 35' 14.55" Longitude: E 77° 47' 45.28" to E 77° 47' 40.35"Topo Sheet No.57-H/14Mine AreaLease 2.00.0 HaArea2.00.0 HaPopulation2873Population650Maximum Temperature (°C)34Minimum Temperature (°C)24Minimum Sensitive Areas - Wetlands, watercourses or other waterbodies, forests24Pattlamman Lake, 5.87 km, N S Denkanikottai Lake, 6.62 km, S S Pattlamman Lake, 7.24 m, S S Nagandahally Lake, 8.56 km, NNE S Navadhi Lake, 13.11 km, NNE S Duglipuram Lake, 13.86 km, S S NB Agraharam Lake, 14.25 km, NNE

Project	Thiru.S.M.Harish Rough Stone Quarry - 2.00.0 Ha	Draft
Project Proponent	Thiru.S.M.Harish	EIA Report
<b>Project Location</b>	Panchakshipuram Village, Hosur Taluk, Krishnagiri District.	

10.	Densely Populated area	Hosur (17.15 km, N)	
11.	Areas occupied by sensitive man-made land uses (hospitals, schools, places	S. Places Dist. From No Project Site	Google Earth/ Field Study
	of worship,	Schools & Colleges	
	community facilities)	1Alenatham2.54 km, SGovernmentSchool	
		2 Govt. Boys Hr. Sec. School, Kelamangalam 5.93 km, ENE	
		3 Govt. Girls Hr. Sec. School, Kelamangalam	
		3 Sun Catering College 5.99 km, S	
		4 Govt. Polytechnic College, 9.47 km, ENE Kelamangalam	
		Hospitals	
		1 Govt. Primary Health 5.93 km, ENE Center, Kelamangalam	
		2Government8.41 km,Hospital,WSWKakkadasam	
		3 Govt. Hospital, 8.24km, NW Madhakondapalli	
		Worship	
		1 Munishwara Temple 1.31 km, SW	
		2 Adaikala Matha 2.02km, SE Church	
		3 Masjid-E-Nadeem 2.10 km, SW	

3.1.7 Site Connectivity:

The site is connected to SH 17A – Hosur – Denkanikottai – 1.57 km, W.

Project	Thiru.S.M.Harish Rough Stone Quarry - 2.00.0 Ha	Draft
Project Proponent	Thiru.S.M.Harish	EIA Report
<b>Project Location</b>	Panchakshipuram Village, Hosur Taluk, Krishnagiri District.	



Figure 3-1: Site Connectivity

#### 3.2 Land use Analysis

#### 3.2.1 Land Use Classification

Land Use / Land Cover - Land Use refers to man's activity and the various uses, which are carried on land. Land Cover refers to natural vegetation, water bodies, rock/soil, artificial cover and others, resulting due to land transformation. The present Land Use/Land Classification map is developed with following objectives. The main objective of the study is to classify the different land use within 10 km from the project boundary.

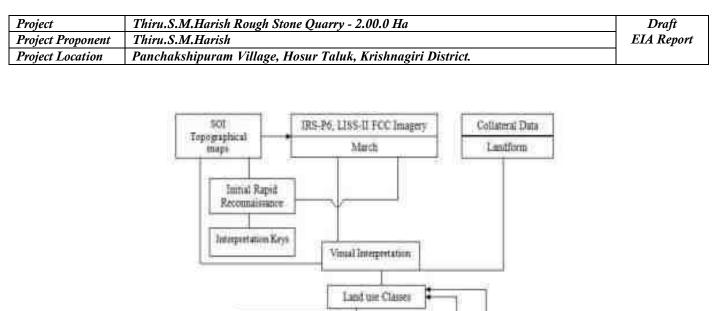
#### 3.2.2 Methodology

Information of land use and land cover is important for many planning and management activities concerning the surface of the earth (Agarwal and Garg, 2000). Land use refers to man's activities on land, which are directly related to land (Anderson et al., 1976). The land use and the land cover determine the infiltration capacity. Barren surfaces are poor retainers of water as compared to grasslands and forests,

Project	Thiru.S.M.Harish Rough Stone Quarry - 2.00.0 Ha	Draft
Project Proponent	Thiru.S.M.Harish	EIA Report
<b>Project Location</b>	Panchakshipuram Village, Hosur Taluk, Krishnagiri District.	

which not only hold water for longer periods on the surface, but at the same time allow it to percolate down.

The terms 'land use' and 'land cover' (LULC) are often used to describe maps that provide information about the types of features found on the earth's surface (land cover) and the human activity that is associated with them (land use). Satellite remote sensing is being used for determining different types of land use classes as it provides a means of assessing a large area with limited time and resources. However, satellite images do not record land cover details directly and they are measured based on the solar energy reflected from each area on the land. The amount of multi spectral energy in multi wavelengths depends on the type of material at the earth's surface and the objective is to associate particular land cover with each of these reflected energies, which is achieved using either visual or digital interpretation. In the present study the task is to study in detail the land use and land cover in and around the project site. The study envisages different LULC around the proposed project area and the procedure adopted is as below.



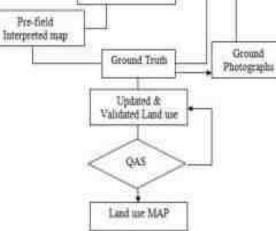


Figure 3-2 Flow Chart showing Methodology of Land use mapping

#### 3.2.3 Satellite Data

IRS Resourcesat-2 LISS-III multispectral satellite data of 05th March 2016 was utilized for the present study. Details of satellite data is given below. The rectification of imagery was carried out on to bring the digital data on the earth coordinate system by means of ground control point (GCP) assignments/SOI topo sheets.

#### 3.2.4 Scale of mapping

Considering the user defined scale of mapping, 1:50000 IRS-P6, LISS-III data on 1:50000 Scale was used for Land use / Land cover mapping of 10 km radius for proposed site. The description of the land use categories for 10 km radius and the statistics are given for 10 km radius.

Project	Thiru.S.M.Harish Rough Stone Quarry - 2.00.0 Ha	Draft
Project Proponent	Thiru.S.M.Harish	EIA Report
<b>Project Location</b>	Panchakshipuram Village, Hosur Taluk, Krishnagiri District.	

#### 3.2.5 Interpretation Technique

Standard on screen visual interpretation procedure was followed. The various Land use / Land cover classes interpreted along with the SOI topographical maps during the initial rapid reconnaissance of the study area. The physiognomic expressions conceived by image elements of color, tone, texture, size, shape, pattern, shadow, location and associated features are used to interpret the FCC imagery. Image interpretation keys were developed for each of the LU/LC classes in terms of image elements.

February 2016 FCC imagery (Digital data) of the study area was interpreted for the relevant land use classes. On screen visual interpretation coupled with supervised image classification techniques are used to prepare the land use classification.

- 1. Digitization of the study area (10 km radius from the proposed site) from the topo maps
- 2. In the present study the IRS –P6 satellite image and SOI topo sheets of 47-F/01,02,03 have been procured and interpreted using the ERDAS imaging and ARC-GIS software adopting the necessary interpretation techniques.
- 3. Satellite data interpretation and vectorization of the resulting units
- Adopting the available guidelines from manual of LULC mapping using Satellite imagery (NRSA, 1989)
- 5. Field checking and ground truth validation
- 6. Composition of final LULC map

The LULC Classification has been done at three levels where level -1 being the broad classification about the land covers that is Built-up land, agriculture land, waste land, wet lands, and water bodies. These are followed by level –II where built-up land is divided into towns/cities as well villages. The Agriculture land is divided into different classes such as cropland, Fallow, Plantation, while wastelands are broadly divided into, Land with scrub and without Scrub and Mining and Industrial wasteland. The wetlands are classified into inland wetlands, coastal wetlands and islands. The water bodies are classified further into River/stream, Canal, Tanks and bay. In the present study level II classification has been undertaken. The SOI Topo map is presented in Annexure and Satellite imagery of 10 km radius from the project site is presented Annexure

Project	Thiru.S.M.Harish Rough Stone Quarry - 2.00.0 Ha	Draft
Project Proponent	Thiru.S.M.Harish	EIA Report
<b>Project Location</b>	Panchakshipuram Village, Hosur Taluk, Krishnagiri District.	

## 3.2.6 Field Verification

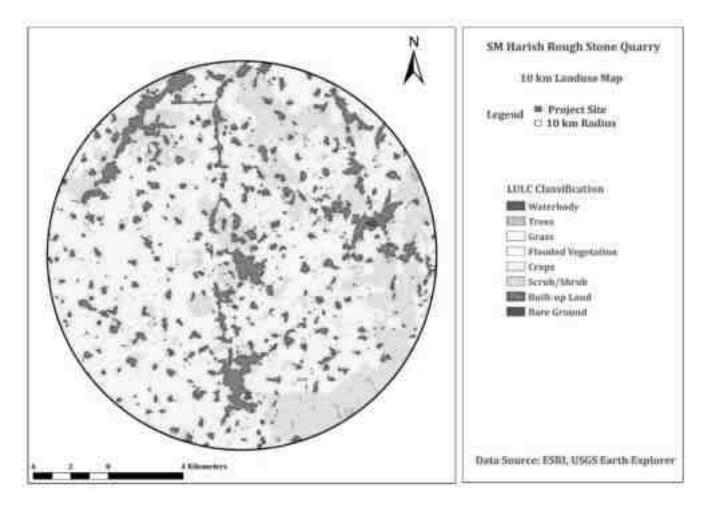
Field verification involved collection, verification and record of the different surface features that create specific spectral signatures / image expressions on FCC. In the study area, doubtful areas identified in course of interpretation of imagery is systematically listed and transferred on to the corresponding SOI topographical maps for ground verification. In addition to these, traverse routes were planned with reference to SOI topographical maps to verify interpreted LU/LC classes in such a manner that all the different classes are covered by at least 5 sampling areas, evenly distributed in the area. Ground truth details involving LU/LC classes and other ancillary information about crop growth stage, exposed soils, landform, nature and type of land degradation are recorded and the different land use classes are taken the Land use map is presented in Annexure

## 3.2.7 Description of the Land Use / land cover classes

## 3.2.7.1 Built-up land

It is defined as an area of human settlements composed of houses, commercial complex, transport, communication lines, utilities, services, places of worships, recreational areas, industries etc. Depending upon the nature and type of utilities and size of habitations, residential areas can be aggregated into villages, towns and cities. All the man-made construction covering land belongs to this category. The built- up in 10 km radius from the proposed project site is as follows.

Project	Thiru.S.M.Harish Rough Stone Quarry - 2.00.0 Ha	Draft
Project Proponent	Thiru.S.M.Harish	EIA Report
<b>Project Location</b>	Panchakshipuram Village, Hosur Taluk, Krishnagiri District.	
9		



# Figure 3-3 Land use classes around 10 km radius from the project site

3.2.7.2 Different Land use classes around 10 km radius from the project site

Sl.No	Categories	Area in Hectares
1	Water Body	0.51
2	Trees	2.05
3	Grass	0.28
4	Flooded Vegetation	0.023
5	Crops	210.56
6	Scrub/Shrub	69.89
7	Built-up Area	46.76
8	Barren Land	0.15

Table 3-3 Land use	pattern in	Krishnagiri District
	-	

Project	Thiru.S.M.Harish Rough Stone Quarry - 2.00.0 Ha	Draft
Project Proponent	Thiru.S.M.Harish	EIA Report
Project Location	Panchakshipuram Village, Hosur Taluk, Krishnagiri District.	

#### 3.3 Water Environment

#### 3.3.1 Contour & Drainage

The project site is 877 m AMSL. The drainage pattern within in the 10 km of the project site is dendritic.

#### 3.3.2 Geomorphology

The prominent geomorphic units identified in the district through interpretation of satellite imagery are structural hills in the southwestern part of the district, denudational land forms like buried pediments in the plains and inselbergs and plateaus represented by conical hills aligned with major lineaments. Krishnagiri district forms part of the upland plateau region with many hill ranges and undulating plains. The western part of the district has hill ranges of Mysore plateau with a chain of undulating hills and deep valleys extending in NNE-SSW direction. The plains of the district have an average elevation of 488 m amsl. The plateau region along the western boundary and the northwestern part of the district has an average elevation of 914 m amsl. The Guthrayan Durg with an elevation of 1395 m amsl is the highest peak in the district.

### Soils

Soils have been classified into Black soil, mixed soil, red loamy soil, gravelly and sandy soils. Red loamy and sandy soils are predominant in Hosur taluk. Vast stretches of loam soils and black soils occur in Krishnagiri district.

Project	Thiru.S.M.Harish Rough Stone Quarry - 2.00.0 Ha	Draft
Project Proponent	Thiru.S.M.Harish	EIA Report
Project Location	Panchakshipuram Village, Hosur Taluk, Krishnagiri District.	
	A 10 k Legend Legend Medice Subtrees	rish Rough Stone Quarry in Geomerphology Mag Project Site III km Radius Settempogrote Terrals Pediater Pediptate Complex tase Drawered Bills and Valleys Wederately Desented Bills and Val + Others - Riter

Figure 3-4 Geomorphology within 10km from the project site

Data Sancce: Geological Survey of India

#### 3.3.3 Geology:

The geological formations of the district belong mainly to Archaean age along with rock of Proterozoic age. The former is represented by Khondalite Group of rocks, Charnockite Group of rocks, Migmatites Complex, Sathyamangalam Group of rocks, while the latter is represented by Alkaline rocks. The Khondalite Group includes garnet sillimanite gneiss and quartzite which occur as small patches. The migmatite complex includes garnet ferrous quartzofeldspathic gneiss and horn blends biotite gneiss, the former exposed on the western part of the district. The Sathyamangalam Group includes fuchsite quartzite, sillimanite mica schist and amphibolites. The Bhavani Group in this area includes fissile hornblende-biotite gneiss, granitoid gneiss and pink migmatite. Amphibolites with barbed ferruginous quartzite and associated quartzo-feldspathic rocks (Champion Gneiss) represent the Kolar group and are found west and southwest of Veppanapalli. Following this there are basic intrusions occurring as dykes.

Project	Thiru.S.M.Harish Rough Stone Quarry - 2.00.0 Ha	Draft
Project Proponent	Thiru.S.M.Harish	EIA Report
<b>Project Location</b>	Panchakshipuram Village, Hosur Taluk, Krishnagiri District.	

The Charnockite Group occupies a major part of the south-west portion of this district with small bands of garnetiferous quartzo-feldspathicgneiss, Granite gneiss and dolerite dykes. The North-East andNorthernpartof the District mainly consist of granite gneiss with small patches of Pink Migmatite, hornblende-biotite gneiss and dolerite dykes. The Eastern part of the district consists of Epidote-Hornblende Gneiss, Ultra Mafics, Syenite and Carbonatite.

The Alkaline Complex is represented by epidote-horn blende gneiss, ultramafics, syenite and carbonatite and these are distributed in the eastern part of the district. Innumerable basic dykes and felsites, quartz, barites and pegmatite veins form part of the Alkali Complex.

## 3.3.4 Hydrogeology

Krishnagiri district is underlained by Archaean crystalline formations with Recent alluvial deposits of limited areal extent and thickness along the courses of major rivers (Plate-II). The occurrence and movement of ground water are controlled by various factors such as physiography, climate, geology and structural features. Weathered, and fractured crystalline rocks constitute the important aquifer systems in the district.

Ground water generally occurs under phreatic conditions in the weathered mantle and under semiconfined conditions in the fractured zones at deeper levels. The thickness of weathered zones in the district ranges from less than a meter to more than 15 m. The yield of large diameter dug wells in the district, tapping the weathered mantle of crystalline rocks ranges from 100 to 500 lpm. These wells normally sustain in pumping for 2 to 6 hours per day, depending upon the local topography and characteristics of the weathered mantle.

The depth to water level (DTW) during pre monsoon (May 2006) ranged between 0.5 and 9.9 m bgl (Plate-III) in the district. In major part of the district the DTW is more than 5mbgl. Whereas it ranged between 2 and 9.9 m bgl (Plate-IV) during post monsoon, in the district and the DTW is in the range of 5 - 10 m bgl in the entire district except a few isolated pockets.

The yield of successful exploratory wells drilled in the district ranged from 0.78 lps to 26 lps. As per the studies the wells drilled in granitic gneiss have higher yields than the wells drilled in charnockites. The specific capacity of the wells ranged from 1.2 to 118.0 lpm/m/dd. The piezometric head of fracture zones varied between 0.50 and 18.45 m bgl.

Aquifer Parameters:

Project	Thiru.S.M.Harish Rough Stone Quarry - 2.00.0 Ha	Draft
Project Proponent	Thiru.S.M.Harish	EIA Report
<b>Project Location</b>	Panchakshipuram Village, Hosur Taluk, Krishnagiri District.	

The transmissivity values of fracture zones ranged from 1 to 188 m2 /day with low to very low permeability values.

## 3.3.5 Ground water quality monitoring

Ground water quality monitoring is done in the following locations and analysis will be done for physical, chemical & Biological parameters.

Environmental Parameters: Ground water Quality Analysis		
Monitoring Period	July to September 2022	
Design Criteria	Based on the Environmental settings in the study area	
Monitoring Locations	Project Site – GW 1	
	PUP School - GW 2	
	Alenatham Govt. School - GW 3	
	Govt. High School, Doddabelur - GW 4	
	Nearby Onnupalli Village - GW 5	
Methodology	Water Samples were collected in 5 Litre fresh cans as per IS 3025 Part	
	I and transported to the laboratory in Iceboxes	
Frequency of Monitoring	Once in a season	

## Table 3-4 Ground water Quality Analysis

## 3.3.5.1 Sampling Procedure

Quality of ground water was compared with IS: 10500: 1991 (Reaffirmed 1993 With Amendment NO -3 July 2010) for drinking purposes. Water samples were collected as Grab sample from five sampling locations in a 5-liter plastic jerry can and 250 ml sterilized clean glass/pet bottle for complete physico-chemical and bacteriological tests respectively. The samples were analyzed as per standard procedure / method given in IS: 3025 (Revised Part) and standard method for examination of water and wastewater Ed. 21st, published jointly by APHA.

S. No	Parameters	Test Method
1	pH (at 25°C)	IS:3025(P -11)1983 RA: 2012
2	Electrical Conductivity	IS:3025(P -14) 2013
3	Colour	IS:3025 (P -4)1983 RA: 2012
4	Turbidity	IS:3025(P -10)1984 RA: 2012

### Table 3-5: Standard Procedure

Project	Thiru.S.M.Harish Rough Stone Quarry - 2.00.0 Ha	Draft
Project Proponent	Thiru.S.M.Harish	EIA Report
<b>Project Location</b>	Panchakshipuram Village, Hosur Taluk, Krishnagiri District.	

-		A DULA 20rd E 1 2012 2540 C
5	Total Dissolved Solids	APHA 22 <sup>nd</sup> Edn.2012-2540-C
6	Total Suspended Solids	IS:3025(P-17)-1984 RA:2012
7	Total Hardness as CaCO <sub>3</sub>	APHA 22 <sup>nd</sup> Edn.2012-2340-C
8	Calcium as Ca	APHA 22 <sup>nd</sup> Edn2012.3500 Ca-B
9	Magnesium as Mg	APHA 22 <sup>nd</sup> Edn.2012-3500 Mg-B
10	Chloride as Cl	IS:3025(P -32)-1988 RA: 2014
11	Sulphate as SO <sub>4</sub>	APHA 22 <sup>nd</sup> Edn.2012-4500 SO <sub>4</sub> -E
12	Total Alkalinity as CaCO <sub>3</sub>	APHA 22 <sup>nd</sup> Edn.2012-2320-B
13	Iron as Fe	IS:3025(P -53):2003 RA: 2014
14	Silica as SiO <sub>2</sub>	IS:3025(P -35)1988 RA: 2014
15	Fluoride as F	APHA 22 <sup>nd</sup> Edn.2012-4500-F-D
16	Nitrate as NO <sub>3</sub>	IS:3025(P -34):1988 RA: 2014
17	Sodium as Na	IS:3025(P -45):1993 RA: 2014
18	Potassium as K	IS:3025(P -45):1993 RA: 2014
19	Coliform	IS:1622:1981:RA:2014
20	E.coli	IS:1622:1981:RA:2014

# Table 3-6 Ground water sampling results

S. No	Parameters	Units	Project Site	PUP School	Alenatlam	Doddabelur	Onnupalli
1	pH (at 25°C)	-	7.72	7.49	7.74	7.12	7.96
2	Electrical Conductivity	µS/cm	1314	1184	1479	1289	1509
3	Colour	Hazen Unit	1	2	1	10	1
4	Turbidity	NTU	BQL(L OQ:1.0)	6.7	BQL(LOQ:1. 0)	12.3	BQL(LOQ: 1.0)
5	Total Dissolved Solids	mg/L	723	651	813	709	830
6	Total Suspended Solids	mg/L	BQL(L OQ:1.0)	6.5	BQL(LOQ:1. 0)	12.3	BQL(LOQ: 2.0)
7	Total Hardness as CaCO3	mg/L	435.6	374.2	467.3	403.9	479.2
8	Calcium as Ca	mg/L	131.7	92.1	133.3	109.5	149.2

Project	Thiru.S.M.Harish Rough Stone Quarry - 2.00.0 Ha	Draft
Project Proponent	Thiru.S.M.Harish	EIA Report
<b>Project Location</b>	Panchakshipuram Village, Hosur Taluk, Krishnagiri District.	

	36 1				<u> </u>	01.0	
9	Magnesium as Mg	mg/L	26.0	35.2	32.7	31.8	26.0
10	Chloride as Cl	mg/L	118.0	64.6	127.2	74.4	101.8
11	Sulphate as SO4	mg/L	220.1	86.9	122.1	144.2	252.5
12	Total Alkalinity as CaCO3	mg/L	221.8	312.8	265.3	269.3	226.2
13	Iron as Fe	mg/L	BQL(L OQ:0.1)	BQL(LOQ:0. 1)	BQL(LOQ:0. 1)	4.744	BQL(LOQ: 0.1)
14	Silica as SiO2	mg/L	4.4	20.6	21.5	42.4	11.4
15	Calcium Hardness	mg/L	328.68	229.68	332.64	273.24	372.24
16	Magnesium Hardness	mg/L	106.92	144.54	134.64	130.68	106.92
17	Fluoride as F	mg/L	0.909	BQL(LOQ:0. 2)	0.597	BQL(LOQ:0. 2)	0.214
18	Sodium as Na	mg/L	115	51.1	111	65.4	98.2
19	Potassium as k	mg/L	6.95	4.3	13.3	8.21	6.54
20	Nitrate as NO3	mg/L	7.232	10.238	46.404	50.988	48.304

## 3.3.6 Interpretation of results:

## 3.3.6.1 Physical parameters of water:

The basic physical parameters of water include

### **Colour:**

Value observed in Project Site (True/Apparent Color): 1 Hazel unit.

Acceptable and permissible limits: 5 Hazel units and 15 Hazel units respectively. The value in the project site is as same as the acceptable limits prescribed by IS 10500:2012 (referred as "*Standards*" from herein).

### Odour & Taste:

Project	Thiru.S.M.Harish Rough Stone Quarry - 2.00.0 Ha	Draft
Project Proponent	Thiru.S.M.Harish	EIA Report
<b>Project Location</b>	Panchakshipuram Village, Hosur Taluk, Krishnagiri District.	

The water is odourless. The taste of the water is slightly salty which is due to the presence of hardness in water, which is attributed to the presence of calcium and magnesium in the water. As per the standards, the odour and taste should be agreeable.

## pH:

Value observed in the Project Site: 7.72

Acceptable and permissible limits: 6.5-8.5. The pH value is the measure of acid – base equilibrium. The value of pH in the project site clearly indicates that water is slightly alkaline in nature.

## **Turbidity:**

Value observed in the Project Site: <1

Acceptable and permissible limits: 1 NTU & 5 NTU respectively. The value of turbidity generally indicates the presence of phytoplanktons and other sediments. The value in the project site indicates the water is less turbid and no any physical treatment is required to treat the turbidity of the water.

## **Total Dissolved Solids:**

Value observed in the Project Site: 723 mg/L.

Acceptable and permissible limits: 500 mg/L and 2000 mg/L respectively.

The TDS is the presence of the inorganic salts and small amounts of organic matter present in the water. This is mainly due to the result of surface runoff as the cations and anions in the top soil is carried away by the water.

## 3.3.6.2 Chemical parameters of water:

The chemical parameters of the drinking water include,

## Calcium:

Value observed in the Project Site: 131.7 mg/L.

Acceptable and permissible limits: 75 mg/L and 200 mg/L respectively.

Calcium is the essential macronutrient. The value of the calcium is within the prescribed permissible standards. The higher level of calcium may cause hardening in domestic equipment and will also reduce the detergent efficiency. Higher levels of calcium will lead to constipation, gas, and bloating. Apart from that, extra calcium may also increase the risk of kidney stones. If the calcium deposit in blood is high, it may lead to hypercalcemia.

Project	Thiru.S.M.Harish Rough Stone Quarry - 2.00.0 Ha	Draft
Project Proponent	Thiru.S.M.Harish	EIA Report
<b>Project Location</b>	Panchakshipuram Village, Hosur Taluk, Krishnagiri District.	

## Magnesium:

Value observed in the Project Site: 26 mg/L.

Acceptable and permissible limits: 30 mg/L and 100 mg/L respectively.

The value of Magnesium in the project site is higher than acceptable limit and within the permissible limit. The increase in the level of magnesium will cause diarrhea and vomiting in children.

## Chloride

Value observed in the project site: 118 mg/L.

Acceptable and permissible limits: 250 mg/L and 1000 mg/L respectively.

The chloride level in the project site is less than the acceptable and permissible limit. If the level of chloride is more, it may cause galvanic and pitting corrosion, increases level of metals. It imparts bitter taste to the water.

## Total Alkalinity as CaCO<sub>3</sub>:

Value observed in the project site: 221.8 mg/L.

Acceptable and permissible limits: 200 mg/L and 600 mg/L respectively.

Total Alkalinity is the measure of the concentration of all alkaline substances dissolved in the water which includes carbonates, bicarbonates and hydroxides. The value of the total alkalinity is slightly greater in the project site, which will impart soda taste to the water.

## Hardness:

Value observed in the Project Site: 435.6 mg/L.

Acceptable and permissible limits: 200 mg/L and 600 mg/L respectively.

The value of Hardness in the project site is lesser than the acceptable limit and permissible limit. The increase in the level of hardness may cause corrosion and scaling problems, increased soap consumption and it also contributes to the salty taste of water.

## 3.3.7 Surface Water Analysis

Surface water samples were taken from **Thandarai lake** and **Sanathkumar Nadhi**. The results are summarized below.

Project	Thiru.S.M.Harish Rough Stone Quarry - 2.00.0 Ha	Draft
Project Proponent	Thiru.S.M.Harish	EIA Report
<b>Project Location</b>	Panchakshipuram Village, Hosur Taluk, Krishnagiri District.	

S. No	Parameters	Units	Thandarai lake	Sanathkumar Nadhi
1	pH (at 25°C)	-	7.59	7.75
2	Electrical Conductivity	µS/cm	532	305
3	Colour	Hazen Unit	2	60
4	Turbidity	NTU	1.7	4.1
5	Total Dissolved Solids	mg/L	292	168
6	Total Suspended Solids	mg/L	1.7	4.1
7	Total Hardness as CaCO3	mg/L	69.3	87.1
8	Calcium as Ca	mg/L	15.1	21.4
9	Magnesium as Mg	mg/L	7.7	8.2
10	Chloride as Cl	mg/L	39.1	21.5
11	Sulphate as SO4	mg/L	33.6	28.2
12	Total Alkalinity as CaCO3	mg/L	130.7	124.7
13	Iron as Fe	mg/L	0.352	4.47
14	Silica as SiO2	mg/L	1.6	6.3
15	Calcium Hardness	mg/L	37.62	53.46
16	Magnesium Hardness	mg/L	31.68	33.66
17	Fluoride as F	mg/L	BQL(LOQ:0.2)	BQL(LOQ:0.2)
18	Sodium as Na	mg/L	28.8	18.5
19	Potassium as k	mg/L	6.82	1.48
20	Nitrate as NO3	mg/L	6.606	17.758
21	BOD	mg/L	11.7	43.2
22	COD	mg/L	41.6	155
23	TKN	mg/L	12.2	26.6
24	DO	mg/L	4.2	3.1

#### Table 3-7 Surface Water Sample Results

**Inference:** The surface water quality is compared with the CPCB Water Quality Criteria against A, B, C, D & E class of water. From the test result, it is found that the both the water does not fit Class A (Drinking Water Source without conventional treatment but after disinfection). But they can be used for outdoor bathing as it meets the requirements shown for class B water.

### 3.3.8 Climatology & Meteorology:

Climate and meteorology of a place can play an important role in the implementation of any developmental project. Meteorology is also the key to understand local air quality as there is an essential

Project	Thiru.S.M.Harish Rough Stone Quarry - 2.00.0 Ha	Draft
Project Proponent	Thiru.S.M.Harish	EIA Report
<b>Project Location</b>	Panchakshipuram Village, Hosur Taluk, Krishnagiri District.	

relationship between meteorology and atmospheric dispersion involving wind in the broadest sense of the term.

The year may broadly be divided into four seasons:

Winter season	:	December to February
Pre-monsoon season	:	March to May
Monsoon season	:	June to September
Post-monsoon season	:	October to November

i) Climate

Eastern part of the district experiences hot climate and Western part has a contrasting pleasant cold climate. The district is hot and dry in summer i.e., from March to June. From July to November is rainy season and between December to February winter prevails with very cold and misty.

ii) Temperature

The average daily temperature ranges from a maximum of 36 °C to a minimum of 28 °C

iii) Rainfall:

Krishnagiri receives rainfall from both the northeast and the southwest monsoons. Monsoon season is from the months of July to November. During this time, temperature is mild and pleasant. Heavy rainfall is expected in short intervals during this period. December to February are winter months. This district gets maximum rainfall in November (274.7mm).

#### KRISHNAGIRI DISTRICT -NORMAL AND ACTUAL RAINFALL (2017 TO 2021)

Year	Jan	Feb	Mar	Apr	May	Jun	Jul	Aug	Sep	Oct	Nov	Dec
	R/F	R/F	R/F	R/F	R/F	R/F	R/F	R/F	R/F	R/F	R/F	R/F
2017	5.7	0	48.7	37.9	198.6	19.1	24.6	189.7	291.7	219	54.5	56.2
2018	0	1.3	34.9	14.4	114.5	41.1	10.5	18.5	152.1	85.2	33.2	4.8
2019	13.2	1.2	4.5	47.2	96.5	33.6	34.6	94.7	138.6	177.7	48.7	39.5
2020	0.3	0	6.9	61.7	57.9	59	147.2	66.8	142.1	142	77	42.6
2021	40.1	5.8	0	46.6	75.7	32.4	137.7	70.2	134.9	140.4	282.6	19.1

Source: IMD

Project	Thiru.S.M.Harish Rough Stone Quarry - 2.00.0 Ha	Draft
Project Proponent	Thiru.S.M.Harish	EIA Report
<b>Project Location</b>	Panchakshipuram Village, Hosur Taluk, Krishnagiri District.	

## Metrological Data

The meteorological data – Temperature, rainfall, Wind Speed, Wind direction are recorded through AWS by setting it up in the site.

## vi) Wind Rose Diagram

The wind rose denotes a class of diagrams designed to display the distribution of wind direction at a given location over a period of time. Wind roses are also useful as they project a large quantity of data in a simple graphical plot.

The wind speed & wind direction data are taken and wind rose is plotted for July to September 2022.

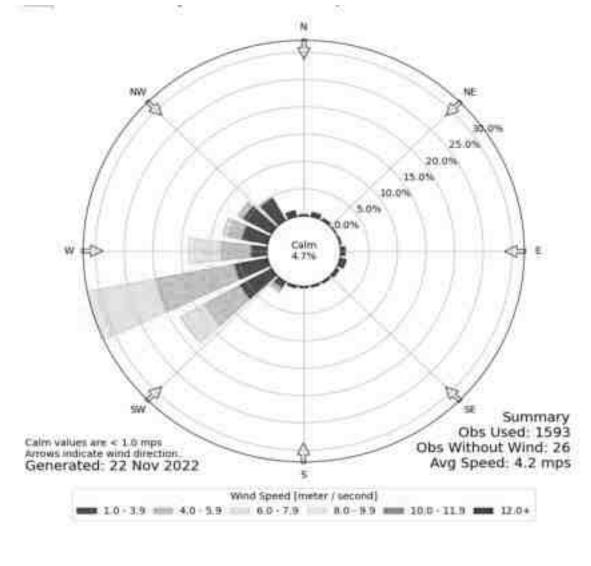


Figure 3-6 Wind rose

Project	Thiru.S.M.Harish Rough Stone Quarry - 2.00.0 Ha	Draft
Project Proponent	Thiru.S.M.Harish	EIA Report
<b>Project Location</b>	Panchakshipuram Village, Hosur Taluk, Krishnagiri District.	

#### 3.3.9 Selection of Sampling Locations:

Four Monitoring locations along with the project site is selected based on Wind Direction & Wind Speed. All the monitoring locations are chosen in the downwind direction.

### 3.4 Ambient Air Quality

Environmental Paramet	ers: Ambient Air							
Monitoring Period	July to September 2022							
Design Criteria	The monitoring stations are selected b	ased on factors	like					
	topography/terrain, prevailing met	teorological c	onditions like					
	predominant wind direction (July to	September 202	22), etc, play a					
	vital role in the selection of air samp	oling stations. I	Based on these					
	criteria, 5 air sampling station were	selected in the	area as shown					
	below.							
Monitoring Locations	Location & Code	Distance	Direction					
		(km)						
	Project Site - AAQ 1 -							
	PUP School – AAQ 2	2.58	W					
	Alenatham Govt. School – AAQ 3	2.56	S					
	Govt. High School, Doddabelur -	3.04	E					
	AAQ 4							
	Nearby Onnupalli Village – AAQ 5	3.80	N					
Methodology	Respirable Particulate Matter (PM10)	) - Gravimetric	(IS 5182: Part					
	23:2006)							
	Particulate Matter PM2.5 - Gravimetr	ic (Fine particu	late matter)					
	Sulphur Dioxide - Calorimetric (Wes	t & Gaeke Met	thod) (IS 5182:					
	Part 02: 2001)							
	Nitrogen Dioxide - Calorimetric (Modified Jacob & Hocheiser							
	Method) (IS 5182: Part 06:2006)							
Frequency of Monitorin	2 days in a week, 4 weeks in a month	for 3 months in	a season.					

## Table 3-8: Selection of Sampling Location

### 3.4.1 Ambient Air Quality: Results & Discussion

The test results of the ambient air quality monitored in project site and other four locations is summarized below.

Project	Thiru.S.M.Harish Rough Stone Quarry - 2.00.0 Ha	Draft EIA Report
Project Proponent	Thiru.S.M.Harish	
Project Location	Panchakshipuram Village, Hosur Taluk, Krishnagiri District.	

## Table 3-9 Ambient Air Quality

			PM	10 (µg	/m³)		PM 2.5 (μg/m <sup>3</sup> ) SO2 (μg/m <sup>3</sup> )				NOx ( $\mu g/m^3$ )						
Code	Location	Min	Max	Avg	98 percentile	Min	Max	Avg	98 percentile	Min	Max	Avg	98 percentile	Min	Max	Avg	98 percentile
AAQ 1	Project Site	40	53	47.3	52	17	26	21.5	25	4	9	7.0	9.75	10	23	15.6	23.1
AAQ 2	PUP School	39	50	44.9	49.5	17	23	20.5	23	7	13	7.3	10.08	11	24	16.4	22.7
AAQ 3	Alenatham Govt School	48	57	52.2	56.3	19	26	23.1	26	5	12	6.5	9.54	10	22	14.8	21
AAQ 4	Doddabelur Govt School	51	63	58.0	63.04	20	30	25.7	30.3	4	11	10.3	13.157	17	29	23.7	29.1
AAQ 5	Onnupalli	45	57	51.3	56.7	20	27	22.7	26.5	5	11	7.0	10	11	22	15.7	21.5
NAAQ Residentia	Standards - al Area		100 (	ug/m <sup>3</sup>	)		60(μ <u></u>	g/m <sup>3</sup> )	I		80	(μg/m <sup>3</sup>	3)		80 (µ	ıg/m³	)

Project	Thiru.S.M.Harish Rough Stone Quarry - 2.00.0 Ha	Draft
Project Proponent	Thiru.S.M.Harish	EIA Report
<b>Project Location</b>	Panchakshipuram Village, Hosur Taluk, Krishnagiri District.	

## 3.4.2 Interpretation of ambient air quality:

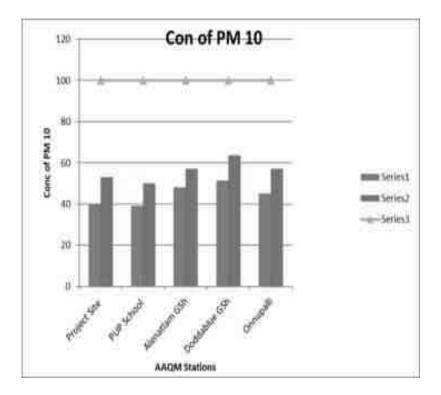
To assess the impact, AAQ were monitored in project site and four locations.

Observation:

The Maximum value of PM10 (63  $\mu$ g/m3), PM 2.5 (30  $\mu$ g/m3), SOx (12  $\mu$ g/m3) ,NOx (29  $\mu$ g/m3) is observed in different places.

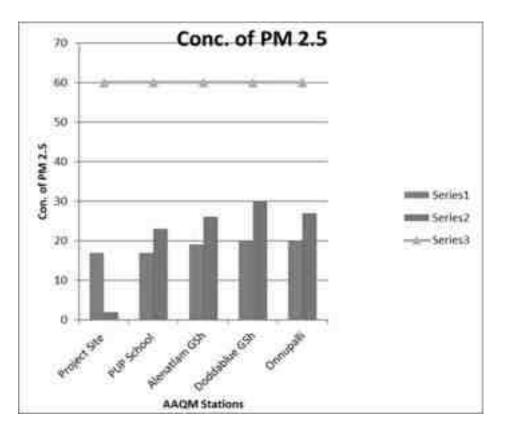
### Inference:

The monitoring results for PM10, PM2.5, Sox, NOx was found to be high in Doddabelur Government School which is due to high movement of vehicles. The observed values are all well within the Standards prescribed by NAAQ.



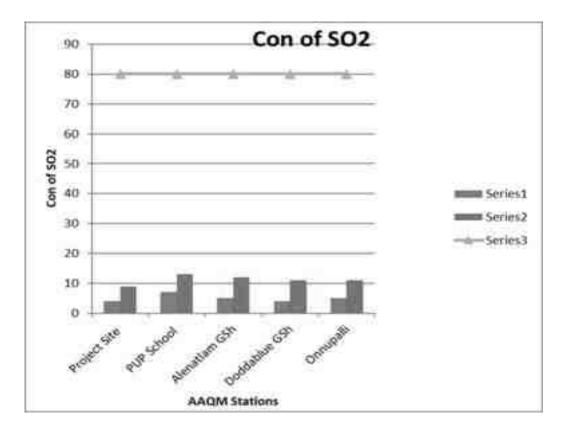
## Figure 3-7 Concentration of PM10 (µg/m<sup>3</sup>) in Study Area

Project	Thiru.S.M.Harish Rough Stone Quarry - 2.00.0 Ha	Draft
Project Proponent	Thiru.S.M.Harish	EIA Report
<b>Project Location</b>	Panchakshipuram Village, Hosur Taluk, Krishnagiri District.	



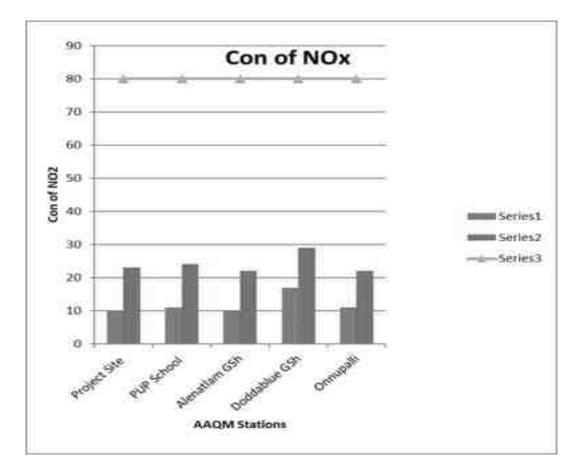
## Figure 3-8 Concentration of PM2.5 (µg/m<sup>3</sup>) in Study Area

Project	Thiru.S.M.Harish Rough Stone Quarry - 2.00.0 Ha	Draft
Project Proponent	Thiru.S.M.Harish	EIA Report
<b>Project Location</b>	Panchakshipuram Village, Hosur Taluk, Krishnagiri District.	



## Figure 3-9 Concentration of SOx (µg/m<sup>3</sup>) in Study Area

Project	Thiru.S.M.Harish Rough Stone Quarry - 2.00.0 Ha	Draft
Project Proponent	Thiru.S.M.Harish	EIA Report
<b>Project Location</b>	Panchakshipuram Village, Hosur Taluk, Krishnagiri District.	



## Figure 3-10 Concentration of NOx (µg/m3) in Study Area

#### 3.5 Noise Environment:

#### Table 3-10 Noise Analysis

Environmental Parameters: Noise Analysis							
Monitoring Period	July to September 2022						
Design Criteria	Based on the Sensitivity of the area						
Monitoring Locations	Project Site – N 1						
	PUP School – N 2						
	Alenatham Govt. School – N 3						
	Doddabellur Govt. School - N 4						
	Onnupalli – N 5						

Project	Thiru.S.M.Harish Rough Stone Quarry - 2.00.0 Ha	Draft
Project Proponent	Thiru.S.M.Harish	EIA Report
<b>Project Location</b>	Panchakshipuram Village, Hosur Taluk, Krishnagiri District.	

Methodology	Noise level measurements were taken at the selected						
	locations using noise level meter both during day ar						
	night time. Noise level measurements were taken						
	continuously for 24 hours at hourly intervals						
Frequency of Monitoring	Noise samples were collected from 5 locations - Once						
	season						

Ambient Noise Levels are monitored in the chosen 5 Locations including the project Site and the monitoring results are summarized below

## 3.5.1 Day Noise Level (Leq day)

Location	Leq day in dB(A)						
	Max	Min	Average				
Project Site – N 1	53	38	48				
PUP School – N 2	55	41	50				
Alenatham Govt. School - N3	61	51	57				
Doddabellur Govt. School - N 4	56	44	51				
Onnupalli – N 5	58	47	53				

## Table 3-11 Day Noise Level (Leq day)

## 3.5.2 Night Noise Level (Leq Night)

#### Table 3-12 Night Noise Level (Leq Night)

	Leq	Leq Night in dB(A)						
Location	Max	Min	Average					
Project Site – N 1	40	30	35					
PUP School – N 2	41	34	38					
Alenatham Govt. School - N3	49	40	44					
Doddabellur Govt. School - N 4	45	37	40					
Onnupalli – N 5	45	36	41					

Project	Thiru.S.M.Harish Rough Stone Quarry - 2.00.0 Ha	Draft
Project Proponent	Thiru.S.M.Harish	EIA Report
<b>Project Location</b>	Panchakshipuram Village, Hosur Taluk, Krishnagiri District.	

#### **Observation:**

The maximum Day noise and Night noise were found to be 61 dB(A) and 49 dB(A) respectively in Alenatham Govt. School. The minimum Day Noise and Night noise were 38 dB(A) and 30 dB(A) respectively which was observed in Project Site.

The observed values are all well within the Standards prescribed by CPCB.

#### 3.6 Soil Environment

Soil environment is studied for 10 km radius from the project site. The 10 km radius image shows that the soil is not affected by any kind of erosion.

### 3.6.1 Baseline Data:

The present study of the soil quality establishes the baseline characteristics which will help in future in identifying the incremental concentrations if any, due to the operation Phase of the proposed project. The sampling locations have been identified with the following objectives:

- To determine the impact of proposed project on soil characteristics and
- To determine the impact on soils more importantly from agricultural productivity point of view.

Environmental Parameters: Soil Quality Analysis								
Monitoring Period	July to September 2022							
Design Criteria	Based on the environmental settings of the study area							
Monitoring Locations	Project Site – SQ 1 PUP School – SQ 2 Alenatham Govt. School – SQ 3 Doddabellur Govt. School - SQ 4 Onnupalli – SQ 5							
Methodology	Composite soil samples using sampling augers and field capacity apparatus							

## Table 3-13 Soil Quality Analysis

		-
Project	Thiru.S.M.Harish Rough Stone Quarry - 2.00.0 Ha	Draft
Project Proponent	Thiru.S.M.Harish	EIA Report
<b>Project Location</b>	Panchakshipuram Village, Hosur Taluk, Krishnagiri District.	

Frequency of Monitoring	Soil samples were collected from 5 locations					
	Once in a season					

To assess the soil quality of the study area, 5 monitoring stations were selected and the results are summarized below.

Parameters	Unit	Project Site SQ 1	SQ 2	SQ 3	SQ 4	SQ 5
pH (at 25°C)	-	7.70	7.26	7.40	7.92	8.14
Specific Electrical	mS/cm					
Conductivity		0.10	0.16	0.14	0.15	0.20
Water Holding Capacity	ml/l	7.96	6.40	6.80	7.90	7.90
Chloride	g/cm <sup>3</sup>	143	62	134	145	80
Soluble Calcium	mg/kg	30	39	19	48	39
Soluble Sodium	mg/kg	51	75	46	80	68
Soluble Potassium	mg/kg	15	23	14	24	20
Organic matter	%	4.6	4.8	5.2	3.6	3.7
Soluble Magnesium	mg/kg	7	43	22	51	37
Total Soluble Sulphates	%	66	29	35	36	55
Cation Exchange Capacity	mg/kg	9.5	10.5	10.1	12.2	13.3
Total Nitrogen	%	NIL	NIL	NIL	NIL	NIL
Bulk Density	meq/100g	171	149	103	183	191
Phosphorous	meq/kg	0.016	0.016	0.017	0.028	0.034
Sand	%	1.3	1.2	1.1	1.2	1.2
Clay	mg/kg	184	173	169	178	224
Silt	mg/kg	50	58	54	56	48
SAR	mg/kg	8	1	2	1	6
Silicon	%	42	41	44	43	46

# Table 3-14 Soil Quality Analysis Results

Project	Thiru.S.M.Harish Rough Stone Quarry - 2.00.0 Ha	Draft
Project Proponent	Thiru.S.M.Harish	EIA Report
<b>Project Location</b>	Panchakshipuram Village, Hosur Taluk, Krishnagiri District.	

## 3.6.1.1 Physical Properties:

Regular cultivation practices increase the bulk density of soils thus inducing compaction. This results in reduction in water percolation rate and penetration of roots through soils. The soils with low bulk density have favorable physical conditions whereas those with high bulk density exhibit poor physical conditions for agriculture crops. The bulk density of soil was found to be 103-191 which does not suits for agriculture purposes. The water holding capacity was found in the range of 6.4 ml/l to 7.96 ml/l.

## 3.6.1.2 Chemical Properties:

Chemical characteristics of soils include pH, exchangeable cations and fertility status in the form of NPK values and organic matter. The value of the pH ranges from 6.80 to 8.14, which it indicates majority of pH of the soil is slightly alkaline. The soil in the project site is sodic in nature, which challenges because they tend to have very poor structure which limits or prevents water infiltration and drainage. The organic matter varies from 3.6 to 5.2 %, which indicates the soil is slightly unfertile.

## 3.7 Ecology and Biodiversity

Ecology and Biodiversity is studied for 10 km radius around the project site. Project site and 2 km around the project site is considered as core zone and from 2 km to 10 km radius, it is considered as buffer zone.

- Primary field survey is carried out for the assessment of flora and fauna in the core zone
- Secondary data from Journals/Literature were studied and compiled to understand the species present in the buffer zone

## 3.7.1 Methods available for floral analysis:

## 3.7.1.1 Plot Sampling Methods

- > Quadrat 2D shape (e.g. square or rectangle, or other shape) used as a sampling unit
- > Transect
  - Line transects feature only a length dimension, usually defined by a tape stretched across the area to be sampled.

Project	Thiru.S.M.Harish Rough Stone Quarry - 2.00.0 Ha	Draft
Project Proponent	Thiru.S.M.Harish	EIA Report
<b>Project Location</b>	Panchakshipuram Village, Hosur Taluk, Krishnagiri District.	

- Belt transects have a width as well as length.
- Pace-transects are established when the observer strides along an imaginary line across the sample site and uses their foot placement to determine specific sampling points.

#### 3.7.1.2 Plot less Sampling Methods

- Closest individual method Distance is measured from each random point to the nearest individual.
- > Nearest neighbour method Distance is measured from an individual to its nearest neighbour.
- Random pairs method Distance is measured from one individual to another on the opposite side of the sample point.
- Point-centered quarter (PCQ) method Distance is measured from the sampling point to the nearest individual in each quadrat.

### 3.7.2 Field study & Methodology adopted:

To assess the suitability of the methodology, random field survey was done. Field survey was conducted around 2 km radius from the project site and five locations were chosen based on the species density. Quadrat method is chosen for the proposed study as compared to other sampling methods, because they are relatively simple to use. Quadrat plots are uniform in size and shape and distributed randomly throughout the sample area, which makes the study design straightforward. They are also one of the most affordable techniques because they require very few materials.

### 3.7.3 Study outcome:

Phyto-sociological parameters, such as *Density, Frequency, Basal Area, Abundance and Importance Value Index* of individual species (Trees) were determined in randomly placed quadrate of different sizes in the study area. Relative frequency, relative basal area and relative density were calculated and the sum of these three represented Importance Value Index (IVI) for various species. For shrubs, herbs and grasses, *Density, Frequency, Relative Density & Relative Frequency were found*.

Sample plots were selected in such a way to get maximum representation of different types of vegetation and plots were laid out in different part of the study area of 2 km radius. Analysis of the vegetation will help in determining the relative importance of each species in the study area and to reveal if any economically valuable species is threatened in the process.

Project	Thiru.S.M.Harish Rough Stone Quarry - 2.00.0 Ha	Draft
Project Proponent	Thiru.S.M.Harish	EIA Report
<b>Project Location</b>	Panchakshipuram Village, Hosur Taluk, Krishnagiri District.	

# Table 3-15 Calculation of Density, Frequency (%), Dominance, Relative Density, Relative Frequency, Relative Dominance & Important Value Index

Parameters	Formula
Density	Total No. of individuals of species/ Total No. of Quadrats used in sampling
Frequency (%)	(Total No. of Quadrats in which species occur/ Total No. of Quadrats studied) * 100
Dominance	Total Basal Area /Total area sampled
Abundance	Total No. of individuals of species/ No. of Quadrats in which they occur
Relative Density	(Total No. of individuals of species/Sum of all individuals of all species) * 100
Relative Frequency	(Total No. of Quadrats in which species occur/ Total No. of Quadrats occupied by all species) * 100
Relative Dominance	Dominance of a given species/Total Dominance of all species
Important Value Index	Relative Density + Relative Frequency + Relative Dominance

Project	Thiru.S.M.Harish Rough Stone Quarry - 2.00.0 Ha	Draft
Project Proponent	Thiru.S.M.Harish	EIA Report
Project Location	Panchakshipuram Village, Hosur Taluk, Krishnagiri District.	

S. No.	Scientific Name	Local Name	Total No. of species	Total of Quadrants with species	Total No. of Quadrants	Density	Frequency (%)	Abundance	Dominance	Relative Density	Relative Frequency	Relative Dominance	IVI	IUCN Conservation Status
1	Ficus Carica	Athi Maram	2	2	6	0.33	33.33	1	0.28	1.68	2.17	4.45	8.31	Least Concern
2	Cocos nucifera	Thennai	10	6	6	1.67	100.0	1.67	0.15	8.40	6.52	2.39	17.32	Not assessed
3	Azadirachta indica	Veppam	17	6	6	2.83	100.0	2.83	0.13	14.2 9	6.52	1.98	22.79	Not assessed
4	Tamarindus indica	Puli	10	6	6	1.67	100.0	1.66	0.20	8.40	6.52	3.09	18.02	Not assessed
5	Mangifera indica	Mamaram	7	6	6	1.17	100.0	1.16	0.07	5.88	6.52	1.11	13.52	Data insufficient
6	Morinda pubescens	Nuna	6	6	6	1.00	100.0	1	0.24	5.04	6.52	3.74	15.31	Not assessed
7	Couroupita guianensis	Nagalingam	5	3	6	0.83	50.00	1.67	0.14	4.20	3.26	2.18	9.64	Not assessed
8	Bombax ceiba	Sittan	4	4	6	0.67	66.67	1	0.08	3.36	4.35	1.27	8.98	Not assessed
9	Acacia nilotica	Karuvelai	4	4	6	0.67	66.67	1	0.28	3.36	4.35	4.45	12.16	Least Concern
10	Bambusa vulgaris	Moongil	4	4	6	0.67	66.67	1	0.50	3.36	4.35	7.92	15.63	Not assessed
11	Syzygium cumini	naval	5	1	6	0.83	16.67	5	0.11	4.20	1.09	1.79	7.07	Not assessed
12	Carica papaya	Рарауа	3	3	6	0.50	50.00	1	0.09	2.52	3.26	1.43	7.21	Not assessed
13	Psidium guajava	Guava	3	3	6	0.50	50.00	1	0.23	2.52	3.26	3.61	9.39	Not assessed
14	Cassia siamea	ManjalKonrai	3	2	6	0.50	33.33	1.5	0.07	2.52	2.17	1.11	5.81	Least Concern
15	Ficus religiosa	Arasa maram	3	3	6	0.50	50.00	1	0.09	2.52	3.26	1.35	7.13	Not assessed

## Table 3-16 Tree Species in the core Zone

Project	Thiru.S.M.Harish Rough Stone Quarry - 2.00.0 Ha	Draft
Project Proponent	Thiru.S.M.Harish	EIA Report
Project Location	Panchakshipuram Village, Hosur Taluk, Krishnagiri District.	

16	Musa paradise	Vaazhai	3	3	6	0.50	50.00	1	0.08	2.52	3.26	1.19	6.97	Not
	-													assessed
17	Prosopis juliflora	Vaelikaruvai	3	3	6	0.50	50.00	1	0.21	2.52	3.26	3.34	9.13	Not
														assessed
18	Tectona grandis	Thekku	3	3	6	0.50	50.00	1	0.12	2.52	3.26	1.88	7.66	Not
														assessed
19	Thespesia populnea	Poovarasam	3	3	6	0.50	50.00	1	0.15	2.52	3.26	2.39	8.18	Not
														assessed
20	Causuarina equisetifolia	Savukku	2	2	6	0.33	33.33	1	0.21	1.68	2.17	3.34	7.20	Not
	-													assessed
21	Alstonia scholaris	Elilaipalai	2	2	6	0.33	33.33	1	0.27	1.68	2.17	4.31	8.16	Least
		-												Concern
22	Anacardium	Cashew	1	1	6	0.17	16.67	1	0.44	0.84	1.09	6.96	8.88	Not
	occidentale													assessed
23	Artocarpus	Palaa	2	2	6	0.33	33.33	1	0.18	1.68	2.17	2.85	6.70	Not
	heterophyllus		_	-	Ũ	0.00	00100	-	0110	1.00			0110	assessed
24	1 3	Vilvam	1	1	6	0.17	16 67	1	0.16	0.84	1.09	2.50	4.43	Not
24	Aegle marmelos	viivain	1	1	6	0.17	16.67	1	0.16	0.84	1.09	2.50	4.45	assessed
25	Delonix elata	Perungondrai	1	1	6	0.17	16.67	1	0.17	0.84	1.09	2.62	4.54	Least
23	Delollix elata	Perungonurai	1	1	0	0.17	10.07	1	0.17	0.04	1.09	2.02	4.54	Concern
26	Pithecellobium dulce	Kodukapuli	1	1	6	0.17	16.67	1	0.14	0.84	1.09	2.18	4.11	Not
20	r intecentobrum duice	Коцикарин	1	1	0	0.17	10.07	1	0.14	0.04	1.09	2.10	4.11	assessed
27	Citrus medica	Elumichai	2	2	6	0.33	33.33	1	0.23	1.68	2.17	3.61	7.46	Not
21	Citi us incuica	Liumunai	2	2	0	0.55	55.55	I	0.23	1.00	2.17	5.01	7.40	assessed
		Total	110	83					5.02					
		10141	110	05					5.02					

Project	Thiru.S.M.Harish Rough Stone Quarry - 2.00.0 Ha	Draft
Project Proponent	Thiru.S.M.Harish	EIA Report
Project Location	Panchakshipuram Village, Hosur Taluk, Krishnagiri District.	

#### Table 3-17 Shrubs in the Core Zone

S. No.	Scientific Name	Local Name	Total No. of species	Total of Quadrants with species	Total No. of Quadrants	Density	Frequency (%)	Abundance	Relative Density	Relative Frequency	IUCN Conservation Status
1	Jatropagossypifolia	Kaatamanaku	32	17	24	1.17	0.71	1.65	14.43	17.17	Not Assessed
2	Calotropis gigantea	Erukam	16	12	24	0.58	0.50	1.17	7.22	12.12	Not Assessed
3	Tabernaemontanadivaricata	Crepe Jasmine	4	3	24	0.13	0.13	1	1.55	3.03	Not Assessed
4	Catharanthus roseus	Nithyakalyani	4	3	24	0.13	0.13	1	1.55	3.03	Not Assessed
5	Datura metal	Ummattangani	7	4	24	0.21	0.17	1.25	2.58	4.04	Not Assessed
6	Robiniapseudoacacia	Black locust	15	5	24	0.71	0.21	3.4	8.76	5.05	Least Concern
7	Acalypha indica	Kuppaimeni	18	8	24	0.83	0.33	2.5	10.31	8.08	Not Assessed
8	Stachytarpheaurticifolia	Rat tail	13	9	24	0.63	0.38	1.67	7.73	9.09	Not Assessed
9	Woodfordiafruiticosa	Velakkai	4	3	24	0.13	0.13	1	1.55	3.03	Least Concern
10	Hibiscus rosa sinensis	Sembaruthi	3	2	24	0.13	0.08	1.5	1.55	2.02	Not Assessed
11	Lantana camara	Unnichedi	8	6	24	0.38	0.25	1.5	4.64	6.06	Not Assessed
12	Parthenium hysterophorous	Vishapoondu	45	13	24	2.08	0.54	3.85	25.77	13.13	Not Assessed
13	Euphorbia geniculata	Amman Pacharisi	5	3	24	0.13	0.13	1	1.55	3.03	Not Assessed

Project	Thiru.S.M.Harish Rough Stone Quarry - 2.00.0 Ha	Draft
Project Proponent	Thiru.S.M.Harish	EIA Report
Project Location	Panchakshipuram Village, Hosur Taluk, Krishnagiri District.	

#### Table 3-18 Herbs & Grasses in the core zone

S. No.	Scientific Name	Local Name	Total No. of species	Total of Quadrants with species	Total No. of Quadrants	Density	Frequency (%)	Abundance	Relative Density	Relative Frequency	IUCN Conservatio n status
1	Helicteresisora	Valampuri	4	2	30	0.07	0.07	1	0.79	2.15	Not assessed
2	Tridax procumbens	Vettukaayathalai	7	4	30	0.17	0.13	1.25	1.98	4.30	Not assessed
3	Heraculem spondylium	Hog Weed	19	10	30	0.67	0.33	2	7.94	10.75	Not assessed
4	Tridax procumbens	Cuminipachai	18	4	30	0.50	0.13	3.75	5.95	4.30	Not assessed
5	Senna occidentalis	Nattamsakarai	30	4	30	0.83	0.13	6.25	9.92	4.30	Not assessed
6	Plumbago zeylanica	Chittiramoolam	12	3	30	0.10	0.10	1	1.19	3.23	Not assessed
7	Scrophularia nodosa	Sarakkothini	18	7	30	0.50	0.23	2.14	5.95	7.53	Not assessed
8	Viburnum dentatum	Viburnum	7	5	30	0.17	0.17	1	1.98	5.38	Least concern
9	Cynodondactylon	Arugu	15	6	30	0.40	0.20	2	4.76	6.45	Not assessed
10	Euphorbia hirta	Amman Pacharisi	7	4	30	0.17	0.13	1.25	1.98	4.30	Not assessed
11	Sida cordifolia	Maanikham	50	4	30	1.50	0.13	11.25	17.86	4.30	Not assessed
12	Sida acuta	Malaidangi	12	3	30	0.33	0.10	3.33	3.97	3.23	Not assessed
13	Laportea canadensis	Peruganchori	28	20	30	1.00	0.67	1.5	11.90	21.51	Not assessed
14	Sporobolus fertilis	Giant Parramatta Grass	10	4	30	0.30	0.13	2.25	3.57	4.30	Not assessed
15	Tephrosia purpurea	Kavali	23	4	30	0.67	0.13	5	7.94	4.30	Not assessed

Project	Thiru.S.M.Harish Rough Stone Quarry - 2.00.0 Ha	Draft
Project Proponent	Thiru.S.M.Harish	EIA Report
<b>Project Location</b>	Panchakshipuram Village, Hosur Taluk, Krishnagiri District.	

3.7.4 Calculation of species diversity by Shannon – wiener Index, Evenness and richness by Margalef:

Biodiversity index is a quantitative measure that reflects how many different type of species, there are in a dataset, and simultaneously takes into account how evenly the basic entities (such as individuals) are distributed among those types of species. The value of biodiversity index increases both when the number of types increases and when evenness increases. For a given number of type of species, the value of a biodiversity index is maximized when all type of species are equally abundant. Interpretation of Vegetation results in the study area is given below.

Description	Formula
Species diversity – Shannon – Wiener	$H=\Sigma[(p_i)*\ln(p_i)]$
Index	Where $p_{\mathrm{i}}$ : Proportion of total sample represented by species
	i:number of individuals of species i/ total number of samples
Evenness	H/H <sub>max</sub>
	$H_{max} = ln(s) = maximum diversity possible$
	S=No. of species
Species Richness by Margalef	$RI = S-1/\ln N$
	Where S = Total Number of species in the community
	N = Total Number of individuals of all species in the
	community

## Table 3-19 Calculation of species diversity

3.7.5 Calculation of species diversity by Shannon – wiener Index, Evenness and richness by Margalef for trees

#### i. Species Diversity

Scientific Name	Common	No. of	Pi	ln (Pi)	Pi x ln (Pi)
	Name	Species			
Ficus Carica	Athi Maram	2	0.018182	-4.00733	-0.07286
Cocos nucifera	Thennai	10	0.090909	-2.3979	-0.21799
Azadirachta indica	Veppam	17	0.154545	-1.86727	-0.28858
Tamarindus indica	Puli	10	0.090909	-2.3979	-0.21799
Mangifera indica	Mamaram	7	0.063636	-2.75457	-0.17529
Morinda pubescens	Nuna	6	0.054545	-2.90872	-0.15866
Couroupita guianensis	Nagalingam	5	0.045455	-3.09104	-0.1405
Bombax ceiba	Sittan	4	0.036364	-3.31419	-0.12052
Acacia nilotica	Karuvelai	4	0.036364	-3.31419	-0.12052

Project	Thiru.S.M.Harish Rough Stone Quarry - 2.00.0 Ha	Draft
Project Proponent	Thiru.S.M.Harish	EIA Report
<b>Project Location</b>	Panchakshipuram Village, Hosur Taluk, Krishnagiri District.	

Bambusa vulgaris	Moongil	4	0.036364	-3.31419	-0.12052
Syzygium cumini	naval	5	0.045455	-3.09104	-0.1405
Carica papaya	Papaya	3	0.027273	-3.60187	-0.09823
Psidium guajava	Guava	3	0.027273	-3.60187	-0.09823
Cassia siamea	ManjalKonrai	3	0.027273	-3.60187	-0.09823
Ficus religiosa	Arasa maram	3	0.027273	-3.60187	-0.09823
Musa paradise	Vaazhai	3	0.027273	-3.60187	-0.09823
Prosopis juliflora	Vaelikaruvai	3	0.027273	-3.60187	-0.09823
Tectona grandis	Thekku	3	0.027273	-3.60187	-0.09823
Thespesia populnea	Poovarasam	3	0.027273	-3.60187	-0.09823
Causuarina equisetifolia	Savukku	2	0.018182	-4.00733	-0.07286
Alstonia scholaris	Elilaipalai	2	0.018182	-4.00733	-0.07286
Anacardium occidentale	Cashew	1	0.009091	-4.70048	-0.04273
Artocarpus heterophyllus	Palaa	2	0.018182	-4.00733	-0.07286
Aegle marmelos	Vilvam	1	0.009091	-4.70048	-0.04273
Delonix elata	Perungondrai	1	0.009091	-4.70048	-0.04273
Pithecellobium dulce	Kodukapuli	1	0.009091	-4.70048	-0.04273
Citrus medica	Elumichai	2	0.018182	-4.00733	-0.07286
Total		110			-3.02215005

## H (Shannon Diversity Index) =3.02

## Shrubs

Scientific Name	Common Name	No. of	Pi	ln (Pi)	Pi x ln (Pi)
		Species			
Jatropagossypifolia	Kaatamanaku	32	0.183908	-1.69332	-0.31142
Calotropis gigantea	Erukam	16	0.091954	-2.38647	-0.21945
Tabernaemontanadivaricata	Crepe Jasmine	4	0.022989	-3.77276	-0.08673
Catharanthus roseus	Nithyakalyani	4	0.022989	-3.77276	-0.08673
Datura metal	Ummattangani	7	0.04023	-3.21315	-0.12926
Robiniapseudoacacia	Black locust	15	0.086207	-2.45101	-0.21129
Acalypha indica	Kuppaimeni	18	0.103448	-2.26868	-0.23469
Stachytarpheaurticifolia	Rat tail	13	0.074713	-2.59411	-0.19381
Woodfordiafruiticosa	Velakkai	4	0.022989	-3.77276	-0.08673
Hibiscus rosa sinensis	Sembaruthi	3	0.017241	-4.06044	-0.07001
Lantana camara	Unnichedi	8	0.045977	-3.07961	-0.14159
Parthenium hysterophorous	Vishapoondu	45	0.258621	-1.35239	-0.34976
Euphorbia geniculata	Amman Pacharisi	5	0.028736	-3.54962	-0.102
Total		174			-2.2234

H (Shannon Diversity Index) =2.22

Project	Thiru.S.M.Harish Rough Stone Quarry - 2.00.0 Ha	Draft
Project Proponent	Thiru.S.M.Harish	EIA Report
<b>Project Location</b>	Panchakshipuram Village, Hosur Taluk, Krishnagiri District.	

#### Herbs

Scientific Name	Common Name	No. of Species	Pi	ln (Pi)	Pi x ln (Pi)
Helicteresisora	Helicteresisora Valampuri		0.015385	-4.17439	-0.06422
Tridax procumbens	Vettukaayathalai	7	0.026923	-3.61477	-0.09732
Heraculem spondylium	Hog Weed	19	0.073077	-2.61624	-0.19119
Tridax procumbens	Cuminipachai	18	0.069231	-2.67031	-0.18487
Senna occidentalis	Nattamsakarai	30	0.115385	-2.15948	-0.24917
Plumbago zeylanica	Chittiramoolam	12	0.046154	-3.07577	-0.14196
Scrophularia nodosa	Sarakkothini	18	0.069231	-2.67031	-0.18487
Viburnum dentatum	rnum dentatum Viburnum		0.026923	-3.61477	-0.09732
Cynodondactylon	Arugu	15	0.057692	-2.85263	-0.16457
Euphorbia hirta	Amman Pacharisi	7	0.026923	-3.61477	-0.09732
Sida cordifolia	Maanikham	50	0.192308	-1.64866	-0.31705
Sida acuta	Malaidangi	12	0.046154	-3.07577	-0.14196
Laportea canadensis	Peruganchori	28	0.107692	-2.22848	-0.23999
Sporobolus fertilis	Giant Parramatta Grass	10	0.038462	-3.2581	-0.12531
Tephrosia purpurea	Kavali	23	0.088462	-2.42519	-0.21454
Total		260			-2.51

#### H (Shannon Diversity Index) =2.51

i. Species diversity calculation

Details	H	Hmax	Evenness	Species Richness (Margalef)
Trees	3.02	3.36	0.89	5.95
Shrubs	2.22	2.56	0.86	2.32
Herbs	2.51	2.70	0.92	2.51

From the above, it can be interpreted that herb community has higher diversity. While the tree community shows less diversity. It is also observed that most of the quadrates have controlled generation of plant species with older strands. Higher herb species diversity can be interpreted as a greater number of successful species and a more stable ecosystem where more ecological niches are available, environmental change is less likely to be damaging to the ecosystem as a whole. Species richness is high for herb community when compared with tree and shrubs.

Project	Thiru.S.M.Harish Rough Stone Quarry - 2.00.0 Ha	Draft
Project Proponent	Thiru.S.M.Harish	EIA Report
<b>Project Location</b>	Panchakshipuram Village, Hosur Taluk, Krishnagiri District.	

#### 3.7.6 Floral study in the Buffer Zone:

Economically important Flora of the study area

**Agricultural crops:** Paddy, Maize are the main crop grown. Different fruits like Banana, papaya, mangoes, guava and vegetables like brinjal, drumsticks, onion, Coriander also grown by the local people.

**Medicinal species:** The nearby area is also endowed with the several medicinal species which are commonly available in the shrub forest and waste lands. The common medicinal species of the region are Asparagus racemosus (satamulli), Aegle marmelos (golden apple), Azadirachta indica (Neem) etc. **Rare and endangered floral species:** There are no rare or endangered or threatened (RET) species of in the study area. During the vegetation survey, there are no any species which are endangered or threatened under IUCN (International Union for Conservation of Nature and Natural resources) guidelines.

### 3.7.7 Faunal Communities

Both direct and indirect observation methods were used to survey the fauna.

- Point Survey Method: Observations were made in each site for 15 minutes duration.
- Road Side Counts: The observer traveled by motor vehicles from site to site, all sightings were recorded (this was done both in the day and night time). An index of abundance of each species was also established.

• Pellet and Track Counts: All possible animal tracks and pellets were identified and recorded (South Wood, 1978).

Additionally, survey of relevant literature was also done to consolidate the list of fauna distributed in the buffer zone.

Based on the Wildlife Protection Act, 1972 (WPA 1972, Anonymous. 1991, Upadhyay 1995, Chaturvedi and Chaturvedi 1996) species were short-listed as Schedule II or I and considered herein as endangered species. Species listed in Ghosh (1994) are considered as Indian Red List species.

## Methodology Adopted:

Point Survey method was adopted for this development project where observations were made in each site for 15 minutes duration (10 times).

### Study in the core zone:

Project	Thiru.S.M.Harish Rough Stone Quarry - 2.00.0 Ha	Draft
Project Proponent	Thiru.S.M.Harish	EIA Report
<b>Project Location</b>	Panchakshipuram Village, Hosur Taluk, Krishnagiri District.	

Point Survey method was adopted for the study within 2 km radius and the following species were observed.

**Mammals:** No wild mammalian species was directly sighted during the field survey. Discussion with local villagers located around the study area also could not confirm presence of any wild animal in that area. Three stripped Palm Squirrel, Common Indian Hare, Common mongoose, Common Mouse etc were observed during primary survey.

**Avifauna:** Since birds are considered to be the indicators for monitoring and understanding human impacts on ecological systems (Lawton, 1996) attempt was made to gather quantitative data on the avifauna by walk through survey within the entire study area and surrounding areas. From the primary survey, a total of 26 species of avifauna were identified and recorded in the study area. The diversity of avifauna from this region was found to be quite high and encouraging.

The list of fauna species found in the study area is mentioned in Table below.

Scientific Name	Common Name	Schedule of wild	IUCN conservation stat	
		protection act		
Mammals				
Funambulus pennai	Palm Squirrel	IV	Least Concern	
Mus rattus	Indian rat	IV	Not listed	
Bandicota bengalen	Indian mole rat	IV	Least Concern	
Funambulus palma	Three stripped palm squ	IV	Least Concern	
Herestes edwardsii	Common Mangoose	IV	Not listed	
Mus musculus	Common Mouse	IV	Least Concern	
Bandicota indica	Rat	IV	Least Concern	
Lepus nigricollis	Indian Hare	IV	Least Concern	
Felis catus	Cat	Not listed	Not listed	
Canis lupus familia	Indian dog	Not listed	Not listed	
Bos Indicus	Indian Cow	Not listed	Not listed	
Bubalus bubalis	Buffalo	Ι	Not listed	
Sus scrofa domestic	Domestic pig	Not listed	Not listed	
Birds				
Milvus migrans	Black kite	IV	Least concern	

#### Table 3-20 List of fauna species

Project	Thiru.S.M.Harish Rough Stone Quarry - 2.00.0 Ha	Draft
Project Proponent	Thiru.S.M.Harish	EIA Report
<b>Project Location</b>	Panchakshipuram Village, Hosur Taluk, Krishnagiri District.	

Saxicoloides fulicat	Indian Robin	IV	Least concern
Pycnonotus cafer	Red vented Bulbul	IV	Least concern
Phragamaticola aed	Thick billed warbler	IV	Least concern
Pericrocotus	Small Minivet	IV	Least concern
cinnamomeus			
Eudynamys scolopa	Koel	IV	Least concern
Psittacula krameni	Rose ringed parakeet	IV	Least concern
Dicrurus marcocerc	Black drongo	IV	Least concern
Columba livia	Rock pigeon	IV	Least concern
Corvus splendens	House crow	IV	Least concern
Alcedo atthis	Small blue kingfisher	IV	Least concern
Cuculus canorus	Common Cukoo	IV	Least concern
Reptiles & Amphibi	ans		
Chameleon zeylani	Chameleon	IV	Not listed
Calotes versicolor	Common garden lizard	II	Not listed
Bungarus caeruleus	Common krait	IV	Not listed
Ophisops leschenau	Snake eyed lizard		Not listed
Bufo melanostictus	Toad	IV	Least concern
Ptyas mucosa	Rat snakes	IV	Least concern
Hemidactylus sp.	House lizard		Not listed
Butterflies			
Danaus chrysippus	Plain Tiger		Not listed
Papilio demoleus	Common lime		Not listed
Euploea core	Common crow		Least concern
Danaus genutia	Common tiger		Not listed
Eurema brigitta	Small grass yellow		Least concern

#### 3.8 Demography and Socio Economics

The demography survey study is done within 10km radius from the project site. The population, Household, Sex ratio, Literacy rate, SC, ST details for all the villages in the study area is listed below:

Project	Thiru.S.M.Harish Rough Stone Quarry - 2.00.0 Ha	Draft
Project Proponent	Thiru.S.M.Harish	EIA Report
<b>Project Location</b>	Panchakshipuram Village, Hosur Taluk, Krishnagiri District.	

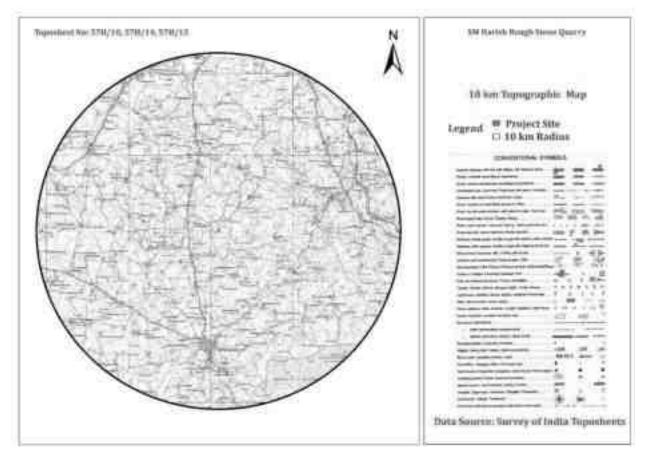


Figure 3.11 Socio Economic map around 10km radius from the project site

## Table 3-21: Demography Survey Study

Source: Census of India, 2011

S.No	Villages	Household	Population	Sex Ratio		Sex Ratio Literacy Rate		SC	ST
				Male	Female	Male	Female		
1	Kakkadasam	108	444	223	221	132	90	130	0
2	Anekolu	152	894	443	451	202	161	1	0
3	Kelamangalam	678	3018	1569	1449	1058	736	178	5
4	Mallasandram	460	2126	1109	1017	742	471	319	0
5	Kasi agraharam	164	761	394	367	254	159	0	95
6	Arasakuppam	95	346	184	162	23	24	0	0
7	Pachapanatti	120	543	274	269	131	97	228	0
8	Anniyalam	58	239	123	116	75	50	1	0
9	Sanamavu	87	447	229	218	128	89	95	0
10	Poonapalli	258	1096	540	556	349	288	370	0

Project	Thiru.S.M.Harish Rough Stone Quarry - 2.00.0 Ha	Draft
Project Proponent		EIA Report
Project Location	Panchakshipuram Village, Hosur Taluk, Krishnagiri District.	

11	Nagondapalli	852	3681	1898	1783	1165	848	596	0
12	Panchakshipura								
	m	205	967	499	468	275	198	392	0
13	Mathigiri	2174	9160	4855	4305	3403	2439	1503	13
14	Denkanikottai	1093	4816	2532	2284	1547	1054	422	0
15	Arasakuppam	2101	9530	4788	4742	3480	2923	1487	0
16	Ballapalli	1607	6656	3411	3245	2475	1968	1360	0
17	Jakkeri	925	4248	2182	2066	1487	1062	659	183
18	Kottur	605	2764	1428	1336	960	635	509	11
19	Malugundapalli	2174	9160	4855	4305	3403	2439	1503	13
20	Muthuganapalli	1093	4816	2532	2284	1547	1054	422	0
21	Hosapuram	2101	9530	4788	4742	3480	2923	1487	0
22	Onalvadi	164	761	394	367	254	159	0	95
23	Sanamavu	937	4540	2339	2201	1317	980	334	17
24	Gopanapalli	650	2873	1484	1389	960	695	583	0
25	Serandapalli	591	2602	1314	1288	797	609	713	0

#### 3.9 Traffic Impact Assessment

Traffic data collected continuously for 24 hours by visual observation and counting of vehicles under three categories, viz., heavy motor vehicles, light motor vehicles and two/three wheelers. As traffic densities on the roads are high, two skilled persons were deployed simultaneously at each station during each shift- one person on each of the two directions for counting the traffic. At the end of each hour, fresh counting and recording was undertaken. Total numbers of vehicles per hour under the three categories were determined.

Project	Thiru.S.M.Harish Rough Stone Quarry - 2.00.0 Ha	Draft
Project Proponent	Thiru.S.M.Harish	EIA Report
<b>Project Location</b>	Panchakshipuram Village, Hosur Taluk, Krishnagiri District.	



Figure 3-12: Site Connectivity

<b>S</b> .	Vehicles	Number of Vehicles	Passenger Car	Total Number of Vehicle	
No	Distribution	Distribution/Day	Unit (PCU)	in PCU	
	SH 17A - Hosur		-	SH 17A	
		Denkanikottai Road			
1	Cars	840	1	840	
2	Buses	303	3	909	
3	Trucks	365	3	1095	
4	Two wheelers	985	0.5	492.5	
5	Three wheelers	385	1.5	577.5	
	Total	2878	-	3914	

Table 3-23: Existing Traffic Scenario and LOS

Project	Thiru.S.M.Harish Rough Stone Quarry - 2.00.0 Ha	Draft
Project Proponent	Thiru.S.M.Harish	EIA Report
<b>Project Location</b>	Panchakshipuram Village, Hosur Taluk, Krishnagiri District.	

Road	V (Volume in	C (Capacity in PCU/hr)	Existing V/C Ratio	LOS
	PCU/hr)			
SH-17A	3914/24=163	413	0.4	В

Note: The existing level may be "Very Good" for SH 17A.

V/C	LOS	Performance
0.0-0.2	А	Excellent
0.2-0.4	В	Very Good
0.4-0.6	С	Good/ Average/ Fair
0.6-0.8	D	Poor
0.8-1.0	Е	Very Poor

Project	Thiru.S.M.Harish Rough Stone Quarry - 2.00.0 Ha	Draft EIA Report
Project Proponent	Thiru.S.M.Harish	
<b>Project Location</b>	Panchakshipuram Village, Hosur Taluk, Krishnagiri District.	

# 4 Anticipated Environmental Impacts & Mitigation Measures

This chapter describes the anticipated impacts on the environment and mitigation measures. The method of assessment of impacts including studies carried out, modeling techniques adopted to assess the impacts where pertinent should be elaborated in this chapter. It should give the details of the impacts on the baseline parameters, both during the construction and operational phases and suggests the mitigation measures to be implemented by the proponent.

## 4.1 Introduction

An environmental impact is defined as any change to the environment, whether adverse or beneficial, resulting from a facility's activities, products, or services. The anticipation of the possible & potential Environmental impact due to the proposed project is a key step in EIA. Based on the impacts assessed, appropriate mitigation measures should be adopted to maintain the environment with less or no damage.

Environmental Impacts can be group into Primary impacts & Secondary Impacts

Primary Impacts: These impacts are directly attributed by the project

*Secondary Impacts:* These are those which are induced by primary impacts and include the associated investments and changed patterns of the social and economic activities by the action.

Assessment of impacts is done for the following Environmental Parameters:

- Land Environment
- ➢ Water Environment
- Air Environment
- Noise Environment
- Biological Environment
- Socio Economic Environment

Project	Thiru.S.M.Harish Rough Stone Quarry - 2.00.0 Ha	Draft EIA Report
Project Proponent	Thiru.S.M.Harish	
Project Location	Panchakshipuram Village, Hosur Taluk, Krishnagiri District.	

#### **4.2 LAND ENVIRONMENT:**

Aspect			Impact			Mitigation Measures
Mining of Rough Stone	The prop	osed 2.	00.0 Ha	mine	located	in The proposed project site is not prone to any
	Panchakshipuram Village, Rough Stone of 509227m <sup>3</sup>					n <sup>3</sup> kind of soil erosion <b>(Source: Bhuvan).</b>
	at a depth	of 50m (	(9m AGL	& 41m l	BGL) for t	ne
	period of five years respectively. The quarry operation				, 8	
	is proposed	-			-	±
	semi mecha		-			
	and bench				•	
	mining leas	e area wil	ll be conve	rted into 1	eservoir.	tree species per year (Casuarina and
						Tamarind) along the roads, outer periphery
		ULTIMA	<b>FE PIT DI</b>	MENSION	1	of the mining area which enhances the
	Section	Bench	Length	Width	Depth	binding property of the soil.
	Section	Denen	(m)	(m)	(m)	It is proposed to improve the affected land
		Ι	64	121	1	wherever possible for better land use, so as to
		II	64	76	7	support vegetation and creation of water
		III	54	109	7	reservoir in the ultimate pit after quarrying.
		IV	49	99	7	
	PIT	V	44	89	7	
		VI	39	79	7	The top soil of the lease area is 19374 m3.
		VII	34	69	7	Topsoil will be utilized for the formation of
		VIII	29	59	7	mine roads, construction of bund and
		IX	24	49	7	Afforestation purposes.
			L			

Project	Thiru.S.M.Harish Rough Stone Quarry - 2.00.0 Ha	Draft EIA Report
Project Proponent	Thiru.S.M.Harish	
Project Location	Panchakshipuram Village, Hosur Taluk, Krishnagiri District.	

	The source of dust generation is majorly due to drilling, blasting (mild blasting if necessary), loading & unloading of the mined out mineral, the impact will be mitigated by water sprinkling regularly once in 3hrs. The proposed mining activity is carried out in
	almost plain terrain. After removal of minerals, undulating portion
	will be created. Excavated area or ultimate pit at the end of the mine period will be converted into water reservoir. Two tier tree belts will be planted along the safety distance.
The main impact of open cast mining on land-use is land degradation. The land is bound to be excavated for mining of Rough Stone Quarry.	-
Impact on soil of the study area will be minimal as there are no wastewater generated, heavy metal infusion, stack emissions.	
Impact due to transformation of terrain characteristics over the large area results in soil degradation.	

Project	Thiru.S.M.Harish Rough Stone Quarry - 2.00.0 Ha	Draft EIA Report
Project Proponent	Thiru.S.M.Harish	
Project Location	Panchakshipuram Village, Hosur Taluk, Krishnagiri District.	

|--|

## **4.3 WATER ENVIRONMENT:**

Aspect	Impact	Mitigation Measures	
Drilling, Blasting, Loading	The mining in the area may cause ground water	The water table will not be intersected during	
and unloading,	contamination due to intersection of the water table	mining, as the ultimate depth is limited upto 50	
Transportation of the	and mine runoff.	meter (9m AGL & 41m BGL), whereas the	
excavated mineral.		ground water table is at 65m below the ground	
		level. The municipal wastewater will be	
		disposed into septic tanks of 5 cum and soak pit.	
		No chemicals consisting of toxic elements will	
		be used for carrying out mining activity.	
	The ground water depletion may occur due to mining	The ground water table is at a depth of 65m	
	activity	BGL, the mining operation will not affect the	
		aquifer. The ultimate pit at the end of the mining	

Project	Thiru.S.M.Harish Rough Stone Quarry - 2.00.0 Ha	Draft EIA Report
Project Proponent	Thiru.S.M.Harish	
Project Location	Panchakshipuram Village, Hosur Taluk, Krishnagiri District.	

	operation will be used for rain water storage, the stored water will be used for green belt development and further the stored water will be
	used for domestic purposes (other than drinking)
Chemicals consisting of nitrate used for blasting (if	after proper treatment. Further, the run-off water will be stored in
necessary) may pollute the surface run off.	sumps and after proper treatment; water will be used in the mining operation for dust
	suppression.
Improper management of Domestic wastewater in	
the Mine lease may create unhygienic conditions in the site thereby causing health impacts to the labours.	tank followed by soak pit arrangement will be provided in the Mine Lease area for the proper
the site merceby causing health impacts to the labouis.	management of wastewater

#### **4.4 AIR ENVIRONMENT:**

Aspect	Impact	Mitigation Measures	
Drilling, Blasting, Loading	Impacts during Operation Phase	Mitigation Measures during Operation Phase	
and unloading,	During mining operation, fugitive dust and other air	It is proposed to plant 500 Nos of local species	
Transportation of the	pollutants like particulate matter (PM10 & PM 2.5)	(with 100 Nos each year) along the haul roads,	
excavated mineral.	will be generated.	outer periphery within the lease area to prevent	

Project	Thiru.S.M.Harish Rough Stone Quarry - 2.00.0 Ha	Draft EIA Report
Project Proponent	Thiru.S.M.Harish	
Project Location	Panchakshipuram Village, Hosur Taluk, Krishnagiri District.	

	the impact of dust in consultation with Forest
The main source of pollutants arises due to drilling	department for the plantation of trees
and blasting. 3 No. of Tipper will be used for loading	(Casuarina and Tamarind) in two tier to combat
and unloading, 1 No of Excavator (1.2 m <sup>3</sup> bucket capacity (with rock breaker attachment) will be used for excavation of the mineral which contributes to the generation of fugitive dust. In addition, blasting will be done using explosives leading to the generation of dust.	
	plying on the haul road will be limited to 20km/hr to avoid generation of dust.
	The trucks will be covered by tarpaulin. Overloading will be avoided.
<ul> <li><u>Effect on Human</u></li> <li>Adverse effect on human health of working labourers and neighbouring villagers like</li> </ul>	Personal Protective Equipments (PPEs) like eye goggles, dust mask, leather gloves, safety shoes & boots will be provided to the workers

Project	Thiru.S.M.Harish Rough Stone Quarry - 2.00.0 Ha	Draft EIA Report
Project Proponent	Thiru.S.M.Harish	
Project Location	Panchakshipuram Village, Hosur Taluk, Krishnagiri District.	

effect on breathing and respiratory system, engaged at dust generation points like
damage to lung tissue, influenza or asthma. excavation and loading points.
• Dust generation due to loading and unloading
of mineral and due to transportation can also
affect the workers as well as nearby villagers. 0.5 KLD of water will be proposed for sprinkling
Effect on Plants on unpaved roads to avoid dust generation
• Stomatal index may be minimized due to dust during transportation.
deposit on leaf.

## Air Quality Modeling:

The AERMOD is actually a modeling system with three separate components:

- AERMOD (AERMIC Dispersion Model),
- AERMAP (AERMOD Terrain Preprocessor)
- AERMET (AERMOD Meteorological Preprocessor)

Special features of AERMOD include its ability to treat the vertical in homogeneity of the planetary boundary layer special treatment of surface releases, irregularly shaped area sources, a plume model for the convective boundary layer, limitation of vertical mixing in the stable boundary layer, and fixing the reflecting surface at the stack base.

The AERMET is the meteorological preprocessor for the AERMOD. Input data can come from hourly cloud cover observations, surface meteorological observations and twice-a-day upper air soundings. Output includes surface meteorological observations and parameters and vertical profiles of several atmospheric parameters.

Project	Thiru.S.M.Harish Rough Stone Quarry - 2.00.0 Ha	Draft EIA Report
Project Proponent	Thiru.S.M.Harish	
Project Location	Panchakshipuram Village, Hosur Taluk, Krishnagiri District.	

The AERMAP is a terrain preprocessor designed to simplify and standardize the input of terrain data for the AERMOD. Input data include receptor terrain elevation data. Output includes for each receptor, location and height scale, which are elevations used for the computation of airflow around hills.

#### 4.4.1 Source Characterization

A detailed listing of all emission sources and their corresponding modelling input release parameters and emission rates is listed this report. A general description of how each source type was treated is presented below.

The emission Sources from the proposed operation are

#### **Point Sources:**

Point sources for mining operations are typically include dust collectors, hot water heaters, and emergency generator(s). Since at the present project the following sources are anticipated.

- 1. Hydraulic excavator 1.2 Cum Bucket Capacity (with Rock Breaker Attachment)
- 2. Jack Hammer 25.5mm Dia
- 3. Tipper
- 4. Tractor Mounted Compressor
- 5. Drilling and excavation with Accessories

#### **Road Sources:**

A road network was developed to depict the anticipated haul truck routes and truck discharge locations during the mine operations. The anticipated emissions from the road sources and corresponding anticipated impact during the monitoring period of July to September 2022 emissions were estimated. Emissions due to haul road and general plant traffic on the unpaved road network were modelled as volume sources. The model volume source parameter for the haul roads initially utilized USEPA developed emission factors for hauling trucking. The haul road sources utilized source to source spacing of 6 meters along the simulated haul roads. The initial lateral dimension of the sources were set to 3 m were used as an input to replicated a 2 truck travel adjacent for a typical mining scenario.

Project	Thiru.S.M.Harish Rough Stone Quarry - 2.00.0 Ha	Draft EIA Report
Project Proponent	Thiru.S.M.Harish	
Project Location	Panchakshipuram Village, Hosur Taluk, Krishnagiri District.	

The parameters considered for the hauling operation include the following,

- size of haul trucks commonly used
- degree of dust control/compaction of permanent haul roads

## Other fugitive particulate emission sources:

Other fugitive particulate emission sources that were modelled as volume sources include the following:

- Fugitive emissions from trucks unloading at the primary crusher were represented by a single volume source. The release height was set to 0 meters (dump pocket is at grade level).
- Fugitive emissions due to wind erosion is not considered as the mining area is predominately rocky surface with minimal wind erosion. If an wind erosion is anticipated to occur, it would be localized.
- Fugitive emissions from transfer points were represented by single volume sources. The release heights for these sources were set to the actual height of the truck transfer process.

## **Post Project Scenario**

Emissions from operations will result from process equipment and mining operations. Process equipment was modeled at maximum capacity. Emissions from mining were based upon the mining rate and haul truck travel necessary to transport the stones and waste from the pit to the storage area.

Predicted maximum ground level concentrations considering micro meteorological data of July to September 2022 are superimposed on the maximum baseline concentrations obtained during the study period to estimate the post project scenario, which would prevail at the post operational phase. The overall scenario with predicted concentrations over the maximum baseline concentrations is shown in the following table along with isopleths.

Project	Thiru.S.M.Harish Rough Stone Quarry - 2.00.0 Ha	Draft EIA Report
Project Proponent	Thiru.S.M.Harish	
Project Location	Panchakshipuram Village, Hosur Taluk, Krishnagiri District.	

 Table 4-1 Controlled emission calculation (24Hour- average modeling inputs)

Activity		Source Type		Emissions (g/s)			
	Activity		TSPM	PM <sub>10</sub>	PM <sub>2.5</sub>	NOx	CO
Haulage		Line volume	4.796E-02	1.356E-02	8.134E-03	3.364E-02 (from tipper)	2.0291E-03 (from tipper)
Topsoil	Scraper		Negligible	Negligible	Negligible	N/A	N/A
handling	Bulldozing		9.014E-02	2.991E-02	1.795E-02	6.70E-03 (from excavator)	5.833E-02 (from excavator)
Rough Stone mining	Wet drilling	open pit	1.88E-04	3.76E-05	2.25E-05	5.22E-03 (from compressor)	1.13E-03 (from compressor)
8	Loading		2.34E-04	4.69E-05	2.82E-05	N/A	N/A

#### **4.5 NOISE ENVIRONMENT:**

Aspect	Impact	Mitigation Measures	
Drilling, Blasting, Loading	Usage of Equipments (Excavator, Tipper, Jack	• The machinery will be maintained in good	
and unloading,	Hammer), Machinery and trucks used for	running condition so that noise will be reduced	
Transportation of the	transportation will generate noise.	to minimum possible level.	
excavated mineral.		• Awareness will be imparted to the workers	
	Noise from the machinery can cause hypertension,	once in six months about the permissible noise	
	high stress level, hearing loss, sleep disturbance etc	level and effect of maximum exposure to those	
	due to prolonged exposure.		

Project	Thiru.S.M.Harish Rough Stone Quarry - 2.00.0 Ha	Draft EIA Report
Project Proponent	Thiru.S.M.Harish	
Project Location	Panchakshipuram Village, Hosur Taluk, Krishnagiri District.	

	levels. Adequate silencers will be provided in all
	the diesel engines of vehicles.
	• It will be ensured that all transportation
	vehicles carry a valid PUC Certificates.
	• Speed of trucks entering or leaving the mine
Number of vehicles will be increased due to the	will be limited to moderate speed (20km/hr) to
proposed mining activity hence vehicle may collate	prevent undue noise from empty vehicles.
which may result in unwanted sound and can also	The noise generated by the machinery will be
cause impact on human health like breathing and	reduced by proper lubrication of the machinery
respiratory system, damage to lung tissue, influenza	and other equipments.
or asthma.	• It is proposed to plant 500 Nos. of local
	species (Casuarina and Tamarind) to reduce the
	impact of noise in the study area. The
	development of green belts around the periphery
	of the mine will be implemented to attenuate
	noise.
	• The trucks will be diverted on roads viz.
	SH17A to avoid traffic congestion.
	• Health check-up camps will be organized
	once in six month.

Project	Thiru.S.M.Harish Rough Stone Quarry - 2.00.0 Ha	Draft EIA Report
Project Proponent	Thiru.S.M.Harish	
Project Location	Panchakshipuram Village, Hosur Taluk, Krishnagiri District.	

	• Use of personal protective devices i.e.,
	earmuffs and earplugs by workers, who are
	working in high noise generating areas.
	• Provision of quiet areas, where employees
	can get relief from workplace noise.

#### **4.6 BIOLOGICAL ENVIRONMNENT:**

Aspect	Impacts	Mitigation Measures
Site Clearance	Loss of habitat due to site clearance which may lead to	The proposed mining lease is already a dry land
	ecological disturbance.	hence no site clearance is required. Only few
		shrubs and herbs like parthenium sp., prosopis
		juliflora were present.
Planting of trees	Development of afforestation in the mine lease area	7.5m safety distance will be provided all along the
	will have a positive impact as the land was initially a	boundary of the mine lease area and safety.
	barren.	Around 0.38.0 Ha of land is utilized for greenbelt
		development (500 Nos – 5 years). This will attract
		avifauna thus enhancing the existing ecological
		environment.

#### **<u>4.7 SOCIO ECONOMIC ENVIRONMNENT:</u>**

[	Aspect	Impact	Mitigation Measures
_			

Project	Thiru.S.M.Harish Rough Stone Quarry - 2.00.0 Ha	Draft EIA Report
Project Proponent	Thiru.S.M.Harish	
Project Location	Panchakshipuram Village, Hosur Taluk, Krishnagiri District.	

Proposed implementation	Land acquisition for the implementation of the	The proposed project is a Government
of Mining activity	project may result in loss of assets, which in return	Proamboke land of Thiru.S.M.Harish and the
	will make the PAP to shift, losing their normal	land is vacant where there are no human
	routine and livelihood	settlement within 500m radius. Hence the
		project does not involve Rehabilitation and
		resettlement
Drilling, Blasting, Loading	The mining activities may cause dust emission,	No human activity is envisaged near the project
and Transportation of the	noise pollution thereby causing disturbance to the	site. The nearest human settlement is observed
mined out mineral	local habitat	in Panchakshipuram village which is 2.48km-
		NW away from the project site.
Grazing and Rearing	The Grazing and rearing of local animals like Sheep,	It is proposed to use gravelled road and nearest
activities in the nearby	Goat and cows is observed in the nearby villages,	paved road and preferred not to use unpaved
villages	which may be affected due to the project as the	roads. In addition to that, the speed of trucks will
	movement of the vehicles may affect/injure the	be limited to 20km/hr to avoid any accidents.
	animals.	
Employment opportunity	The project will improve the livelihood of the local	After the development of the proposed mine, it
	people	will improve the livelihood of local people and
		also provide the direct and indirect employment
		opportunities. The rough stone building stone
		for the infrastructural development in the area

Project	Thiru.S.M.Harish Rough Stone Quarry - 2.00.0 Ha	Draft EIA Report
Project Proponent	Thiru.S.M.Harish	
Project Location	Panchakshipuram Village, Hosur Taluk, Krishnagiri District.	

		will be made available from the local markets a	
		reasonably lower price.	
Corporate Environmental	The proposed project will help in natural resource	As a part of CER, 2% of the project cost i.e, 2.74	
Responsibility	augmentation & Community resource development.	Lakhs will be allocated. Developing the library,	
		Sports/Drinking water facilities in nearby	
		school.	

Project	Thiru.S.M.Harish Rough Stone Quarry - 2.00.0 Ha	Draft
Project Proponent	Thiru.S.M.Harish	EIA Report
<b>Project Location</b>	Panchakshipuram Village, Hosur Taluk, Krishnagiri District.	

## 4.8 Other Impacts:

S. No	Aspect	Impact	Mitigation measure	
1.	Risk due to the	Accidents may occur in	Proper PPE kit (Safety jacket, Helmet,	
	proposed mining	the mine area	Safety Shoes, Gloves) etc will be provided	
			to each and every employee in the mine	
			lease concerning the safety of each labor	
2.	Blasting	Injury to the labours due	Alarm system in the form of Siren will be	
		to the blasting activity	engaged in the project site to caution the	
			blasting activity. In addition to that, the	
			blasting activity (if necessary) will be	
			scheduled at particular time – 5 P.M to 6	
			P.M (or whenever required) so that the	
			employees will be aware of the activity.	
			Smoking will be banned in the site and	
			sign boards will be displayed in various	
			places at site.	
3.	Screening of	Labors will be checked	All the labors will be checked and	
	Labors	for health condition	screened for health before employing	
		before employing them in	them.	
		mining activity	After employing them, periodical medical	
			checkups will be held once in every six	
			months.	

Project	Thiru.S.M.Harish Rough Stone Quarry - 2.00.0 Ha	Draft
Project Proponent	Thiru.S.M.Harish	EIA Report
<b>Project Location</b>	Panchakshipuram Village, Hosur Taluk, Krishnagiri District.	

# 5 Analysis Of Alternatives

### 5.1 General

Analysis of alternative is a significant aspect in planning and designing any project. Cost benefit analysis should be work out along with other parameters while choosing an alternative in such a way that the production is maximum and the mining operation is environment friendly and cost effective. The mining plan has been approved by the Commissionerate of Geology and Mining, Guindy prior to submission of the Form-1 and PFR.

ToR issued by the SEIAA-TN vide Letter No. SEIAA-TN/F.No.9295/SEAC/ToR-1241/2022 dated 29.08.2022. The study for alternative analysis involves in-depth examination of site and technology.

## 5.1.1 Analysis for Alternative Sites and Mining Technology

## 5.1.1.1 Alternative Site

The proposed project is the mining of Rough Stone Quarry and is proposed after prospecting the area. In other words, these can be implemented in the mineral available zone. Since the mining block has been allotted in principal by the State Government, there is no case for studying and exploring any other site as an alternative.

## 5.1.1.2 Alternative Technology

The open cast mining could be manual/semi-mechanized/mechanized depending upon the geological and topographical setup of the mineral (ROM) to be won and the daily/annual targeted production.

S. No.	Particular	Alternative	Alternative	Remarks
		Option 1	<b>Option 2</b>	
1.	Technology	Opencast semi	Opencast	Opencast semi mechanized Involving
		mechanized	mechanized	drilling and blasting are preferred.
		mining	mining	Benefits:
				Material is hard so to make it loose
				and to bring it to appropriate size.

#### Table 5-1: Alternative for Technology and other Parameters

Project	Thiru.S.M.Harish Rough Stone Quarry - 2.00.0 Ha	Draft
Project Proponent	Thiru.S.M.Harish	EIA Report
Project Location	Panchakshipuram Village, Hosur Taluk, Krishnagiri District.	

2.	Employment	Local	Outsource	Local employment is preferred	
		employment.	employment	Benefits:	
				Provides employment to local people	
				along with financial benefits	
				No residential building/ housing is	
				required.	
3.	Labour	Public transport	Private transport	Local labours will be deployed from	
	transportation			Panchakshipuram village so they will	
				either reach mine site by bicycle or by	
				foot.	
				Benefits:	
				Cost of transportation of labors will be	
				negligible.	
4.	Material	Public transport	Private transport	Material will be transported	
	transportation			through trucks/trolleys on the	
				contract basis	
				Benefits:	
				It will give indirect employment.	
5.	Water	Tanker supplier	Ground water/	Tanker supply will be preferred. Water	
				will be sourced from	
				Panchakshipuram Village which is	
				located in 2.48km in North West side	
				from the project site.	

Project	Thiru.S.M.Harish Rough Stone Quarry - 2.00.0 Ha	Draft
Project Proponent	Thiru.S.M.Harish	EIA Report
<b>Project Location</b>	Panchakshipuram Village, Hosur Taluk, Krishnagiri District.	]

# 6. Environmental Monitoring Program

## 6.1 General:

This chapter covers the planned environmental monitoring program. It also includes the technical aspects of monitoring the effectiveness of mitigation measures.

Monitoring is important to measure the efficiency of control measures. Post project monitoring of environmental parameters is of key importance to assess the status of environment. The monitoring program will serve as an indicator for identifying environmental degradation due to operation of the project and help in selection of appropriate mitigation measures to safeguard the environment.

Regular monitoring is as important as control of pollution since the efficacy of control measures can only be determined by monitoring. The project proponent has awarded **M/s. Ecotech Labs Pvt Ltd** for carrying out the post project environmental monitoring (PPM) and timely compliance report submission to various regulatory authorities.

Therefore, regular monitoring programme of the environmental parameters is essential to take into account the changes in the environmental quality. The objectives of monitoring are to:-

- Verify effectiveness of planning decisions;
- Measure effectiveness of operational procedures;
- Confirm statutory and corporate compliance; and
- Identify unexpected changes.

Parameters	Sampling	g Frequency Loca	
Air environment –	5 locations	24 hourly twice a week	Project Site, PUP
Pollutants		4 hourly.	School, Alenatham
PM 10		Twice a week, One non	Govt. School,
PM 2.5		monsoon season	Doddabelur Govt
SO <sub>2</sub>		8 hourly, twice a week	

## Table 6-1: Environmental Monitoring Programme

Project	Thiru.S.M.Harish Rough Stone Quarry - 2.00.0 Ha	Draft
Project Proponent	Thiru.S.M.Harish	EIA Report
<b>Project Location</b>	Panchakshipuram Village, Hosur Taluk, Krishnagiri District.	

NO <sub>x</sub>		24 hourly, twice a week	School, Onnupalli
Lead in PM			Village
Noise	5 locations	24 hourly Once in 5	Project Site, PUP
		locations	School, Alenatham
			Govt. School,
			Doddabelur Govt
			School, Onnupalli
			Village
Water (Ground	5 locations	Once in 5 locations	Project Site, PUP
water)			School, Alenatham
• pH			Govt. School,
<ul><li>Temperature</li><li>Turbidity</li></ul>			Doddabelur Govt
Magnesium			School, Onnupalli
Hardness • Total			Village
Alkalinity			
Chloride     Sulphate			
<ul><li>Sulphate</li><li>Fluoride</li></ul>			
Nitrate			
<ul><li>Sodium</li><li>Potassium</li></ul>			
Salinity			
• Total nitrogen			
• Total			
Coliforms <ul> <li>Fecal</li> </ul>			
Coliforms			
Water (surface water)	Sample from	One time Sampling	Thandarai Lake and
• pH	nearby		Sanathkumar Nadhi
<ul><li>Temperature</li><li>Turbidity</li></ul>	lakes/river		
• Magnesium			
Hardness • Total			
Alkalinity			
Chloride			

Project	Thiru.S.M.Harish Rough Stone Quarry - 2.00.0 Ha	Draft
Project Proponent	Thiru.S.M.Harish	EIA Report
<b>Project Location</b>	Panchakshipuram Village, Hosur Taluk, Krishnagiri District.	

<ul> <li>Sulphate</li> <li>Fluoride</li> <li>Nitrate</li> <li>Sodium</li> <li>Potassium</li> <li>Salinity</li> <li>Total nitrogen</li> <li>Total Coliforms</li> <li>Fecal Coliforms</li> </ul>			
Soil	5 locations	Once in 5 locations	Project Site, PUP
(Organic matter,			School, Alenatham
Texture, pH,			Govt. School,
Electrical			Doddabelur Govt
Conductivity,			School, Onnupalli
Permeability, Water			Village.
holding capacity,			
Porosity)			
Ecology and	Study area	One time Sampling	
biodiversity Study	covering 5 km		
	radius		
Socio- Economic	Villages	One time Sampling	
study	around 5 km		
(Population, Literacy	radius		
Level, employment,			
Infrastructure like			
school, hospitals &			
commercial			
establishments)			

Project	Thiru.S.M.Harish Rough Stone Quarry - 2.00.0 Ha	Draft
Project Proponent	Thiru.S.M.Harish	EIA Report
<b>Project Location</b>	Panchakshipuram Village, Hosur Taluk, Krishnagiri District.	

S. No.	Attributes	Parameters	Frequency	Location
1.	Ambient Air	PM 10	Once in a	Project Site
	Quality at	PM 2.5	Month	
	Mine Site &	SO <sub>2</sub>		
	Fugitive Dust	NO		
	Sampling	X		
2.	Ground water	Drinking Water Parameters, As	Half yearly	Project Site
	Quality	per IS - 10500: 2012		
3.	Surface Water	Class will be assessed as per	Half yearly	Project Site
	Quality	the CPCB Guidelines		
4.	Soil Quality	(Organic matter, Texture, pH,	Half yearly	Project Site
		Electrical Conductivity,		
		Permeability, Water holding		
		capacity, Porosity)		
5.	Noise Level	Noise level in dB(A)	Half yearly	Project Site
	Monitoring	Quaterly/half yearly		

## Table 6-2: Monitoring Schedule during Mining

Project	Thiru.S.M.Harish Rough Stone Quarry - 2.00.0 Ha	Draft
Project Proponent	Thiru.S.M.Harish	EIA Report
<b>Project Location</b>	Panchakshipuram Village, Hosur Taluk, Krishnagiri District.	

## 7 Additional Studies

#### 7.1 General

This chapter covers the details of the additional studies viz. Risk assessment, Disaster Management, Public Hearing, Rehabilitation and Resettlement.

#### 7.1.1 Public Hearing:

As the proposed mining project falls under 1(a), Category B1 – Cluster Mining (includes Existing other Quarries Tv1.M.M.Blue Metals - 4.80.0 Ha and Proposed Quarries Thiru.S.M.Harish – 2.00.0 Ha (Instant Proposal). The Total extent of the Existing / Abandoned/Lease expired / Proposed quarries are 6.80.0 Ha

Hence under 7(III) of EIA notification 2006 and its subsequent amendments, the project involves the Public Consultation and the same will be conducted under SPCB (TN) in Krishnagiri District. The proceedings of the same will be incorporated in the Final EIA Report.

#### 7.1.2 Risk assessment:

For mining projects to be successful, it should meet not only the production requirements, but also maintain the highest safety standards for all the workers. The industry has to identify the hazards, assess the associated risks and bring the risks to tolerable level regularly. Mining has considerable safety risk to miners. Unsafe conditions and practices in mines lead to a number of accidents and causes loss and injury to human lives, damages the property, interrupt production etc. Risk assessment is a systematic method of identifying and analyzing the hazards associated with an activity and establishing a level of risk. The hazards cannot be completely eliminated, and thus there is a need to define and estimate an accident risk level possible to be presented either in quantitative or qualitative way.

Project	Thiru.S.M.Harish Rough Stone Quarry - 2.00.0 Ha	Draft
Project Proponent	Thiru.S.M.Harish	EIA Report
<b>Project Location</b>	Panchakshipuram Village, Hosur Taluk, Krishnagiri District.	

#### 7.1.3 Identification of Hazard

#### 7.1.3.1 Blasting Pattern:

The quarrying operation will be carried out by Opencast Semi Mechanized method in conjunction with conventional method of mining using Jack Hammer drilling and blasting (if necessary) for shattering effect and loosen the rough stone.

#### 7.1.3.2 Drilling and Blasting:

Drilling and Blasting parameters are as follows:

Туре	Nos	Capacity	Make	Motive	H.P
				power	
Hydraulic excavator	1	1.2 M <sup>3</sup>	L&T or Ex200	Diesel	120
Tipper	3	10 M.T	Ashok leyland	Diesel	110
Jack Hammer	5	Hand held	Atlas copco 2 Nos	Diesel	60

Diameter of the hole	:	32-36 mm
Spacing	:	60 Cms
Depth	:	1 to 1.5m
Pattern of hole	:	Zig Zag
Inclination of hole	:	70 <sup>°</sup> from the horizontal.
Burden for hole	:	0.6m

*Heavy Machineries:* The following heavy machineries will be used in the proposed area:

- For Mining Excavator of 1.2 Cum Bucket capacity (with Rock Breaker attachment), Jack Hammers (25.5 mm Dia) of 5 Nos.
- Loading Equipment Excavator of 1.2 Cum Bucket Capacity (with Bucket attachment)
- Transportation (includes within the mine and mine to destination) Tipper 3 Nos of 10
   M.T capacity (from quarry to needy peoples and local crushers)
- a. Risk:

Project	Thiru.S.M.Harish Rough Stone Quarry - 2.00.0 Ha	Draft
Project Proponent	Thiru.S.M.Harish	EIA Report
<b>Project Location</b>	Panchakshipuram Village, Hosur Taluk, Krishnagiri District.	

Most of the accidents during transport of mined out mineral using other heavy vehicles are often attributed to mechanical failures and human errors.

- b. Mitigation measures to minimize the risk
- At the time of loading no person will be allowed within the swing radius of the excavation.
- The dumpers/ trucks will stand near the loading equipment and fully braked when the muck is filled in it.
- The truck would be brought to a lower level so that the loading operation suits to the ergonomic condition of the workers.
- The workers will be provided with helmets, gloves and safety boots; loading and unloading operations will be carried out only during daylight
- All the mining machineries will be regularly maintained and checked such as brakes, lights and horns to keep in the efficient working order.

## 7.1.4 General Precautionary measures for the Risk involved in the proposed mine:

- In order to take care of above hazard/disaster, the following control measures will be adopted:
- All safety precautions and provisions of Mine Act, 1952, Metalliferous Mines Regulation, 1961 and Mines Rules, 1955 will be strictly followed during all mining operations;
- Entry of unauthorized persons will be prohibited;
- Firefighting and first-aid provisions in the ECC and mining area;
- Provisions of all the safety appliances such as safety boot, helmets, goggles etc. will be made available to the workers (14 Nos.) and regular inspection for their use;
- In case of eventuality, first aid will be given by the senior safety office in the mine area initially to the injured person. The safety officer will give notice of accident as per Rule-23 of Mines Act-1952;
- The safety officer (common for 3 mines within 500m radius) will be responsible for coordination between management district authorities/DGMS etc. Regarding general safety as per Rule-181 of MMR 1961, "No person shall negligently or will fully do anything likely to endanger life or limb in the mine, or negligible or will fully omit to do anything necessary for the safety of the

Project	Thiru.S.M.Harish Rough Stone Quarry - 2.00.0 Ha	Draft
Project Proponent	Thiru.S.M.Harish	EIA Report
<b>Project Location</b>	Panchakshipuram Village, Hosur Taluk, Krishnagiri District.	

mine or of the persons employed there in". The workers will be provided with protective foot wear and safety helmets;

- Cleaning of mine faces will be regularly done;
- Handling of explosives, charging and blasting will be carried out by highly skilled labours only;
- Regular maintenance and testing of all mining equipment as per manufacturer's guidelines;
- Suppression of dust by sprinkling water on the haulage roads;

## 7.1.5 Safety Team:

The effective implementation of compliance of Safety Rules/ Statutory Provisions will be ensured. The safety officer will be engaged, meeting the requirement of Mines Act and their duties and responsibilities. The safety officer will be responsible for identification of the hazardous conditions and unsafe acts of workers and advice on corrective actions, conduct safety audit, organize training programs and provide professional expert advice on various issues related to occupational safety and health. Organizing safety training will be conducted to employees and contractor labors periodically.

## 7.1.6 Emergency Control Centre

The emergency control center will be provided to handle the emergency. The site main controller, key personnel and the senior officers of the fire and police services will attend it. The center will be equipped to receive and transmit information and directions from and to the incident controller and other areas of the works, as well as outside. The emergency control center will be sited in an area of minimum risk. This common Emergency control centre will be used for the mines around the 500m radius

#### 7.2 Disaster Management:

The possible risks in the case of stone along with associated minor minerals mining projects are fly rock, vibration failure of pit, slope and waste dump, accidents due to transportation. Mining and allied activities are associated with several potential hazards to both the employees and the public at large. Safety of the mine and the employees is taken care of by the mining rules & regulations, which are well defined with laid down procedure for safety, which when scrupulously followed, safety is ensured not only to manpower but also to machines & working environment.

Project	Thiru.S.M.Harish Rough Stone Quarry - 2.00.0 Ha	Draft
Project Proponent	Thiru.S.M.Harish	EIA Report
<b>Project Location</b>	Panchakshipuram Village, Hosur Taluk, Krishnagiri District.	

## 7.2.1 Emergency Management Plan For Proposed Mines On Site- Offsite Emergency Preparedness Plan:

The emergency plan delineates the procedures for dealing with accidents or unexpected events and natural calamities arising from mining activity. An experience of any accidents that have occurred in other manufacturing/mining projects is considered to prepare this plan. This Emergency plan should be periodically reviewed and modified. It should also be changed based on the observations of emergency mock drills and experience of handling actual emergencies.

Major objectives of this onsite – offsite emergency plan are:

> To take necessary proactive and preventive actions to avoid the emergency.

## The main aim of any emergency plan should be to prevent emergency situations.

To train the manpower to handle the emergencies of the following nature:

- Onsite (Within ML boundary)
- Offsite (Outside ML boundary)

## 7.2.2 Onsite off-site emergency Plan:

## 1- Emergency on account of:

- ➤ Fire
- ➢ Explosion
- > Major accidents involving man-made collapse of the mining edges.
- > Snake bites, attack by honey bees or attack by wild animals.

## 2- Disaster due to natural calamities like:

- > Flood/ heavy rains which can involve natural landslides.
- ➢ Earth quake
- > Cyclone
- ➢ Lightening

## 7.2.3 Emergency Plan:

The mining operations should be immediately stopped in case of any emergency. A siren will be sounded during emergency time.

Project	Thiru.S.M.Harish Rough Stone Quarry - 2.00.0 Ha	Draft
Project Proponent	Thiru.S.M.Harish	EIA Report
<b>Project Location</b>	Panchakshipuram Village, Hosur Taluk, Krishnagiri District.	

- An emergency assembly point will be created and all the workers will guide visitors or contractors to approach assembly point.
- Emergency vehicle (Ambulance) will be available in the nearby place, in proximity to the three mines and will rush to the emergency control centre at the blowing of emergency siren. The driver of emergency vehicle will follow the instructions of Incident Controller/Site Main Controller.
- Workers will be trained for the precautions to be taken during natural disasters like heavy rain, floods, earthquake and cyclone.
- All escape routes from mines to the assembly point or any other safe location will be made and the escape plan will be displayed in many places in the mine area

## 7.2.4 Emergency Control:

- Shut down of mining operations: Raising the alarm or siren followed by immediate safe shut down of the power supply, and isolation of affected areas.
- > Treatment of injured: First aid and hospitalization of injured persons
- Protection of environment and property: During mitigation, efforts will be made to prevent impacts on environment and property to the extent possible.
- Preserving all evidences and records: This will be done to enable a thorough investigation of the true causes of the emergency.
- Ensuring safety of personnel prior to restarting of operations: Efforts required will be made to ensure that work environment is safe prior to restarting the work.

## 7.3 Natural Resource Conservation

There are no natural resources within the premises. The conservation strategies for energy will be followed in the proposed mine lease area. The pollutants of the mine will be minimized by adopting appropriate mitigation measures as mentioned Chapter 5 to prevent the effects on nearest water bodies. No surface runoff from the project site will be let into the nearest water bodies.

## 7.4 Resettlement and Rehabilitation:

The proposed Mine lease area is a private land of Thiru.S.M.Harish. There is no displacement of the population within the project area and adjacent nearby area and hence Rehabilitation & Resettlement is not applicable.

Project	Thiru.S.M.Harish Rough Stone Quarry - 2.00.0 Ha	Draft EIA Report
Project Proponent	Thiru.S.M.Harish	
Project Location	Panchakshipuram Village, Hosur Taluk, Krishnagiri District.	

# 8 Project Benefits

#### 8.1 General

This chapter covers the benefits accruing to the locality, neighborhood, region and nation as a whole. It brings out the details of benefits by way of improvements in the physical infrastructure, social infrastructure, employment potential and other tangible benefits.

## 8.1.1 Physical Benefits

The opening of the proposed project will enhance the following physical infrastructure facilities in the adjoining areas:

**a.***Market:* Generating useful economical resource for construction. Due to demand supply chain, excavated mineral (Rough Stone) will sold in the market in the affordable price.

b. Infrastructure: The excavated Rough Stone will be used for Building & Construction Projects.

**c**. *Enhancement of Green Cover & Green Belt Development*: As a part of reclamation plan, native tree species will be planted along the safety boundary (0.38.0 Ha) of the mine lease area. A suitable combination of trees that can grow fast and also have good leaf cover will be adopted to develop the green belt. It is proposed to plant 100 numbers of native species along with some fruit bearing and medicinal trees during the mining plan period.

## 8.2 Social Benefits

The mining in the area will create rural employment. During site visit, it has been observed that the economic conditions of the villages in the study area is quite normal. After the development of the proposed mine, it will improve the livelihood of local people and also provide the indirect employment opportunities. The rough stone for the infrastructural development in the area will be made available from the local markets at reasonably lower price.

As a part of CER, Rs.5 Lakhs will be allocated. The detailed agenda, which is to be executed has been framed. The salient features of the programme are as follows:

Providing Solar powered smart classroom, Computer, Plumbing work for school, providing wash basins for school, Greenbelt development, Toilet rooms for students in Panchayat Union Middle School, Karupalli Village, Krishnagiri District.

Project	Thiru.S.M.Harish Rough Stone Quarry - 2.00.0 Ha	Draft EIA Report
Project Proponent	Thiru.S.M.Harish	
<b>Project Location</b>	Panchakshipuram Village, Hosur Taluk, Krishnagiri District.	

## 8.3 Project Cost / Investment Details

S.No.	Description of cost	Cost of lakhs	
Α	Fixed Asset cost:		
	Land cost (Leased tender amount for Government	Rs.1,50,00,000/-	
	Poramboke Land)		
	Labours shed	Rs.1,30,000/-	
	Sanitary facility	Rs.90,000/-	
	Fencing Cost	Rs.1,00,000/-	
	Total Fixed Assest cost	Rs.1,53,20,000/-	
В	Operational cost:		
	Machinery cost	Rs.30,00,000/-	
С	(I) EMP Cost:		
	Drinking Water Facility	Rs.1,00,000/-	
	Safety kits	Rs.60,000/-	
	Water sprinkling	Rs.50,000/-	
	Afforestation	Rs.25,000/-	
	Water Quality test	Rs.30,000/-	
	Air Quality test	Rs.30,000/-	
	Noise/Vibration test	Rs.30,000/-	
	Total	3,25,000	
	Total Project cost	Rs.1,86,45,000/-	

GRAND TOTAL PROJECT COST = Rs. 1,86,45,000/-

Project	Thiru.S.M.Harish Rough Stone Quarry - 2.00.0 Ha	Draft EIA Report
Project Proponent	Thiru.S.M.Harish	
<b>Project Location</b>	Panchakshipuram Village, Hosur Taluk, Krishnagiri District.	

# 9 Environmental Cost Benefit Analysis

Not Applicable, Since Environmental Cost Benefit Analysis not recommended at the Scoping stage.

Project	Thiru.S.M.Harish Rough Stone Quarry - 2.00.0 Ha	Draft EIA Report
Project Proponent	Thiru.S.M.Harish	
<b>Project Location</b>	Panchakshipuram Village, Hosur Taluk, Krishnagiri District.	

# 10 Environmental Management Plan

### 10.1 Introduction

This chapter comprehensively presents the Environmental Management Plan (EMP), which includes the administrative and technical setup, summary matrix of EMP, the cost involved to implement the EMP, during various Mining activities and provisions made towards the same in the cost estimates of project. This chapter describes the proposed monitoring scheme as well as interorganizational arrangements for effective implementation of the mitigation measures.

## 10.2 Subsidence

Mining will be carried out by opencast semi mechanized mining method as per mining plan approved by the Assistant Director (Addl.Charge) Dept. of Geology and Mining, Krishnagiri District. Subsidence/slope failures are not envisaged because there are no loose strata overlying the deposit (mineral to be excavated). The bench height will be average of 7m and bench width of 5m. The individual bench slope has been proposed to be kept at 60<sup>o</sup> from horizontal. Moreover, all safety standards/ safeguards will be implemented as per guidelines prescribed by Director General of Mines Safety.

## 10.3 Mine Drainage

## 10.3.1 Storm water Management

The following measures will be taken with respect to the prevailing site conditions.

- Storm water drains with silt traps of size 1m x 1m will be suitably constructed all along the periphery of the pit area to collect the run-off from the mine area and divert into the pit.
- All measures will be taken not to disturb the existing drainage pattern adjacent to the mine lease area.
- The storm water collected from the mine area will be utilized for dust suppression on haul roads, plantation within the premises, etc.,

## 10.3.2 Drainage

Local workers will be deployed for the project. But, urinals and Latrines will be provided and the same will be connected to septic tank followed by soak pit arrangement. No domestic waste will be deposited into the nearby area. Regular checking will be carried out to find any blockage due to

Project	Thiru.S.M.Harish Rough Stone Quarry - 2.00.0 Ha	Draft EIA Report
Project Proponent	Thiru.S.M.Harish	
<b>Project Location</b>	Panchakshipuram Village, Hosur Taluk, Krishnagiri District.	

silting or accumulation of loose materials. The drains will also be checked for any damage in lining / stone pitching, etc.

## 10.3.3 Administrative and Technical Setup

The Environment Management Plan (EMP) will consist of all mitigation measures for each component of the environment due to the activities increased during mining operation to minimize adverse environmental impacts resulting from the activities of the project.

To carry out the above activities, Thiru.S.M.Harish will work in association with M/s. Ecotech Labs Pvt Ltd.

Project	Thiru.S.M.Harish Rough Stone Quarry - 2.00.0 Ha	Draft EIA Report
Project Proponent	Thiru.S.M.Harish	
<b>Project Location</b>	Panchakshipuram Village, Hosur Taluk, Krishnagiri District.	

S. No	Impacts on	Activity	Anticipated	Mitigation measures
	Environment	/Aspect	impacts	_
1.	Air	Fugitive Emission	During mining operation, fugitive dust and other air pollutants like particulate matter (PM10 & PM 2.5) will be generated.	<ul> <li>Planting of trees along the safety distance of the Mine Lease Area</li> <li>Water will be sprinkled in the site as dust suppression measure.</li> </ul>
2.	Water	Wastewater Generation	Improper management of Domestic wastewater in the Mine lease may create unhygienic conditions in the site thereby causing health impacts to the labors	• Provision of urinals/Latrines along with septic tank followed by soak pit arrangement will be provided in the Mine Lease area for the proper management of wastewater.
3.	Noise	Mining activities like drilling, blasting, loading and transportati on	Noise from the machinery can cause hypertension, high stress level, hearing loss, sleep disturbance etc due to prolonged exposure. Apart from Mining activities like drilling, blasting may generate noise	• Use of personal protective devices i.e., earmuffs and earplugs by workers, who are working in high noise generating areas.
4.	Land	Improper managemen t of Storm water Runoff	Storm water Runoff may result in Soil Erosion	• Garland drainage of 1m x 1m will be provided to avoid storm water run- off.

## Table 10-1: Impacts and mitigation measures

Project	Thiru.S.M.Harish Rough Stone Quarry - 2.00.0 Ha	Draft EIA Report
Project Proponent	Thiru.S.M.Harish	
<b>Project Location</b>	Panchakshipuram Village, Hosur Taluk, Krishnagiri District.	

5.	Social	Mining	Unhygienic site	The objective is to ensure
	Responsibility	workers	sanitation	health and safety of the
			facilities may	workers with effective
			cause health	provisions for the basic
			damage to	facilities of sanitation,
			workers.	drinking water, safety of
			wonners.	equipments or machinery etc.
				The following will be done in
				the site
				$\checkmark$ By complying with the
				safety procedures,
				norms and guidelines
				Ū.
				(as applicable) as outlined in the
				National Building
				Code of India, Bureau
				of Indian Standards.
				✓ Provide adequate number of
				decentralized latrines
				and urinals
				✓ Providing Septic tank
				along with Soak pit
				arrangement
				✓ Providing First Aid
				room, conducting
				frequent health
				checkups to labor and
				conducting free
				medical camps
				✓ Providing safety
				helmet, Gloves, Jacke
				& Boots
				✓ Providing measures to
				prevent fires. Fire
				fighting extinguishers
				and buckets of sand
				will be provided in the
				construction site
6.	Building	Building	Use of farfetched	Use of locally
	materials	Material	construction	available construction
	resource	consumptio	materials than the	materials.
	conservation	n	locally available	materials.

Project	Thiru.S.M.Harish Rough Stone Quarry - 2.00.0 Ha	Draft EIA Report
Project Proponent	Thiru.S.M.Harish	
Project Location	Panchakshipuram Village, Hosur Taluk, Krishnagiri District.	

materials may
lead to over
exploitation of
natural resources
& increase in
carbon footprint.

### Table 10-2: Budgetary Allocation for EMP during Mining

S. No.		Description	Budgetary
			Allocation (in Rs.)
1.	EMI	P COST	1
	i.	Drinking water facility	1,00,000
	ii.	Safety Kits	60,000
	iii.	Water Sprinkling	50,000
	iv.	Afforestation	25,000
2.	Environmental Monitoring		
	i.	Air Quality Monitoring	30,000
	ii.	Water Quality Monitoring	30,000
	iii.	Noise/Vibration Monitoring	30,000
		Total Cost	3,25,000

Project	Thiru.S.M.Harish Rough Stone Quarry - 2.00.0 Ha	Draft EIA Report
Project Proponent	Thiru.S.M.Harish	
<b>Project Location</b>	Panchakshipuram Village, Hosur Taluk, Krishnagiri District.	

# 11 Summary & Conclusion

This chapter summarizes the overall justification for implementation of the project and explains how the potential impacts are mitigated.

### **<u>11.1 Introduction</u>**

Thiru.S.M.Harish site is a cluster of two mining project. The individual mine lease area is 2.00.0 Ha of Rough Stone Quarry located at S.F.No. 755 (Part) of Panchakshipuram Village, Hosur Taluk in Krishnagiri District.

### 11.2 Project Overview

### Table 11-1: Project Overview

S. No.	Description	Details
1	Project Name	Proposed Rough Stone Quarry-2.00.0 Ha
2	Proponent	Thiru.S.M.Harish
3	Mining Lease Area Extent	2.00.0 Ha
4	Location	S.F.No.755 (Part) of Panchakshipuram Village, Hosur Taluk, Krishnagiri District.
5	Latitude	12° 35' 17.41" N to 12° 35' 14.55" N
6	Longitude	77° 47' 45.28" E to 77° 47' 40.35" E
7	Topography	Undulated terrain
8	Site Elevation above MSL	≃ 877 m
9	Topo sheet No.	57-H/14
10	Minerals of Mine	Rough Stone
11	Proposed production of Mine	Proposed capacity of Rough Stone: 509227 m <sup>3</sup>
12	Ultimate depth of Mining	50 m below ground level (9 m AGL & 41 m BGL)
13	Method of Mining	Open cast semi-mechanized mining
14	Water demand	2.00 KLD
15	Source of water	Water will be supplied through tankers supply
16	Man power	18 Nos

Project	Thiru.S.M.Harish Rough Stone Quarry - 2.00.0 Ha	Draft EIA Report
Project Proponent	Thiru.S.M.Harish	
<b>Project Location</b>	Panchakshipuram Village, Hosur Taluk, Krishnagiri District.	

1 7	Ъ <i>к</i> ' ' т	
17	Mining Lease	Precise Area Communication Letter received
		from District Collector, Krishnagiri vide letter
		Rc.No.214/2019/Mines, dated 13.06.2019
10		
18	Mining Plan Approval	Mining Plan was approved by The Assistant
		Director (Addl.Charge), Dept. of Geology &
		Mining, Krishnagiri vide letter
		Rc.No.214/2019/Mines, dated 11.11.2019
19	Production details	Geological reserves of Rough Stone : 1003534
		m <sup>3</sup>
		Proposed year wise production of Rough
		Stone : 509227 m <sup>3</sup>
20	Boundary Fencing	7.5m barrier all along the boundary, Fencing
		will be provided.
21	Disposal of overburden	The Top Soil of the lease area is 19374 m3.
		Topsoil will be utilized for the formation of
		mine roads, construction of bund and
		Afforestation purposes.
22	Ground water	The quarry operation is proposed up to a depth
		of <b>50m</b> below ground level (9 m AGL & 41 m
		BGL). The water table is below 65m from
		ground level which is observed from the
		nearby open wells and bore wells. Hence the
		ground water will not be affected in any
		manner due to the quarrying operation during
		the entire lease period.
23	Habitations within 500m	There is no Habitation within 500m radius of
	radius of the Project Site	the project site.
24	Drinking water	Water will be supplied through tankers from
		Panchakshipuram Village which is 2.48 km,
		NW from the project site.

### 11.3 Justification of the proposed project

The said project plays a significant role in the domestic as well as infrastructural market. To achieve a huge infrastructure being envisaged by Government of India, particularly in road and housing sector, there is a need for basic building materials. The Rough stone form the primary building material.

Project	Thiru.S.M.Harish Rough Stone Quarry - 2.00.0 Ha	Draft EIA Report
Project Proponent	Thiru.S.M.Harish	
<b>Project Location</b>	Panchakshipuram Village, Hosur Taluk, Krishnagiri District.	

Rough stone is one of the most valuable natural building materials. Aggregates are mostly used for building roads and footpaths Aggregates – stone used for its strong physical properties – crushed and sorted into various sizes for use in concrete, coated with bitumen to make asphalt or used 'dry' as bulk fill in construction. Mostly used in roads, concrete and building products. Aggregates represent about 98% of quarry output, most of which is used in road construction, maintenance and repair. Much of this goes to the production of asphalt; the remainder is used 'dry' without the addition of other materials to provide a sturdy base for roads.

Since Krishnagiri, a city known for its small-scale industries and also the soil in the area near project site is not very fertile making it unsuitable for carrying out agricultural activities. The topography near the lease area is barren dry lands showing only less chance for crop growth and development of vegetation. In addition to that, geological reserves of Rough stone & Gravel is abundant in the lease area which is evident from the mine activities carried out in the nearby sites.

S. No.	Potential Impact	Mitigation Measure
1	The main impact in the air environment is	Proper mitigation measures like water
	dust emission during various mining	sprinkling on haul roads will be adopted
	activities such drilling, blasting, excavation,	to control dust emissions.
	loading and transportation. The dust	To control the emissions regular
	emission may affect the quality of ambient	preventive maintenance of equipments
	air in the and around the mine area. The	will be carried out on contractual basis.
	increased emission may cause respiratory &	Plantation will be carried out along
	Cardiovascular problems in human health	approach roads & mine premises.
2	Waste water will be generated due to mining	No waste water will be generated from
	activity and from other domestic activities.	the mining activity of minor minerals as
	These may contaminate the ground water	the project only involves lifting of over
	leading to ground water. The mining	burden from mine site. The wastewater
	activity may affect the ground water table	generated from the domestic activity will

### Table 11-2: Anticipate Impacts & Appropriate Mitigation Measures

Project	Thiru.S.M.Harish Rough Stone Quarry - 2.00.0 Ha	Draft EIA Report
Project Proponent	Thiru.S.M.Harish	
Project Location	Panchakshipuram Village, Hosur Taluk, Krishnagiri District.	

[		
		be disposed off safely through the
		proposed septic tank.
		Mining will not intersect ground water
		table. Hence the water table will not be
		impacted due to the proposed project
3	Noise will be generated in the mine area	Periodical monitoring of noise will be
	during various mining activities such as	done.
	blasting, drilling, excavation. During	No other equipments except the
	transportation of the mined out mineral,	transportation vehicles and Excavator
	there may be noise generation due to the	(as & when required) for loading will be
	movement of vehicles. This may impact the	allowed at site.
	health condition of the workers by creating	Noise generated by these equipments
	headache	shall be intermittent and does not cause
		much adverse impact.
		Plantation will be carried out along
		approach roads. The plantation
		minimizes propagation of noise and also
		arrest dust.
4	Solid waste will be generated from the	The 100% recovery is achieved by
	mining activity as there will be refuse after	extracting the entire mineable reserve.
	95% recovery and also generation of	Hence there will be no refuse generation
	domestic waste	due to the mining activity. Apart from
		that, a very meagre quantity of domestic
		waste will be generated in the project,
		which will be handed over to the local
		body on daily basis.
5	During mining activities, there are chances	Dust masks will be provided as
	of workers getting health issues or may be	additional personal protection
	prone to accidents	equipment to the workers working in the
		dust prone area.

Project	Thiru.S.M.Harish Rough Stone Quarry - 2.00.0 Ha	Draft EIA Report
Project Proponent	Thiru.S.M.Harish	
<b>Project Location</b>	Panchakshipuram Village, Hosur Taluk, Krishnagiri District.	

	Periodical trainings will be conducted to
	create awareness about the occupational
	health hazards due to activities like
	blasting, drilling, excavation
	Workers health related problem if any,
	will be properly addressed.

Project	Thiru.S.M.Harish Rough Stone Quarry - 2.00.0 Ha	Draft EIA Report
Project Proponent	Thiru.S.M.Harish	
<b>Project Location</b>	Panchakshipuram Village, Hosur Taluk, Krishnagiri District.	

# 12. Disclosure of Consultant

#### 12.1 Introduction

This chapter presents the details of the environmental consultants engaged, their background and the brief description of the key personnel involved in the project. Specific studies on the mining project have been carried out by engaging engineers/experts of Ecotech Labs Pvt. Ltd, Chennai. Ecotech Labs Pvt. Ltd (ETL), Chennai is NABET accredited consultancy organization. ETL is equipped with in-house, spacious laboratory, accredited by NABL (National Accreditation Board for Testing & Calibration Laboratories), Department of Science & Technology, Government of India and MoEF & CC.

### 12.2 Eco Tech Labs Pvt. Ltd - Environment Consultant

Eco Tech Labs Pvt. Ltd is a multi-disciplinary testing and research laboratory in India. Eco Tech labs provides high quality services in environmental consultancy, engineering solution, chemical and microbiological laboratory analysis of food, water and environment (Air, Water, Soil) with highest accuracy.

### 12.2.1 The Quality policy

• We at Eco Tech Labs Pvt. Ltd. engaged in providing Environmental consulting services and we are committed to strengthen our capabilities in all areas of our operations in line with customer requirements & expectations, applicable legal requirements & stakeholders expectations.

• We are committed to establish and maintain Quality Management System (QMS) for continual improvement in processes and Services

• We are committed to provide customized solutions in realistic, time bound and cost effective to achieve highest degree of customer satisfaction and Environmental improvement.

• We shall establish, maintain & periodically review our documented management systems, objectives and performance in consultation with our employees and prevailing best practices.

• Effective communication of organization's policy and objectives to employees and seeking feedbacks from all our employees and concerned stakeholders for continual improvement.

# **ANNEXURE-I**

# STANDARD TOR CONDITIONS WITH ADDITIONAL TOR POINTS



#### THIRU, DEEPAK S.BILGI, LF.S. MEMBER SECRETARY

STATE LEVEL ENVIRONMENT IMPACT ASSESSMENT AUTHORITY-TAMILNADU 3rd Floor, Panagal Maaligai, No.1, Jeenis Road, Saidapet, Chennai - 600 015, Phone No. 044-24359973 Faz No. 044-24359975

### TERMS OF REFERENCE (ToR) Lr No SELAA-TN/F No.9295/SEAC/ToR-1241/2022 Dated: 29.08.2022

To.

Thiru.S.M.Harish, S/o. Muniraj, D.No. 2/159, H-Settipafli, J. Karupalli Post, Denkanikottai Taluk,

Krishnagiri District -635 113

Sir / Madam,

- Sub: SELAA, Tamil Nadu Terms of Reference with Public Hearing (ToR) for the Proposed Rough Stong quarry lease area over an extent of 2.00.0Hs at S.F.No. 755 (Part) in Panchakshipuram Village, Hosur Taluk, Krishnagiri District - Tamil Nadu by Thiru.S.M. Harish - under project entegory – "B1" and Schedule S.No. 1(a) – ToR issued along with Public Hearing- preparation of ELA report – Regarding.
- Ref: 1. Online proposal No.SIA/TN/MIN/77490/2022, Dr. 30.05 2022
  - 2. Your application submitted for Terms of Reference dated: 07.06.2022.
  - 3. Minutes of the 301" Meeting of SEAC held on 06.08 2022
  - 4. Minutes of the 546th meeting of Authority held on 29.08 2022.

Kindly refer to your proposal submitted to the State Level Impact Assessment Authority for Terms of Reference.

MEMBER SECRET

Page 1 of 18

### Lr No.SEIAA-TN/F.No.9295/SEAC/ToR-1241/2022 Dated:29.08.2022

The proponent, Thiru S.M.Harish has submitted application for ToR, in Form-I, Pre-Feasibility report for the Rough Stone quarty lease area over an extent of 2.00.0Ha at S.F.No. 755 (Part) in Panchakshipuram Village, Hosar Taluk, Krishnagiri District, Tamil Nadu.

Discussion by SEAC and the Remarks:-

Proposed Rough Stone quarry lease area over an extent of 2,00,0Ha at S.F.No. 755 (Part) in Panchakshipuram Village, Hosur Taluk, Krishnagiri District, Tamil Nadu by Thiru.S.M. Harish - For Terms of Reference.

(SIA/TN/MIN/77490/2022, dated: 30.05.2022).

The proposal was placed in this 301" Meeting of SEAC held on 06:08:2022. The details of the project furnished by the proponent are available in the website (www.parivesh.nic in).

#### The SEAC noted the following:

L. The project/activity is onverad under Category "B1" of hum Ha) "Mining of Minerals. Projects" of the Schedule to the ELA Nonfication, 2006

Based on the presentation made by the proponent, SEAC recommended to grant of Terms of Reference (TOR) with Public Hearing subject to the following TORs. In addition to the standard terms of reference for EIA study for non-coal mining projects and defails issued by the MOEF & CC to be included in ELA/EMP Report:

- 1. The PP shall furnish the letter received from DFO concerned stating the proximity details of Reserve Forests, Projected Areas, Sanctuaries, Tight reserve etc., upto a radius of 25 kin from the proposed site.
- 2. The PP shall revise the mining plan with bench geometry of 5m X 5m (or) 7m X 7m with suitable justifications for the deployment of HEMM under the provisions of Reg. 106 of MMR. 1961
- 3. The PP shall carryout the Green belt development & Fincing shall be completed and the same shall be incorporated in the EIA report.
- 4. Detailed survey of temples, permanent structures situated in the vicinity of the project site
- 5. The PP shall carry out Bio diversity study through reputed imititation and the same shall be included in ELA Report.
- 6. Detailed survey of permanent structures located within 2 Km from the project site shall be included in the EIA report.
- 7. In the case of proposed lease in an existing (or old) quarry where the benches are not formed (or) partially formed as per the approved Mining Plan, the Project Proponent (PP) shall prepare

MEMBER SECRE

Page 2 of 18

and submit as "Action Plan" for carrying out the realignment of the benches in the proposed quarry lease after it is approved by the concerned Asst. Director of Geology and Mining during the time of appraisal far obtaining the EC.

- The Proposent shall submit a conceptual "Slope Stability Assessment" for the proposed quarry during the appraisal while obtaining the EC, when the depth of the working is extended beyond 30 m below ground level.
- 9. The PP shall furnish the affidavit stating that the blasting operation in the proposed quarry is carried out by the statutory competent person as per the MMR 1961 such as blaster, mining mate, mine foreman, TAT Class mines manager appointed by the proponent.
- 10. The PP shall present a conceptual design for carrying out only controlled blasting operation involving mutfle blasting in the proposed quarry such that the blast-induced ground vibrations are controlled as well as no fly rock travel beyond 30 m from the blast site.
- 11. The EIA Coordinators shall obtain and furnish the details of quarty/quarries operated by the proponent in the past, either in the same location or elsewhere in the State with video and photographic evidences.
- 12. If the propostent has already carried out the mining activity in the proposed mining lease area after 15.01.2016, then the proposent shall furnish the following details from AD/DD, mines,
  - a. What was the period of the operation and stoppage of the earlier mines with last work permit issued by the AD/DD mines?
  - b Quantity of minerals mined out.
  - <. Highest production achieved in any one year
  - d. Detail of approved depth of mining.
  - c. Actual depth of the mining achieved earlier.
  - f. Name of the person already mined in that leases area.
  - 2. If EC and CTO already obtained, the copy of the same shall be submitted.
  - h. Whether the mining was carried out as per the approved mine plan (or EC if issued) with stipulated benches.
- 13. All corner coordinates of the mine lease area, superunposed on a High Resolution Imagery/Topo sheet, topographic sheet, geomorphology, lithology and geology of the mining lease area should be provided. Such an Imagery of the proposed area should clearly show the land use and other ecological features of the study area (core and huffer zone).
- 14. The PP shall carry out Drone video survey covering the cluster. Green belt, fencing etc.,

MEMBER SECR

Page 3 of 18

- 15. The proponent shall furnish photographs of adequate fencing, green belt along the periphery including replantation of existing trees & safety distance between the adjacent quarries & water bodies nearby provided as per the approved mining plan.
- 16. The Project Proponent shall provide the details of mineral reserves and mineable reserves, planned production capacity, proposed working methodology with justifications, the anticipated impacts of the mining operations on the surrounding environment and the remedial measures for the same.
- 17. The Project Proponent shall provide the Organization chart indicating the appointment of various statutory officials and other competent persons to be appointed as per the provisions of Mines Act 1952 and the MMR, 1961 for carrying out the quarrying operations scientifically and systematically in order to ensure safety and to protect the environment.
- 18. The Project Proposition shall conduct the hydro-geological study considering the contour map of the water table detailing the number of ground water pumping & open wells, and surface water bodies such as rivers, tanks, canals, polids etc. within 1 km (radius) along with the collected water level data for both monscon and non-mumicon seasons from the PWD / TWAD so as to assess the impacts on the wells due to mining activity. Based on actual monitored data, it may clearly be shown whether working will intersect groundwater. Necessary data and documentation in this regard may be provided.
- 19. The proponent shall furnish the baseline data for the environmental and ecological parameters with regard to conface water/ground water quality, air quality, soil quality & flora/fauna meluding traffic/vehlcular movement study.
- 20 The Proponent shall carry out the Comulative impact study due to mining operations carried out in the quarry specifically with reference to the specific environment in terms of soil health, hiodiversity, air pollution, water pollution, climate change and flood control & health impacts. Accordingly, the Environment Management plan should be prepared keeping the concerned quarry and the surrounding habitations in the mind.
- 21. Rain water harvesting management with recharging details along with water balance (both monsoon & non-monsoon) be submitted.
- 22. Land use of the study area delineating forest area, agricultural land, grazing land, wildlife sanctuary, national park, migratory routes of fauna, water bodies, human settlements and other ecological features should be indicated. Land use plan of the mine lease area should be prepared to encompass preoperational, operational and post operational phases and submitted.

MEMBER SEC

Page 4 of 18

Impact, if any, of change of land use should be given.

- 23. Details of the land for storage of Overburden/Waste Dumps (or) Rejects outside the mine lease, such as extent of land area, distance from mine lease, its land use, R&R issues, if any, should be provided.
- 24 Proximity to Areas declared as 'Critically Polluted' (or) the Project areas which attracts the court restrictions for mining operations, should also be indicated and where so required, clearance certifications from the prescribed Authorities, such as the TNPCB (or) Dept. of Geology and Mining should be secured and furnished to the effect that the proposed mining activities could be considered.
- 25 Description of water conservation measures proposed to be adopted in the Project should be given. Details of rainwater harvesting proposed in the Project, if any, should be provided.
- 26. Impact on local transport infrastructure due to the Project should be indicated.
- 27. A tree survey study shall be carried out (nos., name of the species, age, diameter etc.,) both within the mining lease applied area & 300m buffer zone and its management during mining activity.
- 28. A detailed mine closure plan for the proposed project shall be included in EIA/EMP report which should be site-specific.
- 29. Public Hearing points raised and commitments of the Project Projecter Projecter on the same along with time bound Action Plan with budgetary provisions to implement the same should be provided and also incorporated in the final EIA/EMP Report of the Project and to be submitted to SEIAA/SEAC with regard to the Office Memorandum of MoEF& CC accordingly.
- The Public hearing advertisement shall be published in one major Nitional daily and one most circulated vernacular daily.
- The PP shall produce/dophay the EIA report. Executive summery and other related information with respect to public hearing in Tamil Language also.
- 32. As a part of the study of flora and fauna around the vicinity of the proposed site, the EIA coordinator shall strive to educate the local students on the importance of preserving local flora and fauna by involving them in the study, wherever possible.
- 33. The purpose of Green belt around the project is to capture the fugitive emissions, carbon sequestration and to attenuate the noise generated, in addition to improving the seathetics. A wide range of indigenous plant species should be planted as given in the appendix-I in

MEMBER SECRETARY 44

Page 5 of 18

consultation with the DFO. State Agriculture University. The plant species with dense/moderate canopy of native origin should be chosen. Species of small/medium/tall trees alternating with shrubs should be planted in a mixed manner.

- 34. Taller/one year old Saplings raised in appropriate size of bags, preferably eco-friendly bags should be planted as per the advice of local forest authorities/botanist/Horticulturist with regard to site specific choices. The proponent shall earmark the greenbelt area with GPS coordinates all along the boundary of the project site with at least 3 meters wide and it between blocks in an organized manner.
- 35. A Disaster management Plan shall be prepared and included in the EIA/EMP Report for the complete life of the proposed quarry (or) till the end of the lease period.
- 36. A Risk Assessment and management Plan shall be prepared and included in the EIA/EMP Report for the complete life of the proposed quarry (or) till the end of the lease period.
- 37. Occupational Health impacts of the Project should be anticipited and the proposed preventive measures spelt on in detail. Details of pre-placement medical examination and periodical medical examination schedules attoud be indorporated in the EMP. The project specific occupational health mitigation measures with required facilities proposed in the mining area may be detailed.
- 38. Public health implications of the Project and related activities for the population in the impact zone should be systematically evaluated and the proposed remedial measures should be detailed along with budgetary affocations.
- 39. The Socio-economic studies should be carried out within a 5 km baffer zone from the mining activity. Measures of socio-economic significance and influence to the local community proposed to be provided by the Project Proponent should be indicated. As far as possible, quantitative dimensions may be given with tune frames for implementation.
- 40. Details of litigation pending against the project, if any, with direction /order passed by any Court of Law against the Project should be given.
- 41. Benefits of the Project if the Project is implemented should be spelt out. The benefits of the Project shall clearly indicate environmental, social, aconomic, employment potential, etc.
- 42. If any quarrying operations were carried out in the proposed quarrying alte for which now the EC is sought, the Project Proponent shall furnish the detailed compliance to EC conditions given in the previous EC with the site photographs which shall duly be certified by MoEF&CC, Regional Office, Chennai (or) the concerned DEE/TNPCB.

MEMBER SECRE

Page 6 of 18

- 43. The PP shall prepare the EMP for the entire life of mine and also furnish the sworn affidavit stating to abide the EMP for the entire life of mine.
- 44. Concessing any factual information or submission of false/fabricated data and failure to comply with any of the conditions mentioned above may result in withdrawal of this Terms of Conditions besides attracting penal provisions in the Environment (Protection) Act, 1986.

#### Discussion by SEIAA and the Remarks:-

The proposal was placed in the 546° Authority meeting held on 29.08.2022. After detailed discussions, the Authority accepts the recommendation of SEAC and decided to grant Terms of Reference (ToR) along with Public Hearing under cluster for undertaking the combined Environment Impact Assessment Study and preparation of separate Environment Management Plan subject to the conditions as recommended by SEAC & normal condition in addition to the following conditions.

- Detailed study shall be carried out in regard to impact of mining around the proposed mine lease area on the nearby Villages, Water-bodies/ Rivers, & any ecological fragile areas.
- The project proponent shall furnish VAO certificate with reference to 300m radius regard to approved habitations, schools, Archaeological structures etc.
- As per the MoEF& CC office memorandum F.No.22-6592017-IA.III dated: 30.09.2020 and 20.10.2020 the proponent shall address the concerns raised during the public consultation and all the activities proposed shall be part of the Environment Management Plan.
- 4. The Environmental Impact Assessment shall study in detail the carbon emission and also suggest the measures to mitigate carbon emission including development of carbon sinks and temperature reduction including control of other emission and elimate mitigation activities.
- 5. The Environmental Impact Assessment should study the biodiversity, the natural ecosystem, the soil micro flora, fauna and soil seed banks and suggest measures to maintain the natural Ecosystem.
- Action should specifically suggest for sustainable management of the area and restoration of ecosystem for flow of goods and services.
- The project proponent shall study impact on fish habitats and the food WEB/ food chain in the water body and Reservoir.
- The Terms of Reference should specifically study impact on soil health, soil erosion, the soil
  physical, chemical components and microbial components.

MESHBER SECRETARY w

Page 7 of 18

#### Lr No.SEIAA-TN/F.No.9295/SEAC/ToR-1241/2022 Dated:29.08.2022

- 9. The Environmental Impact Assessment should study impact on forest, vegetation, endemic, vulnerable and endangered indigenous flora and fauna.
- The Environmental Impact Assessment should study impact on standing trees and the existing trees should be numbered and action suggested for protection.
- The Environmental Impact Assessment should study on wetlands, water bodies, rivers streams, lakes and farmer sites.
- The Environmental Impact Assessment should hold detailed study on EMP with hudget for Green belt development and mine closure plan including disaster management plan.
- The Environmental Impact Assessment abould mady impact on climate change, temperature rise, pollution and above soil & below soil carbon stock.
- 14. The Environmental Impoce Assessment should study impact on protected areas, Reserve Forests, National Parks, Corridors and Wildlife pathways, near project site.
- 15. The project proponent shall study and furnish the impact of project on plantations in adjoining patta lands, Horticulture, Agriculture and livestock.
- 16. The project proponent shall study and furnish the details on potential fragmentation impact of natural environment, by the activities.
- 17. The project propopent shall study and furnish the impact on aquatic plants and animals in water bodies and possible scars on the landscape, damages to nearby caves, heritage site, and archaeological sites possible land form changes visual and aesthetic impacts.
- 18. The project proponent shall study and furnish the possible pullution due to plastic and microplastic on the environment. The ocological risks and impacts of plastic & microplastics on aquatic environment and fresh water systems due to activities, contemplated during mining may be investigated and reported.
- The project proponent shall detailed study on impact of mining on Reserve forests free ranging wildlife.
- 20. Detailed study shall be carried out in regard to impact of mining around the proposed mine lease area covering the entire mine lease period as per precise area communication order issued from reputed research institutions on the following
  - a) Soil health & bio-devenity.
  - b) Climate change leading to Droughts, Floods etc.
  - c) Poliution leading to release of Greenhouse gases (GHG), rise in Temperature, & Livelihood of the local people.

MEMBER SECRI SELAA.

- d) Possibilities of water contamination and impact on aquatic ecosystem health.
- e) Agriculture, Forestry & Traditional practices.
- Hydrothermal/Geothermal effect due to destruction in the Environment.
- g) Bio-geochemical processes and its fact prints including environmental stress.
- h) Sediment geochemistry in the surface streams.
- 21. Hydro-geological study considering the contour map of the water table detailing the number of ground water pumping & open wells, and surface water bodies such as rivers, tanks, canals, ponds etc. within 1 km (radius) so as to assess the impacts on the nearby waterbodies due to mining activity. Based on actual monitored data, it may clearly be shown whether working will intersect groundwater. Necessary data and documentation in this segard may be provided, covering the entire mine lease period.
- 22. To furnish disaster management plan and disaster mitigation measures in regard to all aspects to avoid/reduce vulnerability to hazards de to cope with disaster untoward accidents in & around the proposed mine lease area due to the proposed method of mining activity & its related activities covering the entire mine lease period as per precise area communication order issued.
- 23. To furnish risk assessment and management plan including anticipated vulnerabilities during operational and post operational phases of Mining.
- 24. Detailed Mine Cloume Plan covering the entire, mine lease period as per precise area communication order issued.
- 25. Detailed Environment Management Plan along with adaptation, mitigation & remedial strategies covering the entire mine lease period as per precise area communication order issued.

#### A. STANDARD TERMS OF REFERENCE

- Year-wise production details since 1994 should be given, clearly stating the highest production achieved in any one year prior to 1994. It may also be entegorically informed whether there had been any increase in production after the EIA Notification 1994 came into force, w.r.t. the highest production achieved prior to 1994.
- A copy of the document is support of the fact that the Proponent is the rightful lessee of the mine should be given.
- 3) All documents including approved mine plan, EIA and Public Hearing should be compatible with one another in terms of the mine lease area, production levels, waste generation and its management, mining technology etc. and should be in the name of the lessee.
- 4) All corner coordinates of the mine lease area, superimposed on a High Resolution Imagery/ topo

MENBER SECRETARY SELAA-TN

Page 9 of 18

sheet, topographic sheet, geomorphology and geology of the area should be provided. Such an Imagery of the proposed area should clearly show the land use and other ecological features of the study area (core and buffer zone).

- 5) Information should be provided in Survey of India Topo sheet in 1:50,000 scale indicating geological map of the area, geomorphology of land forms of the area, existing minerals and mining history of the area, important water bodies, streams and rivers and soil characteristics.
- 6) Details about the land proposed for mining activities should be given with information as to whether mining confirms to the land use policy of the State; land diversion for mining should have approval from State land use bontd or the concerned authority.
- 7) It should be clearly stated whether the proponent Company fias a well laid down Environment Policy approved by its Board of Directors? If so, it may be spelt out in the EIA Report with description of the prescribed operating process/procedures to bring into focus any infringement/deviation/violation of the environmental or forest norms/ conditions? The hierarchical system of alministrative order of the Company to deal with the environmental issues and for ensuring compliance with the EC conditions may also be given. The system of reporting of non-compliances / violations of environmental norms to the Board of Directors of the Company and/or shareholders or stakeholders at large, may also be detailed in the EIA Report.
- 8) Issues relating to Mine Safety, including subsidence study in case of underground mining and slope study in case of open cast mining, blasting study etc. should be detailed. The proposed safeguard measures in each case should also be provided.
- 9) The study area will comprise of 10 km zone around the mine lease from lease periphery and the data contained in the EEA such as Waste generation etc. should be for the life of the mine / lease period.
- 10) Land use of the study area delineating forest area, agricultural land, grazing land, wildlife sanctuary, national park, migratory routes of finina, water bodies, human settlements and other ecological features should be indicated. Land use plan of the mine lease area should be prepared to encompass preoperational, operational and post operational phases and submitted. Impact, if any, of change of land use should be given.
- Details of the land for any Over Burden Dumps outside the mine lease, such as extent of land area, distance from mine lease, its land use, R&R issues, if any, should be given.
- 12) Certificate from the Competent Authority in the State Forest Department should be provided.

MEMBER SECRETARY SEIAA-TN

Page 10 of 18

#### Lr No.SEIAA-TN/F.No.9295/SEAC/ToR-1241/2022 Dated:29.08.2022

SEIAA-TN

confirming the involvement of forest land, if any, in the project area. In the event of any contrary claim by the Project Proponent regarding the status of forests, the site may be inspected by the State Forest Department along with the Regional Office of the Ministry to ascertain the status of forests, based on which, the Certificate in this regard as mentioned above be issued. In all such cases, it would be desirable for representative of the State Forest Department to assist the Expert Appruisal Committees.

- 13) Status of forestry clearance for the broken up area and virgin forestland involved in the Project including deposition of Net Present Value (NPV) and Compensatory Afforestation (CA) should be indicated. A copy of the forestry clearance should also be furnished.
- 14) Implementation status of recognition of fonest rights under the Scheduled Tribes and other Traditional Forest Dwellers (Recognition of Forest Rights) Act, 2006 should be indicated.
- 15) The vegetation in the RF / PF areas in the study area, with necessary details, should be given.
- 16) A study shall be got done to ascertain the impact of the Mining Project on wildlife of the study area and details furnished. Impact of the project on the wildlife in the surrounding and any other protected area and accordingly, detailed mitigative measures required, should be worked out with cost implications and submitted.
- 17) Location of National Parka, Sandmarles, Birisphere Reserves, Wildlife Corridors, Ramsar site Tiger/ Elephant Reserves (existing as well as proposed), if any, within 10 km of the mine lease should be clearly indicated; supported by a location map duly aithonticated by Chief Wildlife Wanden. Necessary clearance, as may be applicable to such projects due to proximity of the ecologically sontitive arous as mentioned above, should be obtained from the Standing Committee of National Board of Wildlife and copy furnished.
- 18) A detailed biological study of the study area [core zone and buffer zone (10 km radius of the periphery of the mine lease)] shall be carried out. Details of flora and fanna, endangered, endemic and RET Species duly authenticated, separately for core and buffer zone should be furnished based on such primary field survey, clearly indicating the Schedule of the fanna present. In case of zny scheduled-I fanna found in the study area, the necessary plan along with budgetary provisions for their conservation should be prepared in consultation with State Forest and Wildlife Department and details furnished. Necessary allocation of fands for implementing the same should be made as part of the project cost.
- Proximity to Areas declared as 'Critically Polluted' or the Project areas likely to come under the 'Aravali Range', (attracting court restrictions for mining operations), should

MEMBER SECRETARY

Page 11 of 18

also be indicated and where so required, clearance certifications from the prescribed Authorities, such as the SPCB or State Mining Department should be secured and furnished to the effect that the proposed mining activities could be considered.

- 20) Similarly, for Coastal Projects, a CRZ map duly authenticated by one of the authorized agencies demarcating LTL. HTL, CRZ area, location of the mine lease with respect to CRZ, coastal features such as mangroves, if any, should be furnished. (Note: The Mining Projects falling under CRZ would also need to obtain approval of the concerned Coastal Zone Management Authority).
- 21) R&R Plan/compensation details for the Project Affected People (PAP) should be furnished. While preparing the R&R Plan, the relevant State National Reliabilitation & Resettlement Policy should be kept in view. In respect of SCs /STs and other weaker sections of the society in the study area, a need based sample survey. family-wise, should

be undertaken to assess their requirements, and action programmes prepared and submitted accordingly, integrating the sectoral programmes of line departments of the State Government. It may be clearly brought out whether the village(s) located in the mine lease area will be shifted or not. The issues relating to shifting of village(s) including their R&R and socio-economic aspects should be discussed in the Report.

- 22) One season (non-miniscon) [i.e. March-May (Summer Season), October-December (post monsoon season), December February (winter season)]primary baseline data on ambient air quality as per CPCB Notification of 2009, water quality, noise level, soil and flora and fauna shall be collected and the AAQ and other data so compiled presented date-wise in the EIA and EMP Report. Site-specific meteorological data should also be collected. The location of the monitoring stations should be such as to represent whole of the unity area and justified keeping in view the pre-dominant downwind direction and location of sensitive receptors. There should be at least one monitoring station within 500 m of the mine lease in the pre-dominant downwind direction. The mineralogical composition of PM10, particularly for free silica, should be given.
- 23) Air quality modeling should be carried out for prediction of impact of the project on the air quality of the area. It should also take into account the impact of movement of Vehicles for transportation of mineral. The details of the model used and input parameters used for modeling should be provided. The air quality contours may be shown on a location map clearly indicating the location of the site, location of sensitive receptors, if any, and the habitation. The wind roses showing pre-dominant wind direction may also be indicated on the map.

MEMBER SECRE

Page 12 of 18

- 25) Necessary clearance from the Competent Authority for drawl of requisite quantity of water for the Project should be provided.
- 26) Description of water conservation measures proposed to be adopted in the Project should be given. Details of rainwater harvesting proposed in the Project, if any, should be provided.
- 27) Impact of the Project on the water quality, both surface and groundwater, should be assessed and necessary safeguard measures, if any required, should be provided.
- 28) Based on actual monitored data, it may clearly be shown whether working will intersect groundwater. Necessary data and documentation in this negard may be provided. In case the working will intersect groundwater table, a detailed Hydro Geological Study should be undertaken and Report furnished. The Report inter-ulia, shall include details of the aquifers present and impact of mining activities on these aquifers. Necessary permission from Central Ground Water Authority for working below ground water and for pumping of ground water should also be obtained and copy furnished.
- 29) Details of any stream, seasonal or otherwise, passing through the lease area and modification / diversion proposed, if any, and the impact of the same on the hydrology should be brought out.
- 30) Information on site elevation, working depth, groundwater table etc. Should be provided both in AMSL and bgl. A schematic diagram may also be provided for the same.
- 31) A time bound Progressive Greenbelt Development Plan shall be prepared in a tabular form (indicating the linear and quantitative coviragin, plant species and time frame) and submitted, keeping in mind, the same will have to be executed up front on continencement of the Project. Phase-wise plan of plantation and compensatory afforestation should be charted clearly indicating the area to be covered under plantation and the species to be planted. The details of plantation already done should be given. The plant species selected for green belt should have greater ecological value and should be of good utility value to the local population with emphasis on local and native species and the species which are tolerant to pollution.
- 32) Impact on local transport infrastructure due to the Project should be indicated. Projected increase in truck traffic as a result of the Project in the present road network (including those outside the Project area) should be worked out, indicating whether it is capable of handling the incremental load. Arrangement for improving the infrastructure, if contemplated (including action to be taken

MEMBER SECRETARY the SELAA-T

Page 13 of 18

Lr No.SEIAA-TN/F.No.9295/SEAC/ToR-1241/2022 Dated:29.08.2022

by other agencies such as State Government) should be covered. Project Proposent shall conduct Impact of Transportation study as per Indian Road Congress Guidelines.

- 33) Details of the onsite shelter and facilities to be provided to the mine workers should be included in the EIA Report.
- 34) Conceptual post mining land use and Reclamation and Restoration of mined out areas (with plans and with adequate number of sections) should be given in the EIA report.
- 35) Occupational Health impacts of the Project should be anticipated and the proposed preventive measures spelt out in detail. Details of pre-placement medical examination and periodical medical examination schedules should be incorporated in the EMP. The project specific occupational health mitigation measures with required facilities proposed in the mining area may be detailed.
- 36) Public health implications of the Project and related activities for the population in the impact zone should be systematically evaluated and the proposed remedial measures should be detailed along with budgetary allocations.
- 37) Measures of socio economic significance and influence to the local community proposed to be provided by the Project Proposent should be indicated. As far as possible, quantitative dimensions may be given with time traines for implementation.
- 38) Detailed Environmental Management Plan (EMP) to mitigate the covironmental impacts which, should intervalia include the impacts of change of land use, loss of agricultural and grazing land, if any, occupational health impacts besides other impacts specific to the proposed Project.
- 39) Public Hearing points mixed and commitment of the Project Proponent on the same along with time bound Action Plan with bidgetary provisions to implement the same should be provided and also incorporated in the final EIA/EMP Report of the Project.
- 40) Details of litigation pending against the project, if any, with direction /order passed by any Court of Law against the Project should be given.
- 41) The cost of the Project (capital cost and recurring cost) as well as the cost towards implementation of EMP should be clearly spelt out.
- 42) A Disaster management Plan shall be prepared and included in the EIA/EMP Report.
- 43) Benefits of the Project if the Project is implemented should be spelt out. The benefits of the Project shall clearly indicate environmental, social, economic, employment potential, etc.
- 44) Besides the above, the below mentioned general points are also to be followed:
  - a) Executive Summary of the EIA/EMP Report

MEMBER SECRET SELAA-T

Page 14 of 18

#### Lr No.SEIAA-TN/F.No.9295/SEAC/ToR-1241/2022 Dated:29.08.2022 SEIAA-TN

- All documents to be properly referenced with index and continuous page numbering.
- c) Where data are presented in the Report especially in Tables, the period in which the data were collected and the sources should be indicated.
- (d) Project Proponent shall enclose all the analysis/testing reports of water, air, soil, noise etc. using the MoEF&CC/NABL accredited laboratories. All the original analysis/testing reports should be available during appraisal of the Project.
- c) Where the documents provided are in a language other than English, an English translation should be provided.
- The Questionnaire for environmental appraisal of mining projects as devised earlier by the Ministry shall also be filled and submitted.
- g) While preparing the ELA report, the instructions for the Propanents and instructions for the Consultants issued by MolF&CC vide O.M. No. J-11013/41/2006-IA.II(I) dated 4th August, 2009, which are available on the website of this Ministry, should be followed.
- h) Changes, if any made in the basic scope and project parameters (as submitted in Form-I and the PFR for securing the TOR) should be brought to the attention of MoEF&CC with reasons for such changes and permission should be sought, as the ToR may also have to be altered. Post Public Hearing changes in structure and content of the draft EIA/EMP (other thus modifications arising out of the P.H. process) will entail conducting the PH again with the revised documentation.
- i) As per the circular no. J-11011/618/2010-IA.II(1) dated 30.9/2012, certified report of the status of compliance of the conditions stipulated in the Environment Clearance for the existing operations of the project, should be obtained from the Regional Office of Ministry of Environment, Forest and Climate Change, as may be applicable.
- j) The EIA report should also include (i) surface plan of the area indicating contours of main topographic features, drainage and mining area, (ii) geological maps and sections and (iii) sections of the mine pit and external dumps, if any, clearly showing the land features of the adjoining area.

### In addition to the above, the following shall be furnished:-

# The Executive summary of the EIA/EMP report in about 8-10 pages should be prepared incorporating the information on following points;

- 1. Project name and location (Village, District, State, Industrial Estate (if applicable).
- 2. Process description in brief, specifically indicating the gaseous emission, liquid effluent and

MEMBER SECRETARY SEIAA-TN

Page 15 of 18

Lr No.SEIAA-TN/F.No.9295/SEAC/ToR-1241/2022 Dated:29.08.2022

#### SEIAA-TN

solid and hazardous wastes:

- 3. Measures for mitigating the impact on the environment and mode of discharge or disposal.
- 4. Capital cost of the project, estimated time of completion.
- 5. The proponent shall furnish the contour map of the water table detailing the number of wells located around the site and impacts on the wells due to mining activity.
- 6. A detailed study of the lithology of the mining lease area shall be furnished.
- 7. Details of village map; "A" register and FMB sketch shall be furnished.
- Detailed mining closure plan for the proposed project approved by the Geology of Mining department shall be shall be submitted along with EIA report.
- 9. Obtain a letter /certificate from the Assistant Director of Geology and Mining standing that there is no other Minerals/resources like sand in the quartying area within the approved depth of mining and below depth of mining and the same shall be furnished in the EIA report.
- 10. EIA report should strictly fullow the Environmental Impact Assessment Guidance Manual for Mining of Minerals published February 2010.
- Detail plan on rehabilitation and rectamation carried out for the stabilization and restoration of the mined areas.
- 12. The EIA study report shall include the surrounding mining activity, if any.
- 13. Modeling study for Air. Water and unise shall be carried out in this field and incremental increase in the above shidy shall be substantiated with mitigation measures.
- 14. A study on the geological resources available shall be carried out and reported.
- 15. A specific study on appliculture & livelihood shall be carried out and reported.
- 16: Impact of soil ensuing, soil physical chemical and biotopical property changes may be assumed.
- 17. Site selected for the project Narore of land Agricultural (simple double crop), barren, Govt./ private land, status of is acquisition, nearby (in 2-3 km.) water body, population, with in 10km other industries, forest, eco-sensitive zones, accessibility, (note - in case of industrial estate this information may not be necessary)
- Baseline environmental data air quality, surface and ground water quality, soil characteristic, flora and fauna, socio-economic condition of the nearby population
- 19. Identification of hazards in handling, processing and storage of hazardous material and safety system provided to mitigate the risk.
- 20. Likely impact of the project on air, water, land, flora-fauna and nearby population
- 21. Emergency preparedness plan in case of natural or in plant emergencies

MEMBER SPCRET SELAA-T

Page 16 of 18

- 22. Issues raised during public hearing (if applicable) and response given
- 23. CER plan with proposed expenditure.
- 24. Occupational Health Measures
- 25. Post project monitoring plan
- The project proponent shall carry out detailed hydro geological study through intuitions/NABET Accredited agencies.
- 27. A detailed report on the green belt development already undertaken is to be furnished and also submit the proposal for green belt activities.
- 28. The proponent shall propose the suitable control measure to control the fugitive emissions during the operations of the minus.
- A specific study should include impact on flora & fauna, disturbance to migratory pattern of animals.
- 30. Reserve funds should be earmarked for proper closure plan.
- 31. A detailed plan on plastic souste management shall be furnished. Further, the proponent should strictly comply with. Tamil Nadu Government Order (Ms) No.84 Environment and forests (EC.2) Department dated 25 06 2018 regarding ban on one time use and throw away plastics irrespective of thickness with effect from 01.01 2019 under Environment (Protection) Act, 1986. In this connection, the project proponent has to furnish the action plan.

Besides the above, the below mentioned general points should also be followed :-

- a. A note confirming compliance of the TOR, with cross referencing of the relevant sections / pages of the EIA report should be provided.
- All documents may be properly referenced with index, page numbers and continuous page numbering.
- c. Where data are presented in the report especially in tables, the period in which the data were collected and the sources should be indicated.
- d. While preparing the EIA report, the instructions for the proponents and instructions for the consultants issued by MoEF & CC side O.M. No. J-11013/41/2006-IA.II (1) dated 4th August, 2009, which are available on the website of this Ministry should also be followed.
- e. The consultants involved in the preparation of EIA/EMP report after accreditation with Quality Council of India (QCI)/National Accreditation Board of Education and Training (NABET) would need to include a certificate in this regard in the EIA/EMP reports prepared by them and data provided by other organization/Laboratories including their status of approvals etc. In this

MEMBER SECRETARY SELAA-TN

Page 17 of 18

regard circular no F. No.J -11013/77/2004-IA-II(I) dated 2<sup>nd</sup> December, 2009, 18<sup>th</sup> March 2010, 28<sup>th</sup> May 2010, 28<sup>th</sup> June 2010, 31<sup>th</sup> December 2010 & 30<sup>th</sup> September 2011 posted on the Ministry's website http://www.moef.nic.in/ may be referred.

- After preparing the EIA (as per the generic structure prescribed in Appendix-III of the EIA Notification, 2006) covering the above mentioned points, the proponent will take further necessary action for obtaining environmental clearance in accordance with the procedure prescribed under the EIA Notification, 2006.
- The final EIA report shall be submitted to the SEIAA. Tamil Nadu for obtaining Environmental Clearance.
- The TORs with public hearing prescribed shall be yalld for a period of three years from the date of issue, for submission of the EIA/FMP report as per OMNo.3-11013/41/2006-tA-H(D)(part) dated 20° August, 2017.

MEMBER SPERETARY SELAA-TN

#### Copy to:

- The Additional Chief Secretary to Government, Environment & Forests Department, Govt. of Tamil Nada, Fort St. George, Chennai - 9
- The Chairman, Central Potlution Control Board, Parivish Bhavan, CBD Cum-Office Complex, East Arjun Nagar, New Delhis (10032)
- The Member Secretary, Tamil Nadu Pollution Control Board, 76, Mount Salai, Guindy, Chennal-600 032.
- The APCCF (C), Regional Office, MoEF & CC (SZ), 34, HEPC Building, 1<sup>o</sup>& 2<sup>nd</sup> Floor, Cathedral Garden Road, Nungambakkam, Chennai -34.
- Monitoring Cell, IA Division, Ministry of Environment, Foresta & CC, Paryavaran Bhavan, CGO Complex, New Delhi 110003
- 6. The District Collector, Krishnagiri District.
- 7. Stock Hile.

Page 18 of 18

### **COMPLIANCE OF TOR CONDITIONS**

Point wise compliance of TOR points issued by SEIAA, TN vide letter No. SEIAA-TN/F.No.9295/ SEAC/TOR-1241/2022, dated 29.08.2022 for Mining of Minor Minerals in the Mine of "Proposed Rough Stone Quarry" over an Extent of 2.00.0 Ha in S.F No. 755 (Part) of Panchakshipuram Village, Hosur Taluk, Krishnagiri District, Tamil Nadu State.

ToR Ref.	Description		Response		Page Ref. in EIA Report
1	Year-wise production details since 1994 should be given, clearly stating the highest production achieved in any one year prior to 1994. It may also be categorically informed whether there had been any increase in production after the EIA Notification, 1994 came into force w.r.t. the highest production achieved prior to 1994.	The propond Communicat Collector, Rc.No.214/2 Mining Plan Director (Ad Mining, Rc.No.214/2 Proposed Pro	osed Rough stone Quarry ent has obtained Precis ion Letter received from Krishnagiri vide 019/Mines, dated 13.06.2 was approved by The A ddl.Charge), Dept. of Ge Krishnagiri vide 019/Mines, dated 11.11.2 duction of Rough Stone for the EIA/EMP report in chap	District letter 019 Assistant ology & letter 019 five years	Annexure-II & Annexure – III
		Year	Rough Stone Volume (m <sup>3</sup> )		
		I-Year II-Year	154414 91378		
		III-Year	80505		
		IV-Year	70298		Chapter-2

2.	the fact that the Proponent is the rightful lessee of the mine should be given.	The mine lease area of 2.00.0 hectare in Panchakshipuram Village for Rough Stone Quarry letter obtained from the Mining Plan was approved by The Assistant Director (Addl.Charge), Dept. of Geology & Mining, Krishnagiri vide letter Rc.No.214/2019/Mines, dated 11.11.2019	Annexure-III
3	mine plan, EIA and public hearing should be compatible with one another in terms of the mine lease area, production levels, waste generation and its management and mining technology and should be in the name of the lessee.	All the documents i.e., Mining Plan, EIA and Public hearing are compatible with each other in terms of ML area production levels, waste generation and its management and mining technology are compatible with one another. The Mining Plan was approved by The Assistant Director (Addl.Charge), Dept. of Geology & Mining, Krishnagiri vide letter Rc.No.214/2019/Mines, dated 11.11.2019	Annexure-II and Annexure-III
4	All corner coordinates of the mine lease area, superimposed on a High Resolution Imagery/toposheet should be provided. Such an Imagery of the proposed area should clearly show the land use and other ecological features of the study area (core and buffer zone).	betaile of ecoleanates of an corner of proposed	Chapter-2, Table no. 2.2 Page. No. 40
5	Information should be provided in Survey of India Topo sheet in 1:50,000 scale indicating geological map of the area, important water bodies, streams and rivers and soil characteristics	Topo map as attached in Chapter-2	Chapter-2, Fig no. 2.4 Page. No. 45
6.	Details about the land proposed for mining activities should be given with information as to whether conforms to the land use policy of the state; land diversion for mining should have approval from State land use board or the concerned authority	Details about the land proposed for mining activities should be given in Chapter 2.	Chapter-2 Table 2.4 Page 47

7	It should be clearly stated whether the proponent company has a well laid down Environment Policy approved by its Board of Directors? If so, it may be spelt out in the EIA report with description of the prescribed operating process/procedures to bring into focus any infringement/deviation/ violation of the environmental or forest norms/ conditions? The hierarchical system or administrative order of the Company to deal with the environmental issues and for ensuring compliance with the EC conditions may also be given. The system of reporting of non- compliances / violations of environmental norms to the Board of Directors of the Company and/or shareholders or stakeholders at large may also be detailed in the EIA report.	Noted.	
8	Issues relating to Mine Safety, including subsidence study in case of underground mining and slope study in case of open cast mining, blasting study etc. should be detailed. The proposed safeguard measures in each case should also be provided.	It is an open cast mining project. Blasting details are incorporated in chapter-2	Chapter-2, Section 2.7.4 Page no.56
9	The study area will comprise of 10 km zone around the mine lease from lease periphery and the data contained in the EIA such as waste generation etc should be for the life of the mine / lease period.	Study area comprises of 10 km radius from the mine lease boundary. Key Plan showing core zone (ML area).	Chapter-2 Fig no. 2.5 Page no.46

10	2	Land Use of the study area delineating forest	Chapter-2,
		area, agricultural land, grazing land, wildlife	Table no. 2.2
		sanctuary, National park, migratory routes of	Page no.40
		fauna, water bodies, human settlements and	
		other ecological features has been prepared and	
		incorporated in Chapter-4 of EIA/ EMP Report.	
	ecological features should be		
	indicated.		
	-	There is no wildlife sanctuary and national park,	
		migratory routes of fauna in the study area.	
	encompass preoperational,		
	operational and post operational		
	phases and submitted. Impact, if		
	any, of change of land use should		
	be given.		
11	_	The Top Soil of the lease area is 19374 m3. Topsoil	Chapter-2,
	-	will be utilized for the formation of mine roads,	
		construction of bund and Afforestation purposes.	Page no.41
	distance from mine lease, its land		
	use, R&R issues, if any, should be		
	given.		
12	A Certificate from the Competent	The proposed mining lease area is not falling	-
	Authority in the State Forest	under forest land.	
	Department should be provided,		
	confirming the involvement of		
	forest land, if any, in the project		
	area.		
	In the event of any contrary claim		
	by the Project Proponent regarding		
	the status of forests, the site may be		
	inspected by the State Forest		
	Department along with the Regional		
	Office of the Ministry to ascertain		
	the status of forests, based on		
	which, the Certificate in this regard		
	as mentioned above be issued. In		
	all such cases, it would be		
	desirable for representative of the		
	State Forest Department to assist		
	the Expert Appraisal Committees.		

13	Status of forestry clearance for the broken up area and virgin forestland involved in the Project including deposition of net present value (NPV) and compensatory afforestation (CA) should be indicated. A copy of the forestry clearance should also be furnished.	The proposed mining lease area is not falling under forest land.	-
14	ImplementationstatusofrecognitionofforestrightsundertheScheduledTribesandotherTraditionalForestDwellers(Recognition of Forest Rights)Act,2006 should be indicated.	Not Applicable. There is no involvement of forest land in the project area.	-
15	The vegetation in the RF / PF areas in the study area, with necessary details, should be given.	Details of flora have been discussed in Chapter- 3 of the EIA/EMP Report.	Chapter-3
16	A study shall be got done to ascertain the impact of the Mining Project on wildlife of the study area and details furnished. Impact of the project on the wildlife in the surrounding and any other protected area and accordingly detailed mitigative measures required, should be worked out with cost implications and submitted.	There is a relatively poor sighting of animals in the core and buffer areas of the mining lease. No significant impact is anticipated.	-
17	Location of National Parks, Sanctuaries, Biosphere Reserves, Wildlife Corridors, Tiger/Elephant Reserves/(existing as well as proposed), if any, within 10 km of the mine lease should be clearly indicated, supported by a location map duly authenticated by Chief Wildlife Warden. Necessary clearance, as may be applicable to such projects due to proximity of the ecologically sensitive areas as mentioned above, should be	Biosphere Reserves, Wildlife Corridors, Tiger/Elephant Reserves/Critically Polluted areas within 10 km radius of the mining lease area.	-

	Obtained from the Standing Committee of National Board of Wildlife and copy furnished.		
18	A detailed biological study of the study area [core zone and buffer zone (10 km radius of the periphery of the mine lease)] shall be carried out. Details of flora and fauna, duly authenticated, separately for core and buffer zone should be furnished based on such primary field survey, clearly indicating the Schedule of the fauna present. In case of any scheduled-I fauna found in the study	Detail biological study (flora & fauna) within 10 km radius of the project site have been incorporated in Chapter-3 of EIA/ EMP Report. No flora & fauna listed in scheduled-I have been found in study area so there is no need of conservation plan. However, all care will be	Chapter-3
	area, the necessary plan for their conservation should be prepared in consultation with State Forest and Wildlife Department and details furnished. Necessary allocation of funds for implementing the same should be made as part of the project cost.	taken for protection of flora & fauna, if any in the lease hold area.	
19	Proximity to Areas declared as 'Critically Polluted' or the Project areas likely to come under the 'Aravali Range', (attracting court restrictions for mining operations), should also be indicated and where so required, clearance certifications from the prescribed Authorities, such as the SPCB or State Mining Dept. Should be secured and furnished to the effect that the proposed mining activities could be considered.	The proposed mining lease area is not falling under forest land.	-

Similarly, for coastal projects, A CRZ map duly authenticated by one of the authorized agencies Similarly, for coastal projects, A CRZ map duly authenticated by one of the authorized agencies demarcating LTL, HTL, CRZ area, location of the mine lease w.r.t CRZ, coastal features such as mangroves, if any, should be furnished. (Note: The Mining Projects falling under CRZ would also need to obtain approval of the concerned Coastal Zone	idius of the
the authorized agencies Similarly, project site. for coastal projects, A CRZ map duly authenticated by one of the authorized agencies demarcating LTL, HTL, CRZ area, location of the mine lease w.r.t CRZ, coastal features such as mangroves, if any, should be furnished. (Note: The Mining Projects falling under CRZ would also need to obtain approval	idius of the
for coastal projects, A CRZ map duly authenticated by one of the authorized agencies demarcating LTL, HTL, CRZ area, location of the mine lease w.r.t CRZ, coastal features such as mangroves, if any, should be furnished. (Note: The Mining Projects falling under CRZ would also need to obtain approval	
authenticated by one of the authorized agencies demarcating LTL, HTL, CRZ area, location of the mine lease w.r.t CRZ, coastal features such as mangroves, if any, should be furnished. (Note: The Mining Projects falling under CRZ would also need to obtain approval	
authorized agencies demarcating LTL, HTL, CRZ area, location of the mine lease w.r.t CRZ, coastal features such as mangroves, if any, should be furnished. (Note: The Mining Projects falling under CRZ would also need to obtain approval	
LTL, HTL, CRZ area, location of the mine lease w.r.t CRZ, coastal features such as mangroves, if any, should be furnished. (Note: The Mining Projects falling under CRZ would also need to obtain approval	
LTL, HTL, CRZ area, location of the mine lease w.r.t CRZ, coastal features such as mangroves, if any, should be furnished. (Note: The Mining Projects falling under CRZ would also need to obtain approval	
mine lease w.r.t CRZ, coastal features such as mangroves, if any, should be furnished. (Note: The Mining Projects falling under CRZ would also need to obtain approval	
should be furnished. (Note: The Mining Projects falling under CRZ would also need to obtain approval	
should be furnished. (Note: The Mining Projects falling under CRZ would also need to obtain approval	
Mining Projects falling under CRZ would also need to obtain approval	
would also need to obtain approval	
Management Authority)	
21 R &R Plan/compensation details There is no Rehabilitation and reset	ttlement is -
	Government
PAP) should be furnished. While Poramboke land.	
preparing the R&R Plan, the	
relevant State / National	
Rehabilitation & Resettlement	
Policy should be kept in view. In	
respect of SCs /STs and other	
weaker sections of the society in	
the study area, a need based	
sample survey, family-wise, should	
be undertaken to assess their	
requirements, and action	
programmes prepared and	
submitted accordingly, integrating	
the sectoral programmes of line	
departments of the State	
Government. It may be clearly	
brought out whether the village	
located in the mine lease area will	
be shifted or not.	
The issues relating to shifting of	
Village including their R&R and	
socio-economic aspects should be	
discussed in the report.	

22 One season (non- Baseline data collected during July to September	Chapter 4
monsoon)and (Summar 2022 has been incorporated in EIA/EMP report.	
Season),(Post monsoon) primary	
baseline data on ambient air quality	
CPCB Notification of 2009 water quality, noise level, soil and flora	
and fauna shall be collected and the	
AAO and other data so compiled monitoring stations have been selected keeping	
presented date-wise in the EIA and and least in view the pre- dominant downwind direction	
EMP Report.	
that they represent whole of the study area.	
Site-specific meteorological data	
should also be collected. The	
location of the monitoring stations	
should be such as to represent	
whole of the study area and justified	
keeping in view the pre- dominant	
downwind direction and location of	
sensitive receptors. There should be	
at least one monitoring station	
within 500 m of the mine lease in	
the pre- dominant downwind	
direction. The mineralogical	
composition of PM10, particularly	
for free silica, should be given.	

23	Air quality modeling should be Carried out for prediction of impact of the project on the air quality of the area. It should also take into account the impact of movement of vehicles for transportation of mineral. The details of the model used and input parameters used for modeling should be provided. The air quality contours may be shown on a location map clearly indicating the location of the site, location of sensitive receptors, if any, and the habitation. The wind roses showing predominant wind direction may also be indicated on the map.	Air quality modeling & Impact of Air quality will be incorporated in final EIA report. Transportation of mineral during operation of mines will be done by road & SH-17A through dumpers and the impact of movement of vehicles are incorporated in Draft EIA/EMP report.	Chapter-3 & 4
24	The water requirement for the Project, its availability and source should be furnished. A detailed water balance should also be provided. Fresh water requirement for the Project should be indicated.	Total water requirement: 2.0 KLD Dust Suppression: 0.5 KLD Domestic Purpose: 1.0 KLD Plantation : 0.5 KLD Domestic Water will be sourced from nearby Panchakshipuram village and other water will be sourced from nearby road tankers supply	Chapter-2 Page no.57
25	Necessary clearance from the Competent Authority for drawl of requisite quantity of water for the Project should be provided.	Not Applicable Water will be taken from nearby villages.	-

26	Description of water conservation measures proposed to be adopted in the Project should be given. Details of rainwater harvesting proposed in the Project, if any, should be provided.	At the last stage of mining operation, almost complete area will be worked to restore the land to its optimum reclamation for future use as water reservoir.	-
27	Impact of the project on the water quality, both surface and groundwater should be assessed and necessary safeguard measures, if any required, should be provided.	Impact of the project on the water quality & its mitigation measures has been incorporated in Chapter-4 of EIA/EMP report.	Chapter-4
28	Based on actual monitored data, it may clearly be shown whether working will intersect groundwater. Necessary data and documentation in this regard may be provided. In case the working will intersect groundwater table, a detailed Hydro Geological Study should be undertaken and Report furnished. Necessary permission from Central Ground Water Authority for working below ground water and for pumping of ground water should also be obtained and copy furnished.	Maximum working depth: 50 m (9m AGL & 41m BGL) The ground water table is reported as 65m below surface ground level in nearby wells of this area. Now, the present quarry shall be proposed above the water table and hence quarrying may not affect the ground water so mine working will not be intersecting the ground water table.	Chapter-2
29	Details of any stream, seasonal or otherwise, passing through the lease area and modification / diversion proposed, if any, and the impact of the same on the hydrology should be brought out.	There is no any stream crossing in the proposed quarry	Executive Summary

30	Information on gits elevation III		
50		lighest elevation: 877m AMSL	Chapter-2
		Iltimate Depth of mining : 50 m (9m	Table no. 2.2
	AMSI and hal A achematia	GL & 41m BGL)	Page No. 41
	diagram may also be provided for	round Water Table : 65m BGL	
	the same.		
31	A time bound Progressive		Chapter-2
	_	een Belt Development plan has been given in	Section 2.14
	be prepared in a tabular form Cha	apter 2.	Page No. 59
	(indicating the linear and		
	quantitative coverage, plant species		
	and time frame) and submitted,		
	keeping in mind, the same will have		
	to be executed up front on		
	commencement of the project.		
	Phase-wise plan of plantation and		
	compensatory afforestation should		
	be charted clearly indicating the		
	area to be covered under plantation		
	and the species to be planted. The		
	plant species selected for green belt		
	should have greater ecological value		
	and should be of good utility value		
	to the local population with		
	emphasis on local and native species		
	and the species which are tolerant		
	pollution		
32	Impact on local transport Imp	apact on local transport infrastructure due to	Chapter-3
52		e project has been assessed. There shall not be	Chapter-5
		uch impact on local transport. Traffic density	
		om the proposed mining activity has been	
	as a result of the Project in the inc		
	present road network (including		
	those outside the Project area)		
	should be worked out, indicating		
	0		
	whether it is capable of handling		

	the incremental load. Arrangement for improving the infrastructure, if contemplated (including action to be taken by other agencies such as State Government) should be covered. Project proponent shall conduct impact of Transportation study as per Indian Road Congress Guidelines.		
33	Details of the onsite shelter and facilities to be provided to the mine workers should be included in the EIA report.	Adequate infrastructure & other facilities shall be provided to the mine workers. Details are given in chapter-2 of EIA/EMP	Chapter-2
34	Conceptual post mining land use and Reclamation and Restoration of mined out areas (with plans and with adequate number of sections) should be given in the EIA report.	Conceptual post mining land use and Reclamation and restoration sectional plates are given in Scheme of Mining Plan.	Mining Plan with plates Annexure-5
35	Occupational Health impacts of the Project should be anticipated and the proposed preventive measures spelt out in detail. Details of pre- placement medical examination and periodical medical examination schedules should be incorporated in the EMP.The project in the mining area may be detailed	Suitable measure will be adopted to minimize occupational health impacts of the project. The project shall have positive impact on local environment. Details are given in chapter-7 of Draft EIA/EMP.	Chapter-7

36	Public health implications of the Project and related activities for the population in the impact zone should be systematically evaluated and the proposed remedial measures should be detailed along with budgetary allocations.	Suitable measure will be adopted to minimize occupational health impacts of the project.	Chapter-7
37	Measures of socio economic significance and influence to the local community proposed to be provided by the Project Proponent should be indicated. As far as possible, quantitative dimensions may be given with time frames for implementation.	CSR Activity Affidavit Earlier submitted to SEIAA. The details are incorporated in the Draft EIA/EMP report.	Executive Summary
38	Detailed environmental management plan to mitigate the environmental impacts which, should inter-alia include the impacts of change of land use, loss of agricultural and grazing land, if any, occupational health impacts besides other impacts specific to the proposed Project.	Environment Management Plan has been described in detail in Chapter-10 of the Draft EIA/EMP Report.	Chapter-10
39	Public hearing points raised and commitment of the project proponent on the same along with time bound action plan to implement the same should be provided and also incorporated in the final EIA/EMP Report of the Project.	Public Hearing proceedings will be furnished in Final EIA report.	-
40	Details of litigation pending against the project, if any, with direction /order passed by any Court of Law against the project should be given.	Not applicable No. litigation is pending against the project in any court.	-

41	The cost of the project (capital cost and recurring cost) as well as the	S.No.	Description	Cost	Chapter-8
	cost towards implementation of	1	Fixed Asset	1,53,20,000	Section 8.3
	EMP should clearly be spelt out.	2	Operational Cost	30,00,000	
		3	EMP Cost	3,25,000	
			Total	1,86,45,000	
42	A Disaster Management Plan shall be prepared and included in the EIA/EMP Report.		er Management and Risl en incorporated in Chapt		Chapter-7
43	Benefits of the project if the project is implemented should be spelt out. The benefits of the project shall clearly indicate environmental, social economic ,employment potential etc.		ts of the project has been apter 8 of the Draft EIA R	-	Chapter-8
44	Besides the above, the below men	tioned	general points are also	to be followed:	
(a)	Executive Summary of the EIA/EMP report		Executive Summary of E given from page No.15-37	-	
(b)	All documents to be properly referenced with index and continuous page numbering.		Complied		
I	Where data are presented in the report especially in tables, the period in which the data were collected and the sources should be indicated.		Complied		
(d)	Project Proponent shall enclose all the analysis/testing reports of water, air, soil, noise etc. using the MoEF&CC/NABL accredited laboratories. All the original analysis/testing reports should be available during appraisal of the project.		Complied		

[	Where the documents provided are in a language other than English, an English translation should be	Complied	
	provided.		
(f)	The Questionnaire for environmental appraisal of mining projects as devised earlier by the Ministry shall also be filled and submitted.	The complete questionnaire has been prepared.	
(g)		complying with the circular issued by MoEF vide O.M. No. J-11013/41/2006-IA.II(I) dated 4 <sup>th</sup> August, 2009.	
(h)	-	There are no changes in prepared EIA as per submitted Form-1 & PFR.	
(i)	As per the circular no. J- 11011/618/2010-IA.II(I) dated 30.5.2012, certified report on the status of compliance of the conditions stipulated in the environment clearance for the existing operations of the project by the Regional Office of Ministry of Environment & Forests, if applicable.	Will be complied after grant environment clearance from SEIAA, Tamilnadu.	

(j)	The EIA report should also include	
0,	(i) surface plan of the area	
	indicating contours of main All Sectional Plates of Quarry is enclosed in Mining	
	topographic features, drainage and Plan.	
	mining area, (ii) geological maps	
	and sections (iii) sections of mine	
	pit and external dumps, if any	
	clearly showing the features of the	
	adjoining area.	

# Additional ToR Compliance

S.No.	Condition	Compliance
1.	The PP shall furnish the letter received from DFO concerned stating the proximity details of Reserve Forests, Protected Areas, Sanctuaries, Tiger reserve etc., upto a radius of 25 km from the proposed site.	We are in the processing of obtaining the DFO letter, once obtained the same will be submitted in the Final EIA report.
2.	The PP shall revise the mining plan with bench geometry of 5m x 5m (or) 7m x 7m with suitable justifications for the deployment of HEMM under the provisions of Reg.106 of MMR 1961.	We are in the processing of revising the mining plan with geometry bench as 5m x 5m, once obtained the same will be submitted in the Final EIA report.
3.	The PP shall carryout the Green belt development & Fencing shall be completed and the same shall be incorporated in the EIA report.	Greenbelt details are incorporated in the Chapter 2 under Section 2.14. Fencing will be provided around the project site.
4.	Detailed survey of temples, permanent structures situated in the vicinity of the project site.	The study details of temples, permanent structures around the project site will be incorporated in the Final EIA report.
5.	The PP shall carry out Bio diversity study through reputed institution and the same shall be included in EIA Report.	Bio diversity study has been conducted and the details has been incorporated in the Chapter 3 of the Draft EIA report.
6.	Detailed survey of permanent structures located within 2 km from the project site shall be included in the EIA report.	The study details of permanent structures within 2km from the project site will be included in the Final EIA report.
7.	In the case of proposed lease in an existing (or old) quarry where the benches are not formed (or) partially formed as per the approved Mining Plan, the Project Proponent (PP) shall prepare and submit an 'Action Plan' for carrying out the realignment of the benches in the proposed quarry lease after it is approved by the concerned Asst. Director of Geology and Mining during the time of appraisal for obtaining the EC.	Action Plan report will be submitted with final EIA.

	1	
8.	The Proponent shall submit a conceptual 'Slope Stability Plan' for the proposed quarry during the appraisal while obtaining the EC, when the depth of the working is extended beyond 30m below ground level.	Slope stability report will be submitted with final EIA.
9.	The PP shall furnish the affidavit stating that the blasting operation in the proposed quarry is carried out by the statutory competent person as per the MMR 1961 such as blaster, mining mate, mine foreman, II/I Class mines manager appointed by the proponent.	Noted and Agreed to comply.
10.	The PP shall present a conceptual design for carrying out only controlled blasting operation involving line drilling and muffle blasting in the proposed quarry such that the blast-induced ground vibrations are controlled as well as no fly rock travel beyond 30m from the blast site.	Noted and Agreed to comply.
11.	The EIA Coordinator shall obtain and furnish the details of quarry/quarries operated by the proponent in the past, either in the same location or elsewhere in the State with video and Photographic evidences.	Complied. The site photographs are attached in the EIA report.
12.	If the proponent has already carried out the mining activity in the proposed mining lease area after 15.01.2016, then the proponent shall furnish the following details from AD/DD, mines, a) What was the period of the operation and stoppage of the earlier mines with last work permit issued by the AD/DD mines? b) Quantity of minerals mined out. c) Highest production achieved in any one year d) Detail of approved depth of mining. e) Actual depth of the mining achieved earlier. f) Name of the person already mined in that leases area. g) If EC and CTO already obtained, the copy of the same shall be submitted. h) Whether the mining was carried out as per the approved mine plan (or EC if issued) with	It is a fresh quarry project of 2.00.0 Ha at Panchakshipuram village, Hosur Taluk, Krishnagiri District. All other details has been incorporated in the EIA report.

	stipulated benches.	
13.	All corner coordinates of the mine lease area, superimposed on High Resolution Imagery/Topo sheet, topographic sheet, geomorphology, lithology and geology of the mining lease area should be provided. Such an Imagery of the proposed area should clearly show the land use and other ecological features of the study area (core and buffer zone).	All maps have been provided in chapter 2 and chapter 3 of Draft EIA report.
14.	The Project Proponent shall carry out Drone video survey covering survey covering the cluster, green belt, fencing etc.,	Drone video survey will be submitted in final EIA report.
15.	The proponent shall furnish photographs of adequate fencing, green belt along the periphery including replantation of existing trees & safety distance between the adjacent quarries & water bodies nearby provided as per the approved mining plan.	It is a fresh quarry project. Greenbelt details has been incorporated in Chapter 2 under Section 2.14 of Draft EIA report. Fencing will be provided around the project site.
16.	The Project Proponent shall provide the details of mineral reserves and mineable reserves, planned production capacity, proposed working methodology with justifications, the anticipated impacts of the mining operations on the surrounding environment and the remedial measures for the same.	The geological reserves, mineable reserves and Yearwise production details has been discussed in Chapter 2 The anticipated impacts due to mining operations carried out in the quarry cluster and its mitigation measures have been incorporated in Chapter 4 of Draft EIA Report.
17.	The Project Proponent shall provide the Organization chart indicating the appointment of various statutory officials and other competent persons to be appointed as per the provisions of Mines Act'1952 and the MMR, 1961 for carrying out the quarrying operations scientifically and systematically in order to ensure safety and to protect the environment.	The Organization chart has been discussed in Chapter 2 of the Draft EIA Report.
18.	The Project Proponent shall conduct the hydro- geological study considering the contour map of the water table detailing the number of ground water pumping & open wells, and surface water	The hydro-geological study will be conducted and submitted in Final EIA report.

19.	bodies such as rivers, tanks, canals, ponds etc. within 1 km (radius) along with the collected water level data for both monsoon and non- monsoon seasons from the PWD/ TWAD so as to assess the impacts on the wells due to mining activity. Based on actual monitored data, it may clearly be shown whether working will intersect groundwater. Necessary data and documentation in this regard may be provided. The proponent shall furnish the baseline data	The baseline data for the
19.	for the environmental and ecological parameters with regard to surface water/ground water quality, air quality, soil quality & flora/fauna including traffic/vehicular movement study.	environmental and ecological parameters about surface water/ground water quality, air quality, soil quality & flora/fauna including traffic/vehicular movement study have been incorporated in Chapter 3 of the Draft EIA report.
20.	The proponent shall carry out the Cumulative impact study due to mining operations carried out in the quarry specifically with reference to the specific environment in terms of air pollution, water pollution & health impacts. Accordingly, the Environment Management Plan should be prepared keeping the concerned quarry and the surrounding habitations in the mind.	Noted and the details will be incorporated in the Final EIA Report.
21.	Rain water harvesting management with recharging details along with water balance (both monsoon & non-monsoon) be submitted.	This is proposed rough stone quarry with a proposed depth of 50m (9m AGL & 41m BGL). After the lease period the part of the working pit will be converted into the rain water recharging pit and the collected rain water will be used for greenbelt development and serve as a water reservoir for the nearby village.
22.	Land use of the study are delineating forest area, agricultural land, grazing land, wildlife sanctuary, national part, migratory routes of fauna, water bodies, human settlements and other ecological features should be indicated.	All the details Land Use and land cover pattern of the study area has been discussed in the Chapter 3 of the Draft EIA report.

Overburden/Waste Dumps (or) Rejects outside19374 m³. Topsoil will be utilized fthe mine lease, such as extent of land area,the formation of mine roaddistance from mine lease, its land use, R&Rconstruction of bund arissues, if any, should be provided.Afforestation purposes.24.Proximity to Areas declared as 'Critically Not Applicable.		<ul> <li>prepared to encompass preoperational and post operational phases and submitted. Impact, if any, of change of land use should be given.</li> <li>Details of the land for storage of Overburden/Waste Dumps (or) Rejects outside the mine lease, such as extent of land area, distance from mine lease, its land use, R&amp;R issues, if any, should be provided.</li> <li>Proximity to Areas declared as 'Critically Polluted' (or) the Project areas which attracts the court restrictions for mining operations,</li> </ul>	constructionofbundandAfforestation purposes.Not Applicable.The proposed project area does not
<ul> <li>operational phases and submitted. Impact, if any, of change of land use should be given.</li> <li>23. Details of the land for storage of Overburden/Waste Dumps (or) Rejects outside the mine lease, such as extent of land area, distance from mine lease, its land use, R&amp;R issues, if any, should be provided.</li> <li>24. Proximity to Areas declared as 'Critically Polluted' (or) the Project areas which attracts the court restrictions for mining operations, should also be indicated and where so required, clearance certifications from the prescribed Authorities, such as the TNPCB (or) Dept. of Geology and Mining should be secured and furnished to the effect that the proposed mining activities could be considered.</li> <li>25. Description of water conservation measures proposed to be adopted in the Project should be given. Details of rainwater harvesting proposed in the Project, if any, should be provided.</li> </ul>		<ul> <li>operational phases and submitted. Impact, if any, of change of land use should be given.</li> <li>Details of the land for storage of Overburden/Waste Dumps (or) Rejects outside the mine lease, such as extent of land area, distance from mine lease, its land use, R&amp;R issues, if any, should be provided.</li> <li>Proximity to Areas declared as 'Critically Polluted' (or) the Project areas which attracts the court restrictions for mining operations,</li> </ul>	19374 m <sup>3</sup> . Topsoil will be utilized for the formation of mine roads, construction of bund and Afforestation purposes. Not Applicable. The proposed project area does not
<ul> <li>any, of change of land use should be given.</li> <li>23. Details of the land for storage of Overburden/Waste Dumps (or) Rejects outside the mine lease, such as extent of land area, distance from mine lease, its land use, R&amp;R issues, if any, should be provided.</li> <li>24. Proximity to Areas declared as 'Critically Polluted' (or) the Project areas which attracts the court restrictions for mining operations, should also be indicated and where so required, clearance certifications from the prescribed Authorities, such as the TNPCB (or) Dept. of Geology and Mining should be secured and furnished to the effect that the proposed mining activities could be considered.</li> <li>25. Description of water conservation measures proposed to be adopted in the Project should be provided.</li> <li>25. Description of water conservation measures in the Project, if any, should be provided.</li> </ul>		<ul> <li>any, of change of land use should be given.</li> <li>Details of the land for storage of Overburden/Waste Dumps (or) Rejects outside the mine lease, such as extent of land area, distance from mine lease, its land use, R&amp;R issues, if any, should be provided.</li> <li>Proximity to Areas declared as 'Critically Polluted' (or) the Project areas which attracts the court restrictions for mining operations,</li> </ul>	19374 m <sup>3</sup> . Topsoil will be utilized for the formation of mine roads, construction of bund and Afforestation purposes. Not Applicable. The proposed project area does not
<ul> <li>23. Details of the land for storage of Overburden/Waste Dumps (or) Rejects outside the mine lease, such as extent of land area, distance from mine lease, its land use, R&amp;R issues, if any, should be provided.</li> <li>24. Proximity to Areas declared as 'Critically Polluted' (or) the Project areas which attracts the court restrictions for mining operations, should also be indicated and where so required, clearance certifications from the prescribed Authorities, such as the TNPCB (or) Dept. of Geology and Mining should be secured and furnished to the effect that the proposed mining activities could be considered.</li> <li>25. Description of water conservation measures proposed to be adopted in the Project should be provided.</li> <li>25. Description of rainwater harvesting proposed in the Project, if any, should be provided.</li> </ul>		Details of the land for storage of Overburden/Waste Dumps (or) Rejects outside the mine lease, such as extent of land area, distance from mine lease, its land use, R&R issues, if any, should be provided. Proximity to Areas declared as 'Critically Polluted' (or) the Project areas which attracts the court restrictions for mining operations,	19374 m <sup>3</sup> . Topsoil will be utilized for the formation of mine roads, construction of bund and Afforestation purposes. Not Applicable. The proposed project area does not
<ul> <li>Overburden/Waste Dumps (or) Rejects outside the mine lease, such as extent of land area, distance from mine lease, its land use, R&amp;R issues, if any, should be provided.</li> <li>24. Proximity to Areas declared as 'Critically Polluted' (or) the Project areas which attracts the court restrictions for mining operations, should also be indicated and where so required, clearance certifications from the prescribed Authorities, such as the TNPCB (or) Dept. of Geology and Mining should be secured and furnished to the effect that the proposed mining activities could be considered.</li> <li>25. Description of water conservation measures proposed to be adopted in the Project should be given. Details of rainwater harvesting proposed in the Project, if any, should be provided.</li> <li>Description of the project and the project should be provided.</li> <li>25. Description of water conservation measures proposed to be adopted in the Project should be given. Details of rainwater harvesting proposed in the Project, if any, should be provided.</li> </ul>		Overburden/Waste Dumps (or) Rejects outside the mine lease, such as extent of land area, distance from mine lease, its land use, R&R issues, if any, should be provided. Proximity to Areas declared as 'Critically Polluted' (or) the Project areas which attracts the court restrictions for mining operations,	19374 m <sup>3</sup> . Topsoil will be utilized for the formation of mine roads, construction of bund and Afforestation purposes. Not Applicable. The proposed project area does not
the mine lease, such as extent of land area, distance from mine lease, its land use, R&R issues, if any, should be provided.the formation of mine road construction of bund an Afforestation purposes.24.Proximity to Areas declared as 'Critically Polluted' (or) the Project areas which attracts the court restrictions for mining operations, should also be indicated and where so required, clearance certifications from the prescribed Authorities, such as the TNPCB (or) Dept. of Geology and Mining should be secured and furnished to the effect that the proposed mining activities could be considered.Not Applicable. The proposed project area does n comes under Critically Pollute Area.25.Description of water conservation measures proposed to be adopted in the Project should be given. Details of rainwater harvesting proposed in the Project, if any, should be provided.This is proposed rough stone quar with a proposed depth of 50m (9 AGL & 41m BGL). After the lea period the part of the working proposed	24.	<ul> <li>the mine lease, such as extent of land area, distance from mine lease, its land use, R&amp;R issues, if any, should be provided.</li> <li>Proximity to Areas declared as 'Critically Polluted' (or) the Project areas which attracts the court restrictions for mining operations,</li> </ul>	the formation of mine roads, construction of bund and Afforestation purposes. Not Applicable. The proposed project area does not
distance from mine lease, its land use, R&R issues, if any, should be provided.construction of bund an Afforestation purposes.24.Proximity to Areas declared as 'Critically Polluted' (or) the Project areas which attracts the court restrictions for mining operations, should also be indicated and where so required, Clearance certifications from the prescribed Authorities, such as the TNPCB (or) Dept. of Geology and Mining should be secured and furnished to the effect that the proposed mining activities could be considered.Not Applicable. The proposed project area does n comes under Critically Pollute Area.25.Description of water conservation measures proposed to be adopted in the Project should be given. Details of rainwater harvesting proposed in the Project, if any, should be provided.This is proposed rough stone quar with a proposed depth of 50m (9 AGL & 41m BGL). After the lea period the part of the working proposed	24.	<ul><li>distance from mine lease, its land use, R&amp;R issues, if any, should be provided.</li><li>Proximity to Areas declared as 'Critically Polluted' (or) the Project areas which attracts the court restrictions for mining operations,</li></ul>	constructionofbundandAfforestation purposes.Not Applicable.The proposed project area does not
issues, if any, should be provided.Afforestation purposes.24.Proximity to Areas declared as 'Critically Polluted' (or) the Project areas which attracts the court restrictions for mining operations, should also be indicated and where so required, clearance certifications from the prescribed Authorities, such as the TNPCB (or) Dept. of Geology and Mining should be secured and furnished to the effect that the proposed mining activities could be considered.Not Applicable. The proposed project area does n comes under Critically Pollute Area.25.Description of water conservation measures proposed to be adopted in the Project should be given. Details of rainwater harvesting proposed in the Project, if any, should be provided.This is proposed rough stone quar with a proposed depth of 50m (9 AGL & 41m BGL). After the lea period the part of the working p	24.	<ul><li>issues, if any, should be provided.</li><li>Proximity to Areas declared as 'Critically Polluted' (or) the Project areas which attracts the court restrictions for mining operations,</li></ul>	Afforestation purposes. Not Applicable. The proposed project area does not
<ul> <li>24. Proximity to Areas declared as 'Critically Polluted' (or) the Project areas which attracts the court restrictions for mining operations, should also be indicated and where so required, clearance certifications from the prescribed Authorities, such as the TNPCB (or) Dept. of Geology and Mining should be secured and furnished to the effect that the proposed mining activities could be considered.</li> <li>25. Description of water conservation measures proposed to be adopted in the Project should be given. Details of rainwater harvesting proposed in the Project, if any, should be provided.</li> <li>Not Applicable. The proposed project area does n comes under Critically Pollute Area.</li> </ul>	24.	Proximity to Areas declared as 'Critically Polluted' (or) the Project areas which attracts the court restrictions for mining operations,	Not Applicable. The proposed project area does not
<ul> <li>Polluted' (or) the Project areas which attracts the court restrictions for mining operations, should also be indicated and where so required, clearance certifications from the prescribed Authorities, such as the TNPCB (or) Dept. of Geology and Mining should be secured and furnished to the effect that the proposed mining activities could be considered.</li> <li>25. Description of water conservation measures proposed to be adopted in the Project should be given. Details of rainwater harvesting proposed in the Project, if any, should be provided.</li> </ul>	24.	Polluted' (or) the Project areas which attracts the court restrictions for mining operations,	The proposed project area does not
<ul> <li>Polluted' (or) the Project areas which attracts the court restrictions for mining operations, should also be indicated and where so required, clearance certifications from the prescribed Authorities, such as the TNPCB (or) Dept. of Geology and Mining should be secured and furnished to the effect that the proposed mining activities could be considered.</li> <li>25. Description of water conservation measures proposed to be adopted in the Project should be given. Details of rainwater harvesting proposed in the Project, if any, should be provided.</li> </ul>		the court restrictions for mining operations,	The proposed project area does not
<ul> <li>the court restrictions for mining operations, should also be indicated and where so required, clearance certifications from the prescribed Authorities, such as the TNPCB (or) Dept. of Geology and Mining should be secured and furnished to the effect that the proposed mining activities could be considered.</li> <li>25. Description of water conservation measures proposed to be adopted in the Project should be given. Details of rainwater harvesting proposed in the Project, if any, should be provided.</li> <li>comes under Critically Pollute Area.</li> <li>comes under Critically Pollute Area.</li> </ul>			
<ul> <li>should also be indicated and where so required, clearance certifications from the prescribed Authorities, such as the TNPCB (or) Dept. of Geology and Mining should be secured and furnished to the effect that the proposed mining activities could be considered.</li> <li>25. Description of water conservation measures proposed to be adopted in the Project should be given. Details of rainwater harvesting proposed in the Project, if any, should be provided.</li> <li>Area.</li> </ul>			comes under Critically Polluted
<ul> <li>clearance certifications from the prescribed Authorities, such as the TNPCB (or) Dept. of Geology and Mining should be secured and furnished to the effect that the proposed mining activities could be considered.</li> <li>25. Description of water conservation measures proposed to be adopted in the Project should be given. Details of rainwater harvesting proposed in the Project, if any, should be provided.</li> </ul>			
<ul> <li>Geology and Mining should be secured and furnished to the effect that the proposed mining activities could be considered.</li> <li>25. Description of water conservation measures proposed to be adopted in the Project should be given. Details of rainwater harvesting proposed in the Project, if any, should be provided.</li> <li>This is proposed rough stone quar with a proposed depth of 50m (9 AGL &amp; 41m BGL). After the lea period the part of the working proposed the part of the working proposed the part of the working proposed to be adopted.</li> </ul>			
Geology and Mining should be secured and furnished to the effect that the proposed mining activities could be considered.This is proposed rough stone quar25.Description of water conservation measures proposed to be adopted in the Project should be given. Details of rainwater harvesting proposed in the Project, if any, should be provided.This is proposed rough stone quar with a proposed depth of 50m (9 AGL & 41m BGL). After the lea period the part of the working proposed		Authorities, such as the TNPCB (or) Dept. of	
furnished to the effect that the proposed mining activities could be considered.This is proposed rough stone quar25.Description of water conservation measures proposed to be adopted in the Project should be given. Details of rainwater harvesting proposed in the Project, if any, should be provided.This is proposed rough stone quar with a proposed depth of 50m (9 AGL & 41m BGL). After the lea period the part of the working proposed			
activities could be considered.This is proposed rough stone quar25.Description of water conservation measures proposed to be adopted in the Project should be given. Details of rainwater harvesting proposed in the Project, if any, should be provided.This is proposed rough stone quar with a proposed depth of 50m (9 AGL & 41m BGL). After the lea period the part of the working proposed			
proposed to be adopted in the Project should be given. Details of rainwater harvesting proposed in the Project, if any, should be provided.			
proposed to be adopted in the Project should be given. Details of rainwater harvesting proposed in the Project, if any, should be provided.	2.5	Description of water conservation measures	This is proposed rough stone quarry
given. Details of rainwater harvesting proposed in the Project, if any, should be provided. AGL & 41m BGL). After the lea period the part of the working p	20.	-	
in the Project, if any, should be provided. period the part of the working p			
			recharging pit and the collected rain
			water will be used for greenbelt
			development and serve as a water
reservoir for the nearby village.			_
	26	Impact on local transport infrastructure due to	Traffic study was carried out to
	20.		5
		the Project should be indicated.	analyse the impact of transportation
			in the proposed project area as per
			IRC guidelines and it is inferred that
			there is no significant impact arises
			due to the proposed transportation
			from the project area. The traffic
			study details have been incorporated
			in the Chapter 3 of the Draft EIA
Report.			-
			Noted and Agreed to comply.
	27.	name of the species, age, diameter, etc.,) both	Further, the green belt development
within the mining lease applied area & 300m proposal has been discussed in the	27.		

	buffer zone and its management during mining	Chapter 2 of the Draft EIA report.
	activity.	
28.	A detailed mine closure plan for the proposed project shall be included in EIA/EMP report which should be site-specific.	Mine closure plan has been attached along with mining plates as Annexure V.
29.	Public hearing points raised and commitments of the Project Proponent on the same along with time bound Action Plan with budgetary provisions to implement the same should be provided and also incorporated in the final EIA/EMP Report of the Project and to be submitted to SEIAA/SEAC with regard to the Office Memorandum of MoEF&CC accordingly.	Noted and the same will be incorporated in the final EIA report after public hearing meeting.
30	The Public hearing advertisement shall be published in one major National daily and one most circulated vernacular daily.	Noted and Agreed to comply.
31	The PP shall produce/display the EIA report, Executive summary and other related information with respect to public hearing in Tamil Language also.	Noted and Agreed to comply.
32	As a part of the study of flora and fauna around the vicinity of the proposed site, the EIA coordinator shall strive to educate the local students on the importance of preserving local flora and fauna by involving them in the study, wherever possible.	Noted and Agreed to comply.
33.	The purpose of Green belt around the project is to capture the fugitive emissions, carbon sequestration and to attenuate the noise generated, in addition to improving the aesthetics. A wide range of indigenous plant species should be planted as given in the appendix I in consultation with the DFO, State Agriculture University and local school/college authorities. The plant species with dense/moderate canopy of native origin should be chosen. Species of small/medium/tall trees alternating with shrubs should be planted in a mixed manner.	Around 500 tress like Casuarina and Tamarind will be planted around the project site.

34.	Taller/one year old Saplings raised in	The green belt plan is enclosed along
	appropriate size of bags, preferably eco-friendly	with mining plates in Annexure V
	bags should be planted in proper escapement as	
	per the advice of local forest	
	authorities/botanist/Horticulturist with regard	
	to site specific choices. The proponent shall	
	earmark the greenbelt area with GPS	
	coordinates all along the boundary of the	
	project site with at least 3 meters wide and in	
	between blocks in an organized manner.	
35.	A Disaster management Plan shall be prepared	A Disaster management Plan details
	and included in the EIA/EMP Report for the	has been incorporated in the Chapter
	complete life of the proposed quarry (or) till the	7 of the Draft EIA report.
	end of the lease period.	
36.	A Risk Assessment and management Plan shall	A Risk Assessment and management
	be prepared and included in the EIA/EMP	Plan details has been incorporated in
	Report for the complete life of the proposed	the Chapter 7 of the Draft EIA
	quarry (or) till the end of the lease period.	report.
37.	Occupational Health impacts of the Project	Occupational health impacts of the
	should be anticipated and the proposed	project and preventive measures have
	preventive measures spelt out in detail. Details	been incorporated in the Chapter 7 of
	of pre-placement medical examination and	the Draft EIA report.
	periodical medical examination schedules	
	should be incorporated in the EMP. The project	
	specific occupational health mitigation	
	measures with required facilities proposed in	
	the mining area may be detailed.	
38.	Public health implications of the Project and	No public health implications are
50.	related activities for the population in the	anticipated due to this project.
	impact zone should be systematically evaluated	Details of CER has been incorporated
	and the proposed remedial measures should be	
		in the Executive Summary and
20	detailed along with budgetary allocations.	Chapter 8 of the Draft EIA report.
39.	The Socio-economic studies should be carried	The socio-economic study has been
	out within a 5 km buffer zone from the mining	carried out and discussed in chapter
	activity. Measures of socio-economic	3 of the Draft EIA report.
	significance and influence to the local	
	community proposed to be provided by the	
	Project Proponent should be indicated. As far	
	as possible, quantitative dimensions may be	
	given with time frames for implementation.	

40.	Details of litigation pending against the project,	No litigation is pending in any court
	if any, with direction/order passed by any	against this project.
	Court of Law against the Project should be	
	given.	
41.	Benefits of the Project if the Project is	The project benefits have been
	implemented should be spelt out. The benefits	discussed in the Chapter 8 of the
	of the Project shall clearly indicate	Draft EIA report.
	environmental, social, economic, employment	
	potential, etc.	
42.	If any quarrying operations were carried out in	This is a fresh quarry project.
	the proposed quarrying site for which now the	
	EC is sought, the Project Proponent shall	
	furnish the detailed compliance to EC	
	conditions given in the previous EC with the	
	site photographs which shall duly be certified by	
	MoEF&CC, Regional Office, Chennai (or) the	
	concerned DEE/TNPCB.	
43.	The PP shall prepare the EMP for the entire life	Noted and Agreed to comply.
	of mind and also furnish the sworn affidavit	
	stating to abide the EMP for the entire life of	
	mine.	
44.	Concealing any factual information or	Noted.
	submission of false/fabricated data and failure	
	to comply with any of the conditions mentioned	
	above may result in withdrawal of this Terms of	
	Reference besides attracting penal provisions in	
	the Environment (Protection) Act, 1986.	
	SEIAA RECOMMENDATIONS	
45.	Detailed study shall be carried out in regard to	Noted.
	impact of mining around the proposed mine	
	lease area on the nearby villages, water-	
	bodies/Rivers & any ecological fragile areas.	
46.	The project proponent shall furnish VAO	VAO Certificate has been obtained
	certificate with reference to 300m radius regard	and attached as Annexure 6 of the
	to approved habitations, school,	Draft EIA report.
	Archaeological structures etc.	
47.	As per the MoEF& CC office memorandum	Noted.
	F.No.22-65/2017-IA.III dated: 30.09.2020 and	
	20.10.2020 the proponent shall address the	
	concerns raised during the public consultation	
	F.No.22-65/2017-IA.III dated: 30.09.2020 and 20.10.2020 the proponent shall address the	

	and all the estivities meansed shall be next of	
	and all the activities proposed shall be part of	
	the Environment Management Plan.	
48.	The Environmental Impact Assessment shall	The emission details have been
	study in detail the carbon emission and also	discussed in the Chapter 4 of the
	suggest the measures to mitigate carbon	Draft EIA report.
	emission including development of carbon sinks	
	and temperature reduction including control of	
	other emission and climate mitigation activities.	
49.	The Environmental Impact Assessment should	The ecological details have been
	study the biodiversity, the natural ecosystem,	discussed in the Chapter 3 of the
	the soil micro flora, fauna and soil seed banks	Draft EIA report.
	and suggest measures to maintain the natural	-
	Ecosystem.	
50.	Action should specifically suggest for	Noted and Agreed to comply.
	sustainable management of the area and	
	restoration of ecosystem for flow of goods and	
	services.	
51.	The project proponent shall study impact on	Noted and Agreed to comply.
	fish habitats and the food WEB/ food chain in	
	the water body and Reservoir.	
52.	The Terms of Reference should specifically	All the data's regarding soil were
	study impact on soil health, soil erosion, the	collected and the details have been
	soil physical, chemical components and	discussed in the Chapter 3 of the
	microbial components.	Draft EIA report.
53.	The Environmental Impact Assessment should	The Biodiversity study has been
00.	study impact on forest, vegetation, endemic,	conducted and the details has been
	vulnerable and endangered indigenous flora	incorporated in the Chapter 3 of the
	and fauna.	Draft EIA report.
51	The Environmental Impact Assessment should	·
54.	study impact on standing trees and the existing	Noted and Agreed to comply.
	trees should be numbered and action suggested	
	for protection.	
55.	The Environmental Impact Assessment should	Noted and the details of the water
	study on wetlands, water bodies, rivers streams,	bodies have been incorporated in the
	lakes and farmer sites.	Chapter 3 of the Draft EIA report.
56.	The Environmental Impact Assessment should	The EMP details have been
	hold detailed study on EMP with budget for	discussed in the Chapter 8 of the
	Green belt development and mine closure plan	Draft EIA report.
	including disaster management plan.	

r		
57.	The Environmental Impact Assessment should study impact on climate change, temperature rise, pollution and above soil & below soil carbon stock.	Noted and Agreed to comply.
58.	The Environmental Impact Assessment should study impact on protected areas, Reserve Forests, National Parks, Corridors and Wildlife pathways, near project site.	Noted and Agreed to comply. We kindly inform that there is no protected areas such as Reserve Forests, National Parks, Wildlife Corridors around 1 km radius from the proposed project site.
59.	The project proponent shall study and furnish the impact of project on plantations in adjoining patta lands, Horticulture, Agriculture and livestock.	Noted and Agreed to comply.
60.	The project proponent shall study and furnish the details on potential fragmentation impact of natural environment, by the activities.	Noted and Agreed to comply.
61.	The project proponent shall study and furnish the impact on aquatic plants and animals in water bodies and possible scars on the landscape, damages to nearby caves, heritage site, and archaeological sites possible land form changes visual and aesthetic impacts.	Noted and Agreed to comply.
62.	The project proponent shall study and furnish the possible pollution due to plastic and microplastic on the environment. The ecological risks and impacts of plastic & microplastics on aquatic environment and fresh water systems due to activities, contemplated during mining may be investigated and reported.	Noted and Agreed to comply.
63.	The project proponent shall detailed study on impact of mining on Reserve forests free ranging wildlife.	Noted and Agreed. We kindly inform that there is no protected areas such as Reserve Forests around 1 km radius from the proposed project site.
64.	Detailed study shall be carried out in regard to impact of mining around the proposed mine lease area covering the entire mine lease period as per precise area communication order issued	Noted and the details will be incorporated in the Final EIA report.

	from reputed research institutions on the	
	following.	
	a) Soil health & bio-diversity	
	b) Climate Change leading to Droughts,	
	Floods, etc.	
	c) Pollution leading to release of	
	Greenhouse gases (GHG), rise in	
	Temperature & Livelihood of the local	
	people.	
	d) Possibilities of water contamination and	
	impact on aquatic ecosystem health.	
	e) Agriculture, Forestry & Traditional	
	practices.	
	f) Hydrothermal/Geothermal effect due to	
	destruction in the Environment.	
	g) Bio-geochemical processes and its foot	
	prints including environmental stress.	
	h) Sediment geochemistry in the surface	
	streams.	
65.	Hydro-geological study considering the contour	Hydrogeological study will be
	map of the water table detailing the number of	conducted and the details will be
	ground water pumping & open wells and	included in the Final EIA report.
	surface water bodies such as rivers, tanks,	
	canals, ponds, etc. within 1 km (radius) so as to	
	assess the impacts on the nearby waterbodies	
	due to mining activity. Based on actual	
	monitored data, it may clearly be shown whether working will intersect groundwater.	
	5 5	
	Necessary data and documentation in this regard may be provided, covering the entire	
	mine lease period.	
66.	To furnish disaster management plan and	Disaster management plan and
00.	disaster mitigation measures in regard to all	mitigation measures has been
	aspects to avoid/reduce vulnerability to hazards	incorporated in the Chapter 7 of the
	& to cope with disaster/untoward accidents in	Draft EIA report.
	& around the proposed mine lease area due to	
	the proposed method of mining activity & its	
	related activities covering the entire mine lease	
	period as per precise area communication order	
	issued.	
	the proposed method of mining activity & its related activities covering the entire mine lease period as per precise area communication order	

67.	To furnish risk assessment and management plan including anticipated vulnerabilities during operational and post operational phases of mining.	Risk Assessment and management plan and mitigation measures has been incorporated in the Chapter 7 of the Draft EIA report.
68.	Detailed Mine Closure Plan covering the entire mine lease period as per precise area communication order issued.	Noted. Mine Closure Plan has been submitted in the Annexure 5 of the Draft EIA report.
69.	Detailed Environment Management Plan along with adaptation, mitigation & remedial strategies covering the entire mine lease period as per precise area communication order issued.	Environmental Management Plan details has been incorporated in the Chapter 10 of the Draft EIA report.

# **ANNEXURE-II**

# **PRECISE AREA COMMUNICATION LETTER**

5.a mai 214/2019/authuù

மாவட்ட ஆட்சியர் துறையிலில் (புளியிலல் மற்றும் கால் திறை) கிருஷ்ணகிரி மாவி நிர கிருஷ்ணகிரி நாள் 13.06.2019.

#### and a second second

பொருள்:

களியங்களும் குவரிகளும் - சிறுகளியம் - சாதாரண கற்கி கிருஷ்ணகிரி மாவட்டம் – ஒருர் வட்டம் – பஞ்சாட்சிபுரம் கிராமம் ஆரசு புல எனர் 755 (பகுதி) ல் 2.00.0 கெ.றக்டேர் பரப்பளவில் அரசு நிலத்தில் ஆனவத்துள்ள சாதாரண கற்குவாரிக்கு டொடைரடன் Banamites and thendrough and the second states and the second states and நடத்தப்பட்டது \_\_\_ பொது ஏலத்தில் அதிக தொயக கேளிய திரு enero, end a gefleg g./Car questionity. 465804 statut 2/159 stat. செட்டிப்பள்ளி digman, 632. तता त्युद्धे आये वर्ती -"Dinfered, Casef month & Cant. 101. ma Lik. (ALB: many a, p. ) intran a th ពារព័ររណ៍ក្នុងត្រ OFFICE AND ADDRESS OF கற்குவாரி குக்குகை aupmiestelle தொடர்பாக அங்கீகரிக்கப்பட்ட கரங்கத்திட்டம், தமிழ்தாடு மாநில கற்ற்ச சூழல் பாதிப்பு மதிப்பிட்டு ஆணையத்தியர் தடைலிண்ணன் சான்று யற்றும் தமிழ்நாடு மாக கட்டுப்பாட்டு வாரிய இசைவு ஆகியவற்றை பெற்று வறங்க கோகுதல் - தொடர்பாக,

Langement

- கிருஷ்ணகிரி மாவட்ட அரசிதழ் சிறப்பு வெளியீடு எண்.07 நாள்21.02.2019.
- 02.03.2019 அன்று தினாவனி தாளிதுதல் வெளிலிடம்பட்ட பத்திரிக்கை வெய்தி
- திரு எஸ். எம் உறரிஷ் து/பெ. மூனிராஜ், கதவு எண் 2/159 எச். செட்டிப்பள்ளி கிராபல், ஜே. காருப்பள்ளி அஞ்சல், தேன்கனில்னோட்டை வட்டம், கிருஷ்ணகிரி மாவட்டம், என்பவரது டெண்டர் விண்ணப்ப நான் 08:03:2019.

கிருஷ்ணகிரி மாவட்டம் ஒரூர் வட்டம் பஞ்சாட்சியும் கிராயம் அரசு புய எவர் 755 (பகுதி) ல் 2.00.0 டெறக்டேர் பரப்பாயில் அமைத்துள்ள வதாரவா கந்குவாரிக்கு பத்து ஆண்டுலளுக்கு குவாரி குத்தகை வழக்குவது தொடர்பாக 08.03.2019 அன்று நடைபெற்ற பொது ஏலத்தில் திரு எல். எப். உறரிஷ் த./பெ. முனிராஜ், எதவு எனர் 2/159 எல். செட்டிப்பள்ளி கிராமம், ஜே. காருப்பள்ளி ஆஞ்சல், தேன்கனிக்கோட்டை வட்டப், கிருஷ்ணகிரி மாவட்டம், என்பவர் அரசு திர்ணயம் செய்த குறைத்தபட்ச குத்தகை தொகையை விட அதிக தொகையான ரு 1,50,00,000/- (ரூமாப் ஒரு கோடியே ஜம்பது வட்சம் மட்டும்) ஐ பொது ஏலத்தில் கேரியதால் அவருக்கு தமிழ்தாடு சிறுகளிய ஏறுகை விதிகள் 1959ன் விதி 8 (5) (b) ன்படி அவருக்கு கீழ்க்களிட நிடித்தனைகளுடன் குவாரி குற்தகை வதங்க உத்தேசிக்கப்பட்டுள்ளது.

(i) குவாரி குத்தகை வழங்க உத்தேசிக்கப்பட்டுள்ள குவாரிக்கு அருகிறுள்ள பட்டா

நிலங்களுக்கு 7.5 மீட்டர் பாதுகாப்பு இடைவெளியும், அரசு நிலைகளுக்கு 10 மீட்டர் பாதுகாப்பு இடைவெளியும் விட்டு குவாரிப்பணி செய்ய மேண்டும்.

8235.19.9

(ii) அருகிலுள்ள கிராம சாலைகளுக்கு 10 மீட்டர் மாதுகாப்பு இடைவெளியும், இதர

தெடுஞ்சாமைகளுக்கு 50 பாதுகாப்பு இடைவெளியும் விட்டு குவாரிப்பணி செய்யவேண்டும்.

2. எனவே கிருஷ்ணகிரி மாவட்டம் ஒருர் வட்டம், பஞ்சாட்சிபுரம் கிராமம் புல எனர் 755 (பகுதி) ல் 200.0 கே.றக்டேர் பரப்பளவில் புல வரைபடத்தில் குறிப்பிட்டுள்ள பகுதியில் குவளி சூத்தகை ஒப்பத்த ஆவனம் நிறைவேற்றும் நாளிலிருந்து பத்து ஆண்டுகளுக்கு சாதாரண கற்கன் வெட்டியெடுக்க குவளி குத்தகை வழல்குதல் தொடர்பாக தமிழ்நாடு சிறுகளிய சலுகை விதிகள் 1959ள் விதி 41 பற்றும் 42ன் ஆகியவற்றில் கண்டுள்ள காவரையறைக்குள் அங்கீகரில்கப்பட்டட சுரங்கத்திட்டப், தமிழ்நாடு கற்றுச் சூழல் பாதிப்பு மதிப்பீட்டு ஆணையத்தின் இசைவு மற்றும் தமிழ்நாடு மாகக்கட்டுப்பாட்டு வாரியத்தின் இசைவு ஆகியவற்றை சமர்ப்பிக்க வேண்டும் என திரு.எஸ்.எம் உறரிஷ் எஸ்பவருக்கு தெரிவிக்கப்படுகிறது.

 உரிய காலத்தில் மேற்கண்ட ஆவணங்களை சயர்பிக்க தயுறினால் விதிகளின்படி உரிய நடயடிக்கை எடுக்கப்படும் எனவும், தெரிவிக்கப்படுகிறது.

4. வேற்கூறிய ஆணைங்களை சயர்ப்பித்த பின்பு குவளி குத்தகை வழங்கப்பட்டு குவளி குத்தகை ஒப்பந்த ஆவலை நிறைவேற்றிய பின்பே மேற்கண்ட புலத்தில் குவளிப்பணிகளை தொடங்கவேண்டும். தவறினால் தமிழ்தாடு சிறுகளிமச் சலுகை விதிகள் 1959ன் விதி36 (,துன்படி உரிய நடவடிக்கை எடுக்கப்படும் எனவும் தெரிவிக்கப்படுகிறது.

AL Sauma Kur

algoanneld

1. Canu

Demonstreit : rion ertenden ip

/a\_softence (Seale/

டும்/எம்.பிரமாகர், மாலட்ட ஆட்சியர், கிருஷ்ணகில்,

QUIDIER

திரு எஸ். ஸ். உற்றிஷ் த/பெ. முனிராஜ், கதவு எண் 2/159 எச். செட்டிப்பள்ளி கிராமம், ஜே. காருப்பள்ளி ஆஞ்சல், தேன்கணிக்கோட்டை கட்டம், கிருஷ்ணாகிரி யாலட்டம்,

DHANASEKAR, MILLIGAN ROP/MAS/225/2011/A

S.M. Harrid

# ANNEXURE-III MINING PLAN APPROVAL LETTER

From

Thiru.L.Suresh,M.Sc., Assistant Director (Addl.Charge), Dept. of Geology and Mining, Collectorate, Krishnagiri. To

Thiru.S.M.Harish, S/o.Muniraj, No.2/159, H.Settipalli-Vill, J.Karupalli-Po, Denkanikottai-Taluk, Krishnagiri District

Rc.No.214/2019/Mines

dated: 11.11.2019

Sir,

Sub: Mines and Minerals - Krishnagiri District - Hosur Taluk, Panchaksipuram village - S.F.No.755(Part) - Over an extent of 2.00.0 Hects of Government Poramboke lands - Quarry Lease for Rough Stone Application preferred by Thiru.S.M.Harish, S/o. Muniraj, No.2/159, H.Settipalli-Vill, J.Karupalli-Po, Denkanikottai-Taluk, Krishnagiri District -Draft Mining Plan submitted - Approved - reg.

Ref:

- Thiru.S.M.Harish, S/o. Muniraj, No.2/159, H.Settipalli Village, J.Karupalli Post, Denkanikottai Taluk, Krishnagiri District Dt: 08.03.2019.
- The District Collector Krishnagiri Roc.No.214/2019/ Mines dated 13.06.2019.
- Draft Mining plan submitted by Thiru.S.M.Harish, S/o.Muniraj, No.2/159, H.Settipalli-Vill, J.Karupalli-Po, Denkanikottai-Taluk, Krishnagiri Dt, Dated. 12.10.2019.

Kind attention is invited to the reference cited,

2. Thiru.S.M.Harish,S/o.Muniraj, No.2/159, H.Settipalli-Vill, J.Karupalli-Po, Denkanikottai-Taluk, Krishnagiri District has been issued precise area over an extent of 2.00.0 Hects. of Government Poramboke land in S.F.No.755(Part), in Panchaksipuram village, Hosur Taluk, Krishangiri District for the proposed grant of rough stone quarry lease for a period of 10 years under tender cum auction system under the provisions of Rule 8(1) of Tamil Nadu Minor Mineral Concession Rules, 1959 and he has been directed to submit approved mining plan and Environment Clearance vide the reference 2<sup>nd</sup> cited.

3. In this regard, Thiru.S.M.Harish,S/o.Muniraj, had submitted 03 copies of draft Mining Plan vide the reference 3rd cited for approval for the said quarry lease.

4. The draft Mining Plan submitted by Thiru.S.M.Harish S/o.Muniraj has been scrutinized as per the guide lines/ Instructions issued by the Commissioner of Geology and Mining, Chennai-32. The mining plan is prepared in accordance with the guidelines / instructions issued and tallies with the field conditions. The special conditions imposed in the precise area letter had been incorporated in the Mining Plan.

5. Hence, as per the guidelines/instructions issued by the Commissioner of Geology and Mining, Chennai, the said mining plan is hereby approved subject to the following conditions.

i). That the mining plan is approved without prejudice to any other law applicable to the quarry lease from time to time whether such laws are made by the Central Government, State Government or any other authority.

ii) This approval of the mining plan does not in any way imply the approval of the Government in terms of any other provisions of Mines and Minerals Development and Regulation) Act 1957, or any other connected laws including Forest (Conservation) Act 1957, or any other connected Laws industry Forest (Conservation) Act 1980, Forest Conservation Rules 1981 Environment protection Act 1980, Indian Explosive Act 1884 (Central Act IV of 1884) and the rules made there under, Minor Mineral Conservation and Development Rules, and The Tamil Nadu Minor Mineral Concession rules, 1959.

iii) That the mining plan is approved without prejudice to any other order or directions from any court of competent jurisdiction.

iv) All the conditions mentioned in the precise area letter should be followed during quarry operation as per rules.

v) The applicant should get prior Environmental clearance from the appropriate authority and should submit it to the District Collector, Krishnagiri.

> Assistant Director (Adull Charge) Geology & Mining Depty Krishtingit

Copy submitted to : 1. The Chairman, State Level Environment Impact Assessment Authority, Saidapet, Chennai.

2. The Director of Geology and Mining, Guindy, Chennai -32.

# ANNEXURE-IV 500M Radius letter

From Thiru L.Suresh, M.Sc., Assistant Director (Addl.Charge), Dept of Geology and Mining, Collectorae, Krishnagiri.

To Thiru.S.M.Harish, S/o.Muniraj, D.No.2/159, H- Settipalli Village, J.Karupalli Post, Denkanikottai Taluk, Krishnagiri District.

#### Roc.No.214/2019 /Mines Dated: 11.11.2019.

Sir,

- Sub: Mines and Minerals Krishnagiri District Rough Stone Krishnagiri District – Hosur Taluk – Panchakshipuram Village – Government land S.F.No.755 (Part) – Over an extent of 2.00.0 Hect – Rough Stone quarry lease granted to Thiru.S.M.Harish S/o. Muniraj, Krishnagiri - Details of quarries situated within S00 mts radial distance – Requested by the applicant – Details furnished - reg.
- Ref: 1. The District Collector Krishnagiri Memorandum Roc.214/ 2019/Mines dated: 13.06.2019.
  - Thiru.S.M.Harish, S/o. Muniraj, D.No.2/159, H- Settipalli Village, J.Karupalli Post, Denkanikottai Taluk, Krishnagiri District dated :12.10.2019.

Kind attention to the references cited above.

2. Thiru.S.M.Harish, S/o. Muniraj, D.No.2/159, H- Settipalli Village, J.Karupalli Post, Denkanikottai Taluk, Krishnagiri District has been issued precise area over an extent of 2.00.0 Hects of Government Poramboke land in S.F.No.755(Part) in Panchakshipuram Village, Hosur Taluk, Krishangiri District for the proposed grant of Rough Stone for a period of 10 year under the provisions of Rule 8(1) of Tamil Nadu Minor Mineral Concession Rules, 1959 and he has been directed to submit approved mining plan and Environment Clearance vide the reference 1<sup>#</sup> cited.

3. The applicant vide letter dated: 12.10.2019 had requested to issue the details of the quarries situated within the radial distance of 500 mts from the subject quarry to furnish the same to SEIAA for getting Environmental Clearance.  Accordingly the details of quarries situated within 500 mts radial distance from the subject quarry is furnished as follow:

#### Details of Existing quarries.

-

\*

.

÷.

S1 N	Name of the leasee	Village & Taluk	Mineral	S.F No.	Extent in Het	GO No.8s Date	Lease period.
1	TvI.M.M.Blue Metala, No.1, RTO, Building, mathigiri Four Road, Hosur 635110, Krishnagiri	Hosur Taluk – Panchakshipura m Village	Rough Stone	755 (Part-2)	4.80.0	Roc. 96/ 2016/Mines dated: 17.05.2016	22.08.2016 to 21.08.2026.

#### II. Details of abandoned/Old quarries.

SI, No.	Name of the lessee	Village	S.F No.	Extent in Het	GO No.& Date	Lease period.
Nil	Nil	Nil	Nil	Nil	Nil	Nil

#### **Details of Proposed quarries**

SL No.	Name of the lessee	Village & Taluk	S.F No.	Extent in Hect	GO No.å Date	Lease period.
1	Thiru. S.M.Hariah, S/o.Muniraj, D.No.2/159, H- Settipalli Village, J.Karupalli Post, Denkanikottai Tahak, Krishnagiri District.	Hosur Tahik – Panchakahipuram Village	8.F.No. 755 (Part)	Eat: 2.00.0	Roc. 214/ 2019/Mines dated: 13:06:2019.	Precine aren given Instant Proposal

#### Details of other Proposed/applied quarries

No.	Name of the lessee	Village & Taluk	S.F No.	Extent in Hect	GO Date	No.ðs	Lease period
Nii	Nil	Nil	Nii	Nil	nil		

Assistant Director (Addl.Charge, Dept of Geology and Mining, Krishmagiri,

#### Copy to :

The Chairman,

Tamil Nadu State Environment Impact Assessment Authority, 3<sup>rd</sup> Floor, Panakal Maligai, No. 1 Jeenes Road, Saidapet, Chennai -15.

# **ANNEXURE-V**

# MINING PLAN REPORT & PLATES

# MINING PLA

5

1

5

0.8

GRANT OF ROUGH STONE QUARRY LEASE IN

Buisdan angu

1 1104 2019

all and a sport of

AGUMERAN

GOVERNMENT PORAMBOKE LAND

TOTAL LEASE GRANTED PERIOD 10 YEARS

#### PROPOSED PERIOD OF MINING 5 YEARS

(Prepared Under Rule 8(6)(b) Tamil Nadu Minor Mineral Concession Rules, 1959 & As Per Amendment Under Rule 41 & 42)

#### LOCATION OF THE APPLIED AREA

EXTENT	ii.	2.00.0HA
S.F.No	3	755(PART)
VILLAGE	÷,	PANCHAKSHIPURAM
TALUK	â	HOSUR
DISTRICT	ð.	KRISHNAGIRI
STATE		TAMIL NADU

#### APPLICANT .

THIRU. S.M. HARISH,

#### S/o. MUNIRAJ,

D. No.2/159, H SETTIPALLI VILLAGE.

J. KARUPALLI POST,

DENKANIKOTTAI TALUK,

KRISHNAGIRI DISTRICT-635 113.

#### PREPARED BY

S.DHANASEKAR, M.Sc.,

RQP/MAS/225/2011/A

5/3, KULLAPPAN STREET,

OPP, INDIAN BANK LINE,

OMALUR TALUK - 635 455

SALEM DISTRICT.

Email: anothana@vahou.co.in OUL: 98946-28970 & 75733-74202.

5.4.4000

# CONTENTS

0

÷.

U)

12

2

10

2

X



SI. No.	Description	Page No.
1.0	Introduction	8
2.0	Executive Summary	10
3.0	General Information	11
4.0	Location	- 11
5.0	Geology and Mineral Reserves	12
6.0	Mining	16
7.0	Blasting	19
8.0	Mine Drainage	22
9.0	Other Permanent Structures	22
10.0	Employment Potentials & Welfare Measures	23
11.0	Environment Management Plan	25
12.0	Mine Closure Plan	28
13.0	Any Other Details Intend to furnish by the Applicant	29

Assent 4.2



## ANNEXURES

SI. No.	Description	Annexure No.
L	Precise Area Communication letter	I
2.	Copy of Krishnagiri District Gazette	п
3.	Copy of DFO Clearance letter	m
4.	Copy of FMB	IV
s.	Copy of Combined Sketch	v
б	Copy of 'A' Register	VI
7_	Copy of Applicant ID Proof	VII
8.	Copy of RQP Certificate	VIII
9.	Copy of Applied Area Photos	IX

Bacor. 11.2

2

### LIST OF PLATES

SL No.	Description	Plate No.	Scale Scale
1	Location Plan	1	Not To Scale
2	Route Map	IA	Not To Scale
3.	Topo Sheet Map	IB	1:50,000
4,	Satellite Imaginary Map	IC	1:5000
\$	Mine Lease Plan	п	1:1000
6.	Surface & Geological Plan	III	1:1000
7.	Geological Sections	III-A	1:1000
8.	Year Wise Development And Production Plan	IV	1:1000
9.	Year Wise Development And Production Sections	IV- A	1:1000
10,	Mine Layout, Land use Pattern And Afforestation Plan	v	1:1000
$11_{\pm}$	Environment Plan	VI	1:5000
12	Conceptual/Final Mine Closure Plan	VII	1:1000
13.	Conceptual/Final Mine Closure Sections	VII-A	1:1000
140	Progressive Mine Closure Plan	VIII	1:1000

Burner H. E

3

Buildat age

1 404 5019

20

S.M. HARISH, S/o. MUNIRAJ, D. No.2/159H, CHETTIPALLI VILLAGE, J. KARUPALLI POST, DENKANIKOTTAI TALUK, KRISHNAGIRI DISTRICT - 635 113.

000 I NON S 8 61000000 and and a state of the loss

#### CONSENT LETTER FROM THE APPLICANT

I hereby give my consent for preparing the Mining Plan in respect of Rough Stone quarry over an extent of 2.00.0 Hectares of Government Poramboke Land in S.F.No. 755(Part) of Panchakshipuram Village, Hosur Taluk, Krishnagiri District, Tamil Nadu State has been prepared by Shri. S. Dhanasekar, M.Sc.,Regn.No. ROP/MAS/225/2011/A.

I request the Deputy Director, Department of Geology and Mining, KRISHNAGIRI District to make further correspondence regarding the Mining Plan with the said Recognized Qualified Person on this following address.

S.DHANASEKAR, M.Sc.,

RQP/MAS/225/2011/A

8/3, Kullappan Street, Opposite Indian bank Line,

Omalur Taluk - 636455 Salem District.

omen montes.

E-Mail: geodhana@yahoo.co.in

Cell: 98946-28970

1 hereby undertake that all modifications so made in the Mining Plan by the Recognized Qualified Person may be deemed to have been made with my knowledge and consent and shall be acceptable to me and binding on me in all respects.

(S.M. HARISH)

Place: KRISHNAGIRI

Date:

S.M. HARISH, S/6. MUNIRAJ, D. No.2/159H, CHETTIPALLI VILLAGE, J. KARUPALLI POST, DENKANIKOTTAI TALUK, KRISHNAGIRI DISTRICT - 635 113.

1 1 804 2019 60 mar on Wands commits S Luiser.

5

#### DECLARATION

I hereby declare that the Mining Plan in respect of Rough Stone quarry over an extent 2.00.0Hectares of Government Poramboke Land in S.F.No. 755(Part) of Panchakshipuram Village, Hosur Taluk, Krishnagiri District and Tamil Nadu State has been prepared with my consultation and I have understood the contents and agree to implement the same in accordance with the Mining Laws.

KENLASSA V

(S.M. HARISH) Signature of the Applicant

Place: KRISHNAGIRI

Date:

# KRK MEMORIAL MINING SERVICES

CERTIFICATE

**S.DHANASEKAR** 

Carterial Provider

This is to certify that, the provisions of Minor Minerals Conservation and Development Rules, 2010 (MMCDR) have been observed in the Mining Plan for the grant of Rough Stone quarry lease over an extent of 2.00.0Hectares of Government Poramboke Land in S.F.No. 755(Part) of Panchakshipuram Village, Hosur Taluk, Krishnagiri District, Tamil Nadu State obtained by Thiru, S.M. HARISH for Applied quarry lease.

Wherever specific permission / exemptions / relaxations or approvals are required, the applicant will approach the concerned authorities of State and Central Governments for granting such permissions etc.

Certified

Signature of Recognized Qualified Person. S. DHANASEKAR, Mac. 680 ROP/MAS/225/2011/A

Pince: SALEM

Date:

S.M. Acast'

No. 5/10-78

the second second

1 804 5013

ugani umu

C. B. CALLER D.M.

(C) Off

GST: 33ALIPD6733A120

86680 20217

11"41'29.45" N 3"07"13.58" E © 98946 28970 73733 74702

krkmemorialminingservices sigmail.com geodhana yahoo.co.in 213 Branch 8/3, Kullappan Street. Opp. Indian Bank Line, Omalur, Salem - 636 455.

(9)



# KRK MEMORIAL MINING SERVICES

### CERTIFICATE

**5.DHANASEKAR** 

Sarmet Georget /

This is to certify that during preparation of Mining Plan for Rough Stone quarry over an extent of 2,00.0Hectares of Government Poramboke Land in S.F.No. 755(Part) of Panchakshipuram Village, Hosur Taluk, Krishnagiri District, Tamil Nadu State for Thiru. S.M. HARISH covers all the provisions of Mines Act, Rules, and Regulations etc made there under and whenever specific permission are required, the applicant will approach the Director General of Mines Safety, Chennai. The standards prescribed by DGMS in respect of Mines Health will be strictly implemented.

Certified

Signature of Recognized Qualified Person. S.DHANASEKAR, wild uten RQP/MAS/225/2011/A

Place: SALEM Date:

No.5/30-70. Avual Na

1 NOV 2019

Datamen

and an analysis

(C) 0H-

GST: 33ALIPD6733A1Z0

86680 20217

3

11'41'29.45" N 3'07'13.58" E 98946 28970 73733 74702 krkmemorialminingservices gmail.com geodhana@yahoo.co.in Branch 8/3, Kullappan Street. Opp. Indian Bank Line, Omalur, Salem - 636 455.

0

## MINING PLAN FOR MINOR MINERALS ROUGH STONE QUARRY

TOTAL LEASE GRANTED PERIOD 10 YEARS PROPOSED PERIOD OF MINING 5 YEARS

# nonmen Over an extent of 2.00.0Hectares of Government Poramboke Land in S.F.No. 755(Part of Panchakshipuram Village, Hosur Taluk, Krishnagiri District, Tamilnadu State.

(Prepared Under Rule 8(6)(b) Tamil Nadu Minor Mineral Concession Rules, 1959 & As Per Amendment Under Rule 41 & 42)

#### 1.0 INTRODUCTION AND EXECUTIVE SUMMARY:

- 1. Thiru. S.M. HARISH, S/o. Muniraj, residing at D.No.2/159, H Settipalli village, J.Karupalli Post, Denkanikottai Taluk, Krishnagiri District - 635 113 has applied for the grant of quarry lease to quarry Rough Stone over an extent of 2.00.0Hectares of Government Poramboke Land in S.F.No. 755(Part) of Panchakshipuram Village, Hosur Taluk, Krishnagiri District of Tamil Nadu State for a period of Ten Years.
- 2. The Applicant has been the Successful HIGHEST BIDDER for an Amount Rs.1,50,00,000/- in a tender cum public action conducted by the Government of Tamilnadu and Precise area had been given for the proposed grant of Rough Stone quarry lease to THIRU, S.M. HARISH over an extent of 2.00.0 hectares in Government Poramboke land in S.F.No. 755(Part) of Panchakshipuram Village, Hosur Taluk, Krishnagiri District of Tamil Nadu State for a period of Ten Years Vide Letter Rc. No. 214/2019/Mines dated 13.06.2019 and directed to submit the approved Mining Plan and Environmental Clearance certificate from the State Environment Impact Assessment Authority (SEIAA) for the grant of quarry lease for the applied area.
- 3. Accordingly, Mining Plan is prepared under Rule 8(6)(b) Tamil Nadu Minor Mineral Concession Rules, 1959 & As per Amendment under Rule 41 & 42 by incorporating the conditions imposed in the precise area communication letter and by incorporating all the details proposed in the letter to obtain environment clearance from State Environment Impact Assessment Authority.
- In the above circumstances Thiru, S.M. HARISH is here by preparing the Mining Plan for approval and subsequent submission of Form-I and pre Feasibility report to obtain environmental clearance from the SEIAA of Tamil Nadu.
- 5. This Mining Plan is prepared for the applied Rough Stone Quarry for the period of Five years by considering the TNMMCR 1959 and as per the EIA Notification 2006 and subsequent amendments and judgements.

Q. WALLOS

S.DHANASEKAB.us.phi RCIP/MAS/225/2011/A

Bubbani espano

1 1 NOV 2019

- 6. The Geological Reserves is estimated as 1003534M<sup>2</sup> and Minoable Reserves in Statemented as 581987M<sup>2</sup> and recoverable reserves is estimated as 552891M<sup>2</sup> of Rough Stone after pleaving necessary safety distance from the lease boundary as indicated in the previou area communication letter and relevant mining laws in force.
- The proposed production scheduled for the five years about 509227MP of Rough Stone Proposed average annual production of Rough stone 101845M<sup>2</sup>.
- 8. Environmental parameters,
  - There is no interstate boundary around 10Kms radius.
  - There is no wild life animal sanctuary within 10Kms radius form the project site area under the Wildlife (Protection) Act, 1972. Therefore the project seeks clearance only from State Environmental Impact Assessment Authority (SEIAA), under B2 Category.
- 9. Environmental measures to be adopted shall be,
  - i) Dust Control at source while drilling and Proposed Control Blasting,
  - ii) Dust suppression at loading point and transport haul roads,
  - iii) Noise Control in Proposed Control Blasting, control of fly rock missiles and vibration by doing peak particle velocity within standard as prescribed by the DGMS and MoEF.
  - iv) Unnecessary land degradation should be avoided or damaged land should be reclaimed or rehabilitated.
  - v) Avoid uneven rat hole mining and follow scientific and systematic mining by safe bench system of open cast mining.
  - vi) Mining near major fracture zones if any should be avoided to control ground water fluctuation in the adjacent agricultural lands.
  - vii) Emission test of vehicles should be in stack to maintain minimum emission level of flue gases.
  - viii) Noise level should not exceed 80db and the vehicles should use only permitted Air Horn while on road near residential areas.
  - ix) Safety zones as prescribed by the Department of Geology and Mining from adjacent infrastructures should be strictly adhered to.
  - x) And any other conditions as stipulated by the concerned authorities should be followed to protect the environment.

5-1-4-0000

¥.,	Name of the Village		Panchakshipuram
b.	Name of the Panchayat / Union	20	Masinaickenpalli / Hosur
¢,	The proposed total Mineable Reserves	14	581987M <sup>3</sup> * 646 <sup>44</sup> million unitspit all
đ.	The proposed quantity of reserves (level of production) for Five Years to be mined is (Recoverable reserves)	\$1) 	509227M <sup>2</sup> (Total Depth of 50m)
c.	Total extent of the area	÷.	2.00.0Ha
f.	Proposed Period of mining	1	Five years
g.	Proposed Depth of mining	4.1 9	50m (Top Soil 1m + Rough stone 49m). (Above Surface Ground Level is 9m and Below Surface Ground Level is 41m.)
h.	Existing Pit Dimension		805 sq.m x 12.0m(D)
i.	Average production per year		101845M <sup>2</sup>
ŀ	Method of mining / level of mechanization	1940	Opencast, Semi-mechanized Mining with a bench height of 7m and bench width of 5m is proposed.
k.	Types of Machineries used in the quarry	1	<ul><li>i) Compressor with jack hammer.</li><li>ii) Excavator of 0.90Cbm bucket Capacity.</li></ul>
1,	Cost of the Project a. Fixed Cost b. Operational Cost c. EMP Cost	(44) 10 (46)	N
m.	The area applied for lease is bounded by four corners and the coordinates are	3	Toposheet No. 57-H/14
	Latitude	:	12° 35' 17.41"N to 12° 35' 14.55"N
	Longitude	Ŧ	77° 47' 45.28"E to 77° 47' 40.35"E
	North East	2	12º 35' 17.41" N 77º 47' 45.28"E
	South East		12º 35' 13.40" N 77º 47' 45.78"E
	North West	÷	12° 35' 09.87" N 77" 47' 43.14"E
	South West	4	12º 35' 09.87" N 77º 47' 43.14"E

3.1	8.	Name of the Applicant	4	Thiru.S.M. HARBY
	ь.	Address of the Applicant with phone No and e-mail id if any	64	D.No.2/159, Helefinalli Village, 2019 J.Karupalli Postas Denkanikottai taluk, 634 an 64 Krishmagiri District, 655 (F3)
	C	Status of the Applicant	÷	Individual
3.2	a.	Mineral Which the applicant intends to mine	.:	Rough Stone
	b.	Precise area communication letter No.	27	Rc. No. 214/2019/MINES dated 13.06.2019
	C.,	Period of permission	17	5 Years
	d,	Name and Address of the RQP preparing. Mining Plan		S.Dhanasekar, M.Sc., RQP/MAS/225/2011/A 8/3, Kullappan Street, Opposite Indian bank Line, Omalur Taluk -636455, Salem District. Email: geodhana@yahoo.co.in
	C.	RQP Regn. No.	- 4 4	RQP/MAS/225/2011/A Valid up to 12.01.2021.

# 4.0 LOCATION:

# a. Details of the Area:

	State	District	trict Panchat/		Panchat / Union Taluk		Village	S.F.No.	Extent in Ha.
Ta	milnadu	Krishnagiri	Masinaickenpalli / Hosur		Hosur	Panchakshipuram	755(Part)	2.00.0	
				TOTAL	V=			2.00.0Ha.	
b.	1. Stimut	ication of the ari / porambo		F1 6.27		ernment Poramboke on/cultivation.	Land, whi	ich is not fi	

d,	Toposheet No. with Latitude and Longitude	14 (m) 34	Toposheet No. 57 - H/14 12° 35' 17.41"N to 12° 35' 14.552N 77° 47' 45.28"E to 77° 47' 40.35"E
e,	Existence of Public Road / Railway line if any nearby the area and approximate distance	0	Krishnagiri - Denkanikottai - 6.0 km Denkanikottai - Panchakshipuram Quarry site is located in Eastern side at a distance of 2.0 kms from Panchakshipuram.

# PART - A

## 5.0 GEOLOGY AND MINERAL RESERVES:

5.1	a,	Topography:		
		1. The area applied for	or e	juarry lease is undulated terrain area sloping towards Easter
		covered with Rough	S	tone which does not sustain any type of vegetation. The
		altitude of the area is	87	7m above MSL.
		2. No major river is fe	our	id nearby the lease area.
		3. Water table is not	ice	d at a depth of 65m from the below surface in the adjacen
	1	open wells and bore v	vel	Is of the area.
		4. Temperature of th	ie i	area is reported to be 18ºC to a maximum of 38ºC during
		summer.		
		5. Rainfall of this are	a is	about 800mm to 900 mm during the monsoons in a year.
_	b.	Infrastructures		
		nearby the applied		
		Lease area.		
		1. Post Office	8	Kelamangalam – 6.0 Kms
		2. Police Station	10 11	Kelamangalam – 6.0 Kms
		3. G.H	1.1	Denkanikottai -6.7 Kms
		4. Fire service	-	Hosur – 15.0 Kms
		5. Railway Station		Kelamangalam – 6.0 Kms
		6. School		Mallasandram - 3.0 Kms
		7. Airport	÷.	Bangalore - 50.0 Kms
		8. Seaport	3	Chennai - 280.0 Kms

Buchert 42

12

100

c. Regional Geology :	metamorphic rocks of per rocks are extensively wear valley fills and alluvin formations found in the Gneisses, Granites, Charr gneisses, The younger for pegmatite. The generalized	is underlined by the enderinge of ninsular gneissic complex. These thered and overbins by the seteric am at places, the geological District are Archateau rocks. Like cockite basic granufites and call ormations are Quartz veins and ed stratigraphic succession of the within this District is as follows. Rock Formation Soil, Alluvium
	2. Archaean	Granites, basic granulites, Peninsular Gneiss, Calc Gneiss and Charnockites
d. Geology of the Lease Area	crystalline metamo 2. The rock type n Granite Gneiss w Feldspar with son Granite Gneiss is p grade metamorphic 3. The general trend towards SE80 <sup>6</sup> .	oticed in the area for lease is which contains mostly Quartz and ne ferromagnesian minerals. The part of peninsular Gneisses, a high
	Age 1. Recent to Sub	Rock Formation Soil, Alluvium
	2. Archaean 3. Archaean	Charnockites Peninsular Gneiss, and Calc Gneiss
2 Details of Exploration	exploration is needed. H	s seen from the Surface itself, no owever, the area was personally t who prepared the Mining Plan.
already carried out if any		

Baildoni annun

3010

## GEOLOGICAL RESERVES:

#### Top Soil:

b,

The Thickness of Top soil in this area is 1.0m and the total voluthe oftdos ill\_bc 19374m<sup>3</sup>. Gelf allacia V

### Rough Stone :

1003534m<sup>3</sup> The Geological Reserve is estimated as respectively. The Geological reserve of Rough stone and Top soil is calculated upto a depth of 57m(Im top soil + 56m Rough Stone). Surface Ground Level Above is 9m and Surface Ground Level Below is 48m.

Section	Bench	(m)	W (m)	D (m)	Volume In M3	Reserves in m3 @ 95%	Mine waste in m3 @ 5%	Top Soi in m3
	1	70	157	1				10990
	11	70	96	3	20160	19152	1008	
	000	70	157	7	76930	73084	3846	
	IV	70	157	7	76930	73084	3846	
XY-AB	V.	70	157	7	76930	73084	3846	
	VI	70	157	7	76930	73084	3846	
	VII	70	157	7	76930	73084	3846	
	VIII	70	157	7	76930	73084	3846	
	IX	70	157	7	76930	73084	3846	
	TO	TAL			558670	530740	27930	10990
	1.1	64	131	1				8384
	0	64	76	7	34048	32346	1702	
	111	54	131	7	58688	55754	2934	
	IV	64	131	7	58688	55754	2934	
XY-CD	V.	64	131	7	58688	55754	2934	
	VI	64	131	7	58688	55754	2934	
	VII	64	131	7	58688	55754	2934	
	VIII	64	131	7	58688	55754	2934	
	IX	64	131	7	58688	55754	2934	
	TC	TAL			444864	422624	22240	8384
	GRAN	DTOT	AL		1003534	953364	50170	19374

5.11,2000

Į4

MINEABLE RESERVES:

The Mineable reserves are calculated by deducting 10 mr safety distribute to the Government Poramboke Land & Bench Loss.

Top Soil: The Thickness of Top soil in this area is 1.0m and the total volume of topsoil will be 19374m<sup>3</sup>.

#### **Rough Stone** :

¢.,

The mineable reserves and the recoverable reserves are 581987m<sup>3</sup> and 552891m<sup>3</sup> respectively. The Mineable reserve of Rough stone and Top soil is calculated upto a depth of 57m(1m top soil + 56m Rough Stone). Surface Ground Level Above is 9m and Surface Ground Level Below is 48m.

	_		11	MINE	ABLE RES	ERVES		
Section	Bench	L (m)	W (m)	D (m)	Volume In M3	Recoverable Reserves in m3 (i):95%	Mine waste in m3 (#) 5%	Top Soil in m3
	1	70	157	11				10990
	11	70	96	3	20160	19152	1008	
	111	70	137	2	67130	63774	3356	10
	IV	70	127	7	62230	59119	3111	
XY- AB	V	70	117	7	57330	54464	2866	
	VI	70	107	7	52430	49809	2621	
	VII	.70	97	7	47530	45154	2376	
	УШ	70	87	7	42630	40499	2131	
	IX	70	77	T	37730	35844	1886	
	TO	TAL		-	387170	367815	19355	10990
	1	64	131	1				8384
	11	64	76	.7	34048	32346	1702	
	m	54	109	7	41202	39142	2060	
1000	IV	49	- 99	7	33957	32259	1698	0
CD XY-	V	44	89	7	27412	26041	1371	
co	VI	39	79	9	21567	20489	1078	
	VII	34	69	7	16422	15601	821	
	VIII	29	59	7	11977	11378	599	
	IX	24	49	7	8232	7820	412	
	TO	TAL.			194817	185076	9741	8384
	GRANI	D TOT	AL		581987	552891	29096	19374

8.14.1058

Buildon's Alguno,

6,1	Method of N	Aining	5	2. Ma with Cor Rot	chineri h Jack ntrol B ugh S	es like Tr hammers i lasting, Ex tone and	semi mechania actor mounte s being used to cavators are o Tippers / agh Stone to th	d cognered to drilling an perated for a Lorries are	or attached nl Propose plattying 6 used fo
6.2	Mode of W	orking	1	tritting v ilasting.	with th Rough led dire	e help of e h Stone an	quarrying op ompressor and c removed us tippers and t	l jack hamn ing Hydrauli	iers, smoot ic excavato
6.3	Proposed be height & W		111	Bench h Bench w					
6,4	Details Overburder Mineral Proposed f	oduction		This are Topsoil	a is co will	vered 1.0m be utilized	roduction det a Top Soil in for the for Afforestation	this mine are mation of a	ca 19374m
	year					under antigenetienen.			
	year Year wise Rough stor The prop The averag the rate of	reserves ae produ osed rate e propos 95% rec ac). Surf	etion ed ra overy face (	r details producti te of pro upto the Ground	as foll on of oductio e permi Level 7	lows: Rough Ste n of Roug issible dept Above is 9	me is about 5 h Stone is abo h. Total Depth m and Surface	out 101845m -50m. (1m to	i <sup>3</sup> per year i op soil + 491
	year Year wise Rough stor The prop The averag the rate of Rough Stor	reserves ae produ osed rati e propos 95% rec 95% rec ac). Surf ased Prod	etion of p overy face ( auctio	r details producti te of pro upto the Ground n of five	as follo on of oduction e permi Level 4 Years.	lows: Rough Ste n of Roug issible dept Above is 9	h Stone is abo n. Total Depth m and Surface AND PRODU	out 101845m 50m. (1m to Ground Le CTION	i <sup>3</sup> per year i op soil + 491
	year Year wise Rough stor The prop The averag the rate of Rough Stor	reserves ae produ osed rati e propos 95% rec 95% rec ac). Surf ased Prod	tetion ed ra overy face ( actio <u>VEAI</u> (m)	r details producti te of pro- upto the Ground n of five EWISE I W (m)	as follo on of oduction e permi Level 4 Years.	lows: Rough Ste n of Roug issible dept Above is 9	h Stone is abo h. Total Depth m and Surface	out 101845m -50m. (1m to : Ground Le	<sup>3</sup> per year i p soil + <b>49</b> vel Below Top Soil in m3
	year Year wise Rough stor The prop The averag the rate of Rough Stor 41m. Prope	reserves ae produ osed rate e propos 95% rec ac). Surf osed Prod Bench	t of p ed ra overy face ( uctio YEAI L (m) 70	roducti te of pro- upto the Ground n of five WISE I W (m) 157	as foll on of oductio c permi Level 7 Years. DEVEL D (m) I	lows: Rough Sto n of Roug issible dept Above is 9 OPMENT Volume In M3	h Stone is abo n. Total Depth m and Surface AND PRODU Roughstone Reserves in m3 (a) 95%	out 101845m 50m. (1m to c Ground Le CTION Mine waste in m3 (i) 5%	<sup>3</sup> per year a p soil + 49 vel Below Top Soil
	year Year wise Rough stor The prop The averag the rate of Rough Stor 41m. Prope	reserves ae produ osed rati e propos 95% rec ue). Surro sed Prod Bench I I I	t of p ed ra overy face ( actio <u>VEAI</u> (m) 70 70	r details producti te of pro- upto the Ground n of five EWISE I W (m) 157 96	as follo on of oductio e permi Level 7 Years DEVEL D (m) I 3	lows: Rough Ste n of Roug issible dept Above is 9 OPMENT Volume In M3 20160	h Stone is abo n. Total Depth m and Surface AND PRODU Roughstone Reserves in m3 (d) 95%	out 101845m 50m. (1m to Ground Le CTION Mine waste in m3 (i) 5%	<sup>3</sup> per year i p soil + <b>49</b> vel Below Top Soil in m3
	year Year wise Rough stor The prop The averag the rate of Rough Stor 41m. Propo	reserves ae produ osed rate e propos 95% rec 95% rec ac). Surf osed Prod 9 Bench 1 1 11	t of p ed ra overy face ( uctio YEAI (m) 70 70 70 70	roducti te of pro- upto the Ground n of five WISE 1 W (m) 157 96 137	as foll on of oductio c permi Level 7 Years. DEVEL D (m) I 3 7	lows: Rough Sto n of Roug issible dept Above is 9 OPMENT Volume In M3	h Stone is abo n. Total Depth m and Surface AND PRODU Roughstone Reserves in m3 (a) 95%	out 101845m 50m. (1m to c Ground Le CTION Mine waste in m3 (i) 5%	<sup>3</sup> per year a p soil + <b>49</b> vel Below Top Soil in m3 10990
	year Year wise Rough stor The prop The averag the rate of Rough Stor 41m. Prope	reserves ae produ osed rati e propos 95% ree ic). Surr osed Prod Bench I Bench I I II II II	t of p ed ra overy face ( actio (m) 70 70 70 64	roducti te of producti upto the Ground n of five W(m) 157 96 137 131	as follo oduction c permit Level 1 Years. DEVEL D (m) 1 3 7 1	lows: Rough Sto n of Roug issible dept Above is 9 OPMENT Volume In M3 20160 67130	h Stone is abo n. Total Depth m and Surface AND PRODU Roughstone Reserves in m3 (d) 95% 19152 63774	out 101845m 50m. (1m to Ground Le CTION Mine waste in m3 @ 5% 1008 3356	<sup>3</sup> per year i p soil + <b>49</b> vel Below Top Soil in m3
	year Year wise Rough stor The prop The averag the rate of Rough Stor 41m. Propo	reserves ae produ osed rate e propos 95% rec 95% rec ac). Surf osed Prod 9 Bench 1 1 11	t of p ed ra overy face ( uctio YEAI (m) 70 70 70 70	roducti te of pro- upto the Ground n of five WISE 1 W (m) 157 96 137	as foll on of oductio c permi Level 7 Years. DEVEL D (m) I 3 7	lows: Rough Ste n of Roug issible dept Above is 9 OPMENT Volume In M3 20160	h Stone is abo n. Total Depth m and Surface AND PRODU Roughstone Reserves in m3 (d) 95%	out 101845m 50m. (1m to Ground Le CTION Mine waste in m3 (i) 5%	<sup>3</sup> per year a p soil + <b>49</b> vel Below Top Soil in m3 10990

 L I	п	IV	70	127	7	6223	10	591196	348	baihasel		
	YEAR	IV	49	99.	7	3395	_	32259	Kay	0.0		
			TAL			9618		91378	// 480	20.4	N SOLU	
	III	V	70	117	7	5733		54464	286	611 40	-50	
	YEAR	V	44	89	7	2741	12	26041	153	K 65	150000	
P		TC	TAL			8474	42	80505	42.1	1.Sami Int		
	IV	VI	70	107	7	\$243	30	49809	262	and the second se		
	YEAR	VI	39	79	7	2156	57	20489	107	8		
		т	TAL			7399	97	70298	369	9		
		VII	70	97	7	4753	343	45154	237	6		
	V	VIII	70	87	7	426	\$0	40499	213	t		
	YEAR	VII	34	69	7	1643	22	15601	\$21			
		VЩ	29	39	7	1193	77	11378	595	) )		
11		TO	TAL			1185	59	112632	592	7		
11		GRAN	DTOT	AL	- ji	5360	25	509227	2675	18 19	374	
				from below	the p	refiice.		ils of dril	and burde ling equip Make		e giver	
				from	the p	N Dia os ba 5 23	Deta	ils of dril	Make Atlas copco	nnents ar	e given	
b	Loadin	g		from below Tyj Jac Ham	the p se k mer Londi	refice. N Di- ba 5 22 n ng of w	Deta a of ole 5.5 un vaste i	Size / Capacity Hand	Make Atlas copco 2Nos tone shall	Motive power Diesel	e given H.P. 60 d out by	
	Loadin	g		from below Tyj Jac Hanu	the p se k mer Londi	refice. N Di- ba 5 25 n ng of w pacity t	Deta a of ole 5.5 un vaste i tipper	Size / Capacity Hand held md rough	Make Atlas copco 2Nos tone shall working p	Motive power Diesel be carrie	e given H.P. 60 d out by	
	Loadin	g		from below Tyj Jac Hanu 10 tot Detai	the p se k mer Londi	refice. N Di- ba 5 25 n ng of w pacity t	Deta a of ole 5.5 un vaste i tipper equip	Size / Capacity Hand held md rough s from the	Make Atlas copco 2Nos tone shall working p	Motive power Diesel be carrie	e given H.P. 60 d out by sdically	
	Loadin	g		from below Tyr Jac Ham 10 tor Detai Ty Hyd	the p se k mer Loadi me ca ls of h	refice. N Di- ba 5 22 n ng of w pacity t oading o	Deta a of 5.5 un vaste i tipper equip Cap	Size / Capacity Hand held ind rough s from the ment are g Backet	Make Atlas copco 2Nos tone shall working p	Motive power Diesel be carrier der. Motive power	e given H.P. 60 d out by odically	
		g		from below Tyj Jac Ham Detai Ty Hydr exca Trans	the p se k mer Loadi me ca ls of la ype raulie wator	reflice.       N     Dial       0s     ha       5     22       ng     of w       pacity to     oading of       Nos     1	Deta a of ole 5.5 un vaste i tipper equip Cap	Size / Capacity Hand held ind rough is from the ment are g Backet meity (MT)	Make Atlas copco 2Nos tone shall working p iven as un Make L&T or Ex200	Motive power Diesel be carrie der. Motive power Diesel	e given H.P. 60 d out by sdically H.P 120	
10 10				from below Tyj Jac Ham Detai Ty Hyd exca Trans of 10	the p se k mer Loadi me ca ls of la ype raulie wator	refice.       N     Dial       Dial     Dial       Dial     Dial       S     22       m     Dial       Dial     Dial       S     22       m     Dial       Dial     Dial	Deta a of ole 5.5 mi vaste i tipper equip Cap	ils of dril Size / Capacity Hand held md rough s from the ment are g Backet meity (MT) 1.2 M <sup>2</sup>	Make Atlas copco 2Nos tone shall working p iven as un Make L&T or Ex200	Motive power Diesel be carrie der. Motive power Diesel	e given H.P. 60 d out by sdically H.P 120	

d	Energy:		1 Bakenal Aspen
	Electricity for mines and lights only at night	hts (we	orking is restricted on day time while
1	between 9Am to 5Pm). Diesel (HSD) will	l be u	sed for quarting matchines around
	410611 litres of HSD will be used for the	entire	project life. Die st will be brough
	from nearby diesel pumps. No power is	require	ed for the project Lightings on the
	night will be taken from nearby electric	e pole	s after obtaining permission from
	concerned authorities.		
	For Top soil:		
	Per hour excavator will consume	-	10 litres / hour
	Per hour excavator will excavate	-	60m <sup>3</sup> of Top soil
- 1	For 19374m <sup>3</sup>	-	19374/60
		-	322.9 hours
	Diesel consumption 322.9 working hours	-	322.9 x 10 litres
	Total diesel consumption = 3229 litres	of HS	D will be utilized for Top Soll
	For Rough stone:		
	Per hour excavator will consume	$\equiv$	16 litres / hour
	Per hour excavator will excavate	31	20m <sup>3</sup> of rough stone
	For 509227m <sup>3</sup>	-	509227/20
		$(0,0) \in \mathbb{C}$	25461.35 hours
	Diesel consume 25461.35 working hours	=	25461.35 hours x 16 litres
	Total diesel consumption = 407382 litra Stone.	es of	HSD will be utilized for Roug
	Total diesel consumption is around -410 life	611 lii	res of HSD for the entire period o
6.6	be utilized	for	be lease area is <b>19374m<sup>3</sup></b> . Topsoil wi the formation of mine roads and and Afforestation purposes.
6.7	Brief Note on : Concept	aal Mi	ning Plan is prepared with an object
	Conceptual Mining Plan of Five year	ur of s	ystematic development of bench la
	for the entire lease outs, selection outs, sel		altimate pit limit, depth of quarrying etc.,
			16:00004.9

	Average Ultin	LTIMAT	E PIT DE	Width	Under, 2019 Depthe annia
	Section	Bench	Length in (m)	Section .	in m)
		I	64	12	CIDEN VIDO
8.6		II	64	76	7
11		111	54	109	7
		IV	49	99	7
1.4	PTT	V	44	89	7
101		VI	-39	79	7
- A Az (		VII	34	69	7
		VIII	29	59	7
		12	24	49	7
	practical f mining, sa Affores barrier by	itetors su fety zones tation has planting ike Air	ch as th , permissi s been pr trees. All Quality	e econom ble areas e oposed on the baseli monitorin	d on certain ical depth of tc, the boundary ne information g. Noise and studies will be

# 7.0 BLASTING:

0 BLASTING 7.1 Proposed Control Blasting Pattern	The massive formation shall be broken into pieces of portable size by drilling and Proposed Control Blasting using jack hammers and shot hole Blasting. Powder factor of explosives for breaking such hard rock shall be in the order of 6 to 7 tonnes per K.g of explosives.
--	---

S.H. Hans

10

-11

				1.10	parameters are as	tollows.
		Contraction and	er of the ho	11 C 1	32-3	404 2019
		Spacing	k	÷.	STRUCTURE STRUCTURE	CAN MERS
		Depth		÷.		All All
		Charge	/ Hole	÷.	D.Cord with with gms of gun powe Gelatine.	the second s
		Pattern o	of hole	1	Zig Zag	
		Inclinati	ion of hole	- B	70 <sup>9</sup> from the hori	A CONTRACTOR OF
		Quantity broken	y of rock	\$2.	0.45 MT x 2.6 =	1.17 MT
		1 1 1 1 1 1 1 1 1 1 1 1 1 1 1 1 1 1 1	Blasting	<b>a</b> )	1.17 x 90% = 1.0 hole	5MT/
		Charge	per hole	\$5	140 gms of 25mr cartridge	n dia
		Quantity broken j	y of rock per day	1)	339.48M <sup>2</sup> .	
		A Nation and	Torest Contract			
7.2	Types of Explosives	-				
7.2	Types of Explosives	Followin	ng tra tanan ng explosiv	es are r	The second secon	
7.2	Types of Explosives	Followin Proposed S. D No	g explosive f Control B Description	ves are r lasting w Chas Division	ecommended for th safe practice.	efficient
7.2	Types of Explosives	Followin Proposed S. D No 1. Si	ig explosiv f Control B	ves are t lasting w Class Division Class - 3	ecommended for the safe practice.	efficient Size 25 x 200
7.2	Types of Explosives	Followin Proposed S. D I. SI 2. D	g explosive f Control B Description larry Detonators	ves are t lasting w Class Division Class - 3 Class - 3	ecommended for th safe practice, ( Type Nitro Compound Ordinary and elec (OD & ED)	efficient Size 25 x
7.2	Types of Explosives	Followin Proposed S. D I. SI 2. D	ig explosive f Control B Description	ves are t lasting w Class Division Class - 3	ecommended for th safe practice, ( Type Nitro Compound Ordinary and elec (OD & ED)	efficient Size 25 x 200

73	Measures proposed to : minimize ground vibration due to Proposed Control Blasting	<ul> <li>The following steps shall be adopted to control ground vibration due to Proposed Control function.</li> <li>The minimum recommendation delay time of Snewas introduced to minimize ground vibration to avoid constructive interference of blint vibration waves and hence its impact or amplitude.</li> <li>In case of electronic detonators, which are inherently much more accurate delays (+/- 0.2 milliseconds delay) to minimizes the ground vibration.</li> <li>Use of Ammonium nitrate fuel oil mixture for shot holes may be avoided because which cause for high fly of rocks in view critical diameter problem. Only high strength explosives like shurry will be used in the form of cartridge.</li> <li>Charge per hole should exceed the powder factor designed for each hole based on the quantum of Proposed Control Blasting, strength of rocks fracture pattern etc.</li> </ul>
7,4	Storage of Explosives and : safety measures to be taken while Proposed Control Blasting.	<ol> <li>The Applicant stores the explosives as per the Indian Explosives Act, 1958.</li> <li>The explosives to be used in mines being a small quantity, the District collector may be approached to keep the stocks not exceeding 5kgs at time or any other quantity permitted by the concerned authorities in a portable magazine of S &amp; B types.</li> <li>An authorized explosive agency is engaged to carry out blasting.</li> <li>The blasting time in a day is between 5 PM to 6 PM.</li> <li>First Aid Box is kept ready at all the time.</li> <li>Necessary precautionary announcement is being carried out before the blasting operation operation.</li> </ol>

			Charles environment
<u>8.0 M</u>	UNE DRAINAGE:		1 NOV 2019
8,1	Depth of Water table	100	The ground water table is reported a 65m below ground level in hearby open wells and bore wells of this area. Mining depth taken as 50m. Now, proposed quarry depth is above the water table. Hence, quarrying may not affect the ground water.
8.2	Arrangement and Places where the mine water is finally proposed to be discharged		The ground water may not rise immediately in this type of mining. However, the rain water percolation and collection of water from the seepage shall be less than 300 lpm and it shall be pumped out periodically by a stand by diesel powered Centrifugal pump motivated with 7.5 H.P. Motor. The quality of water is potable and it is not contaminated with any hazardous things.

## 9.0 OTHER PERMANENT STRUCTURES:

14

J,

3

9.1	Habitations / Village	1241		no villages within a r with the population is	Children (1996) 110 (1997)	
			Direction	Village	Distance in Kms	Population
			North	Nagappan Agraharam	1.8Kms	350
			East	Anckollu	3.0 Kms	300
			South	Samy puram	3.3kms	250
			West	Panchakshipuram	2.0Kms	300
9.2	Power lines (HT/LT)	1	No power li	ne is located in the lea	ise area.	
9.3	Water bodies (River, Pond, Lake, Odai, Channel etc)	南		Water bodies (River, within a radius of 50	the set of the set of the set	Odai, Chann
9,4	Archeological / Historical Monuments		There are no radius of 50	a Archeological / Hist 0m.	torical Monur	nents within

8-11-40038

9.5	Road (NH, SH, Village Road etc)	11	Krishnagiri - Denkanikottai = 46.0 Kms Denkanikottai - Panchakshipuram= 7.0kms Quarry site is located in Eastern side at a distance of 20 kms from Panchakshipuram.
9.6	Places of Worship	4	There are no Places of Worship within a radius of 500m.
9.7	Reserved Forest / Forest / Social Forest / Wild Life Sanctuary etc.,	10	There are no Social Forest / Wild Life Sanctuary etc within a radius of 10km.
9,8	Any Interstate Border, Protected areas under the Wild Life (Protection) Act, 1972, Critically Polluted Areas as Identified by Central Pollution Control Board and Notified Eco sensitive areas	14-1-1-1-1-1-1-1-1-1-1-1-1-1-1-1-1-1-1-	There are No inter State border within a radius of 10 kms. North Cauvery Wild life Sanctuary located within the distance of about 11.03 Kms from the lease area. Wildlife Boundary GPS (12°32'05.7713"N - 77°52'53.69"E) Quarry Boundary GPS (12°35'17.41"N - 77°47'45.28"E)
9.9	Any Other Structures	12	Nil

# 10.0 EMPLOYMENT POTENTIAL & WELFARE MEASURES:

Potential 1961 under the Mines Act, 1952, whenever (Management & Supervisory to have a qualified Mining Mate to keep all workers directly under his control and supervision 2. The following man power is proposed for quary Rough Stone during the five years period to ach the proposed production to the provisions of Government norms.
---

				1.	Skilled	Operator	The w	0V 2010
						Mechanic Blaster/Mat	ADNO. 1 1 M	ON PROP
				2.	Semi skilled	Driver	O. Nind	1.10.10
				3.	Unskilled	Musdoor 7 Labours	5 Nila	a your
	0.1		1			Cleaners	3Nos	
	18			4.	Management a	Office Boy Supervisory	INo 3No.	
_	Ш.				Total =		18Nos	
0.2		Welfare Measures						
	a.	Drinking Water	2	provided a make a bo	vater at the rate s per the Mines rehole for prov ater and other u	Rules, 1960. iding uninterr	lt is proposed	to
	ь.	Sanitary facilities		conversiont of Rule (3 males and	anent latrines & places for use of (3) of the Min females. Wash (36) of the Min	of labours as p es Rules, 196 ing facilities a	er the provisio 0 separately re also arrang	ons for
	¢,	First Aid Facility	9	under Rul provided prescribed	nall mine First le (44) of the with facilities Qualified Fir or nominated	Mines Rules as per the th st Aid perso	ird schedule nnel should	be as be
	đ.	Labour Health	10.00	been arran	ines Rule, Peri- iged for occupa o attending med ider the Rule 45	tional health o fical treatment	nce in a year of occupatio	in
	it.	Precautionary safety measures to the Laborers	:	Dust mask circulars a the guida operation. year to all	avisions like h c, Ear muffs etc and amendments ince of DGM Necessary train the employees ed officers to tra	have been pro made for Mir S being a s ing will be cor with the help	wided as per ne labours un emi-mechaniz iducted once i of qualified a	the der zod n a and

Nukemit egy	( all		rying operation.	quar			
han	1.*/				1	INVIRONMENTAL M	
tingin man?	en as under	e pattern is giv	e existing land us	The	12	Existing Land Use	
	Area in use during the quarrying period (Hee	Area (Hect)	Land Use	SL No.		Pattern	
	1.60.0	Nil	Area under quarrying	1.			
_	0.01.0	Nil	Infrastructure	2			
	0.01.0	0.01.0 Nil	Roads Green Belt	3.			- 1
	Nil	1.99.0	Unutilized	5			- 1
ù U	2.00.0Hz	2.00.0Hn	Total =				
		37 =n	of 50m and her ion of this area. teept acacia bus	depict		Flora and Fauna	11.3
of botanical	either flora	rea. Further, n	applied lease a st nor fauna of z	in the			
	with the state of the state of	uncomes a neuronana a		Cie	1	Climatic conditions	11.4
on prevails rain both in ge rainfall is ranges from	tic conditi of receives . The avera emperature	ropical clima and this Distri cast monsoor mm and the t	shout the year west and North 800mm to 900 during winter a	throug South about			
on prevails rain both in ge rainfall is ranges from 2 during the m.	tic conditi of receives . The avera emperature num of 38%	ropical clima and this Distri east monsoon mm and the t and to a maxim	shout the year west and North 800mm to 900 during winter a ter. carest habitation	throug South about 18ºC summ The n		Human Settlement	11.5
on prevails rain both in ge rainfall is ranges from 2 during the en. <b>Population</b>	tic conditi of receives . The avera emperature num of 38° hation is give Distance in Kms	ropical clima and this Distri east monsoon mm and the t and to a maxim with the popu <b>Tillage</b>	shout the year west and North 800mm to 900 during winter a ter. carest habitation ection	throug South about 18°C summ The n Dire	2	Human Settlement	11.5
on prevails rain both in ge rainfall is ranges from C during the m. Population 350	tic conditi at receives The avera- emperature num of 38° hation is give <b>Distance</b> in Kms 1.8Kms	ropical clima and this Distri east monsoor mm and the t and to a maxim with the popu fillage in Agraharam	shout the year west and North 800mm to 900 during winter a uer. carest habitation ection	throug South about 18°C summ The n Dire Nort	0	Human Settlement	11.5
on prevails rain both in ge rainfall is ranges from C during the n. <b>Population</b> 350 300	tic conditi of receives The avera emperature num of 38° hation is give Distance in Kms 1.8Kms 3.0 Kms	ropical clima and this Distri east monsoor mm and the t and to a maxim with the popu <b>Tillage</b> an Agraharam a	shout the year of west and North 800mm to 900 during winter a ter.	throug South about 18°C summ The n Dire Norr East	¢	Human Settlement	11.5
on prevails rain both in ge rainfall is ranges from 2 during the n. Population 350 300 250	tic conditi at receives The avera- emperature num of 38° hation is give Distance in Kms 1.8Kms 3.0 Kms 3.3kms	ropical clima and this Distri east monsoor mm and the t and to a maxim with the popu <b>fillage</b> in Agraharam a ram	shout the year west and North 800mm to 900 during winter a ter. carest habitation ection th Nagapp th Anekoll th Samy p	throug South about 18°C summ The n Dire Norr East Sout		Human Settlement	11.5
on prevails rain both in ge rainfall is ranges from 2 during the n. Population 350 300 250 300	tic conditi of receives The avera emperature num of 38° distance in Kms 1.8Kms 3.0 Kms 3.3kms 2.0Kms	ropical clima and this Distri east monsoor mm and the t and to a maxim with the popu <b>Tillage</b> in Agraharam a ram shipuram	shout the year west and North 800mm to 900 during winter a ter. carest habitation ection th Nagapp th Anekoll th Samy p	throug South about 18°C summ The n Dire Norr East Sout Wes		Human Settlement	11.5

ilters dried in a hot air oven at 105°C for Har and weighed. The average flow rate was about 1.1 cubic meters.		
Quarrying of Rough Stone will be carried out by drilling and Proposed Control Blasting by using low power, emplosive and hence, noise will be very minimum. However, periodical noise level monitoring will be carried out to check the noise evel in and around the quarry site. In order to assess the extent of noise pollution due to vehicular traffic different zones viz., Silence zone, Residential Zone, Commercial zone, fraffic signals and Industrial zones were identified in urban and suburban areas of Krishnagiri. Adequate Number of observations were made in all the selected sites by using the iound level meter (LT Lutron SL-4001).	Plan for Noise Control	11.7
<ol> <li>Factors to be considered for EIA are,</li> <li>Dust generation,</li> <li>Land degradation</li> <li>Stabilization and vegetation of dumps</li> <li>Adverse effect on water regime</li> <li>Socio economic benefits arising out of Mining.</li> <li>Noise and Vibration.</li> </ol>	Environmental Impact Assessment Statement Describing Impact on mining on the next five years	11.8
Dust is expected to be generated from drilling, hauling roads; place of excavation etc and it will be suppressed by periodical wetting of lands.	a. Dust	
Land degradation is by means of cutting the trees and removal of fertile soil does not arise. Proposed usage of land for the next five years shall be less than 2.00.0Ha. Afforestation will be started during the first year of mining operation itself.	b. Land degradation	
The topsoil will be spread over the non-active dumps along the slope and edges to plant tree saplings to form vegetal cover over the dumps. Such vegetal cover will prevent erosion of dumps during rainy seasons.	<ul> <li>c. Stabilization and vegetation of dumps</li> </ul>	
<ol> <li>To provide Employment opportunities of the nearby villagers.</li> <li>For the cultural development of the nearby villagers.</li> </ol>	d. Socio economic benefits arising out of mining	
Since, no deep hole blasting is proposed, small dia explosives are used for breaking the hard rock and boulders, the noise and vibration will be very minimum and are within the permissible limits.	e. Noise and vibration	

1.9	Management 26	798m <sup>3</sup> . It v rundary barr Pro	wil rier po	re generated during the fusion period is the dumped in the East, of the lease area.
11.10	Reclamation of Land TI affected during wi mining activities and us	he mined ou ith S1 fenci ed for fish	at a ing cu	tining is proposed to an average depth is 50m. rea will be fenced on top of open cast working . Low lying areas with water logging shall be lture. No immediate proposals for closure of stone persist still at deeper level.
11.11	Afforestation So av	outh, East a venues as w er annum y	and vell wit	rind, casuarinas etc will be planted along the Western side of 10.0m lease boundary and as over non active dumps at a rate 50 trees h an interval of 5m. The rate of survival 0% in this area.
11.12	Proposed Financial Estimate for (EMP) Environment Manu <u>A. Fixed Asset Cost</u> : Land Cost Labour Shed Sanitary Facility Fencing cost Total=	agement	1 1 1 1 1 1	Rs. 1,50,00,000/-( Leased tender amount for Government Poramboke Land ) Rs. 1,30,000/- Rs. 90,000/- Rs. 1,00,000/- <b>Rs. 1,53,29,000/-</b>
	B. Operational Cost: Machinery cost		2	Rs.30,00,000/-
	<ul> <li><u>C. EMP Cost:</u></li> <li>1. Drinking water facility</li> <li>2. Safety kits</li> <li>3. Water sprinkling</li> <li>4. Afforestation</li> <li>5. Water quality test</li> <li>6. Air quality test</li> <li>7. Noise/vibration test</li> <li>Total=</li> </ul>		いいないの	Rs: 1,00,000/- Rs: 60,000/- Rs: 50,000/- Rs: 25,000/- Rs: 30,000/- Rs: 30,000/- Rs: 30,000/- Rs: 30,000/-

2.1	Steps proposed for phased restoration, reclamation of already mined out area.	122	The present mining is proposed to an average " depth of 50m. The mined out uses will be in fenced on top of open cast working wift, Sluggo fencing to arrest the entry of cattle's and public in to the quarry site.
2.2	Measures to he under taken on mine closure as per Act & Rules	111	Measures will be taken as per the Acts and Rules. The quarried pit will be fenced by using Barbed wire fencing. Green belt development at the rate of 30 trees per year will be proposed.
2.3	Mitigation measures to be undertaken for safety and restoration/ reclamation of the already mined out area	\$9	It is a fresh Rough stone quarry with a depth 50m only and hence, no need of mitigation and restoration / reclamation of the applied lease area.

S.H. ACON

## 13.0 ANY OTHER DETAILS INTEND TO FURNISH BY THE APPLICAST

(i) Permission will be obtained from the Director of Mines Safety for the extracting the Rough Stone from the Boundary barriers and from slopes.

- (ii) Care and precautionary measures will be taken for the safety of workers as per Rules and Acts.
- (iii)The applicant will endeavor every attempt to quarry the Rough Stone economically without any wastage and to improve the environment and ecology.
- (iv)Accordingly, Mining Plan is prepared under Rule 8(6)(b) Tamil Nadu Minor Mineral Concession Rules, 1959 & As per Amendment under Rule 41 & 42 by incorporating the conditions imposed in the precise area communication letter and by incorporating all the details proposed in the letter to obtain environment clearance from State Level Environmental Impact Assessment Authority.
- (v) This Mining Plan is prepared for the Applied Rough Stone Quarry for a period of Five Years.
- (vi) The proposed production of Rough stone for Five Years is 509227m<sup>3</sup> and average production per year is 101845m<sup>3</sup>.

This Mining Plan is approved fraped on puldelines instruction issued and in corporation of the particulars associated in the Acting Ros. No. 214 2019 Deted Hall durg of the S.DHANASEKAR, Misc. (Deg) Duputy threater of Goology and Mining, K. shought and subject to turbler lutilises ent of the conditioner bid down RQP/MAS/225/2011/A under Tamii Nadu Miner Mineral Concession Ruise, 3959 and Minor Mineral Conversation and Development Rule 2010. NOLA DEPURSATH Geology and Deba Collectorate, Krishnagirl. This Mining Pian is approved subject to the conditions / Stipulation Indicated in the Mining Plan Approval Letter Rec. No. Dated 1. Areas

From

Thiru.L.Suresh,M.Sc., Assistant Director (Addl.Charge), Dept. of Geology and Mining, Collectorate, Krishnagiri. To

Thiru.S.M.Harish, S/o.Muniraj, No.2/159, H.Settipalli-Vill, J.Karupalli-Po, Denkanikottai-Taluk, Krishnagiri District

Rc.No.214/2019/Mines

dated: 11.11.2019

Sir,

Sub: Mines and Minerals - Krishnagiri District - Hosur Taluk, Panchaksipuram village - S.F.No.755(Part) - Over an extent of 2.00.0 Hects of Government Poramboke lands - Quarry Lease for Rough Stone Application preferred by Thiru.S.M.Harish, S/o. Muniraj, No.2/159, H.Settipalli-Vill, J.Karupalli-Po, Denkanikottai-Taluk, Krishnagiri District -Draft Mining Plan submitted - Approved - reg.

Ref:

- Thiru.S.M.Harish, S/o. Muniraj, No.2/159, H.Settipalli Village, J.Karupalli Post, Denkanikottai Taluk, Krishnagiri District Dt: 08.03.2019.
- The District Collector Krishnagiri Roc.No.214/2019/ Mines dated 13.06.2019.
- Draft Mining plan submitted by Thiru.S.M.Harish, S/o.Muniraj, No.2/159, H.Settipalli-Vill, J.Karupalli-Po, Denkanikottai-Taluk, Krishnagiri Dt, Dated. 12.10.2019.

Kind attention is invited to the reference cited,

2. Thiru.S.M.Harish,S/o.Muniraj, No.2/159, H.Settipalli-Vill, J.Karupalli-Po, Denkanikottai-Taluk, Krishnagiri District has been issued precise area over an extent of 2.00.0 Hects. of Government Poramboke land in S.F.No.755(Part), in Panchaksipuram village, Hosur Taluk, Krishangiri District for the proposed grant of rough stone quarry lease for a period of 10 years under tender cum auction system under the provisions of Rule 8(1) of Tamil Nadu Minor Mineral Concession Rules, 1959 and he has been directed to submit approved mining plan and Environment Clearance vide the reference 2<sup>nd</sup> cited.

3. In this regard, Thiru.S.M.Harish,S/o.Muniraj, had submitted 03 copies of draft Mining Plan vide the reference 3rd cited for approval for the said quarry lease.

4. The draft Mining Plan submitted by Thiru.S.M.Harish S/o.Muniraj has been scrutinized as per the guide lines/ Instructions issued by the Commissioner of Geology and Mining, Chennai-32. The mining plan is prepared in accordance with the guidelines / instructions issued and tallies with the field conditions. The special conditions imposed in the precise area letter had been incorporated in the Mining Plan.

5. Hence, as per the guidelines/instructions issued by the Commissioner of Geology and Mining, Chennai, the said mining plan is hereby approved subject to the following conditions.

i). That the mining plan is approved without prejudice to any other law applicable to the quarry lease from time to time whether such laws are made by the Central Government, State Government or any other authority.

ii) This approval of the mining plan does not in any way imply the approval of the Government in terms of any other provisions of Mines and Minerals Development and Regulation) Act 1957, or any other connected laws including Forest (Conservation) Act 1957, or any other connected Laws industry Forest (Conservation) Act 1980, Forest Conservation Rules 1981 Environment protection Act 1980, Indian Explosive Act 1884 (Central Act IV of 1884) and the rules made there under, Minor Mineral Conservation and Development Rules, and The Tamil Nadu Minor Mineral Concession rules, 1959.

iii) That the mining plan is approved without prejudice to any other order or directions from any court of competent jurisdiction.

iv) All the conditions mentioned in the precise area letter should be followed during quarry operation as per rules.

v) The applicant should get prior Environmental clearance from the appropriate authority and should submit it to the District Collector, Krishnagiri.

> Assistant Director (Adull Charge) Geology & Mining Depty Krishtingit

Copy submitted to : 1. The Chairman, State Level Environment Impact Assessment Authority, Saidapet, Chennai.

2. The Director of Geology and Mining, Guindy, Chennai -32.

From Thiru L.Suresh, M.Sc., Assistant Director (Addl.Charge), Dept of Geology and Mining, Collectorae, Krishnagiri.

To Thiru.S.M.Harish, S/o.Muniraj, D.No.2/159, H- Settipalli Village, J.Karupalli Post, Denkanikottai Taluk, Krishnagiri District.

### Roc.No.214/2019 /Mines Dated: 11.11.2019.

Sir,

- Sub: Mines and Minerals Krishnagiri District Rough Stone Krishnagiri District – Hosur Taluk – Panchakshipuram Village – Government land S.F.No.755 (Part) – Over an extent of 2.00.0 Hect – Rough Stone quarry lease granted to Thiru.S.M.Harish S/o. Muniraj, Krishnagiri – Details of quarries situated within S00 mts radial distance – Requested by the applicant – Details furnished – reg.
- Ref: 1. The District Collector Krishnagiri Memorandum Roc.214/ 2019/Mines dated: 13.06.2019.
  - Thiru.S.M.Harish, S/o. Muniraj, D.No.2/159, H- Settipalli Village, J.Karupalli Post, Denkanikottai Taluk, Krishnagiri District dated :12.10.2019.

Kind attention to the references cited above.

2. Thiru.S.M.Harish, S/o. Muniraj, D.No.2/159, H- Settipalli Village, J.Karupalli Post, Denkanikottai Taluk, Krishnagiri District has been issued precise area over an extent of 2.00.0 Hects of Government Poramboke land in S.F.No.755(Part) in Panchakshipuram Village, Hosur Taluk, Krishangiri District for the proposed grant of Rough Stone for a period of 10 year under the provisions of Rule 8(1) of Tamil Nadu Minor Mineral Concession Rules, 1959 and he has been directed to submit approved mining plan and Environment Clearance vide the reference 1<sup>#</sup> cited.

3. The applicant vide letter dated: 12.10.2019 had requested to issue the details of the quarries situated within the radial distance of 500 mts from the subject quarry to furnish the same to SEIAA for getting Environmental Clearance.  Accordingly the details of quarries situated within 500 mts radial distance from the subject quarry is furnished as follow:

#### Details of Existing quarries.

-

\*

.

÷.

S1 N	Name of the leasee	Village & Taluk	Mineral	S.F.No.	Extent in Het	GO No.8s Date	Lease period.
1	Tvl.M.M.Blue Metala, No.1, RTO, Building, mathigiri Four Road, Hosur 635110, Krishnagiri	Hosur Taluk – Panchakshipura m Village	Rough Stone	755 (Part-2)	4.80.0	Roc. 96/ 2016/Mines dated: 17.05.2016	22.08.2016 to 21.08.2026.

#### II. Details of abandoned/Old quarries.

SI, No.	Name of the lessee	Village	S.F No.	Extent in Het	GO No.& Date	Lease period.
Nil	Nil	Nil	Nil	Nil	Nil	Nil

#### **Details of Proposed quarries**

SL No.	Name of the lessee	Village & Taluk	S.F No.	Extent in Hect	GO No.da Date	Lease period.
1	Thiru. S.M.Hariah, S/o.Muniraj, D.No.2/159, H- Settipalli Village, J.Karupalli Post, Denkanikottai Tahak, Krishnagiri District.	Hosur Tahik – Panchakahipuram Village	8.F.No. 755 (Part)	Eat: 2.00.0	Roc. 214/ 2019/Mines dated: 13:06:2019.	Precine aren given Instant Proposal

### Details of other Proposed/applied quarries

No.	Name of the lessee	Village & Taluk	S.F No.	Extent in Hect	GO Date	No.ðs	Lease period
Nii	Nil	Nil	Nii	Nil	nil		


Assistant Director (Addl.Charge, Dept of Geology and Mining, Krishmagiri,

#### Copy to :

The Chairman,

Tamil Nadu State Environment Impact Assessment Authority, 3<sup>rd</sup> Floor, Panakal Maligai, No. 1 Jeenes Road, Saidapet, Chennai -15. Thiru. S.M. HARISH, Roughstone quarry in the S.F.No.755(Part) over an extent of 2.00.0ha. in Panchakshipuram Village, Hosur Taluk, Krishnagiri District.





C-4-603 S.M. Harish (Deponent)

V.

U

c

ų,

Ċ,

Tert Garge Additivity BO, FAN (NYAC) PURAN HOUSEN TALLIN

Jacon 2

Вызатран (поления, Улан эний, Сёран Элтакий 83-изанненузи адто ульстонт: 755 (ППС) ар: 2.00.0 (ксс), Стание затот 3.4. Сорбэл (ППС) ар: 2.00.0 (ксс), Стание затот 3.4. Сорбэл, 505 БОО С Бероталёдай Дина порявил, яка, 405 Боо С Бероталёдай Дина порявил, исубен, 918сл. Евзинышения, дибитет 5 Бандаван, исубен, 4165 дананенает, 4005 Сферения, истор Калар Дарай Эли Асциина Фаро Срадован Калара Дарай Эли Асциина Сана Дара Париаль 1903 Банбаларий Сана Сарба Алар истор

HORUR TALLIK

INDIA NON JUDICIAL इंग्रीफ्रां जिनिनाडु TAMILNADU 14.02. 2022

भारतीय गैर ज्यायिक

S.M. HARISH, Krishnagiri M. S. CON CONT CON M. S. CONT CONT CON MUNICIPARITY (2003 MUNICIPARITY (2003 MUNICIPARITY (2003 MUNICIPARITY (2003) MUNICIPARITY

79252

20050

FIFTY

RUPEES

3s/50

### AFFIDAVIT TO SEIAA, TAMIL NADU

I. S.M Harish, S/o. Muniraj residing at D.No.2/159. H.Settipalli Village, J.Karupalli Post, Cambrapikottai Taluk, Krishnagin District do hereby solemnly declare and sincerely affirm that, I have applied for getting environment clearance to SEIAA, Tamil Nadu for quarry lease for Rough Stone qua(typat Survey No.755(Part) over an area of 2.00.0 Ha in Panchakshipuram village, Hosur Taluk, Krishnagiri District, Tamil Nadu.

- I swear to state and confirm that within 10km area of the quarry site, i have applied for environmental clearance, none of the following is situated
  - a. Protected areas notified under the wild life (Protection) Act, 1972 (NBWL).
  - b. Critically polluted areas as notified by the central pollution control board constituted under
  - water (Prevention and control of Pollution) Act 1974.
  - Eco sensitive area as notified.
  - Interstate boundaries and international boundaries within 10km radius from the boundary of the proposed site.



of S.M. tracks

 I will complete the following Corporate Environment Responsibility (CER) activities before commencement of the quarrying activities.

CER Activity	Project cost (Rs)	CER cost 2.0% of Project cost (Rs)
Carrying out various developmental works in the nearby region based on the need of the locals.	Rs.1,86,45,000/-	Rs:3,72,900/-
Total cost Allocation	Rs.1,86,45,000/-	Rs.3,72,900/-

# 3. Details of quarry within 500m radius from the applied area:

5.N 0	Name and address of the lessee	Village & SE.No.	Extent in Hectare	G.O. No. & date	Loase Status
Exist	ting Quarries				
1	Tvl. M.M Blue Metals, No.1, RTO Building, Mathigiri Four Road, Hosur Taluk, Krishnagiri-635110	Panchakshipuram Village & 755(Part-2)	4.80.0 Ha	Roc. No. 96/2016/Mines dt:17.08.2016	22.08.2016 to 21.08.2026

	S.N o	Name and address of the lessee	Village & SF.No.	Extent in Hectare	G.O. No. & date	Lease Status
--	----------	--------------------------------	---------------------	----------------------	-----------------	--------------

5.N 0	Name and address of the lossee	Village & SF.No.	Extent in Hectare	G.O. No. & date	Lease Status
đ	Thinu S.M Harish, S/o Muniraj, D.No.2/159, H-Settipatli Village, J.Karupatli Post, Dankanikottai, Krishnagiri District.	Panchakshipuram Viitage & 755(Part)	2 00 0 Ha	Roc.No.214/2019/Mines dt:13.06.2019	Precise area given Instant Proposal



X & HYONS

Prop	osed / applied Quarries				
S.N o	Name and address of the lessee	Village & SF.No.	Extent in Hectare	G.O. No. & date	Lease Status
			-NH-		

- There will not be hindrance or disturbance to the people living no enrooted/ nearby my quarry site while transporting the mineral and due to quarrying activities.
- There is no approved habitation within 300m radius from the penphery of my applied quarry.
- I swear that afforestation will be carried out during the course of quarrying operation and maintained.
- 7. The required insurance will be taken in the name of the laborers working in my quarry site.
- The existing road from the main road to quarry is in good condition and the same will be maintained and utilized for Transportation of Rough Stone.
- 9 I will not engage any child labor in my quarry site and I am aware that engaging child labor is punishable under the law.
- All types of safety / protective equipment will be provided to all the laborers working in my quarry.
- No permanent structures, temple etc., are located within 500m radius from the periphery of my quarry.

I ensure to do the social and Environment commitment as mentioned in the Mining plan to the best of my knowledge.

S.M Harish

(Deponent)



Poller til

Coll:(0)9443286345 M.SARAVANAKUMAR.B.SC.B.L. ADVOCATE & NOTARY, (GOVT. OF INDIA) NC:11,A.V.Manston, Ist Gate, Neur Sons College, Junction Man Road, SALEN-638.005.

-3-



To

Ref.

## Cell : 98427 44073, 94437 44073

# VISHNU EXPLOSIVES



No.235/9, R.G. Nagar Engineer's Colony Extension, Jagir Reddipatty, Salem - 636 302.

Date: 17.02.2022

Thiru, S.M. Harish, S/o. Muniraj, D.No.2/159, H. Settipalli Village, J.Karupalli Post, Denkanikottai Taluk, Krishnagiri District-635 113.

Sir.

Sub: Willingness to do Explosives Blasting Works - Reg.

With respect to the above subject, we would like to introduce myself as the Explosives Blasting Contractors, for which our LICENCE NO: E/HQ/TN/22/335(E64278) & E/SC/TN/22/463(E37227) S.F.No.344/3B, Paiyur Village, Krishnagiri Taluk magazine is situated in No.273-A, Keel Paiyur Village, Kaveripattinam, Krishnagiri, Tamilnadu-635 112.

We were engaged in professional blasting contract works with all facilities and License holders to carry out blasting works in specified time and period covered under Explosives Rules, 2008.

We kindly request yourself to engage us to do Explosives Blasting Works in your proposed Rough stone Quarry situated at S.F.No:755(Part) in Panchakshipuram Village, Hosur Taluk, Krishnagiri District over an extent of 2.00.0 hectares.

### SERVING BEST AT ALL TIMES

Thanking you.

For VISHNU EXPLOSIVES, FOR VISHNU EXPLOSIVE: LANCAR Superius

Enclosure: Magazine License Copy.

			100.2.11	ICENCICIONA	CONTRACT.		
		- 파영화다리 공유도	a second s	11. F. (19. (1), C. (19. (1), 10.			
		CONTRACTOR OFFICE ALLER OF	1.0000000000000000000000000000000000000	IN 12 SHIELD CO	LTR CO. PERMIT		
	Contraction in Table 144	(involution) (involution)	Clark 3 of Sular		Adding Territor	Carlot a better that	
	Contract of 1940 Dis	the second states	HI YOF STREET	220220040	the Party of American State	20 9 JUL 1 (25	8
man diameter	ALL BRIDE STOR	LANS CALCURATE		Pageor Links	A 1 IN President Co.		
What show that a barry	of Parcelan 148807	entropy of the state					
Dependence	with the						
							<b>5</b>
ADA WARKAN KAUSOW	ow Anarthian O	tempire : Stari G.V. Jal Sup	Treeses).	WAR Distances	at Phil No. TTI-A K	- 10 M	1.00
Parcel Terry Line	or Scottingenerated	NCI Young Willings - Warring	printer, man	CARDINESS, TA	وبالمارية أنسبة است		and an
						1000	2010
						1000	40080
WARD ADD	1404.01						
		its: Prepresentia Direct					
work? Detroine a	in a little little	train for					
	for the Solicitude p		President in	torinin'i Salbir Fa	the plannaring Pro-	c. Solican skieler	e. Wiley and
		service and the line line	transmit it.	or printing of the	HARRING CONTRACTOR	0.105	
0.0000000000000000000000000000000000000	to for some bables	end exercise of application.	(With)				
100		HILL AND MARKS					
3-54		agent and Physical sectors.		10,000 K 1000	dis three	1010 76-10 025	
	Witness to pass	CONTRACTOR OF	1244	All		Channel or all a	
		Distance of		6.1		10000 24	
A		Eastern Party				ji tali bije	
and an and a second	ويستبت يتعقوه	Amenin.				3000144	÷
Second for equals	10.1012/00103	Basics of the second second	(相) 网络南美市	124.112794.1021			246-100-00
And Control (CAR official) Angle des d'An In Control prime	NRINESA BETAAR) ISTRE (Ast in other of billion	inin a sec	Carl.	fant biske	Party of a domain	Allowing	(8)(1)
	KRANNES AN INCOMENTATION INCOMENTATION INCOMENTATION INCOMENTATION IN INCOMENTATION IN INFORMATION IN INFORMATIONI IN IN	Product Village, Kalender Ginn Cale ( 1975) State ( 1975)	August Manna Marine Mar	Theat Name and Decision of the dist theory of the second of the second of the second of the second of the second of the second of the second of the second of the second o		risolar o data solder a data solder a construina rep angles street a different accept	
	KRANNES AN INCOMENTATION INCOMENTATION INCOMENTATION INCOMENTATION IN INCOMENTATION IN INFORMATION IN INFORMATIONI IN IN	Partie Village, Kähnerin Ginn Diele ( 1973) Infer and Stephen ( 1974) Infer and Stephen ( 1974)	August Manna Marine Mar	Theat Name and Decision of the dist theory of the second of the second of the second of the second of the second of the second of the second of the second of the second o		risolar o data solder a data solder a construina rep angles street a different accept	
Herris Constant (2009) Constant Angelia Constant Angel	KRANES AN INCOMENTATIONI IN INCOMENTATIONI INCOMENTATIONI IN INFORMATIONI INCOMENTATIONI IN INFORMATIONI INCOMENTATIONI IN INFORMATIONI INCOMENTATIONI IN INFORMATIONI INCOMENTATIONI IN INFORMATIONI INCOMENTATIONI IN INFORMATIONI INTERNA INFORMATIONI IN INFORMATIONI IN INFORMATIONI INTERNA INFORMATIONI IN INFORMATIONI IN INFORMATIO	Product Village, Kalender Ginn Cale ( 1975) State ( 1975)	August Manna Marine Mar	Tant Nata And Decigo Han and Decigo Han an		nancia n formariane di de elidiorni contrata en di esti accepti contrata entrata di esti accepti di esti accepti contrata entrata di esti accepti di esti accept	
Herris Constant (2004) Article (2004) Article (2004) (2004) Art	KRANES AN INCOMENTATIONI IN INCOMENTATIONI INCOMENTATIONI IN INFORMATIONI INCOMENTATIONI IN INFORMATIONI INCOMENTATIONI IN INFORMATIONI INCOMENTATIONI IN INFORMATIONI INCOMENTATIONI IN INFORMATIONI INCOMENTATIONI IN INFORMATIONI INTERNA INFORMATIONI IN INFORMATIONI IN INFORMATIONI INTERNA INFORMATIONI IN INFORMATIONI IN INFORMATIO	Product Village, Kalender Ginn Cale ( 1975) State ( 1975)	August Manna Marine Mar	Tant Nata And Decigo Han and Decigo Han an		nancia n formariane di de elidiorni contravano di eli accepti elidiorni di elidiorni dere i di elidiorni contravano dere i di elidiorni contravano di contravano di contra	
	NERVICA INCLASSION	Property Village, Kalender Gran Cale ( 3 197) Inter to relation of the second s		Tant Sun templan		nancia n formariane di de elidiorni contravano di eli accepti elidiorni di elidiorni dere i di elidiorni contravano dere i di elidiorni contravano di contravano di contra	
	NERVICA INCLASSION	Product Village, Kilosetta Gina Civit ( 1970) Series ( 1970) Serie		Tant Nata And Decision of Add and Decision of Add add add add add add add add add add a		nancia n formariane di de elidiorni contravano di eli accepti elidiorni di elidiorni dere i di elidiorni contravano dere i di elidiorni contravano di contravano di contra	
	NERVIEW NERVIEW INCOMENTATION	Property Village, Kilosetta Gina Civit, S. Silver, M. Salari, S. Salari		Tant Nate Indian Tanta Sala Indian Tang Sala Indian Tang Sala Indian Tang Sala Indian Indian Indian Sala Indian Sala Indian Sal		resolation of the object of distribution of the distribution of the distribution of the distribution of the distribution of the distribution of the distribution of the distribution of the distribution of the distribution of the distribution of the distribution of the distribution of the distribution of the distribution of the distribution of the distribution of the distribution of th	
	NUMPERS AN INCLUSION OF INCLUSION OF INCLUSION OF INCLUSION INCLUSION OF INCLUSION OF INCLUSION INCLUSION OF INCLUSION INCLUSION OF INCLUSION OF INCLUSION OF INCLUSION INCLUSION OF INCLUSION OF INCLUSION OF INCLUSION INCLUSION OF INCLUSION OF INCLUSION OF INCLUSION OF INCLUSION OF INCLUSION INCLUSION OF INCLUSION OF INCLUSION OF INCLUSION OF INCLUSIO	Property Village, Kilosetta Gina Ciela, S. Silver, M. Santana		Tant Sung And David Sung And David Sung Constraints Co		nance, nance, d de obligen d de obligen angles et el la d l'est ac en la control de obligen d	
	NUMPERS AN INCLUSION OF INCLUSION OF INCLUSION OF INCLUSION INCLUSION OF INCLUSION OF INCLUSION INCLUSION OF INCLUSION INCLUSION OF INCLUSION OF INCLUSION OF INCLUSION INCLUSION OF INCLUSION OF INCLUSION OF INCLUSION INCLUSION OF INCLUSION OF INCLUSION OF INCLUSION OF INCLUSION OF INCLUSION INCLUSION OF INCLUSION OF INCLUSION OF INCLUSION OF INCLUSIO	Property Village, Kilosetta Gina Civit, S. Silver, M. Salari, S. Salarita Salarita Salarita (Salarita) Salarita (Salarita)		Tant Sung And David Sung And David Sung Constraints Co		nance, nance, d de obligen d de obligen angles et el la d l'est ac en la control de obligen d	
Harris Conservations of Section 100 (Section 100 (Sect	NUMPERS AN ANALYSIA INVESTIGATION OF THE INFORMATION INVESTIGATION OF THE INFORMATION INFORMATION OF THE INFORMATION OF THE INFORMATION OF THE INFORMATION INFORMATION OF THE INFORMATION OF THE INFORMATION OF THE INFORMATION INFORMATION OF THE INFORMATION OF THE INFORMATION OF THE INFORMATION OF THE INFORMATION INFORMATION OF THE INFORMATION OF THE INFORMATION OF THE INFORMATION OF THE INFORMATION OF THE INFORMATION INFORMATION OF THE INFORMATION OF THE INFORMAT	Property Village, Kilosetta Gina Ciela, S Serie S Seri		Tant Sung And David Sung And David Sung Constraints Co		nance, nance, d de obligen d de obligen angles et el la d l'est ac en la control de obligen d	
	NUMPERS AN ANALYSIA INVESTIGATION OF THE INFORMATION INVESTIGATION OF THE INFORMATION INFORMATION OF THE INFORMATION OF THE INFORMATION OF THE INFORMATION INFORMATION OF THE INFORMATION OF THE INFORMATION OF THE INFORMATION INFORMATION OF THE INFORMATION OF THE INFORMATION OF THE INFORMATION OF THE INFORMATION INFORMATION OF THE INFORMATION OF THE INFORMATION OF THE INFORMATION OF THE INFORMATION OF THE INFORMATION INFORMATION OF THE INFORMATION OF THE INFORMAT	Property Village, Kilosetta Gina Ciela, S. Silver, M. Santana		Tant Sung And David Sung And David Sung Constraints Co		nance, nance, d de obligen d de obligen angles et el la d l'est ac en la control de obligen d	

. .

Note :- This is system generated document does not require physical signature. Applicant may take printout for their records. 247

Conditions.

S.W. AL ed particular

#### 301108-04100

and and the state of the second state of the second a feature and a second state of the second state of th

the second second

The second se

of the other state of the state

A THE REPORT

the state data and + protocol and a weight species as had a specific the the superior and 

- Construction of the solution of the solution of the property of the solution o a part of the state of the state and the last of grant of standard in the
- and the second s
- and the second second product of the second second second second
- the second s
- the state of the s
- Contract of the second state of the second se

A second s second se the second se

- with the first and a strategy because a state over the data with a strend over the strend over the strend over

- ALCONOMIC TRANSPORTATION AND A DESCRIPTION OF
- the second structure of the second design of the product of the second structure of the second

althursf: manage Conver-

wyschief deut gele admend of explinities en ender de eight and fail etc.

Note - This is eastern prevented document does not require physical expectators. Applicant may take printed for their recents.

5.a mai 214/2019/authub

மாவட்ட ஆட்சியர் துறையிலில் (புளியிலல் மற்றும் கால் திறை) கிருஷ்ணகிரி மாவி மும் கிருஷ்ணகிரி நாள் 13.06.2019.

#### and a second second

பொருள்:

களியங்களும் குவரிகளும் - சிறுகளியம் - சாதாரண கற்கி கிருஷ்ணகிரி மாவட்டம் – ஒருர் வட்டம் – பஞ்சாட்சிபுரம் கிராமம் ஆரசு புல எனர் 755 (பகுதி) ல் 2.00.0 கெ.றக்டேர் பரப்பளவில் அரசு நிலத்தில் ஆனவத்துள்ள சாதாரண கற்குவாரிக்கு டொடைரடன் Banamites and thendrough and the second states and the second states and நடத்தப்பட்டது \_\_\_ பொது ஏலத்தில் அதிக தொயக கேளிய திரு enero, end a gefleg g./Car questioning. statut statut 2/150 stat. செட்டிப்பள்ளி digman, 632. तता त्युद्धे आये वर्ती -"Dinfered, Casef month & Contr. 101. ma Lik. (ALB: many a, p. ) intran a th ពារពីដោយក្រភាក្រ OFFICE AND ADDRESS OF கற்குவாரி குக்குகை aupmiestelle தொடர்பாக அங்கீகரிக்கப்பட்ட கரங்கத்திட்டம், தமிழ்தாடு மாநில கற்ற்ச சூழல் பாதிப்பு மதிப்பிட்டு ஆணையத்தியர் தடைலிண்ணன் சான்று யற்றும் தமிழ்நாடு மாக கட்டுப்பாட்டு வாரிய இசைவு ஆகியவற்றை பெற்று வறங்க கோகுதல் - தொடர்பாக,

Langement

- கிருஷ்ணகிரி மாலட்ட அரசிதழ் சிறப்பு வெளியீடு எண்.07 நாள்21.02.2019.
- 02.03.2019 அன்று தினாவனி தாளிதுதல் வெளிலிடம்பட்ட பத்திரிக்கை வெய்தி
- திரு எஸ். எம் உறரிஷ் து/பெ. மூனிராஜ், கதவு எண் 2/159 எச். செட்டிப்பள்ளி கிராபல், ஜே. காருப்பள்ளி அஞ்சல், தேன்கனில்னோட்டை வட்டம், கிருஷ்ணகிரி மாவட்டம், என்பவரது டெண்டர் விண்ணப்ப நான் 08:03:2019.

கிருஷ்ணகிரி மாவட்டம் ஒரூர் வட்டம் பஞ்சாட்சியும் கிராயம் அரசு புய எவர் 755 (பகுதி) ல் 2.00.0 டெறக்டேர் பரப்பாயில் அமைத்துள்ள வதாரவா கந்குவாரிக்கு பத்து ஆண்டுலளுக்கு குவாரி குத்தகை வழக்குவது தொடர்பாக 08.03.2019 அன்று நடைபெற்ற பொது ஏலத்தில் திரு எல். எப். உறரிஷ் த./பெ. முனிராஜ், எதவு எனர் 2/159 எல். செட்டிப்பள்ளி கிராமம், ஜே. காருப்பள்ளி ஆஞ்சல், தேன்கனிக்கோட்டை வட்டப், கிருஷ்ணகிரி மாவட்டம், என்பவர் அரசு திர்ணயம் செய்த குறைத்தபட்ச குத்தகை தொகையை விட அதிக தொகையான ரு 1,50,00,000/- (ரூமாப் ஒரு கோடியே ஜம்பது வட்சம் மட்டும்) ஐ பொது ஏலத்தில் கேரியதால் அவருக்கு தமிழ்தாடு சிறுகளிய ஏறுகை விதிகள் 1959ன் விதி 8 (5) (b) ன்படி அவருக்கு கீழ்க்களிட நிடித்தனைகளுடன் குவாரி குற்தகை வதங்க உத்தேசிக்கப்பட்டுள்ளது.

(i) குவாரி குத்தகை வழங்க உத்தேசிக்கப்பட்டுள்ள குவாரிக்கு அருகிறுள்ள பட்டா

நிலங்களுக்கு 7.5 மீட்டர் பாதுகாப்பு இடைவெளியும், அரசு நிலைகளுக்கு 10 மீட்டர் பாதுகாப்பு இடைவெளியும் விட்டு குவாரிப்பணி செய்ய மேண்டும்.

8235.19.9

(ii) அருகிலுள்ள கிராம சாலைகளுக்கு 10 மீட்டர் மாதுகாப்பு இடைவெளியும், இதர

தெடுஞ்சாமைகளுக்கு 50 பாதுகாப்பு இடைவெளியும் விட்டு குவாரிப்பணி செய்யவேண்டும்.

2. எனவே கிருஷ்ணகிரி மாவட்டம் ஒருர் வட்டம், பஞ்சாட்சிபுரம் கிராமம் புல எனர் 755 (பகுதி) ல் 200.0 கே.றக்டேர் பரப்பளவில் புல வரைபடத்தில் குறிப்பிட்டுள்ள பகுதியில் குவளி சூத்தகை ஒப்பத்த ஆவனம் நிறைவேற்றும் நாளிலிருந்து பத்து ஆண்டுகளுக்கு சாதாரண கற்கன் வெட்டியெடுக்க குவளி குத்தகை வழல்குதல் தொடர்பாக தமிழ்நாடு சிறுகளிய சலுகை விதிகள் 1959ள் விதி 41 பற்றும் 42ன் ஆகியவற்றில் கண்டுள்ள காவரையறைக்குள் அங்கீகரில்கப்பட்டட சுரங்கத்திட்டப், தமிழ்நாடு கற்றுச் சூழல் பாதிப்பு மதிப்பீட்டு ஆணையத்தின் இசைவு மற்றும் தமிழ்நாடு மாகக்கட்டுப்பாட்டு வாரியத்தின் இசைவு ஆகியவற்றை சமர்ப்பிக்க வேண்டும் என திரு.எஸ்.எம் உறரிஷ் எஸ்பவருக்கு தெரிவிக்கப்படுகிறது.

 உரிய காலத்தில் மேற்கண்ட ஆவணங்களை சயர்பிக்க தயுறினால் விதிகளின்படி உரிய நடயடிக்கை எடுக்கப்படும் எனவும், தெரிவிக்கப்படுகிறது.

4. வேற்கூறிய ஆணைங்களை சயர்ப்பித்த பின்பு குவளி குத்தகை வழங்கப்பட்டு குவளி குத்தகை ஒப்பந்த ஆவலை நிறைவேற்றிய பின்பே மேற்கண்ட புலத்தில் குவளிப்பணிகளை தொடங்கவேண்டும். தவறினால் தமிழ்தாடு சிறுகளிமச் சலுகை விதிகள் 1959ன் விதி36 (,துன்படி உரிய நடவடிக்கை எடுக்கப்படும் எனவும் தெரிவிக்கப்படுகிறது.

AL Sauma Kur

algogamela

1. Canu

Demonstreit : rion ertenden up

/a\_softence (Seale/

டும்/எம்.பிரமாகர், மாலட்ட ஆட்சியர், கிருஷ்ணகில்,

QUIDIER

திரு எஸ். ஸ். உற்றிஷ் த/பெ. முனிராஜ், கதவு எண் 2/159 எச். செட்டிப்பள்ளி கிராமம், ஜே. காருப்பள்ளி ஆஞ்சல், தேன்கணிக்கோட்டை கட்டம், கிருஷ்ணாகிரி யாலட்டம்,

DHANASEKAR, MILLIGAN ROP/MAS/225/2011/A

S.M. Harrid

a Gran Gi Janne Barri	THE REAL PROPERTY OF THE REAL PROPERTY OF THE
	கிருஷ்ணகிரி மாவட்ட அரசிதழ் சுறப்பு வெளிலிடு அணையின்படி வெளிலிடப்பட்டது
	மாவட்ட ஆட்சியர் அறிவிக்கை ககண் மலுமாகண்ண் தன் சடலும
an gargant 1	கத்குவாரி ஒப்பத்தப்புள்ளி (டென்டர்) பத்தும் எளம் குறித்த குதியிட்ட
	nousine# Skip annuff prot > 07/03/2010
sillation (colorador	duail indexa Guada
the station of constitution	வட்டத்தில் அரசு புறக்கோக்கு நிலம்னரில் அணக்குள்ள சாமாமாக கத்துவரி விரிய பிடியான வேலான சாதாரணாதிகளை வெட்டியேற்றது! செல்லத்து குறியத்து குறியல் மற்றும் நால்பர் பிட்டிய மாறைகள முறக்க குடி முற்றினைபே(லட்ட ஒப்பற்றப்புள்ளி (டேவட்டி) விசல்லையாம்பா வாட்டிய பிட்டிய பிருந்து ச
WEREN AV . 0.600	படு அப்புதாகு மிருவரியர் சதுகை விறிகளின் மிறி மன்படி மிருஷ்ணம்பி மனடி, பார்க இல்லு பர வரில் குறிப்பேப்படுக்க அரசு முல்போக்கு நிலங்களில் அமைந்துள்ள மாதல்யாட்டு நார்களில் இல்லு செல்து மடுத்தும் செல்ல பென்டிருபன் இணைந்த என் முறையில் தலைரி ஆர்களை உரிய பாருப்ப புன்பர் விண்ணப்பில்லர் 3 செதிகளில் மிருஷ்ணவிர் மாதல், ஆட்சிகளும், காரிக்கல், சேல் சால
<ol> <li>Gina administra administration admini administration administration administration administration</li></ol>	வின்படி விணைப்பிக்கப்படும் தம்பத்தப்புக்கி (டே.கல்.பி) கிண்ணப்படி 1978 ஆம்பட்டை?) கல்மும்பு சின் பின்றுகையே VI-ல் குறிப்பிடப்படுக்கு புதைத்தில் இருந்த வேணிலும் மற்றில் சென்னப்படிய நப்பு வெளியிட்டின் இணைப்பில் தெலிக்கப்பட்டுள்ளது. இணைப்பில் பிரசுலம்பை பிட்டிய கடல் ப்பட்டாத விண்ணப்பங்கள் வற்றுக் வெளிக்கப்பட்டுள்ளது.
	G. and I distantialized and generate applease. Survey of prove of an electron

6. spördalsand (ö. om.) i damministeringen generige speriete. Someyn generite och detteringen ungel gågene fördarennet uddu iforsinst gröck detterin geförs försterille ordet. 2. A. Appendie digebor för schlass udgel områdgen gener fördaget appendie dettering förstering av i some in senten i sperieteringen fördaren etteringen ander fördaget appendie appendie appendie för some i some i some i detteringen Gelesier Orleng.

1340/02 /09 (0.02/01 2-4)

 $T \in E$ 

S-MACON

5 ஆட்டவணையில் குலிப்பிட்டும்பா அவரிகளின் குத்தனை மாலப் முத்தனை ஒம்த்த பத்திரம் நில்றில் பில்லால் உல்பிரிரப்பு முத்தனவே அன்றியை ஆக்குமை எழுதல் கிலைக்கு காலப் முதல்கு சர்தலை கிற்றும்பில் நில அன்றில் பில்லாம். சேத்தல் இன்ன சாதாரன வந்தவரிக்கு 10 ஆண்டுக்கும்

6. நம்பத்தை கர்கள் (டெஸ்.ச) விள்ளப்பார் நாது விள்ளப்புத்தில் நகாரியோ மொத்த தக்கை கலைப்புதல் குள்ளால் இது காரியாக இது குறைப்பில் வள்ளிற்று மிறுகள்ளால் குறுக்கும் கல்தில் காரியில் கோரும்

7. prozist. "gjulick, ent "gjulick / segjard) danistickich, negard neistelike, segretik gardeli symmet gener Sudegst (udduse udge entrodgent) segrene genet unersaalde selfekt Oristen Seine syddige entform futgerenederse grade Genetics: gjuligerene genetik met state in derender State (oristen Seine syddiger oudde ender futgerenederse grade genetics: gjuligerene deren derender State on State (oristen Seine syddiger oudde enderen State of Seine Seine Seine Seine Seine Seine State of Seine Seine Seine Seine oudde enderen State of Seine oudge enderen Seine unge enter Seine unge erste Seine unge Antheisen seine der Antheisen Seine der Antheisen seine Sein

It Safles opplicitle, sensidiargaligget unitiege cheterriadeant al. So weath, get thread prime prime spickarets Order pressenti digriperable analis, get flat pressent sources della 20182 protect ante deserve primare opplication 11.00 methos approxiding desta ad datacia, genetize distancia deprive distances opplication opplication are easily estable assay Construction opplication datacia, genetize distances desta administration opplication are easily and a stage construction opplication and active genetized and a stage opplication of the opplication are proved dataset genetized and desta datacia datacia factoria factoria.

B. Gutlan agdüülür, problek gelezitatügeteli (Q. am. 8) allementizakant disultativa çanlanıt genelizere erretilmek genilgenildu. Gurgy und elle, totşik, eve pravakana geper Godge dister estatarinali, genelizere erretilmek allementizationel (Migge utbilditatoriju). Or anti-it allementizak genil Geneticatijetter varigani erretilmek gening und genek Genetizir, azalığır.ca gebenek Genete Sildit etgi gebeter galiseter estatarinali erretilmektiri. azalışma erretilmektirile erretilmektiri. Başana Genete Sildit etgi gebeter galiseter estatarina erretilmektir şahışma terişkanın Oşmanana erçişişeti. Galiseterili gebeterile galanışma erretilmektiri.

10. Gağanıtuna antiGuga Gunici / nu distantizioni, 1997.gui april all'arti departia epore all'ant, universi atgas sufficient (l'analidageni atgas gregis@Agane) ell's 1057 attas dan en address milicit. Seter paten distantementine, infoldance (i) antidatilità musici addressi elle gunerati incitatione).

11. Ellen ormalis, gerden) gehähnen öhnellandet, dururfört, gehören siger som sinderen siger ander som sinder gehörer som sinder gehörer ander gehörer ander som sinder gehörer ander som sinder som sinder ander som sinder som sin

12 allahanikarat yaCang gamilikasi sabisalku on pintakarat dimenikarat ingenetikang gamilikasi sa samilika tak na samilikasi dimenikasi dimenikasi ka gamilikasi tak na samilikasi dimenikasi dimen

14. 1055-pik apato policer@ Egendia rayan didudki sadijate america erroristaterezionen andiade s.der america distanementensk petg Opligg Garek. Det produkterir! Correctitation a fuljenetitation@ applictered@& ellekentask applike dags didust stags adams Coloniane et elluis Oplikerg en upgarst endColei app stagdGarekeice, onCorp.

8. H. Access 4.9

aubemi ogawa 23 B-Silver Bill 400 elfanii migyin S

### 15. ஒப்புதப்புள்ளி (டென்டர்) மற்றம் எம தீபத்தனைகள் ப

 நம்மொகு ஆயரிக்கும் இந்த அரசிதழின் நிற்றேக்கையில் தேசிக்கப்பட்டுள்ள இணைப்பு VLல் வரணும் மாதிய விள்ளாய் பழாந்தியிலு தளித்தளி விண்ணப்பிகளில் விள்ணப்பிக்க வேண்டும்.

2) நடப்பில் ஒரு நடிதற்கு இரண்டு குணரிகளுக்கு மட்டும்றான் குத்தலை உரியப் வழங்கப்படும்.

3) இந்த அப்புகளையில் குறிப்பிட்டுள்ள தொரிகளின் குதல்க காலம் குத்தகை ஒப்புத்த பத்திரம் திறைக்கும்பட்ட முளியிருந்த ஏற்கனமே குவலி குத்தகை பதுக்கப்படு குத்தகை காலம் முடில்று வாதாரண கத்தவரிகளுக்கு 5. ஆஸ்டுகளும் புதியதாக சேர்க்கப்பட்டுள்ள எரதாரண கற்றுகளில்குக்கு 10. ஆண்டுகளும் ஆளும் குத்தகை ஒப்பும்பத்திறுத்துக் குறிப்பட்டும் இருதி நாசிய குத்தகை காலம் முடியைப்பும் முத்தகை வாலம் மர்காரண்டுக்குகொண்டும் திட்டிக்கப்பட்டனம் குறிப்பிட்டில் இருதி நாசிய குத்தகை காலம் முடியைப்பும் மர்காரண்டிருக்குக்கொண்டும் திடிக்கப்புடன் குறிப்பிட்டில் இருதி நாசிய குத்தகை காலம் முடியைப்பும் மர்கான வாலம் மர்காரண்டுக்குகள் திடிக்கப்புடன் குறிப்பிட்டில் இருதி நாசிய குத்தகை காலம் முடியைப்பும் மருத்தை வாலம் மர்காரண்டும் திடிக்கப்புடன் கால் அந்த

4) igited weater (G. mit. #) all and an exciting a st all marie, and any general grant and an and general gal.

(.a) digitu sugeta (jumng elistemtusk att.mmana (j. 1900/-i.anur Gatu sam/Garmonnu (yamiti) yaniti). vytagos sing Gadar manetastari, anididik umuti, gitifuit digependell umuti, it genteethe raskitek Gautta Gatu (jaminuka Gautta).

(.g.) Germe conclugiQuerene (Earrent money deposit) rg. 25000- (guere @guelemaduerithe) in: (jub)closver double nonstances spages gui destructeriorituit, entellible errorit, gui destructeritie concluint annut, is guelender uppliche Daulle Outge guerende Courtigit, guteren aufter errorituit Gueren Courterio Guerender Opposition Guerender Opposition (guerender Courteriorituit)).

(B) pintarantal (A.ant.) allahaningkiki adhigata Gorga pikana. Genasiki 10 opalasi Oprasidarar Bai'u morfamum (yaranti' yaridan.) tami'u gilikut Argahaniki muu'u i gadaatki uzalikis Guuliki (Guuliki yar Galumyanikatur), askabita Oopp genesia duastijik.

 in) unmail... anthuna methu anthuna diabantagenti / shagenti Gergamidan galangi usingan maGan Operi in akan mentanggi using panaka minantenang garam a gyd anthunggi usi (gyda alki) ppada Operialita Guuntich.

- Approximation growth and a state of the second secon
- ແລ້ກອະດີມ ເລື່ອການໃຫ້ງານເຮັ້າງອີງແບບນາ ລາງຊາຍໃນ ໂດຍເພື່ອເຮັ້າ ແລະ ອາການຄື ແລະເຮັກອາດ ລາງຊາຍເຮັ້າ ເບິ່ງເມີນ
- ii. nichting au, affreijuur a effentemichtegts opeurft michesen gegung effertei.
- diamoniagengdog nafta odesanapter unais. gjilleonio sigrimiasis. Generijada antisud dopano (pian emijikaji aping apinad pipano pinan minojemer apanen gjil artigeprat (panenialas, fumi)(pit).
- wigunar adl Grigutzba analdan) zabiegi niganariad uni-0.20mm mili zabieni (zabieni mil) andiziepeck (Smarkadus, Guark@k).

50 umgdöl üppgaren andge Genetiumfest jurge/G Geducta's elleterritationen, Øgd/dilamine.va elleterritationales's end geducter analogi@genese gr.25000/ geducteritationen Gutty enterfacement isterritationen gedülterritationen analogi@genese gr.25000/ geducteritationen Gutty enterfacement isterritationen gedülterritationen analogi@genese gr.25000/ geducteritationen Gutty enterfacement isterritationen gedülterritationen analogi@genese gr.25000/ geducteritationen Gutty enterfacement isterritationen enterface gedülterritationen analogi@genese.com/ enterface/geducterritationen analogi@genese.com/ enterface/geducterritationen analogi@genese.com/ enterface/geducterritationen analogi@genese.com/ enterface/geducterritationen analogi@genese.com/ enterface/geducterritationen/ Genese.com/ Genese.co

6) spiedanopriel/Q. min.it) charanticainet hops plat generalizany, at faither gaining spinore themanic officiality operation areas. All that approximations are particled and real tool general depoint of physics operations areas. All that approximations are particled and the second operation of physics operations are an exception of the second depoint of the second operation of the physics of the second depoint of the second depoint of the second operation of the second operation of the second depoint operation of the second depoint of the second operation of the second depoint of the second depoint of the second depoint of the second operation of the second depoint depoint depoint of the second depoint of the second depoint of the second depoint d

C MARCHES

7) main schonwicking anneh andrend magning anneh in sim same guing in the second se

0) (vyljúčki, seredla (jalijných svýtičkým diserentiaciost uroda, pačiňať jakový zmipro záklazné prosleka (100) svýtejst zmita uroda, jejíňak zmiprovského 2019k zavitý tertů diseret (jezek zelejstve 1100) tertilova alifyzitych (zereživání tertilova) (zereživání tertilova)

9) sjördspörstell dieterrören und die ogs Geringe prösent spelant ogs Geringe generation systems Opressens Gregels einen Gerena and Gerena and Berlander (1956), met generation systems aller dieserversiest Gerena, syden ein einforder in generation (Gerena aller (1956), generation systems and the employees and the system of the system

(a) participation of the second state of the second state of the second seco

sensis, and their assenge and and some approved Galaxies, conclude or Galaxies 111 Challedgades elliption (association), elliption Coggest earlier Grain art spitConey elliption (association) and the arts, melliption of G. whit Openes and and apply a glow's Garmania and Carls, not Dear select a sublicity and the aufdammennin end granning and antitely and the second and an a collicit.co. (Inter extrans. (G. ant. P) Operations officeration (Destin spinited (G. ant. I) allocations nummes despicable adams Gaussened antipologie Subara shereeringerphanesis gills and dama collecters a construanala, gilden yang yanan yanan ganalan hundu yana yanan anala yana anang yana yana yana schulgdarde, maarflikes in Seb ingefanlig speek waar minnens Openen Gree provisions milleleringen gestenden ndama Alarima Carego par adana a pedagtana fanfu jurea adultana Gant, galama ganflaga Ganta mingeneration of the second second state of the second second second second second second second second second speck factoristic aplains a manual Operation provide end adulter and Corean deposite meetings financials, auflatate manane Oprova con admitistically auflinitate mananed Oprova policiticates admitisticities, auflates of Oprovador October Areal policities and concerned applies and an average grinderpil Gains sid grad a gelGuniusza's ag af. Quest (Apablica's gun general administra Care is's Opennalish oppy oppilling Opennalisant Dady waterforcementalises / commutilises a company. Surphills Security's peterg Gaptad angle mangle mange and / Daniel the Deleving angles addresses millens and provide days, prophy amountidation in the second operation of the provide states and the second s 1978 pen generate Oper May 14 Agenty generative all and the Arthresis and the second statements and the second statement

8-11 400/8-14

æ

cyan udgeb außens werböhn + Sick proph. Judius in cost / Grant & Gols, score public objections and and Organize discontrastic general algebra articiph. and / Grant & signif Ontories in public disconter 10 epoint Optimization og (funtionystiget Organization Bourbold, proget incode) only / Ocash ± spigetDeductin() public generally generally Optimization (gluppin Ontories and Optimization).

123 East Alging Shateman and

INCM R. How .....

 இத்த கொல் வற்றுக் மாஜனையில் கைத்து வொன்றும் விண்ணம் தான் கன் அன்றும் இந்தில், அன்ன வருளான வித்துவற்றினால் வழக்கப்படும் இந்தா கணன்ற என் (PAN - CARO) ஆட்டையை தெற்றிருக்கவேண்டும்.

(ii) Sita distar norsky national subblidge Ocedick upget find Cannak Qannakas 200 aung nywer udenu digsperiolit uraci, uddien upget astindants, prem Studiesk gentagsky nywer uddgensferere geftasion (jene TAN No CHED05905E et d) a the negatoredidgen Organistic yet epen Organistication.

(ii) Gagai addene s.fluit Gala distant sutherisaner e@date Grein Greitgantdat august d'.()Gen galderiggengets Gegidgefielte dellaré Ganzandat dig 200 egiés neuron sell Ganzes. GegidaGenetição.

6.5 Organizations a fluck Grins Online's and hudsamer articlass' Grains Gamingananday cargood ALO Grain Sub-Configuration Grain and Annual Annual Annual Annual Annual Annual Annual Annual Control Annual Control of State Control and Annual Annual Annual Annual Annual Annual Annual Annual Annual Provide Graining Control of Control of Indus ) meetings and 272120000000 di Grainal Provide Graining Control of Control of Indus ) meetings and 272120000000 di Grainal Provide Graining Control of Control of Indus )

13) opg guedling up G. mit. J elementski at Germetikking und Gette energik perinspiliteres redsing opg distantion of the set of t

10) minimaling @Sdua a.ineffdomingin angelog must give UP-13/2012 understell (JI) some 1000H 10020/2008 gydiansighter ofge 27.07.2012 gyntig angelofficator gymenearfieturysci, givernment men (anterentioned 28, Garcian egilicanome and anti1011/47/2011 - 1A 1021 graft 18.05.2012/straysci, generator men (anterentioned 28, Garcian (minibilityping prot 05.04.2015/min) 1050h angelighter generator generator men (anterentioned 28, Garcian (minibilityping prot 05.04.2015/min) 1050h angelighter generator generator men (anterentioned 28, Garcian (minibilityping prot 05.04.2015/min) 1050h angelighter generator generator men (anterention) (generator (generator)) (minibilityping prot 05.04.2015/min) 1050h angelighter generator generator (generator)) generator (generator) (generator) (generator) (generator) (generator) (generator) (generator)) generator) (generator) (generator) (generator) (generator) (generator) (generator) (generator)) anterention (generator) (generator) (generator) (generator) (generator) (generator)) anterention (generator) (generator) (generator)) (generator) (generator) (generator)) anterention (generator)) (generator) (generator) (generator)) (generator) (generator)) (ge

15) addressing Openeor Gall, prophy general general schede a strain a special product and a special scheder and a strain of the set of the s

(a) Distanti, and James Origin Connect: upgared and address for and avoid a set (3)? corrections Ophilogene address scheric Statistics and an address Contract, providing the contract from Options Of updated upper annealizing group (in specific a set of the contract to descript).

Birms. H.S.

பதில் இதுகையற்றின் /இத்திய அரசு எற்றர்குழம் மற்றும் மனத்துறையேம் மும்பு என்தேது. தன. வின்மை சான்ற வேசி வின்னல்தேது அடையின்றை சான்று மற்றும் தமிழ்தூடு மாமல்.(புலோட்டு காரிய இன்றை ஆகியவற்றை பெற்று சும்பில்க வேண்டும்.

(இ) இரு யதில் பல்லையிலுத்து ஐந்து கிலோகிட்டர் தொலையிற்றுள்ளும் வளவியல்கு எண்ணவல், வினிருந்து பல்ல வினோகிடர் தொலையிற்றும் அண்ணும் அண்ணில் ஆன் வந்தில் அடை கற்றுக்குழல் ஆண்ணைக்கின் முன் அறுவரி பெற்று வரிப்பிக்க வேணிடும்.

(v) Qadu yuun/mentindep eperenciji.04gdg udg ditemt i. k. Summulijigat gravjaater gemilacijin everdening Qadu undu Smukgepti digigi (Standing Committee of National Board of Witch) den dialaes energ Grigg matricide Country).

(க.) அங்கிகரிகப்பட்ட வரங்கத்திட்டம் மூலல் ஐந்து ஆண்டு மாலத்தித்து மட்டுமே செய்வத்தக்கதாகும்.

(a) Capanin, geometriane subligativi oggenijka georf gebaa opid maais gelikani gemeeksteks geleksidenis, seneksijis dage dagendit maais nigebage ordist alle Sig geometrike hukgeni onde sigeged ander oder 10 geometrikele Siger and dage of gebaget of a subsection hukgeni one sigeged ander oder 10 geometrikele Siger and dage of a subsection of geometrike mang gebooks gebieks, and Geologichen metrike seglerek armits, gebiet geometrike armit gebiet. gebiet dage gegen and alle dage dagene so sectorie siger alle subsection armit gebiet. Siger and a gegen and alle gebiet armits alle subsection and generalistic armit gebiet.

(in) effection couporable acceleration because and a second acceleration of the second s

(2) Jarvi migana gürdaladek sont Dataugh Garonaria Shawa mar 156 instandard.

(g) anti-go which is wanted in the second of the second of

(ir) armiti, gridlar ganaralish gridlelic (altar Gandar gridganes or higherer or total Gegriddeauberar grow arout.

17) getning militali, minidikani Gebauk, generalismet until, gulfinkut militalis andered until, gulfinnik suptativit, maans s. Aub ray Gelauks'(i) gash Gryndebi generalig Germanigel geneden general Geographic constable Gebauticali.

10) Bighanit, geometrisoner gebons dig gescht gebanns gebons gesonnt plongelogies chardes geordVendens Optenis families gescht gesonnt gesonnt fregelaufgepart geordlessel George ander distante au zu gepaßlicht wehnt Gest-gebons oggebon of schipterit digende ogsiss alldast under alle 20 george a die gewassene eijdast of ogge at gebolies is negatier is negatier of skale offic.

19) geneff gekammekken Summer?: Gorgin gekamme sentektöpgenne selle av ennöhl Gorginser in Gegeinskops gekammekken Summer gekammennet forder, gemethölt Birging of Stagekünster aufgefölgen Apprehendelige 1950- genter an allger() Apprehe regions of genetikt gelvander zur gefölkt. Auf Gela alldgesterplan, Anhulig all andres Gregele Gregele Gregele Gregele Stagekönster Apprehendeligen erfölge Gregele Gregele Gregele Gregele Gregele Gregele Gregele Gregele Gregele Apprehendeligen erfölge Gregele Apprehendeligen erfölge Gregele Gre

20) ediammand seifering ungest gereffiziell Geita Gamperidaut, gereff Geita auflighte gerefigielte austrägsmit figt ungestigtere proskopt genes glutiget unterlaute unges orrivationen. Provinsion generation aufligenden ungest Gerein Guutiget.

Bootherport and in the Contracting moment, there are and good give contract officer.
 S-H.-HOLAN

nonlyinnungant, ihn unges Ognamafkall addiest, spretninnbadent, pilvinnungant Ore Schlag and all a spinstering and spinstering

92) குத்தகைதாரான தேற்றுறிலில், நி.த்தனை கர் நான்பல் 1950ம் ஆண்டைய நமிழ்தாடு சிறுக்கில் சமூனை மிற்கள், என்னான வற்றும் கரங்கங்கள் (கேப்படுத்துகம் மற்றம் முறைப்படுத்துகம்) எட்டம் 1957 மற்றும் இரக அரசியுற்ற குறில்படப்படுள்ள சிறப்பு நி.தனைகள் வற்றும் அரசால் அம்லம்போது வெண்டுமைப்படும் ஆணைகளும் கிறிகளும் கட்டுப்படுத்தும்.

23) Guiddorflatal) applace(3) guadarflat adama arash mianperjanga Ganad(3) adama applace), menjalon tosi di yanin, far poloni adama arash upiddanin. See uni. ngi adama arash orginchi adamagettari adamada afi. Inci, undanin midigurer a fusura Ganuti, n dali ngi.

24) 14 வாதுக்குப்பட்ட மூத்தை தொழினால்கைய மூலலிலாளில் ஈடு குத்தக்கூடாது.

25) Eds andajbi gand adams a fundience aghibinization hunder with a star adams in a (b). mentioner them, if you are degreening periors fight mudeter, fileday, officiers fordeday much optioner unjuffer, and, ..., Africades adams a star.

20) Blance espiratologicali approximation and the section of the American Statement (1996) and the section of t

27) Gediffdarst opmanufan, ursuli, andagi opmanufan, adhila Grissina.ng gendlagdag sanug tricdarigidal allafamitizinsi dine dati Subpri ajamaruk pj0144 ajan ang dinimutizana aggita () ursuli, nj, diapri 1, mjune foraliteksiooli, gdda ursukGe@difipst edg Gring dinimutizinat amonoung m.gg dinimitizina aggita () amonomp ursuli. gj/diard foraliteksiooli, foraditeksiooli, dimentarizatie urid mentarizatie aggita.() amonomp ursuli. gj/diard foraditeksiooli, foraditeksiooli, dimentarizatie urid mentarizatie aggita.

20) 10006 ஆண்டு தமிழ்தல் சிருகளில் சதுவை கிறிகள் ஆட்டவணைப் பரவக் (க் கண், தன்னை தேரைக்கு தேலைகளை அணித்து திருதனை புதில்லாக கேங்களே, திரைய மாற்றி அண்கிலின் மாமட்ட ஆட்சிலத்தை அசெலும் உண்டு, அத்தலை புதிற்க வுகலித்தியனின் ஒல் வர் வர்தும் தவனி செய்ய துதிலப்பட்ட மரப்பிருதிற்று. என்றை அமையல் செய்றி, அத்தலை புதிற்க வுகலித்தியனின், ஒல் வல் வர்தும் தவனி செய்ய துதிலப்பட்ட மரப்பிருதிற்று. என்றை அமையல் செய்றி, அத்தலை திரை விரைகளது.

(25) ლბილი დსიქარამემიტით დიილია მეგარ Gunghe თუგელისი ირას 1002-ი მშიც 102-ი იქც თბელიგით დიდ Genta Grandin დმიწირდ დმიწირატერამემის მალი მფილიიში დმების იძევნ ითრიტელი გოილ წისტვი გვითიაბები ასამ დრათ ბა მათიწის.

30) påljar@ Apadha apatha algönet 1995at alig 20(1)d somrungshalter (östernning gegölgerin tipstögölgslegsleg ingentin förs. Gradhara 300 där opå därar menningsforg 10 där, geö föra ereminent och a sinne reglendig geninent, distratio ormigant, Oprisse@utl (romigant, orminningsforg 10 där, geölgerins oprin, geline mögnä före Gang Ganggönne geölgeföre geörendagigdag Gandeland gengenni i somrungsforg) oprint (österning geölget geölgeföre) oprint og and geölgeföret geölgeföre för ereminning som ereminning oprinter (österning) and geölgeföret geölgeföret geölgeföret geölgeföret ander alle som ereminning som ereminning som ereminning (österning) oprinter ereminning geölgeföret geölgeföret ander alle som ereminning som ereminning som ereminning (österning) ander ereminning ereminninger ander ander alle som ereminning som ereminning som ereminning (österning) ander ereminninge ereminninger ander ander alle som ereminninger ereminningen ereminningen (österninger ereminningen) ereminningen ereminningen ereminningen ereminnen ereminningen (österningen) ereminningen ereminningen ereminningen ereminningen ereminningen ereminningen (österningen) ereminningen ereminningen ereminningen ereminningen ereminningen ereminningen (österningen) ereminningen ereminningen ereminningen ereminningen ereminningen ereminningen (österningen ereminningen ereminningen ereminningen ereminningen) ereminningen ereminningen ereminningen ereminningen (österningen ereminningen) ereminningen (österningen ereminningen ereminningen ereminningen e

31) தீல்மாக காரணம் மற்றும் பொது தல்லாக கருத்தில் கொண்டு குற்றைக்கு லிடப்பட்ட பற்றிகள் பின்னர் முன்றத்து திலையில்லும், முன்றி குற்றுக்கைய நந்து செய்யைம் மாலட்ட ஆட்கியருக்கு ஆசிகளும் உண்டு.

(2) edamsprot 12505 gen() alkjør(2 degenfa ogen alkjør(2 degenfa ogen alkjør(2), under alkonski ogen alkjør(2), under alkonski ogen alkjør(2), under alkjør(

MACON

Buisdani agrawa

B.Bigue RA

ų,

3

33) gynefil egigana angelaszat. (j): jejke organise adamat eganil Gotzadá edizzán ya súr réceptes gyzető mindig gaja oljá argolasza antango

34) applied s12. gydanau s fladdling Organiani upper gent some gent open af an an an application (application) and an application of the system of the sy

351 Bulannaert menthesi Gog ungelen ungelen autgeben autgeben dir Generatig dir Generatig ennen Gedelening Gelungham Goden edgebOntunio@ege et gestemaart Gegeldu Generatig meter aganet Generation).

26) ფარვითიდის, ყინისთ იიუვს აღისიკვით, ვიითი ცსახვას კვეთითატტმი კით ფანის... აყილმი კივისკითას 40. წარითით კისინ. () თაისმანი მათის(მს. ფანკითიდითს იწვითნისს იწვნდ Goolegub თაითისგი ან კივისკითას 40.0 Goot(Data, კვერი) მითისტმა კერვით არჩეთ. წვნ მიქსის კისინ.() თანიის ითისთნ.() გიინიის აკრვითით იწვნდ წვნდა მითინულებია მთიზე ციადებია ყო რ.() ინის თითბინ() კათენდრა იმისანე წვითია/ბით მიფისტი ინისთნ, რეგმდა მითენიდებია მთიზე ციადებია ყო რ.() ინის თითბინ() კათენდება იმისანე წვითია/ბით მიფისტი მისის, რეგვიდიინენ ყონისთნ სახვის ოთისთველია, ვითით წვინდერს, მაფისტი კვერკითისინ, სახვის წვიდება წვიდება მითით ითის 40,00 კანსთიტებს აკნდა სახვის თინციანელება წვიდება სათხება.

37) phijash Guydor ng gagolopostal (b) at antiok Garub() Groupsk annoniosi galopoloihpashokas gangaga mandu atlingk@elegens eginiz.() a fio e() ddimo a fiu gguesharek mataginiz.() genesk shidaka git.

(B) refliction regists and objects approximal galaxy expansion against and an another and an antidates. Contractures and an another and a second of the process and an another and a second and an an an and the formation and an an an and the formation.

20) April approximate and basis Oncerty's faring digenerative Converting Gardiget conversioneer ged basis approximate and approxi

(0) Supplement/Cash a star andoné jubili Geimite nalisé jubigi papita égyétel () amar Garjun, Der (Mexis i agéne fan Agendus Gereit): Gelegi armir a Amarangia jubigi artiteti édite saja Geimite): régit ganit adamant utaj Geimi jungéne. Galiberteri (3).

81) mater-seriel galdency pages confide cover a figurational factor endered and a subsequer star mine self-state and, some great finality appointed or subsequences where the state of the subsequences formation against indication (for cofficience control in Gaussic).

421 gen algit med. geinen genill ogene eitet ett daare absöhnist öden algit geinik og att Skak der mis der inngshak gesternengenge gebenngent miljersige geinike Geschilt, geinen anngölten geing andgelehenter dent ped gebennen met Gabbelleret sprächt eine gingen månmagetent Gregoligie Semitjet. Baueren eldekningst gespährgest Gregoligie-miljeb

41) editoren fil finnen fijfstel und editoren einen sone Onderfan Gedarden, derge-gelen editorenen gelen artistifsten ander deliteren under One aften musse, geletzelen geleren ander egit Germanisten eine artistifsteren ander gemeinige Onerenengen geneine Gedarden under geletze einerengelenen eine menfil underenen vilgelenenge och geletzen einer die angestanden geheinen geletzen geheine einer eine

44) pasana milani parani appoilance ditangi Departiti patana Grena

45) generative animous signifier the set space of service, and the first producting

Any stage-off salams willing equivalent, defect palestation apressing up rapplets according problem grade and the propertient of the Orient, Open approximation of the statement areas in the solution deriving search processing. Access are publicle whent a sectory fight lattice of advances from the sector of the deriving

41) or min flammetik on metaafut fathi menfagei fikusi sider gineen / gestramme gesterenen filosigade Grouts care Gallindard sener fig gebaue a flat againge la sener o sy forfet my fat filosoferen a

Stricon

N.

Full of the state \*\* Transmanne upinisten internet willing frank gradien in analy internation (10) mptinite's untrive get that Greenigrap men magness Ogreen, magness arout Gereige effectives millionizate galant communic party Genta Genulli mudaji papper arnat uppgat umuffantenet@u.

49) adaptesant gainthilst sidemation Opeflante Opflahay contamilda, sidematodooit straigh gen, another (c. rinetin gaunfilerin Genetich, unterenderen stadenen erneb gegangek gerigt Genter Genetik geing oprodisiedination

50) indgenodes exprint(11.), neisporthable organizer admit, sci@dasi, edam admit, geldindend .3, illeasementer nitmature a deal of Grandina Lings

51) manshila Dasy muddy adjamar a.m. in gelidareti Daga Dasy Gray alifammanashi i (Licanced Explosive Omilier) DespOssingCosmon Counterpash Omiligs analigs Daily Desp Desp Couplinatest A(Liconcost shot Firer ) Garantig gamering segments that generate rate and the day of the second se

52) georfidit represent to adductorer Constill general () Cospilation Cassifid. Addition of any a conversionmen (Rig Bore) Gaunat(B gauen/ALQ Gaugemodes, Lings, analignates alleureus glassiast, Gauge/Gaugedant uningle thought and multimorphic strictly suffices spice make they made themight.

537 அரசு ஆணையர் புளியியம் மற்றும் வரங்கத்துறை மற்றும் மாவட்ட ஆட்சியாம் இது தொடர்பாக விபடுத்தப்பட்டுள்ள information and an an Of an Office and a statement of the second of the second and the second an

54) 1981bi guniyat GulundiGopei mustol OrmGanpatali, 1928 gul guniyad adunti ngelopak aduni, 1885 and another states and a state of a state of a state of the indensigned authorizati Gan's rithing Gaudilarin Countribit.

55) geometrizatio dammas Georgia Georgia anterinari subgete filter gualmangalege alla singe concerne species and a subgeorgia (55) ministrangen für ophis finner (jub, gangley volumenteligen gerne Gangelaumerge,

90) georffanfië gedair, yedair, geraid aggé d'ornel ungéanfié annus gy umbig, fais erres gy conf sint unreparts Only mailing and the scores.

5.5 generated in genter protect, second graph forced unprovide serves and second and a second and second and and an and and and and and and a second the second terms of the second seco

50) gauni Ogor inner generation omlinent inner 6:00 ween generation (0.0) ween untradice. Gaund (5):

10) when when a principle update of the second to a phone product of the product care of gigs rinners acceptual personal error. Careerright

un philadalacian, annia de's galating geral card Cartacian, Geranigia galasan arayada galafadialacian upita di adia militica ganata da militarra sullatera ganil Onia Gaangelgeritat, Andrata, antes der militib.

(11) indexes the Activity of Stringground present 64/3014/sufficient prot 1425.2016 control (1, or activity) and a section of the section of the

62) specifi systems generation self-flores (Notice of opening) (glafbic game Collegence, marking anything sergenning gener (Dissings) dan manying wahiling Geometrikk

(c) generations and the second second as the second as the second s parentitio campional Glossi, size Campiologic

64) ლილმის ალემაშის recorded. Gal, novel record in Standard Group recording (Programming) southers: Gradua (Barchillo):

(5) specific could in altitude ages minicant in gener an erasons gitche gave Greinerten metrice areas surgenesis great (Budgat and against department) server, and and an approximation of the based of a server inglishe margin distance must enderstande pro Gorgounies

18,00001.4.5

Building communa

NOV 2019

-

ł,

### Splitaneoust -1

t 0

## regroue adjound ucyush.

## (1) dission diff masses finition.

## when it will us

nu. weet	diprind	9.000	Oundes settin	ருமாரி நுத்தனை வழங்கும்	www.cluic@	acted acted (tealin_igne)
0	(2)	(3)	(4) (Qand d. e)	urðu (5) (മുള്ളർപ്രർ)	(0)- -3	(2)
1	utes.e Angeolandell	63/2 (cond) 204 (cond) ()	9.35.50 7.50.0	3.95.0 2.50.0	fina adamligati ana misina aga	DI 5 ≫α(U 10

## maganame milla

nı. yıml	dipmaib	ar strengt -	Querdas * Liečių	குணரி குத்தகை வழங்கும்	ஸ்கைப்பாடு (	gidgenis access mgs.sinet)
(1)	(2)	(21)	(4) (Oppdd_*)	لمبتلغ (Generation) (Generation)	(0)	(n)
	Georgeon Co.	7/1 Sum/81	3.12.0	1.11.5	daya memberak	9 10

7/8 infigula 8/3

## (ii) per means dancist

## DIS# MILLIN

an. cont	denub	100.4	Quertan Geog	குவாரி குத்தகை வழங்கும்	@ww.inenie (	indama ianus ngi naal j	
(1)	(2)	(31	(4) (Gggddi.f)	(5) (0)(0)(0)(0)(0)(0)(0)(0)(0)(0)(0)(0)(0)(	(4)	(7)	
*****	ngjangi Alapik ngjangi Alapik ngganj Gangtonstaft ngelaparasis Gangtonstaft ngelaparasis ngangi nataft ngelaparasis ngangi nataft ngelaparasis	755 (amil) 585(1) 709 (amil) 852 486(1) (amil) 866 (amil) 100 (amil)	13.83.0 25.18.50 0.82.5 2.90.0 1.74.0 8.70.5	2.00.0 2.1650 4.50.0 2.20.0 1.00.0 3.50.0	La a. intermingda A a.a. naturmingda A a.a. naturmingda A a.a. naturmingda A a.a. naturmingda A a.a.	10	2

Strang



	1 (Bar)	6	perallel and site			-
na. zrazd	dipnusà	a traff	பொத்த பரப்பு	ருவாரி ருக்ககை கழல்கும் பரப்பு	avanadur@	amakai biana (haár.Joh
101	(2)	(3)	(4) (ممية مدة)	(5) (Θμολάι, ή)	(6)	(7)
10	()micegal	232/2 (1458)	15.86.5	2.40.0	640	10
- 11	Since Baker	307 (ugg/0-1)	8.59.0	2.00.0	Automotion	10
10	autoDepende	300 (ugh/8-2)	8-58.0	2.00.0	LATADOR	10
13	Enthum(Author)	300 (ugal)	3.55.0	1.58.0	af st. di carange	10
14 15	Distant Januarian	308 (105:0)	3.86.0	2.00.0	1.0 JE 1.0 MIL	10
	minung (1991, 4	17/0/7 (u) 191 (ugs:0-1)	8.62.0	0.00.0	if a pha	to
161	metinal Gignitia	170/1 (ta) 161 (tage 2)	0.63.0	2.00.0	ality a pille	10
17 18 10 20 21	STURF STLY	6553 (Hondil)	7.58.0	3.350	S.J.B. plin	
10	plane ginui:	1900/1 (um/l-1)	102.76.5	4.02.0	and umblicity (im	
30	Burningghash	940/1 (Limd-2)	102.78.5	4.24.5	and galdurage too	40) 10
20	Behavioretabell	420 (Lined)	48.61.0	4.00.0	Sam (mog)	5
- 21	graphontauluff	(D)(7(Liggal))	25.27.0	2.00.0	See unidentia	1.00
	former, function	0.01	810			10
100	-mail-onements	4.0.0000000	2.55.0	0.95.0	6.4 5 LAND	1.64
27	thallows	316/1 (naud)	3.355	2.20.0	Brigh Linning	10
23 24	Chonizetti: maple	2999 (Hendil)	5.00.0	3.00.0	muth	. 10
2.009	(0.0) and a state of the	(954()-4)	12.50.0	3.30.0	Sec. a Littano	5

## agest most in Cast inc. ani. in

na. New	Atriaŭ	Rep. R	Gueralian Liptica	குவார் குக்கலை வரைந்து	wmedur@	ana Armi (mgi mad)
111	(2)	(9)	(4) (Qaantitut)	սցնգ (5) (Չութեֆւ.ժ)	(6)	(7)
25 26	provinacia provinacia	679 (ugd-3) 560 (a) 563 (ugd)	188.50.0 113.36.0	320.5 200.0	бал seimeringā. Ara netiji	
-Aleşiği 21-02	milill, 2919				a. Ognuad	

ottoria: guidant, digoparton area's a

politerin ungenerge ander gesterne Sudagerie Greif ander Anne aderechte ander under ander ander ander ander ander

44009.14

12

#### Spennen)up: 1

#### diet gimming VI

## GLeric I distantiză / guell găgas a fluă supispazziere elistiuniză (guiga deglastia embidiante: dissiĝia)

#### alVG-0

#### Sour P

ormatia. Art Ridesonnait, Algoriani dalla

#### 7505.

digupundill music, gerifing (figin; Gooffelij)mut, jend 2010 (for-shiko Gooffeli), geri 2010/ m. fijdgerif gelijentis ogone diglost timi digl but di morg / ming distoried.from minitiadattent / minitiadattent

publicants day and a regiment address 1959 wild met die month managemen without exprinted on perm

Symmetries alleptions office Georgidsouri (Beferge

1) ellenencepent Good talget gag ganetil 1

- 25 diminents sprut
  - Al Damping F
    - 7 normany 7, Londred Ci

Webstein gesteine steren auf auf

- (a) and a second distance of the second s
- (b) and have dependent of the second dependent (second dependent) (Quant dependent (second (part)))

Structures



1.5

15

Classes succession of an and a state of a

- diatomic.gerprit djikamic. filminopity .genme.ggi0.genmeik (gi0.alk) Bennedacce/Generge?
- afaanamissanti termii Qastas aliigitab Agasabahijiyi Qash ajigab ahayb

(pauf) (dama x.flub Saraji armi)

aliantemodilized (0). Added Standas tencaria;

S. G. and A standard scheropy allottencies Social Code (SA Statistic allocation)

> amaraan nataak digmade taat atanii taat taanii taat taanii

- and an a school Copyright and a school of the school of the
- ஸ்வாயே தமிழ்தாட்டில் ருகளி ருத்தனை உரியப் பெற்ற இடத்தில் ஸ்பரம்
- (5) geneticity and general Genetics and Genetics and Statement Science and Science and Science Sc
  - (.5) alastamidikagi profis adams siftan ogu alastamidiprogramming prime militi outon sustaining prime sign gramming promission primer?
- illuminingerpreir geblacksjöt flegg ofsjegt a. Gost allespinat

4

101

prof. :

grand suffermation

distingtion following the second

S OHANASEKAR.goz.tim BL-1-AS/225/2011/A

Station at 8



### கமிழ்நாடுவனக்குறை

distance in the

றிரு. தீபக் எஸ். பில்கி, இசுப்ப, வனகப்பின் காப்பாளர், ஒரூர் கால்நடை பன்னண அற்சல், மற்றிலி, ஒரூர் – 635 110. தொலைபேசி எஸ். 04344–202259. பெற்தம் பாலட்ட ஆட்சித் தலைவர், கிருஷ்ணகிரியாவட்டம், கிருஷ்ணகிரி,

1.0.111/11.153/2019-11/4\_0/1/(.30.012019 US-decid up-1-1-1-6 R. 513-11-11-12-11-12-11-12-11-12-11-12-11-12-11-12-11-12-11-12-11-12-11-12-11-12-11-12-11-1

.mainer.

பொருள் : களியங்களும் குவாரிகளும் – சிறுகளியம் –னதாரணகற்கள் – கிருஷ்ணமிரி மாலப்பத்தில் உள்ள அரசு மும்போக்கு நிலங்களில் உள்ள சாதாரண கற்கள் வெட்டியேடுக்க டென்ப அடன் இவ்வைத்த பலமுறையில் குவாரி ருத்தனை வரங்குகல் வனத்துறை மாயாக பரிந்றன. வெய்யக் கேளியது - வனத்துறை நோக்கொன கருத்து தெரிலித்தல் தொடர்பாக.

ringenet.

பல்காக ஆறுயலி, ஒருர் சால் நக்சன் 02/2019 (பல் 23.01.2019).

பார்யை 1-ம் வன்ட கிருந்தானிர் மாலட்ட ஆட்சித் தலையர் அவிலாறு கடிதத்தில், கிருஷ்ணலிர் மாலட்டத்தில் உன்ற அரசு புறப்போக்கு திலங்களில் சாதாரன சுற்சன் மெட்டி எடுக்க டெண்டர் / பொறு ஏயல் மூலம் சுத்தகைக்கு வழங்க, வனத்துறை போர்மிலான சுருத்து மற்றும் வளத்துறையில் தடையின்றை சான்று உழங்கவேண்டி வேட்டட்டும்பாறு.

மேத்படி மறு மீது நடலடிக்கை மடுக்கும் மொருட்டு, ஒருச் சரசு வளர்சன. அதுகான் மத்தும் சரசு மணியாளக்களுடன் 21.01.2019 அன்று தணிக்கை மேற்கொண்டு அறிக்கை சயர்ப்பித்துள்ளார்.

ஒருர் வளக்காக அதுவார் அதிக்கையின் அடிப்பையில், வா உயிலா காட்டாணால், ஒருர் சரசு பனியனர்களுடன் தனில்கை செய்யப்பட்டதில், கீழ்கண்ட அட்டாணைலில் உல்ன குலாரிப் பகுதிகளுக்கு சாதாரண கத்தன் வெட்டி எடுக்க பென்டர் 1 பொது எலத்தில் மக்களைக்குலிட கீழ்கண்டவாறு வனத்தகையின் கருந்து தெரிவிக்கப்படுகிறது.

ALADO

- 0 சாதாரன கற்றுகளி குத்தகை வழங்க ஒப்பத்தம் செம்வதற்று (Lease deed agreement) முன்பு ஒப்மொரு குவாரிப் பகுதிக்கும் தனித்தனியாக வனத்துறையின் தி.ந்.தனைபுடன் முன் அறுவதி பெற்றப்ரின் குவாரிப் பணி செப்ப பணி ஆணை (Work order) வழங்கப்பட வேன்டும்.
- ii) Sajaaş mattam nögannil gögana Gangiñ quelenit enfeati uz ög uur subitur etterreudeßinner for Scenitive Zone reisene ßiterruk Geisu offentlöschalig agener egitüstöstösterre gandik, neftadt uz ög uur subiter etterreu reisenefeligige 10 dul-ögit genußßigiztile ügdu eter subiter unfußgeit geit genoß (Netional Board for Wildlift) Gegüns, ünein@is.
- ப்பி மனைதன் மாதுவாயே பரித்தனர் குழு (Hill Area Conservation Authority)-வியத அறிலிக்கை செய்யப்பட்ட விராக எல்லைக்குன் வற்றுவளி மணி வெய்ய அறுவதி கோரியுர்பா புலங்கள் அமைந்திருப்பின், மனைதன் மாதுவாப்பு பரித்துவர் குழு (Hill Area Conservation Authority)-ன் தே மூன் அனுவதி பெறுப்படவேன்கும்,
- (\*) உத்தோ கற்றாளி வேப்பட் புலாலார் வருவாய்த்துறை ஆமணங்களில் "வாடு" என வாலப்படுத்தப்பட்ட புலாலாரில் மற்றுவாரிப் பாரிசெய்ய அறுவறிக்கத் கூடாது.
- v) உற்றேச சுந்தகளி செய்லம் புலங்கல் நமிற்றாடு வளச்சப்பம் 1882-ம் பிரியு 4 மற்றும் க–ன் கீழ்களப்பு நிலம் / எளியுக்காடு என அறிவிக்கை செய்யப்பட்ட புலங்களாக இருத்தம் கூடாது.
- vi) a. h@ga adigand Galash quidach p. hjps/@ sambail. is 1882-in Other 26-in dij ogfaldana Galasisi. 1, periantra Badadas. 1991.
- vii) a.h@per e.h@partil Quinzà undersh antizidantipile minudeg myshi semichdigidile, Standing Orders of the Board of Revenue- volume - 1 Section III, Sub-Section 38 (III) negamic anthra form general Quagity Utility 3, a.i.difing 38 (III)-since antizidantiping seguide a sim floredate @patasemuri.ping a.i.o.Qdp providers OrigiQantimic.Qdd Grage antizide antipine estimatediological (geophysic aris 60 dilute (3 Chain) Opneouslight seiterite.pipedes GantinQia ming floringenerate sem.thydroire. GautinQia.
- viii) அரசானை இதை என்.79 தொற்ப் (களில் 1) தரை நாள்.06.04.2015-ல் அம்ப்பிட்டுள்ள நிற்றனைகளை மால'ட்ட நிர்வால் / களில் வாற்றுறை வைரத்தில் கொர்னவேற்றில்.

8-14-100

ளதாமன கம்கள் கெட்டி எடுக்க டெள்ள. ரூ. ள் இணைந்த எல்முறை கழங்க பாய்ற்றை வில்லில் குணரிப் பரதிகள் வியரம் வெட்டிப்படும் குணரிப் பரதிகள் வியரம்

### Shoolagtri Taluk

-	1			Extent		Lease Feriod	Coord	decates.
53. No.	Tatuk / vittage	5.F.No.	Total Extent	Freposed for Quarry Lease	Classification	in years	Latitude	Longitude
à.	Shoolegiri / Kamandoddi /	178/1 & 181 (Part-1)	8.63.0	3.00.0	UAW- Thurbu	10	12" 41" 31.22"N	77*58" 14.63"T
2	Shoolagir(/	178/1 & 181 (Part - 2)	8.63.0	2.00.0	UAW- Thorise	.10	12* 41' 33.33**#	77"56" 28.56"E
3	Shoolagin/ Thiyarana- dungam,	940/3 (Purt-1)	102.76.5	4.02.0	Malai- Piorumis	10	17, 17°0 17, 17°0	77" 53" 57.68"E
4	Shoolagirs/ Thiyarano durgam	946/1 (Part 8)	102.76.5	4245	- Maiai- Poramb	10	12* 36' 14.63*W	72*54 06.53*E

-1	losur Taluk		1	Dannt		Lease Period	Cuord	inates
51, No.	Tabik/ village	5.8,80.	Total Ditriit	Froposed for Courry Leave	Classification	in	Latitude	Longitude
5	Hosur / Panchasipuram	755 (Part)	13.69.0	2.00.0	UAW	10	12° 35' 17,81"N	27" 47" 45.25" T
6	Hoout / Panchasipuram	543/1	2.16.50	2.16.50	UAW	101	12" 35' 54,75"W	77*47 09.63*8
v U	Hotur / Mugalue	232/2 (Part)	15.00.0	4.00.0	UAW.	10	11° 37 19.03°N	77°48' 56.57'8
3	Hentat / Mugalur	270 (Pt) & 271	5.54.00.36.5	3.15.5 0.36.5	Matal	5	12°37 04.81°N	73* 48' 57.05**
9	Hotur / Sanamayu	SEA (Part)	\$2.60.0	4.50.0	UAW-Paarai	5	12*39' 47.41"N	77°58 54.10°1
10	Hosar / Thorapalli Agraharam	662	2:90.0	2,20.0	uaiv- IcallanKuthu	5	32" 43' 48.94"N	77*54 33.19*E
327	Hosser / Thioropalli Agsabaram	1485/3 (Pait)	1.74.0	1.00.0	UAW- KallanKothu	10	12%0 23.75°N	721522 58.6079

S-N-KON

Beideberth (\* Blank) a

NOV 2019

13	Hoswr 7 2 Thorapalli Agraharam	SQ3 (Port-1)	3.96.0	2.00.0	UAW- KallanKuthu	5	12*40' 20.84"N	77°53' 19.37°E
IJ	Hosur,/ Thorapalli Agraharam	503 (Part-2)	3.95.0	1,40.0	UAW- Kallestuthu	3	12'40' 17.05"N	77'83" 20.41"E
	Denkanikottal T	atuk	-		1			
5E			Tetal	Enterit Proposed		i.cose	Com	dinates.
740	Tahis Zullage	:5(E.No)	Extent	for Quarry Lease	Classification	in years	Latitude	Longitude
Ĥ.	Denkariikottai/ Maltasanditam	771(PART)	2.79.5	2.15.0	UAW- Kallangudu	5	32° 33' 31.91''N	77° 47° 28.38° 8
3	Denkanikottaly Mailasandiram	BE7(PARTI)	6.82.5	3.00.0	UAW- Kallangudu	10	12*33 12.22*N	77* 47' 20,48*'E
16	Denkanikottai/ Matlatandiram	587(PART-II)	6.82.5	2.47.5	LLAW- Kallangutta	10	17*37 12.37"N	77**47* 24,63**£
17	Denkanikottai/ Nagamangalam	629 (MART-III)	188.50.G	3.20.5	UAW- Katlangisha	310	12° 34' 26.76"N	77° 54° 50,72° E
18	Derikanikottal/ Magamangalam	560 & 563A (Part)	113.36.0	2.00:0	UXW-karadu	10	12*35' 2134''N	77* 54* 39,45**E

மேற்கண், இணங்களுக்கு டென்டர் / பொது ஏலத்தில் குத்தனைக்குளிடல.()பெ வனத்துறையின் தடையில்னச் சான்று தற்போது அளிக்கப்படுகிறது. ஒல்வொரு குவளிப் பகுதிகளுக்கும் வனத்துறையின் மூலம் தனித்தனியாக தனரிக்கை மேற்கொண்டு, அறற்கேற்ப கட்ட திட்டங்களுக்கு உட்பட்டு, மாண்டில்கு உச்சதீதி மன்ற ஆணைகளை கடையிடிக்க (Compensatory plating), மனித – வன விலங்கு மோதல்கள் மற்றும் மாசு கட்டுப்பாடு போன்றவற்றை கருத்தில்கொண்டு வனத்துறையின் கருத்துகள் மற்றும் மாசு கட்டுப்பாடு தேலிவாரு குத்தகைக்கும் தளித்தனியாக வின்னப்பிக்க வேன்டும் என்பதை அன்புடன் தெல்வோரு குத்தகைக்கும் தளித்தனியாக வின்னப்பிக்க வேன்டும் என்பதை அன்புடன் தெல்தேதுக்கொன்றினை

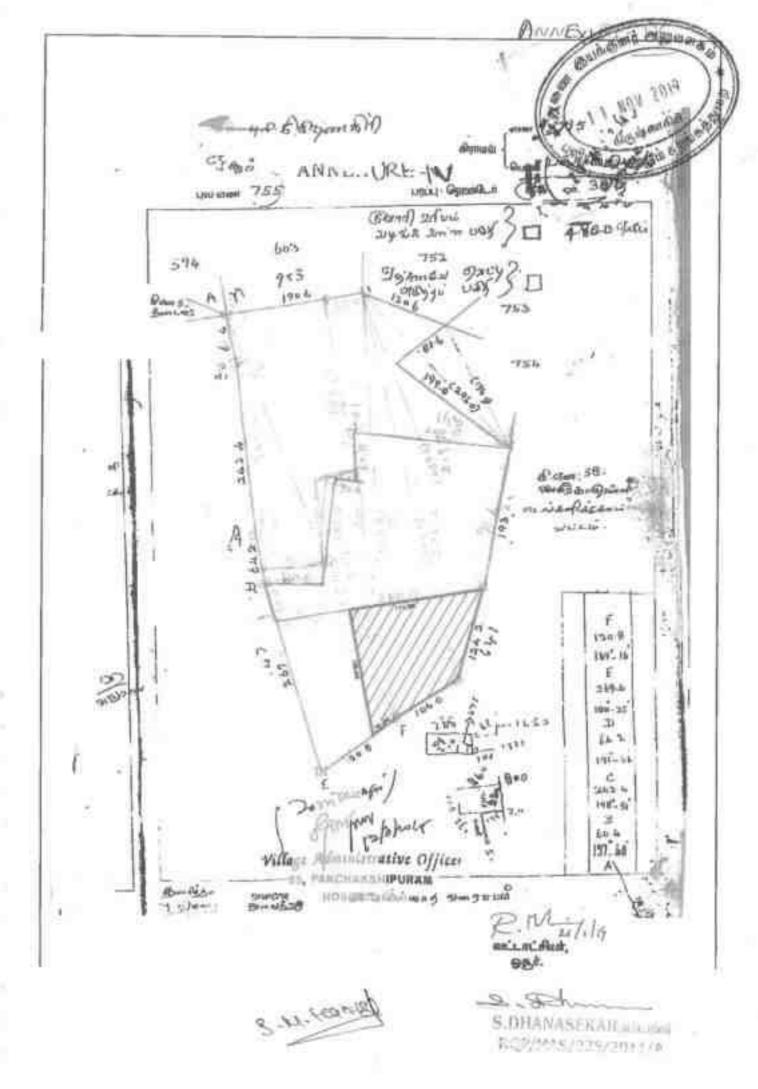
267

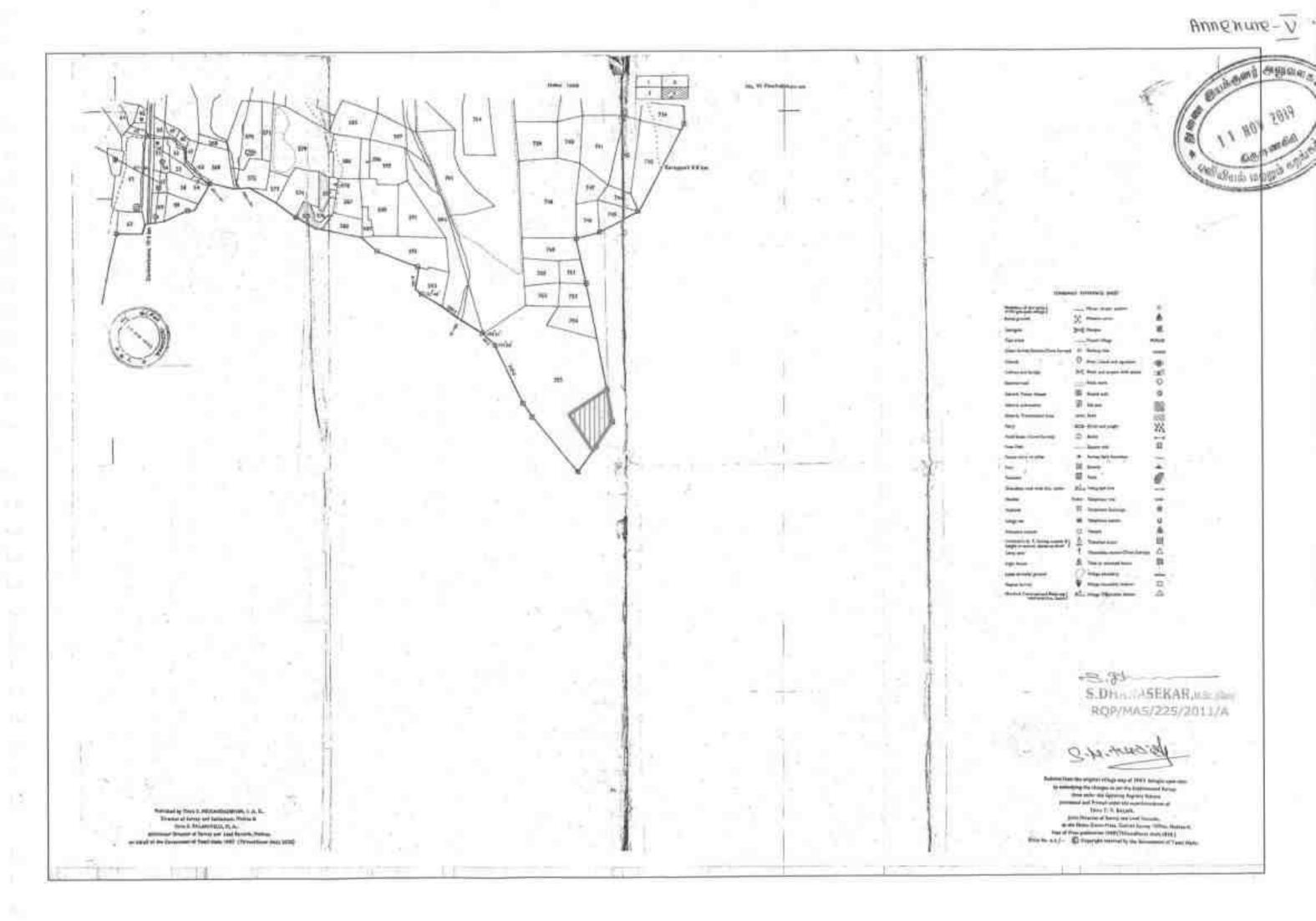
golassit gebruitur,

11:00 ours all montanent. 905 ministani. Lib.

22 S. DHANASEKAR, #= RQP/MAS/225/2011/A

H.ARONI





NI Pertonano Walkerst engling 5-163 2 7-DOL 9 10 12 Ì 1913 tb. 0 B.P.L. Pat. Ofm. Mau. 200 14 23 \$\$-curt 38 18.5 (1) 1 09 14 44.5 0 -49 -0 155 4.0 Q# 27 Will: 1. White a 58-5 10 1 09 0 14:5 0. 16 153 87. 80 migraffuirer. 1 10 1 01/0 #\$4-11+ IJ 54 æ 432 0 90.0 anny sam ..... BART: 47.5 0 63.5 223 66 Bitme of free or Afla. 1 53 3 A. 17-185 -11 3490 6 Pr. ai, B.O.S. 16-39-01 6.64 5.18.5 8-5 18.0 10 1 0.9 3 ч 5: 63 283 00 1-5 10 09 02.0 1 1 x 12 545.00 64 12 44.4 \$-5 10 0.9 26.0 ÷ 3 38-2-283 Qa **APL/CH** 2 25.0 2 50 37-04 ..... 1. 09, 11.27 8-5 10 01.0 1 1 - 44 279 Qu. 212 × 19.0 1. Yes, 631.0 ... \$7-5 04-5 Ł 44 64-0 1 141 276 1 :09 2 10.0 3 907 32 Gu. 112 QUE ō 11:10 2.12 400 270 S.DHANASEKAR, discout



ROP/MAS/225/2011/A

A ARDAS





## CERTIFICATE OF RECOGNITION AS QUALIFIED PERSON TO PREPARE MINING PLANS (Under Rule 22.C of Mineral Concession Rules 1960)

Shri S. DHANASERAR resident of Old No.6, New No.8/3, Kullappan Street, Opp. Indian Bank Line, Omalur (P.O), Salem – 636 455, son of Shri A. SUNDARAM having given satisfactory evidence of his qualifications and experience is hereby granted recognition under Rule 22C of the Mineral Concession Rules, 1960 as a Qualified Person to prepare Mining Plans.

His registration number is

RQP/MAS/225/2011/A

recognition is valid for a period of ten years ending 12.01.2021.

July

Regional Controller of Mines Indian Bureau of Mines Chennai Region

S.DHE'L CAR, ME SH ROP/MAU\_\_\_\_\_/2011/A

Comp. ed. 9

Place : Chennai Date : 13.01.2011

ANNEXURE-IX





PHOTO SHOWN PROPOSED LEASE AREA VIEW-2



S.DHANASEKAR,MALION ROP/MAS/225/2011/A



×

- Y.

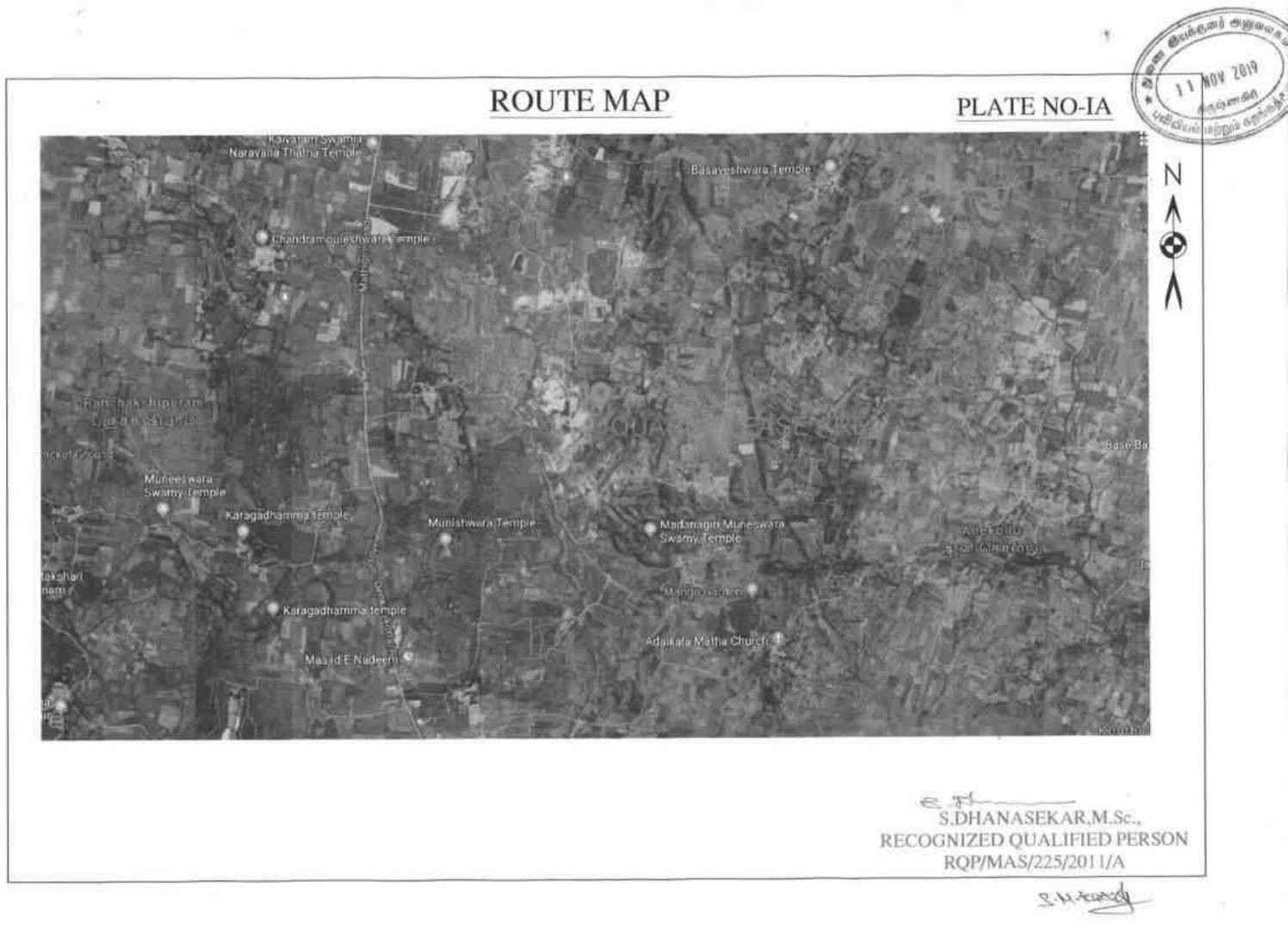
1.2

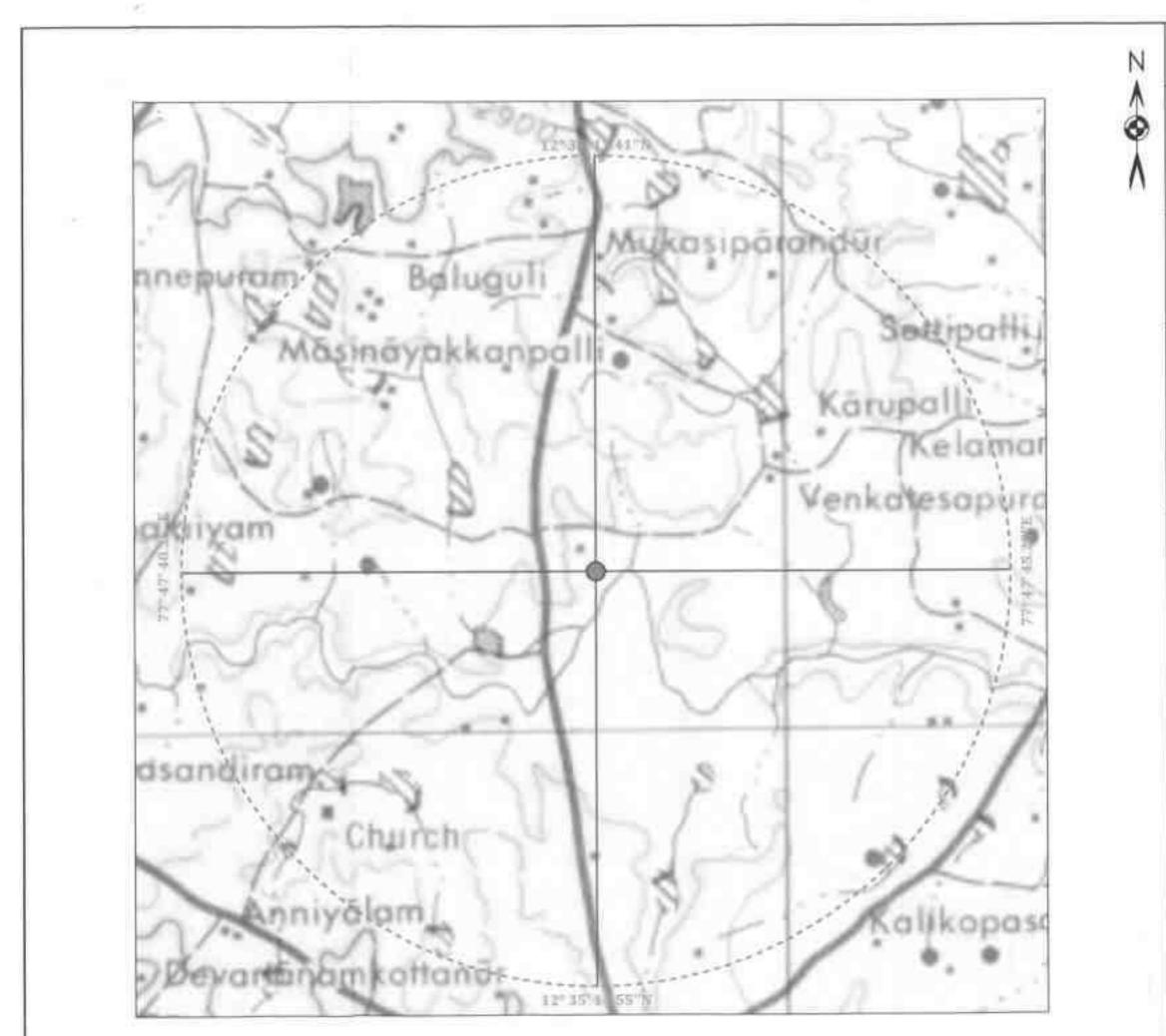
1.15

1.2

19

-		11 808 (019 10 000 0000 000
	ţ.	
PLATE NO: I		
DATE OF SU	RVEY: 14-08-201	9
J.KARUPALI DENKANIKO	J, H SETTIPALLI VI	NICK STREET
LOCATION:		
EXTENT S.F.NO VILLAGE TALUK	2.00.0 Ha 755 (PART) PANCHAKSHIPL HOSUR KRISHNAGIRI.	JRAM
E	ADEX .	
MINE LEASE AREA:	0	
TOPO SHEET NO. : 5	-H/14	
ATTTUDE : 12* 35'	17.41"N to 12" 35	14.55"N
LONGITUDE : 77° 47	*45.28*1E to 77*4	7 40.35"E
LOC	ATION PL/	AN .
i i i	of to scale	
Prepared By:		
	CERTIFY THAT TO OLD BY MILAND I ST OF MY KNOW	
2.8	hum	
55,733	IANASERAR M.S.	



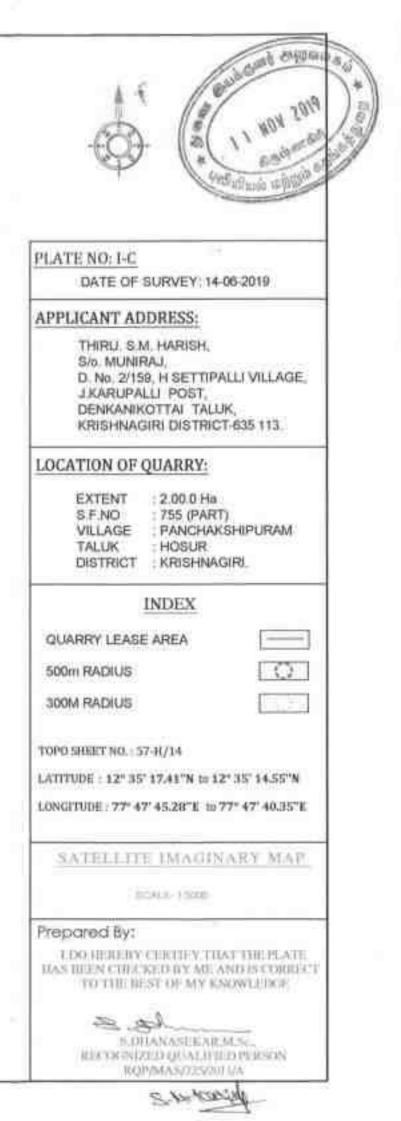


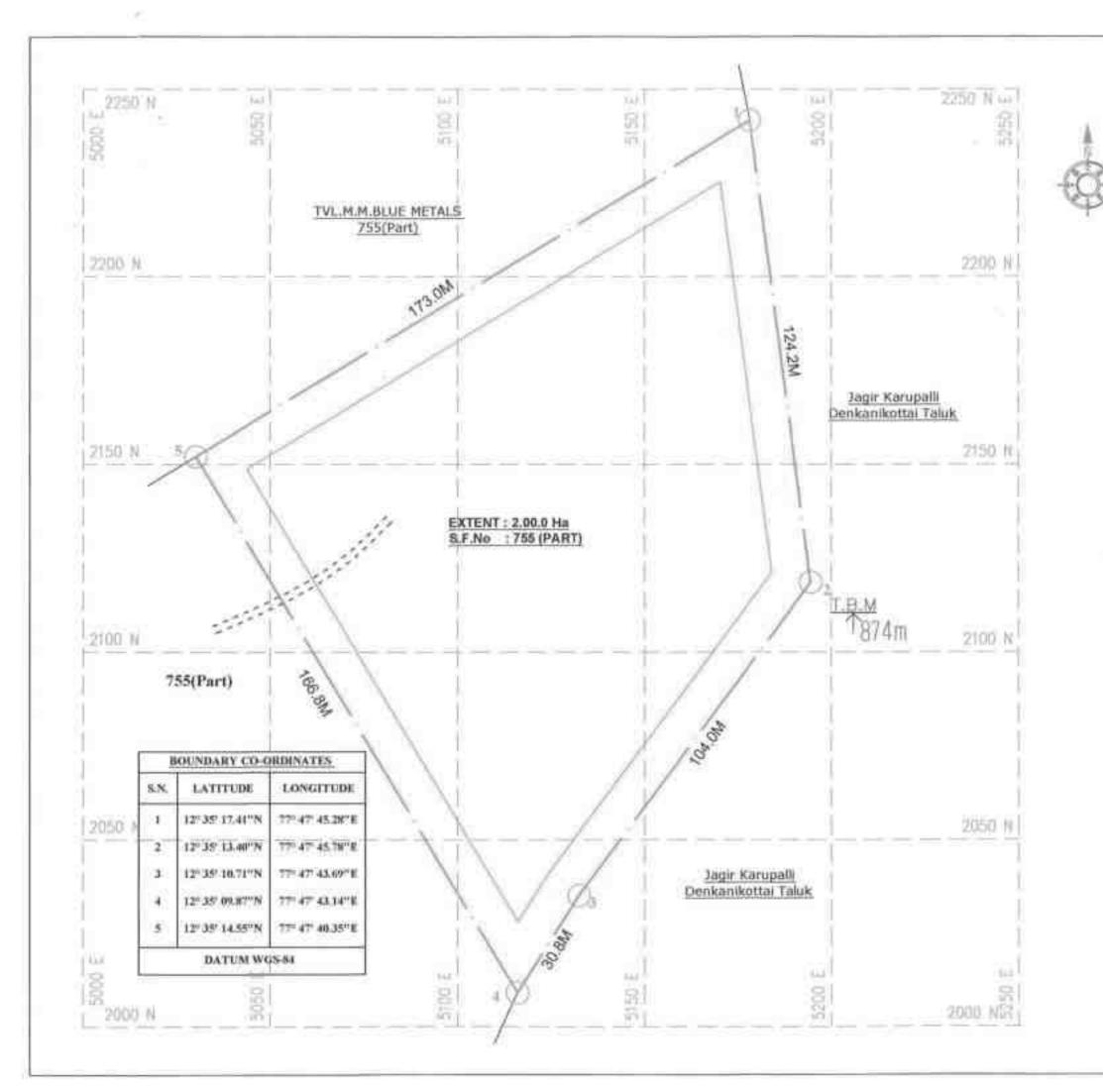
And the local division of	E NO: IB DATE OF SURVEY: 14-06-20	19
	ICANT ADDRESS: THRU. S.M. HARISH, S/o. MUNIRAJ, D. No. 2/159, H SETTIPALLI V J.KARUPALLI POST, DENKANIKOTTAI TALUK, KRISHNAGIRI DISTRICT-635	
LOCA	TION OF QUARRY:	
	EXTENT 2.00.0 Ha S.F.NO 755 (PART) VILLAGE PANCHAKSHIP TALUK HOSUR DISTRICT KRISHNAGIRI.	URAM
	INDEX	
TOP	M RADIUS : 0 SHEET NO. : 57-11/14 ITUDE : 12° 35° 17.41°N to 12° 3 GITUDE : 77° 47° 45.211°E to 77°	
	TOPO SHEET KEY M SCALE-15000	AP.
Prep		
HAST	SUALE-150:000	IE PLATE S CORRECT

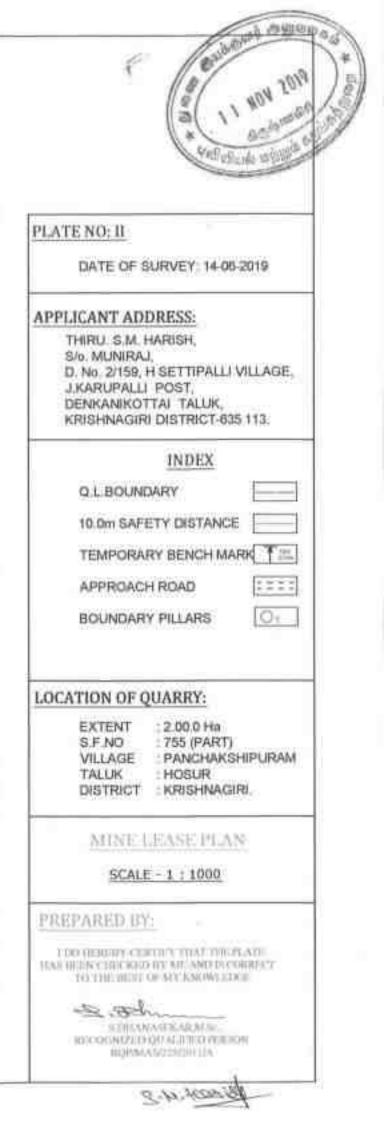


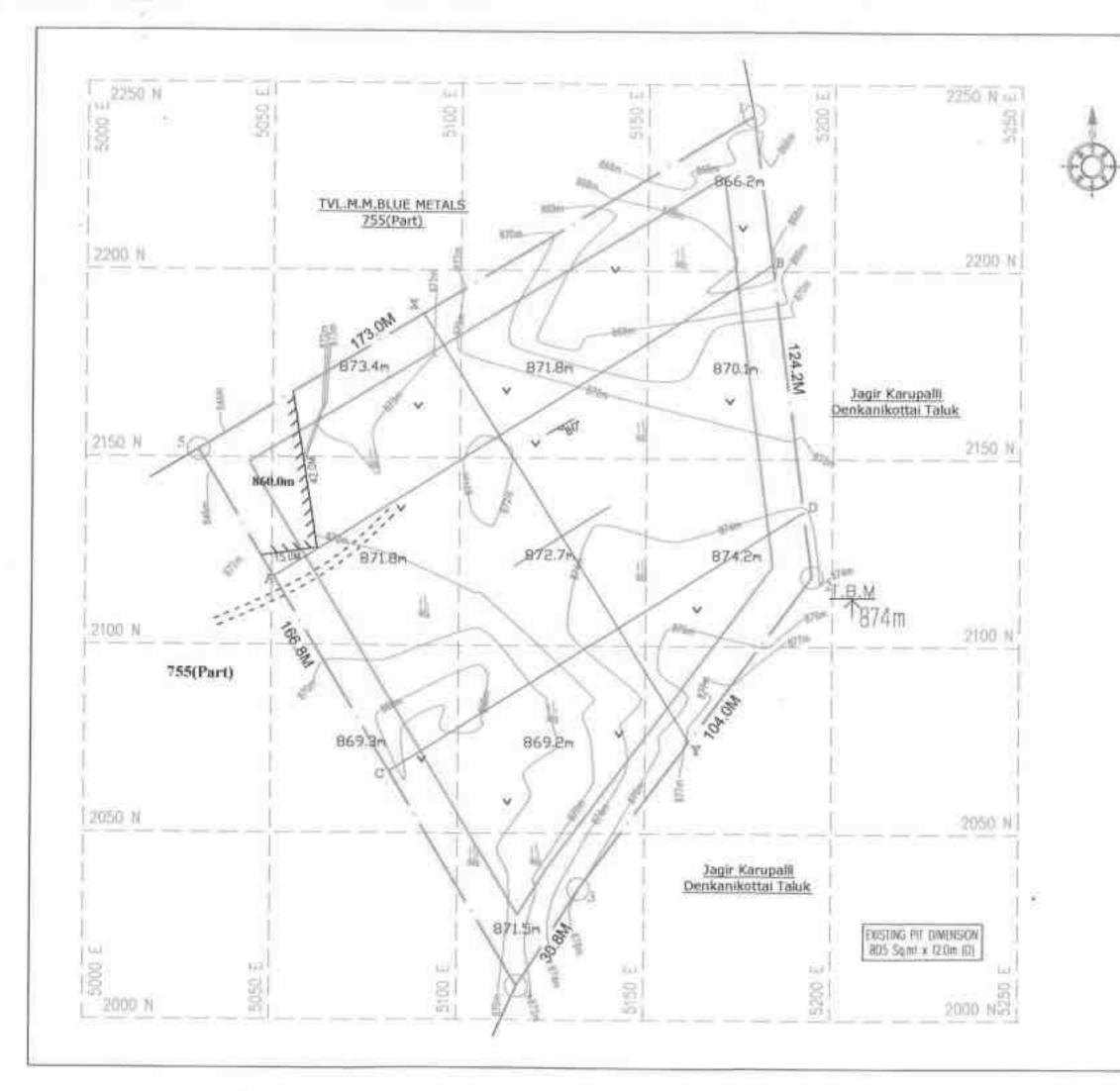
77º 47' 43.14"E

10 1.8 21











	20月1日 世間にに
~ (o	
PLATE NO: III	1 NON 2019
DATE OF SURVEY 14 00-	enter etter
APPLICANT ADDRESS:	nRuida unfortit
THIRU. S.M. HARISH, S/o. MUNIRAJ, D. No. 2/159, H SETTIPALL J.KARUPALLI POST, DENKANIKOTTAI TALUK, KRISHNAGIRI DISTRICT-6	
INDEX	
QUARRY LEASE BOUNDARY	
10.0m SAFETY DISTANCE	
TEMPORARY BENCH MARK	TEM #74M
TOP SOIL	V V V
ROUGH STONE	
OLD QUARRY PIT	4444
STRIKE & DIP	
QUARRY ROAD	[2:::2]
SHRUB	1 1 1
CONTOUR LINE	and the second
LOCATION OF QUARRY:	
EXTENT 2.00.0 Ha S.F.NO 755 (PART) VILLAGE PANCHAKSHI TALUK HOSUR DISTRICT KRISHNAGIRI	1
SURFACE AND GEOLOGICAL PLAN	
SCALE ~ 1 : 1000	
PREPARED BY:	
FOR DEBUTY CORDEN THAT THER HAS BEEN CHECKED FOR MIC ANY DOD THE BEET OF MY KNOWLED	GROCT
INTERNATIONAL	K2
2-11.10252	




10



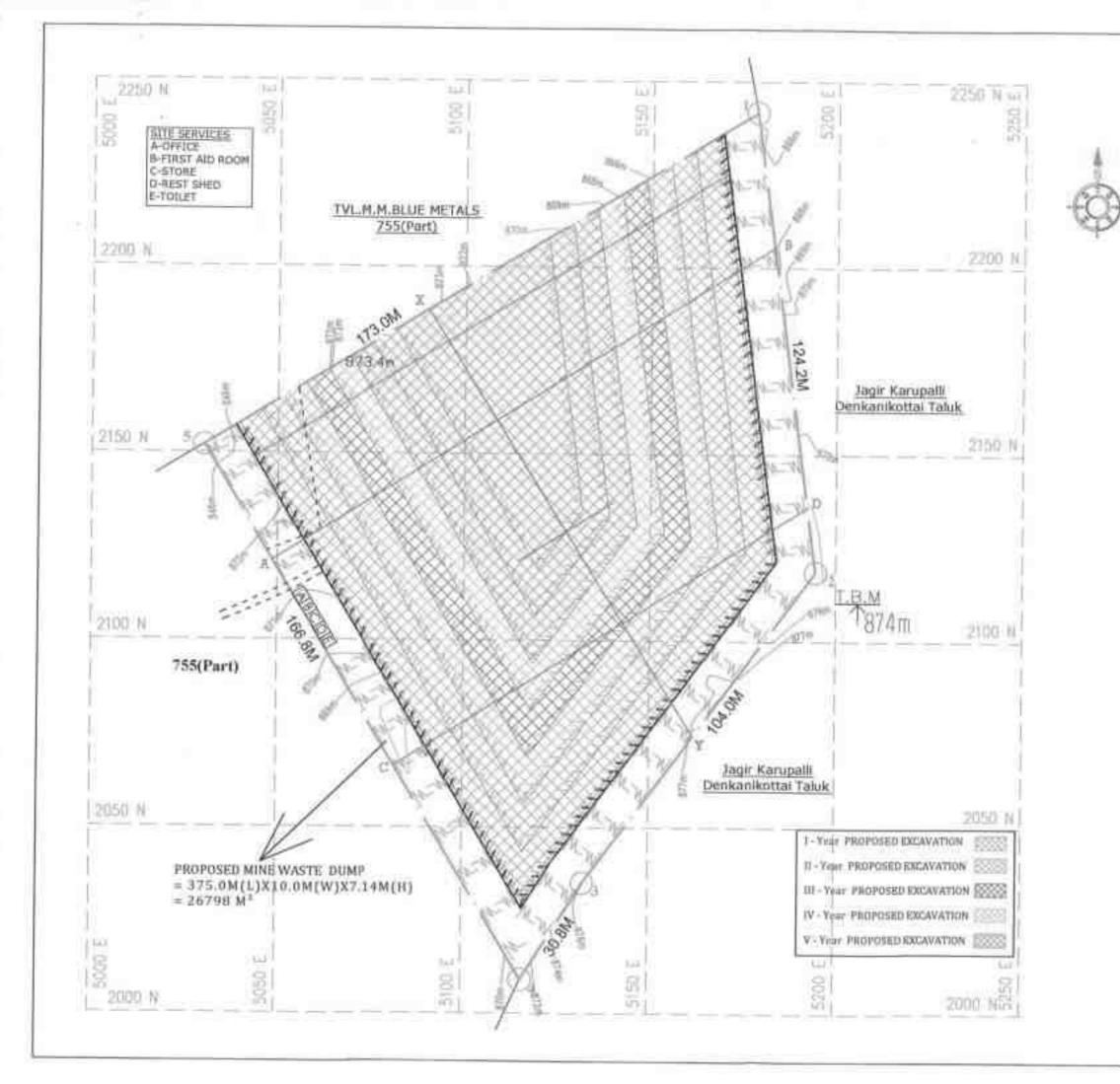
SURFACE GROUND LEVEL ABOVE - 9m SURFACE GROUND LEVEL BELOW - 48m






			- 46	CLOOK	AL RESE	RVES.		
Section	وريعو	sangth lo(m)	width in (m)	Death In Deb	Volume 31: M3	Rough Harse Reserves In mit (20195%	Mine noaste in m3 (P.5%	Top Sol in m3
	1.5	- 20	157	3				10050
	- 81	.70	- 56	3	20160	20202	3008	
	10.	. 20	157	7	76930	73084	3840	
	- N	70	出现		390030	25313034	3845	
37-68	. v	70	157	7	76530	73084	3846	
	- 11	20	157	.7	70530	73084	3846	_
	¥38	70.	157	17	79930	73054	3645	
	VIII.	70	157	7	79930	73014	3845	
	100	.70	157	- 2	26930	73084	3646	
	2	TOTAL			\$58670	592748	27530	10990
	0.0	- 64	111	31				6384
	11401	- 64	76	7	34048	32346	1302	
	11	-94	131	3	SAUBR	5575A	2934	
	1V	- 54	131	3	59404	35754	2004	
X1-CO	V.	34	192	1	58688	30754	2934	
	5.WE		131	12	58008	36754	3994	
	¥#	64	\$35	1	Shann	55754	2934	
	Witt	- 54	131	T	58688	35754	2934	
	- 98	64	131	3	50108	35754	2134	
	(i)	TOTAL			444864	422524	22240	8384
	i G	RAND TO	T.A.L.		1003554	953364	80170	15574

ł	Balancia engunera da
PLATE NO: III-	A
DATE OF	SURVEY: 14-06-2019
J.KARUPA DENKANIK	A. HARISH,
	INDEX
Q.L.BOUN	IDARY
10.0m SA	FETY DISTANCE
TOP SOIL	V V
ROUGH S	STONE
LOCATION OF	QUARRY:
S.F.NO VILLAGE TALLIK	: 2.00.0 Ha : 755 (PART) : PANCHAKSHIPURAM : HOSUR T : KRISHNAGIRI.
GROLOG	ICAL SECTIONS
SCA	LE-1:1000
PREPARED I	IY:
1 on instantory o traventaria chieck ro tribento	ABITSPY DEAT THE PLATE SUTTY ARE AND IN COMMUNY ST DE MY KNOWLEDKE
ILLUCTRONIZI	AN AST KARAN SU. IN QUALIFIED PERMON MANUTINGULAN
	11.40000t




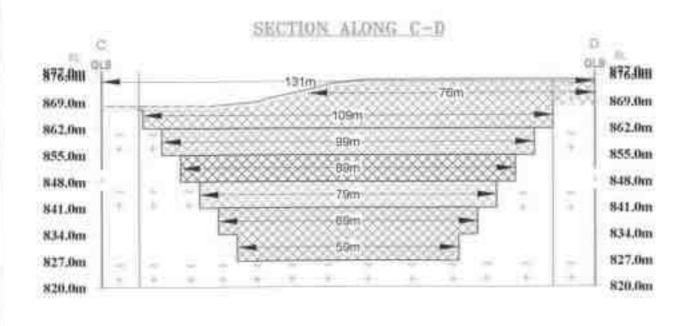
e louis	all cultures
PLATE NO: IV	NON 5013
	2019 101
APPLICANT ADDRESS	No una
THIRU. S.M. HARISH, S/o. MUNIRAJ, D. No. 2/159, H SETTIPALI J.KARUPALLI POST, DENKANIKOTTAI TALUK, KRISHNAGIRI DISTRICT-6	HENOLOGIA AND DECRETE (
INDEX	
QUARRY LEASE BOUNDARY	
10.0m SAFETY DISTANCE	
TEMPORARY BENCH MARK	TIM BZ4H
TOP SOIL	244
ROUGH STONE	
QUARRY PIT	2222
QUARRY ROAD	******
CONTOUR LINE	[
PROPOSED MINE WASTE DUM	p diamagna
OCATION OF QUARRY:	
EXTENT 2.00.0 Ha S.F.NO 755 (PART) VILLAGE PANCHAKSH TALUK HOSUR DISTRICT KRISHNAGIR	
VEARWISE DEVELOPM PRODUCTION PL	IENTS: 18
SCALE = 1 : 1000	
REPARED BY:	
LOO HUMBERY CONTROL THEY FAILURED CHECKIES BY MUARD ID CO TO THE HEAT OF MY SHOWLING	HEDICIC:
	96





SURFACE GROUND LEVEL ABOVE - 9m SURFACE GROUND LEVEL BELOW - 41m

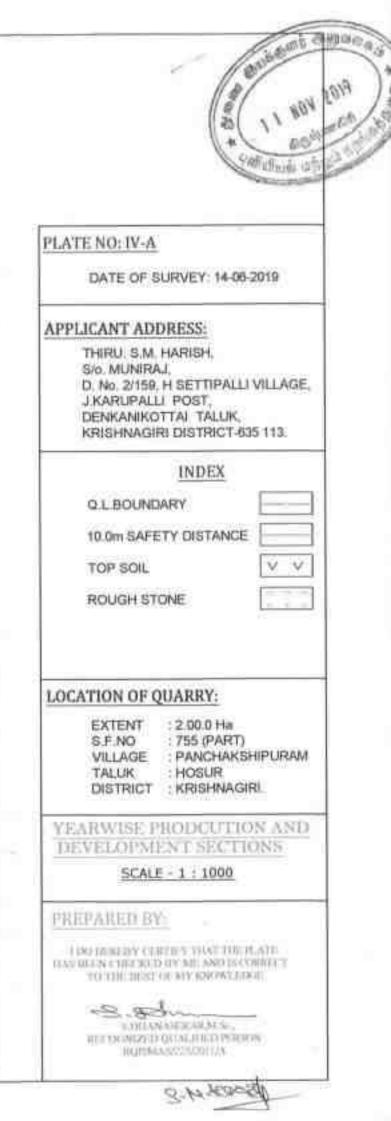


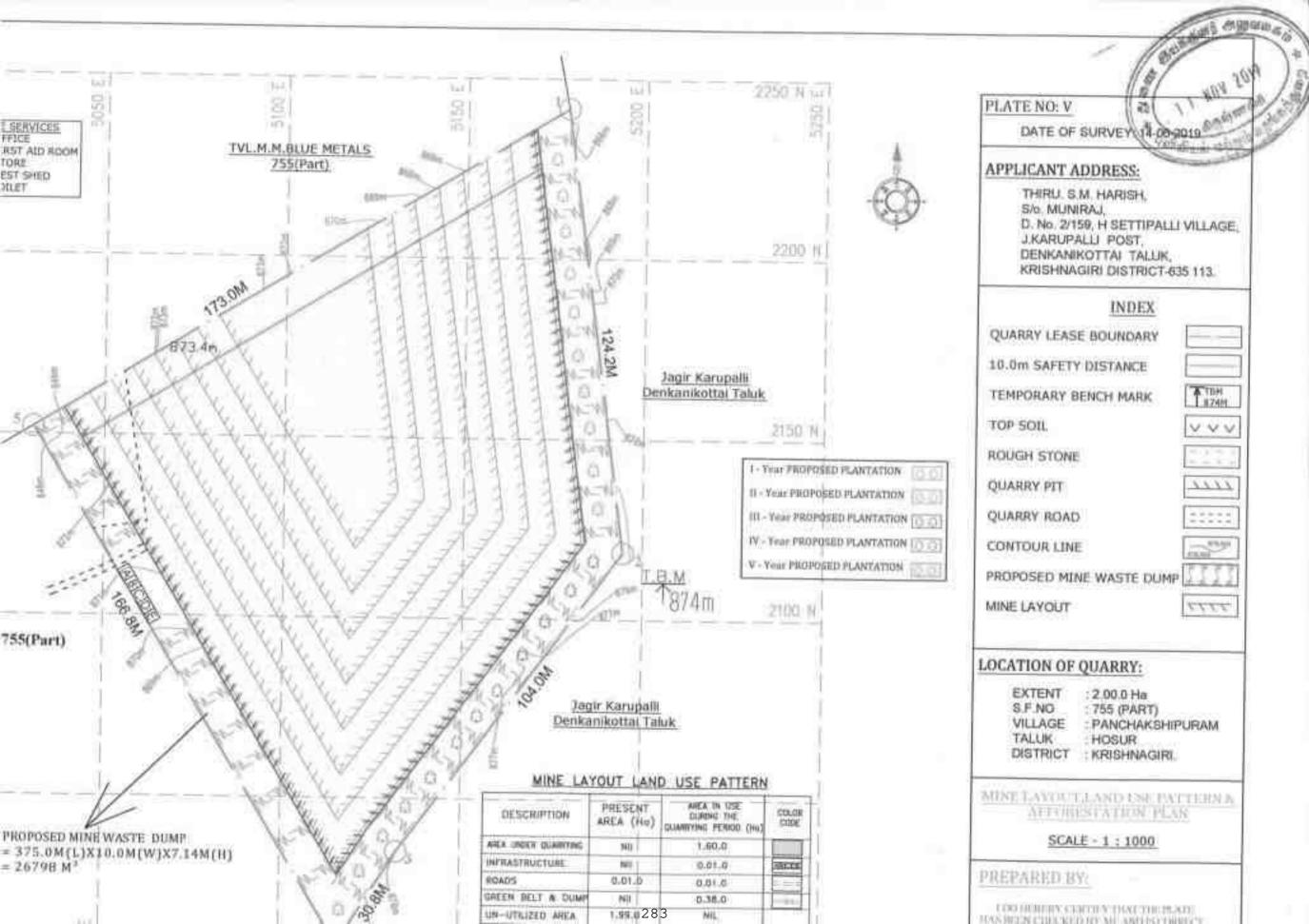


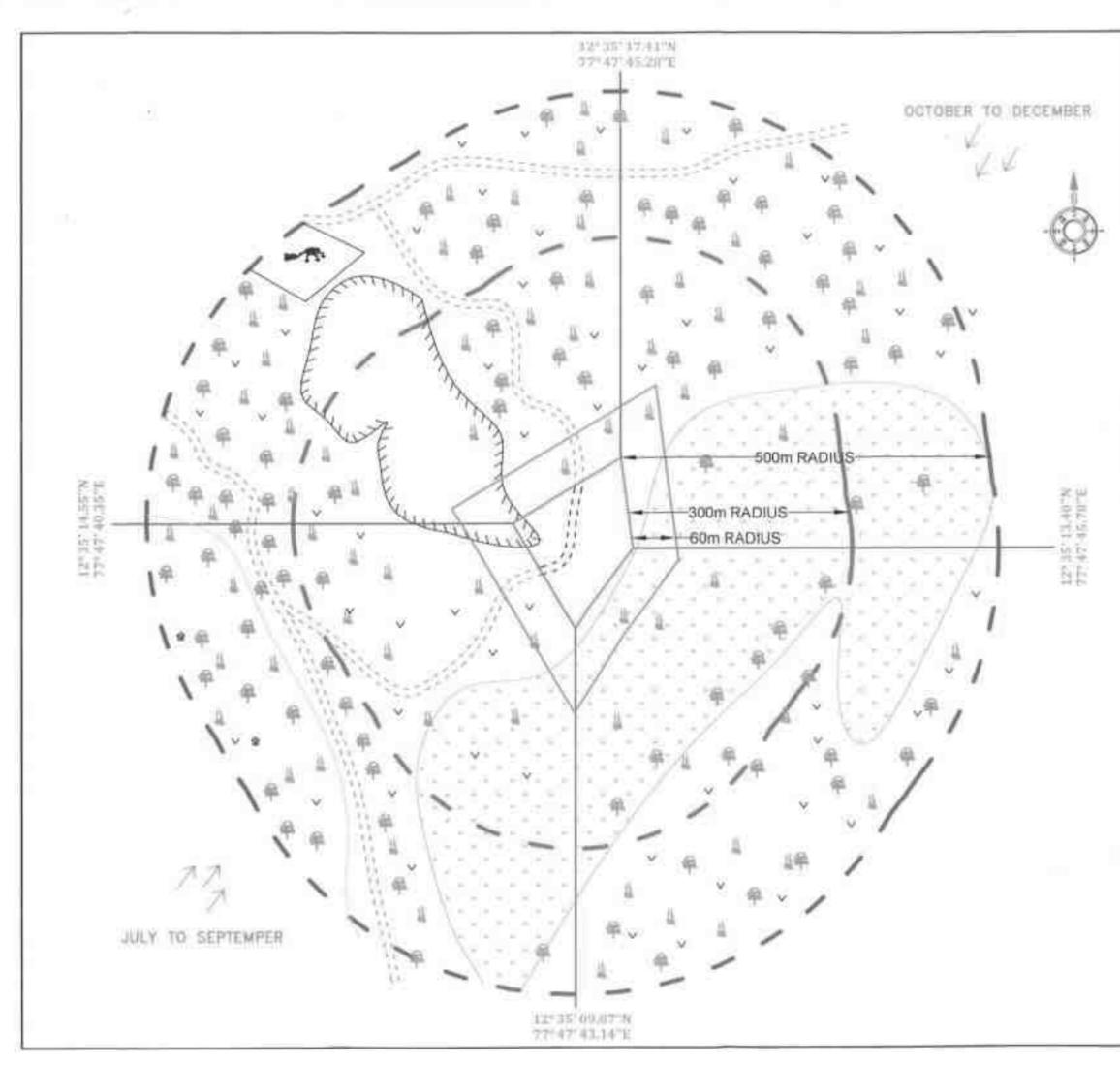
820.0m

-		TL.	ARWISE C	EVELOP	MENT AN		N	
Year	tenth	seingth lin (m)	Midth in (m)	Death In (re)	Volume In MR	Abughstone Reserves in m3.(9.92%)	Néne waste hi m3 @ Sta	top Soli in mit
	104	30	137	1				10990
	11410	70	95		2016/0	19152	1008	
	100	70	137	T.	67130	63774	3356	1
TEAN	1.1	- 84	125	1				8354
	11	64	76	T	34068	32345	1702	1.000
	ALL.	54	2.09	X	41202	39542	2060	
TOTAL					162540	154434	8125	18374
IL YEAR	1W	70	127	T.	62130	59119	3131	
	TV .	49	39	7	33957	82259	1111	
		TOTAL			96187	91378	4009	
in the let		70	217	7	\$7330	34464	油油	
IN YEAR	v	44	.85	7	27412	26041	1871	
		TOTAL			84742	80905	4237	
VI 70 107 7			12430	00000	2621			
IV YEAR	MI	39	29	Ť.	21567	20489	3078	
		TOTAL		-	72997	70298	3000	
	(ý)i	30	92	2	47530	45254	2576	
a and a	YII.	36	82	7	#2630	40495	2131	
V YEAR	.VII	34	-66	7	16427	15601	871	
	VILL	. 29	3.8	3	11977	11378	. 559	
		TOTAL			118558	117632	9927	
	Ġ	RANDTO	TAL		536025	509227	26758	19374

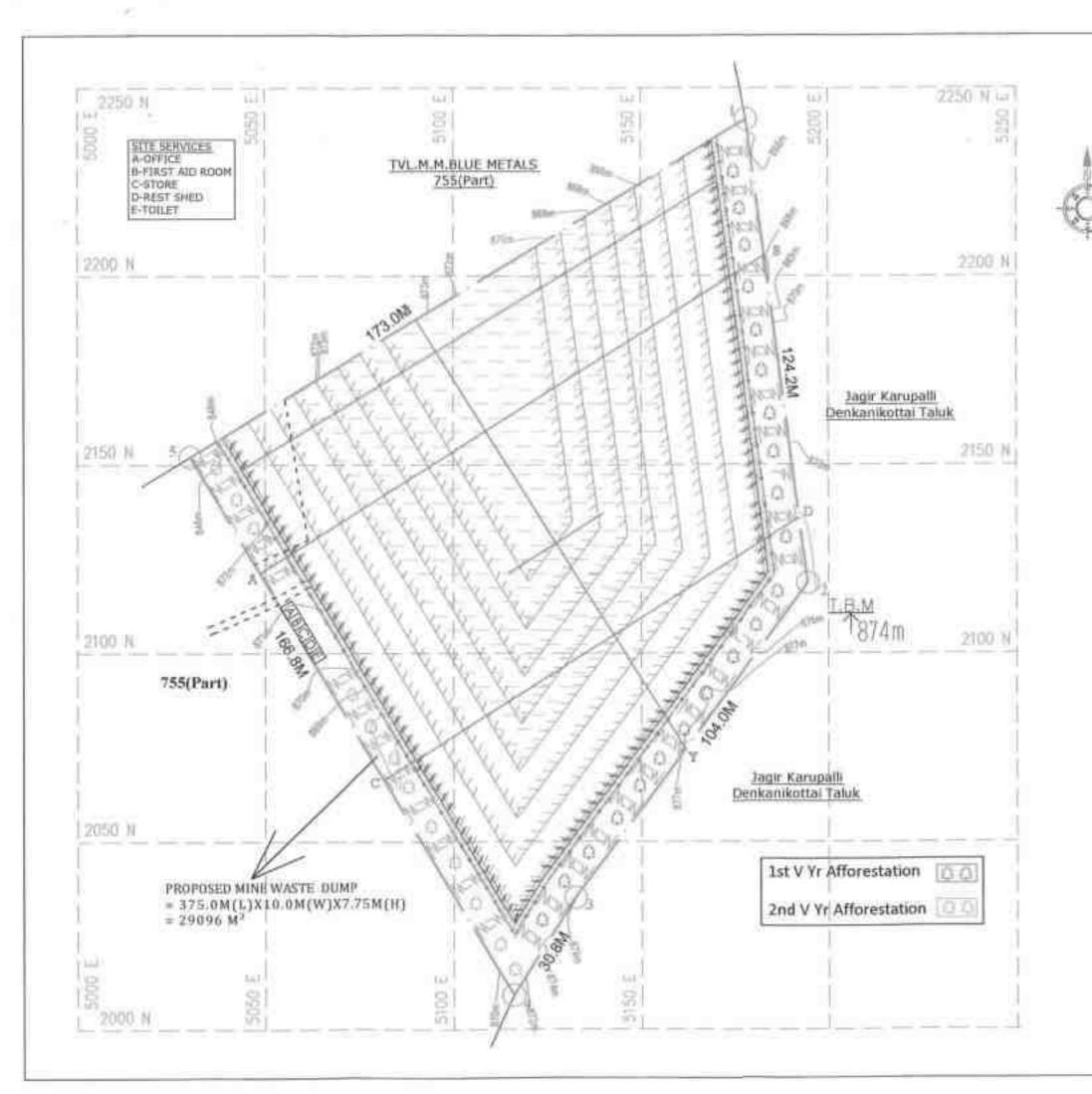
820.0m








N ATTE ACC. 3/2	_	a with
PLATE NO: VI	NIT WITH AN	Castor .
THIRU, S.M S/o. MUNIF D. No. 2/15 J.KARUPAL DENKANIK	A HARISH, RAJ, 9, H SETTIPA	ALL ALL AND IN
S.F.NO VILLAGE TALUK DISTRICT	2.00.0 Ha 755 (PART) PANCHAK HOSUR KRISHNAG	SHIPURAM
[	INDEX	
Q L BOUNDA	5054	0
300m RADIU	S	0
60m RADIUS		0
TREES		寺 倖
QUARRY RO	AD	=====
APPROACH	747.88	
WIND DIREC	TION	1094
ADJACENT (	DUARRY	0
INFRASTRUC	CTURES	8 9 9
DRY AGRICU	ETURAL LAND	
SHRUB		4 1 4
CRUSHER U	NOT	-
HILLOCK.		
NALLAH		
ENVIRON		PLAN
	AUE- 110925	
Prepared By: 1 DO THREBY HAS HERN CHICK TO THRE IN		NDECORRECT
BECOGN12	ENIAIO KARJ	D IN MARKIN



l.	Mart Stilleria
LATE NO: VII	
DATE OF SURVEY 4-05	20184 2019
APPLICANT ADDRESS	estre al
THIRU, S.M. HAPOSH S/o. MUNIRAJ, D. No. 2/159, H SETTIPALI J.KARUPALLI POST, DENKANIKOTTAI TALUK, KRISHNAGIRI DISTRICT-	LI VILLAGE,
INDEX	
QUARRY LEASE BOUNDARY	
10.0m SAFETY DISTANCE	
TOP SOIL	~~~
ROUGH STONE	
QUARRY PIT	4444
QUARRY ROAD	
CONTOUR LINE	
PROPOSED MINE WASTE DUI	TTTTT AN
FENCING	
PARAPET WALL	
ULTIMATE PIT LIMIT	7777
PROPOSED WATER STORAGE	-
OCATION OF QUARRY:	
EXTENT 2.00.0 Ha S.F.NO 755 (PART) VILLAGE PANCHAKS TALUK HOSUR DISTRICT KRISHNAGI	HIPURAM
CONCEPTUAL / FIN CLOSURE PLAN	AL MINE
SCALE - 1 : 1000	
PREPARED BY:	
1 DO DERENY CERTERY DIAL THE HAN BEEN CHILCRED BY ME AND IN TO THE RELET OF MY KNOWLE	CORRECT
S. S	ION
Stryang	

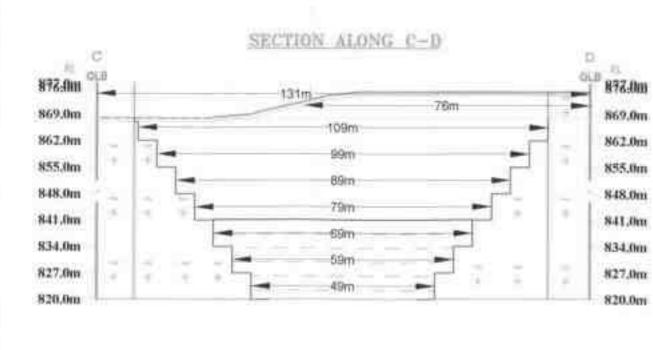


TOTAL DEPTH = 57m

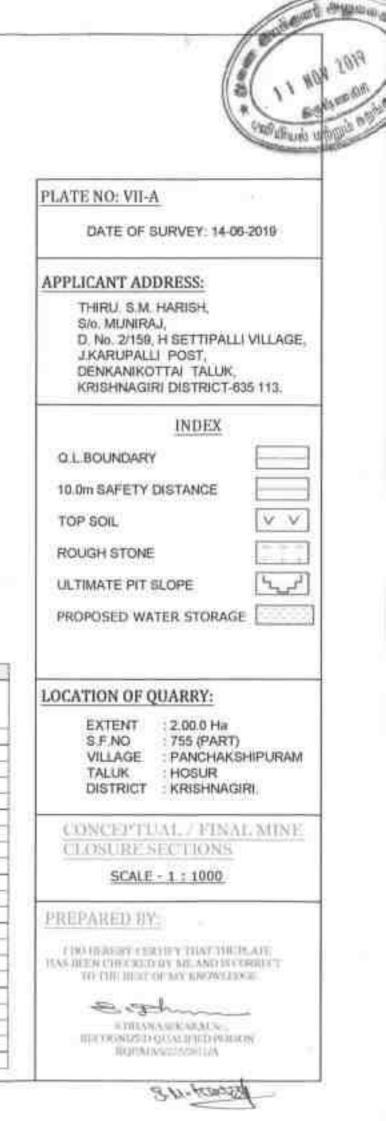
SURFACE GROUND LEVEL ABOVE - 9m SURFACE GROUND LEVEL BELOW - 48m

3	90/1	157m -	 	-
-		-137m	-	
5 3		127m		1
		117m	 -	*  ·
15 5	-	107m	and the second se	÷ĩ.
		97m	 -	
		67m	 4).	1

UDBATOR DIMENSION							
herton.	Bent.	Leigth in Joni	wate in (m)	Digmin (m)			
	- 10	64	222	- 1			
		44	.78	+			
	- 94	- 14	3.08	1			
-	- 14	- 48	- 86 -	1			
11	- 1¥ -	-44	28	- T			
	- 10	39	116				
	'M0	34	88.	1			
	300	13	38	- 3L			
	10	14		- 2.			



				MINEAR	LE PESERV	155		
Section	Bench	Length In [m]	With is (m)	Depth ini (m)	Volume in MS	Reserves in m349.95%	Mina waste in m3 @ SN	Top Soi in m3
	1	70	257	1				10990
( I	10	20	.96	3	30160	19152	1005	
	112	20	137	7.	67130	53774	3356	
	- IV	20	177	- <u>x</u>	42230	59119	3111	
XY-AB	V.	.70	117	7	57333	54464	2005	
	. VI	20	107	2	-52430	49,809	2621	
	Vill	.70	97	7	475333	45154	2379	
	VUE	20	87	7	-42630	40495	2131	
	1X	70	77	7	37730	35844	1586	
		TOTAL			387170	367815	19355	10990
	- F.A.	54	121	1	1000			8384
_	. 11	- 64	76	3	-34048	32346	3202	
	- III	-54	109	7	41202	39142	3860	
	IV.	-49	- 99	1	339957	32259	1698	
XY-CD	· V	-44	. 89	7.	27412	26041	1371	_
	VI	39	79	7	21567	20489	3078	
	VII	-34	69	7	36422	15601	821	
	VIII	29.	-95	1	11977	11378	599	
	100	-24	-49	7	8232	7620	-412	
		TOTAL		_	194817	185035	9741	8304
	6	RAND TO	TAL		581987	552861	29096	19374



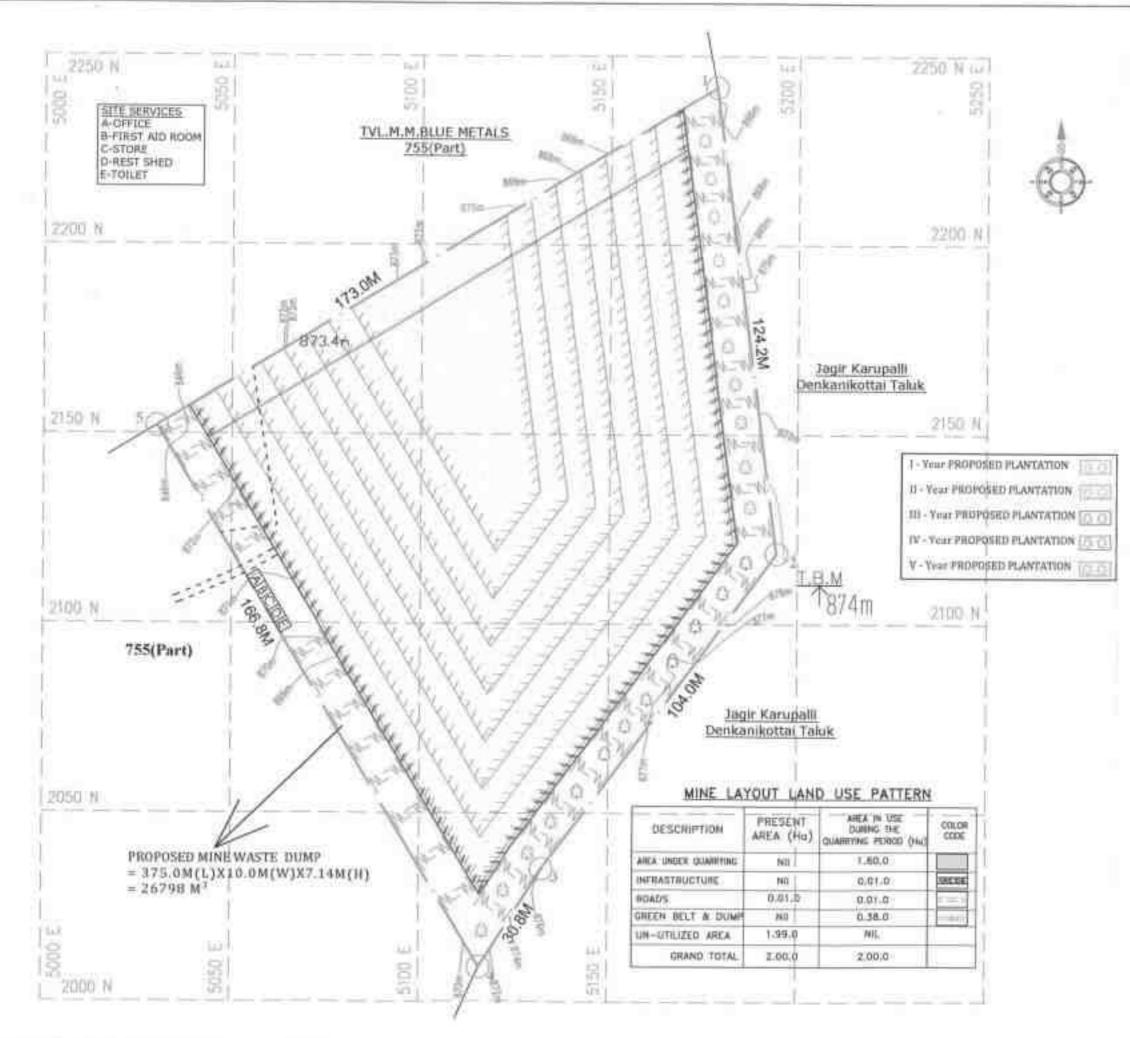



PLATE NO: VIII	
DATE OF SURVEY: 14-06	1-2019
APPLICANT ADDRESS:	
THIRU, S.M. HARISH, S/o. MUNIRAJ, D. No. 2/159, H SETTIPAL J.KARUPALLI POST, DENKANIKOTTAI TALUK KRISHNAGIRI DISTRICT	
INDEX	
QUARRY LEASE BOUNDARY	
10.0m SAFETY DISTANCE	[
TEMPORARY BENCH MARK	TBH 82494
TOP SOIL	VVV
ROUGH STONE	722
QUARRY PIT	1111
QUARRY ROAD	****
CONTOUR LINE	(TRA)
PROPOSED MINE WASTE DU	MP []]]]
MINE LAYOUT	1111
LOCATION OF QUARRY:	
EXTENT 2.00.0 Ha S.F.NO 755 (PART) VILLAGE PANCHAKS TALUK HOSUR DISTRICT KRISHNAGE	175) 175)
PROGRESSIVE MENE CI PLAN SCALE - 1 : 1000	LOSURE
PREPARED BY:	
E INTERPRETELLA DET C LEON HEIMARY, CENTERY THAT THE TAB. HEIM CHIERRED BY AND AND TO TRETHE HEIR OF MY ANOMALY	200000021

# ANNEXURE-VI VAO CERTIFICATE

Thiru. S.M. HARISH, Roughstone quarry in the S.F.No.755(Part) over an extent of 2.00.0ha. in Panchakshipuram Village, Hosur Taluk, Krishnagiri District.





C-4-603 S.M. Harish (Deponent)

V.

U

c

ų,

Ċ,

 Garge Additivity tert BO, FAN (NYAC) PURAN HOUSEN TALLIN

Jacon 2

HORUR TALLIK

# ANNEXURE-VII AFFIDAVIT AND CER DETAILS

INDIA NON JUDICIAL इंग्रीफ्रां जिनिनाडु TAMILNADU 14.02. 2022

भारतीय गैर ज्यायिक

S.M. HARISH, Krishnagiri M. S. CON CONT CON M. S. CONT CONT CON MUNICIPARITY (2003 MUNICIPARITY (2003 MUNICIPARITY (2003 MUNICIPARITY (2003) MUNICIPARITY

79252

20050

FIFTY

RUPEES

26.50

### AFFIDAVIT TO SEIAA, TAMIL NADU

I. S.M Harish, S/o. Muniraj residing at D.No.2/159. H.Settipalli Village, J.Karupalli Post, Cambrapikottai Taluk, Krishnagin District do hereby solemnly declare and sincerely affirm that, I have applied for getting environment clearance to SEIAA, Tamil Nadu for quarry lease for Rough Stone qua(typat Survey No.755(Part) over an area of 2.00.0 Ha in Panchakshipuram village, Hosur Taluk, Krishnagiri District, Tamil Nadu.

- I swear to state and confirm that within 10km area of the quarry site, i have applied for environmental clearance, none of the following is situated
  - a. Protected areas notified under the wild life (Protection) Act, 1972 (NBWL).
  - b. Critically polluted areas as notified by the central pollution control board constituted under
  - water (Prevention and control of Pollution) Act 1974.
  - Eco sensitive area as notified.
  - Interstate boundaries and international boundaries within 10km radius from the boundary of the proposed site.



of S.M. tracks

 I will complete the following Corporate Environment Responsibility (CER) activities before commencement of the quarrying activities.

CER Activity	Project cost (Rs)	CER cost 2.0% of Project cost (Rs)
Carrying out various developmental works in the nearby region based on the need of the locals.	Rs.1,86,45,000/-	Rs:3,72,900/-
Total cost Allocation	Rs.1,86,45,000/-	Rs.3,72,900/-

## 3. Details of quarry within 500m radius from the applied area:

5.N 0	Name and address of the lessee	Village & SE.No.	Extent in Hectare	G.O. No. & date	Lease Status
Exist	ting Quarries				
1	Tvl. M.M Blue Metals, No.1, RTO Building, Mathigiri Four Road, Hosur Taluk, Krishnagiri-635110	Panchakshipuram Village & 755(Part-2)	4.80.0 Ha	Roc. No. 96/2016/Mines dt:17.08.2016	22.08.2016 to 21.08.2026

S.N o	Name and address of	Village &	Extent in		Lease Status
	the lesse	SF.No.	Hectare	G.O. No. & date	127325-500156

5.N 0	Name and address of the lossee	Village & SF.No.	Extent in Hectare	G.O. No. & date	Lease Status	
đ	Thinu S.M Harish, S/o Muniraj, D.No.2/159, H-Settipatli Village, J.Karupatli Post, Dankanikottai, Krishnagiri District.	Panchakshipuram Viitage & 755(Part)	2.00.0 Ha	Roc.No.214/2019/Mines dt:13.06.2019	Precise area given Instant Proposal	



X 8 144003

Prop	osed / applied Quarries				
S.N o	Name and address of the lessee	Village & SF.No.	Extent in Hectare	G.O. No. & date	Lease Status
			-NH-		

- There will not be hindrance or disturbance to the people living no enrooted/ nearby my quarry site while transporting the mineral and due to quarrying activities.
- 5. There is no approved habitation within 300m radius from the periphery of my applied quarry.
- I swear that afforestation will be carried out during the course of quarrying operation and maintained.
- 7. The required insurance will be taken in the name of the laborers working in my quarry site.
- The existing road from the main road to quarry is in good condition and the same will be maintained and utilized for Transportation of Rough Stone.
- 9 I will not engage any child labor in my quarry site and I am aware that engaging child labor is punishable under the law.
- All types of safety / protective equipment will be provided to all the laborers working in my quarry.
- No permanent structures, temple etc., are located within 500m radius from the periphery of my quarry.

I ensure to do the social and Environment commitment as mentioned in the Mining plan to the best of my knowledge.

S.M Harish

(Deponent)



Poller til

Coll:(0)9443286345 M.SARAVANAKUMAR.B.SC.B.L. ADVOCATE & NOTARY, (GOVT: OF INDIA) NC:11,A.V.Manaton, Ist Gate, Neur Sons College, Junction Man Road, SALEM-638.005.

-3-

# ANNEXURE-VIII NABET CERTIFICATE





## National Accreditation Board for Education and Training



## **Certificate of Accreditation**

## Eco Tech Labs Pvt Ltd.,

## 48, 2nd Main Road, Ram Nagar South Extension, Pallikaranai, Chennai- 600100, T.N.

The organization is accredited as **Category-A** under the QCI-NABET Scheme for Accreditation of EIA Consultant Organization, Version 3: for preparing EIA-EMP reports in the following Sectors –

S. No	Contra Decoriation	Sector (as per)		Cat.
	Sector Description		MoEFCC	
1	Mining of minerals - including Open cast only	1	1 (a ) (i)	В
2	Thermal power plants	4	1(d)	Α
3	Coal washeries	6	2 (a)	В
4	Metallurgical industries - Ferrous only	8	3 (a)	В
5	Synthetic organic chemicals industry (dyes & dye intermediates; bulk drugs and intermediates excluding drug formulations; synthetic rubbers; basic organic chemicals, other synthetic organic chemicals and chemical intermediates)	21	5 (f)	A
6	Airports	29	7 (a)	А
7	Industrial estates/ parks/ complexes/areas, export processing Zones (EPZs), Special Economic Zones (SEZs), Biotech Parks, Leather Complexes	31	7 (c )	А
8	Building and construction projects	38	8 (a)	В
9	Townships and Area development projects	39	8 (b)	В

Note: Names of approved EIA Coordinators and Functional Area Experts are mentioned in SAAC minutes dated Apr. 20, 2021 and supplementary minutes dated Oct.19, 2021 posted on QCI-NABET website

The Accreditation shall remain in force subject to continued compliance to the terms and conditions mentioned in QCI-NABET's letter of accreditation bearing no. QCI/NABET/ENV/ACO/22/2217 dated Jan. 19, 2022. The accreditation needs to be renewed before the expiry date by Eco Tech Labs Pvt. Ltd., Chennai following due process of assessment.





Sr. Director, NABET Dated: Jan. 19, 2022 Certificate No. NABET/EIA/2124/SA 0147 Valid up to Sep. 15, 2023

For the updated List of Accredited EIA Consultant Organizations with approved Sectors please refer to QCI-NABET website.