GTMS/QMS/EIA-DRAFT/2024

DRAFT OF ENVIRONMENTAL IMPACT ASSESSMENT AND ENVIRONMENT MANAGEMENT PLAN FOR OBTAINING

Environmental Clearance under EIA Notification – 2006

Schedule Sl. No. 1 (a) (i): Mining Project

"B1" CATEGORY – MINOR MINERAL – CLUSTER – NON-FOREST LAND

CLUSTER EXTENT = 8.78.50hectares

At

Jagadevipalayam Village, Bargur Taluk,

Krishnagiri District, Tamil Nadu State

ToR Lr. No. SEIAA-TN/F.No.10214/SEAC/ToR-1559/2023 dated 27.09.2023

NAME AND ADDRESS OF THE PROPOSED PROJECT PROPONENT


Name and Address	Extent & S.F.No.	Mineral Production
Tmt.M.Sadhana No.2/A2, 3rd Cross, Gopalakrishna Colony, Krishnagiri District - 635 001	1.87.0 Ha & 366 (Part)	Granite 20% - 14031m ³ Granite Waste @ 80% -56123 m ³

ENVIRONMENTAL CONSULTANT

GEO TECHNICAL MINING SOLUTIONS



No: 1/213-B, Ground Floor, Natesan Complex Oddapatti, Collectorate Post office, Dharmapuri-636705. Tamil Nadu. E-mail: <u>info.gtmsdpi@gmail.com</u>, Website: <u>www.gtmsind.com</u> NABET ACC. NO: NABET/EIA/2124/SA 0184 Valid till: April,02,2024



ENVIRONMENTAL LAB

EXCELLENCE LABORATORY

No.23/93, 5th Street Ram Nagar, S.S.Colony,

Madurai, Tamil Nadu

NABL Certificate Number: TC-6932, Valid Until : 19.03.2024 Baseline Study Period – October 2023 through December 2023

TERMS OF REFERENCE (ToR) COMPLIANCE

ToR issued vide Letter No. SEIAA-TN/F.No.10214/SEAC/ToR-1559/2023 dated

27.09.2023

SPECIFIC COND		DITIONS
1	The PP shall furnish ownership details of all	The ownership details and detailed land
	survey numbers in EIA report.	survey numbers is given in the approved
		mining plan book in the Annexure III.
2	The PP shall submit the 'Action Plan' on the	The comments made in public hearing
	issues raised during the Public Hearing with	meeting will be submitted during final
	budgetary provisions for the same.	EIA report.
3	The PP shall submit the action plan for the	It is an Eco-friendly quarry operation; no
	controlled blasting measures so as to reduce	blasting is proposed.
	the impacts due to the blasting operation in	
	the proposed quarries within 1km of the	
	proposed quarry.	
4	The PP shall submit a 'Conceptual Mining	The Conceptual Mining Plan indicating
	Plan' indicating the ramp from the surface to	the benches is shown in the approved
	the pit bottom keeping the benches intact for	mining plan in Annexure III.
	the dimension as stipulated in the Approved	
	Mining Plan.	
5	The PP shall enumerate the structures	Details of the structures within 500m
	located within 500m radius of the proposed	radius with nature of buildings/structures
	quarry with classifying the nature of	& its age, number of occupants is shown
	buildings/structures & its age, number of	in the figure 3.31 under Chapter III,
	occupants and their profession, distance of	p.101.
	its existing location to the proposed quarry.	
6	In the case of existing/operating mines, a letter	r obtained from the concerned AD
0	6 (Mines) shall be submitted and it shall be submitted and it shall include the following	
	i Original pit dimension	
	ii Quantity achieved Vs EC Approved	
	Quantity	
	iii Balance Quantity as per Mineable	
	Reserve calculated	

	iv	Mined out Depth as on date Vs EC	
		permitted depth	As it is a fresh quarry, the conditions are
	v	Details of illegal/illicit mining	not applicable.
	vi	Violation in the quarry during the past	
		working	
	vii	Quantity of material mined out outside	
		the mine lease area	
	viii	Condition of safety zone/benches	
	ix	Revised/modified Mining Plan	
		showing the benches of not exceeding	
		6m height and ultimate depth of not	
		exceeding 50m.	
7	Deta	ils of habitations around the proposed	VAO certificate is attached in the
	mini	ng area and latest VAO certificate	Annexure IV.
	rega	rding the location of habitations within	
	300r	n radius from the periphery of the site	
8	The	proponent is requested to carry out a	There are no structures such as dwelling
	surv	ey and enumerate on the structures	houses, places of worship, industries,
		ted within the radius of (i) 50m, (ii)	factories, sheds, etc. within the radius of
		m, (iii) 200m and (iv) 300m (v) 500m	300m from the proposed project area.
		be enumerated with the details such as	VAO certificate is attached in the
		lling houses with number of occupants,	Annexure IV.
		ther it belongs to the owner (or) not,	
	-	es of worship, industries, factories,	
		s, etc with indicating the owner of the	
		ding, nature of construction, age of the	
		ding, number of residents, their	
	-	ession and income, etc.	
9		PP shall submit a detailed hydrological rt indicating the impact of proposed	Detailed hydrogeological study was
	-	rying operations on the waterbodies like	carried out. The results have been
	lake	, water tanks, etc are located within 1km	discussed Section 3.2 under Chapter III,
	of th	e proposed quarry.	pp.41-54.

10	The proponent shall carry out Bio diversity	Details regarding Bio diversity is given
	study through reputed Institution and the	in the Section 3.5 under Chapter III,
	same shall be included in EIA Report.	pp.69-95.
11	The DFO letter stating that the proximity	DFO letter is attached in the Annexure
	distance of reserve Forests, Protected Areas,	III.
	Sanctuaries, Tiger reserve etc, upto a radius	
	of 25km from the proposed site.	
12	In the case of proposed lease in an existing	As it is a fresh lease area, the Slope
	(or old) quarry where the benches are not	Stability report is not required.
	formed (or) partially formed as per the	
	approved Mining plan, the project proponent	
	(PP) shall prepare and submit an 'Slope	
	Stability Action plan' for carrying out the	
	realignment of the benches in the proposed	
	quarry lease after it is approved by the	
	concerned Asst. Director and mining during	
	the time of appraisal for obtaining the EC.	
13	However, in case of the fresh/virgin	As it is a fresh lease quarry, the
	quarries, the proponent shall submit a	conditions are not applicable.
	conceptual 'Slope Stability Plan' for the	
	proposed quarry during the appraisal while	
	obtaining the EC, when the depth of the	
	working is extended beyond 30m below	
	ground level.	
14	The PP shall furnish the affidavit stating that	It is an Eco-friendly quarry operation; no
	the blasting operation in the proposed quarry	blasting is proposed.
	is carried out by the statutory competent	
	person as per the MMR 1961 such as blaster,	
	mining mate, mine foreman, II/I Class mines	
	manager appointed by the proponent.	
15	The PP shall present a conceptual design for	A conceptual design of blasting has been
		1 6 6
	carrying out only controlled blasting	given in Section 2.6 under Chapter II,

		17.00
	operation involving line drilling and muffle	pp.17-28.
	blasting in the proposed quarry such that the	
	blast-induced ground vibrations are	
	controlled as well as no fly rock travel	
	beyond 30 m from the blast site.	
16	The EIA Coordinators shall obtain and	The Lesse has two granite mines in
10	The EIA coordinators shall obtain and furnish the details of quarry/quarries operated by the proponent in the past, either in the same location or elsewhere in the State with video and photographic evidences.	Kondappanayanapalli village, Bargur Taluk, Krishnagiri District. The lease period granted for 20 years by the DGM, TN. 1.The EC Granted for Grey Granite in S.F.No. 133/7(P), etc over an extent of 2.35.0Ha, vide, Lr.No. SEIAA/TN/F.No.7263/EC. No.5288/2022, Dated.05.09.2022. 2. The EC Granted for Grey Granite quarry project over an Extent of 1.46.0Ha in S.F.Nos. 133/2A (P) and 133/2B1A(P) vide,Lr.No.SEIAA/ TN/F.No.7264/ EC.No.5292/2022,
		Dated.05.09.2022.
17	If the proponent has already carried out the marea after 15.01.2016, then the proponent	
	AD/DD, mines.	
	a What was the period of the operation and stoppage of the earlier mines with last work permit issued by the AD/DD mines?	
	b Quantity of minerals mined out.	
	c. Highest production achieved in any one year	
	d. Detail of approved depth of mining.	As it is a new quarry, the conditions are
	e. Actual depth of the mining achieved earlier.	not applicable.
	f. Name of the person already mined in that leases area.	
	g. If EC and CTO already obtained, the copy of the same shall be submitted.	
	h. Whether the mining was carried out as per the approved mine plan (or EC if issued) with stipulated benches.	
20	All corner coordinates of the mine lease	All corner coordinates of the mine lease
	area. superimposed on a High-Resolution	area have been superimposed on a high-

	Imagery/Toposheet, topographic sheet,	resolution Google Earth Image, as
	geomorphology, lithology and geology of	shown in Figure 2.4, under Chapter II,
	the mining lease area should be provided.	p.13.
	Such an Imagery of the proposed area	
	should clearly show the land use and other	
	ecological features of the study area (core	
	and buffer zone).	
21	The PP shall carry out Drone video survey	Drone video showing fencing and
	covering the cluster, green belt, fencing etc.,	greenbelt development will be submitted
		in the final EIA report.
22	The proponent shall furnish photographs of	• There are no any water bodies
	adequate fencing, green belt along the	around the lease area.
	periphery including replantation of existing	• The safety distance of the lease
	trees & safety distance between the adjacent	boundary between the adjacent
	quarries & water bodies nearby provided as	quarries is provided in the
	per the approved mining plan.	Approved mining plan book.
		• The photography of greenbelt
		and fencing will be submitted in
		the final EIA Report.
		• The details about replantation
		and number of trees to planted is
		discussed in the Section 4.6
		under Chapter IV, pp.119-126.
23	The Project Proponent shall provide the	The mineral reserves of the project have
	details of mineral reserves and mineable	been discussed in Section 2.5 under
	reserves, planned production capacity,	Chapter II, pp.17. The anticipated
	proposed working methodology with	impact of mining on land, air, noise,
	justifications, the anticipated impacts of the	water, soil, biology, and socio economy
	mining operations on the surrounding	is discussed under Chapter IV, pp.105-
	environment and the remedial measures for	130.
	the same.	
24	The Project Proponent shall provide the	Details of manpower required for this
	Organization chart indicating the	project have been given in Table 2.11
	organization chart indicating the	project have been given in Table 2.11

	appointment of various statutory officials	under Chapter II, p.28.
	and other competent persons to be appointed	
	as per the provisions of Mines Act, 1952 and	
	the MMR, 1961 for carrying out the	
	quarrying operations scientifically and	
	systematically in order to ensure safety and	
	to protect the environment.	
25		Detailed hydrogeological study was
23	The Project Proponent shall conduct the	
	hydro-geological study considering the	carried out. The results have been
	contour map of the water table detailing the	discussed Section 3.2 under Chapter III,
	number of ground water pumping & open	pp.41-54.
	wells, and surface water bodies such as	
	rivers, tanks, canals, ponds etc. within 1 km	
	(radius) along with the collected water level	
	data for both monsoon and non-monsoon	
	seasons from the PWD/ TWAD so as to	
	assess the impacts on the wells due to	
	mining activity. Based on actual monitored	
	data, it may clearly - be shown whether	
	working will intersect groundwater,	
	Necessary data and documentation in this	
	regard may be provided.	
26	The proponent shall furnish the baseline data	The baseline data were collected for the
	for the environmental and ecological	environmental components including
	parameters with regard to surface	land, soil, water, air, noise, biology,
	water/ground water quality, air quality, soil	socio-economy, and traffic and the
	quality & flora/fauna including	results have been discussed under
	traffic/vehicular movement study.	Chapter III, pp. 30-104.
27	The Proponent shall carry out the	Results of cumulative impact study due
	Cumulative impact study due to mining	to mining operations are given in
	operations carried out in the quarry	Section 7.3 under Chapter VII, pp.145-
	specifically with reference to the specific	148.
	environment in terms of soil health,	
L		

	biodiversity, air pollution, water pollution,	
	climate change and flood control & health	
	C	
	impacts. Accordingly, the Environment	
	Management plan should be prepared	
	keeping the concerned quarry and the	
	surrounding habitations in the mind.	
28	Rain water harvesting management with	Water for dust suppression, greenbelt
	recharging details along with water balance	development and domestic use will be
	(both monsoon & non-monsoon) be	sourced from accumulated
	submitted.	rainwater/seepage water in mine pits and
		purchased from local water vendors
		through water tankers on daily
		requirement basis. Drinking water will
		be sourced from the approved water
		vendors. The details of the rain water
		harvesting management plan is shown in
		the Annexure V.
29	Land use of the study area delineating forest	Land use of the study area delineating
	area, agricultural land, gazing land, wildlife	forest area, agricultural land, grazing
	sanctuary, national park, migratory routes of	land, wildlife sanctuary, national park,
	fauna, water bodies, human settlements and	migratory routes of fauna, water bodies,
	other ecological features should be	human settlements and other ecological
	indicated. Land use plan of the mine lease	features has been discussed in Section
	area should be prepared to encompass	3.1 under Chapter III, pp.31-40. The
	preoperational, operational and post	details of surrounding sensitive
	operational phases and submitted. Impact, if	ecological features have been provided
	any, of change of land use should be given.	in Table 3.43 under Chapter III, p.102.
	any, or change of fand use should be given.	Land use plan of the project area
		showing pre-operational, operational and
		post-operational phases are discussed in
		Table 2.7 under Chapter II, p.21.
30	Details of the land for storage of	This condition is not applicable to this
	Overburden/Waste Dumps (or) Rejects	project because no dumps have been

	outside the mine lease. such as extent of land	proposed outside the lease area.
	area, distance from mine lease' its land use,	proposed calerae and rease area.
	R&R issues. If any, should be provided.	
31		This condition is not applicable to this
51	Proximity to Areas declared as 'Critically	This condition is not applicable to this
	Polluted' (or) the Project areas which attracts	project because this project is not
	the court restrictions for mining operations,	located in proximity to the areas of areas
	should also be indicated and where so	declared as 'Critically Polluted' (or) the
	required' clearance certifications from the	project areas which attracts the court
	prescribed Authorities, such as the TNPCB	restrictions for mining operations.
	(or) Dept. of Geology and Mining should be	
	secured and furnished to the effect that the	
	proposed mining activities could be	
	considered.	
32	Description of water conservation measures	Water for dust suppression, greenbelt
	proposed to be adopted in the Project should	development and domestic use will be
	be given. Details of rainwater harvesting	sourced from accumulated
	proposed in the Project, if any, should be	rainwater/seepage water in mine pits and
	provided.	purchased from local water vendors
		through water tankers on daily
		requirement basis. Drinking water will
		be sourced from the approved water
		vendors. Details of the rain water
		harvesting management plan is shown in
		the Annexure V.
33	Impact on local transport infrastructure due	Details regarding the impact of the
	to the Project should be indicated.	project on traffic are given in Section 3.7
	5	under Chapter III, pp.98-99.
34	A tree survey study shall be carried out	A detailed tree survey was caried out
	(nos., name of the species, age, diameter	within 300 m radius and the results have
	etc,) both within the mining lease applied	been discussed in Section 3.5 under
	area & 300m buffer zone and its	Chapter III, pp.69-95.
	management during mining activity.	
35	A detailed mine closure plan for the	A progressive mine closure plan has
55	_	
	proposed project shall be included in	been attached with the approved mining

	EIA/EMP report which should be site-	plan report in Annexure III. The budget
	specific.	details for the progressive mine closure
	specific	plan are shown in Table 2.8 under
		Chapter II, p.24.
36	As a part of the study of flora and fauna	The EIA coordinator and the FAE for
50	around the vicinity of the proposed site, the	ecology and biodiversity visited the
	EIA coordinator shall strive to educate the	study area and educated the local
	local students on the importance of	students about the importance of
	preserving local flora and fauna by involving	protecting the biological environment.
	them in the study, wherever possible.	
37	The purpose of green belt around the project	A detailed greenbelt development plan
	is to capture the fugitive emissions, carbon	has been provided in Section 4.6 under
	sequestration and to attenuate the noise	Chapter IV, pp.119-126.
	generated, in addition to improving the	
	aesthetics A wide range of indigenous plant	
	species should be planted as given in the	
	appendix-I in consultation with the DFO,	
	State Agriculture University and local	
	school/college authorities. The plant species	
	with dense/moderate canopy of native origin	
	should be chosen. Species of	
	small/medium/tall trees alternating with	
	shrubs should be planted in a mixed manner.	
38	Taller/one year old Saplings raised in	The FAE of ecology and biodiversity
	appropriate size of bags, preferably eco-	has advised the project proponent that
	friendly bags should be planted as per the	saplings of one year old raised in the
	advice of local forest authorities,	eco-friendly bags should be purchased
	botanist/Horticulture with regard to site	and planted with the spacing of 3 m
	specific choices. The proponent shall	between each plant around the proposed
	earmark the greenbelt area with GPS	project area as per the advice of local
	coordinates all along the boundary of the	forest authorities/botanist.
	project site with at least 3 meters wide and	
	in between blocks in an organized manner.	

39	A Disaster management plan shall be	A disaster management plan for the
	prepared and included in the EIA/EMP	project has been provided in Section 7.2
	Report for the complete life of the proposed	under Chapter VII, pp.141-145.
	quarry (or) till the end of the lease period.	
40	A Risk Assessment and management plan	A risk assessment plan for the project
40		
	shall be prepared and included in the	has been provided in Section 7.1 under
	EIA/EMP Report for the complete life of the	Chapter VII, pp.137-140.
	proposed quarry (or) till the end of the lease	
	period.	
41	Occupational Health impacts of the Project	Occupational health impacts of the
	should be anticipated and the proposed	project and preventive measures have
	preventive measures spelt out in detail.	been discussed in detail in Section 4.8
	Details of pre-placement medical	under Chapter IV, pp.127 & 129.
	examination and periodical medical	
	examination schedules should be	
	incorporated in the EMP. The project	
	specific occupational health mitigation	
	measures with required facilities proposed in	
	the mining area may be detailed.	
42	Public health implications of the Project and	No public health implications are
	related activities for the population in the	anticipated due to this project. Details of
	impact zone should be systematically	CSR and CER activities have been
	evaluated and the proposed remedial	discussed in Sections 8.6 and 8.7 under
	measures should be detailed along with	Chapter VIII, pp.152 & 153.
	budgetary allocations.	
43	The Socio-economic studies should be	No negative impact on socio-economic
	carried out within a 5 km buffer zone from	environment of the study area is
	the mining activity. Measures of socio-	anticipated and this project shall benefit
	economic significance and influence to the	the socio-economic environment by
	local community proposed to be provided by	offering employment for 22 people
	the Project Proponent should be indicated.	directly as discussed in Section 8.1
	As far as possible, quantitative dimensions	under Chapter VIII, p.151.
	may be given with time frames for	
	implementation.	

44	Details of litigation pending against the	No litigation is pending in any court
	project, if any, with direction /order passed	against this project.
		against tins project.
	by any Court of Law against the Project	
	should be given.	
45	Benefits of the Project if the Project is	Benefits of the project details have been
	implemented should be spelt out. The	given under Chapter VIII, pp.151-153.
	benefits of the Project shall clearly indicate	
	environmental, social, economic,	
	employment potential, etc.	
46	If any quarrying operation were carried out	It is fresh lease area and the condition is
	in the proposed quarrying sile for which now	not applicable.
	the EC is sought, the Project Proponent shall	
	furnish the detailed compliance to EC	
	conditions given in the previous EC with the	
	site photographs which shall duly be	
	certified by MoEF & CC, Regional Office,	
	Chennai (or) the concerned DEE/TNPCB.	
47	The PP Shall prepare the EMP for the entire	A detailed environment management
	life/lease period of mine and also Furnish	plan has been prepared following the
	the sworn affidavit starting to Abide the	suggestion made by SEAC, as shown in
	EMP for the entire life of mine.	Chapter X, pp.155-175. The sworn
		affidavit stating to abide the EMP for the
		entire life of mine will be submitted
		along with Presentation.
48	Concealing any factual information or	The EIA report has been prepared
-	submission of false/fabricated data and	keeping in mind the fact that concealing
	failure to comply with any of the conditions	any factual information or submission of
	mentioned above may result in withdrawal	false/fabricated data and failure to
	of this Terms of Conditions besides	comply with any of the conditions
		mentioned above may lead to withdrawal of this terms of reference
	Environment (Protection) Act' 1986.	
		besides attracting penal provisions in the
		Environment (Protection) Act, 1986.

The proposal was placed in the 658th Authority meeting held on 26.09.2023 & 27.09.203 The authority noted that this proposal was placed for appraisal in 407th meeting of SEAC held on 07.09.2023, the committee has furnished its recommendations for granting ToR with public hearing subject to the conditions stated therein. After detailed discussions, the Authority accepts the recommendation of SEAC and decided to grant Terms of Reference (ToR) along with Public Hearing under cluster for undertaking the combined Environment Impact Assessment Study and preparation of separate Environment Management Plan subject to the conditions recommended by SEAC & normal conditions in addition to the following conditions mentioned in 'Annexure B' of this minute.

	Annexui	re 'B'
	Cluster Management Committee	
1	Cluster Management Committee shall be framed which must include all the proponents in the cluster as members including the existing as well as proposed quarry.	A cluster management committee including all the proponents of the colour granite quarrying projects within the cluster of 500 m radius will be constituted for the effective implementation of green belt development plan, water sprinkling, blasting, etc.
2	The members must coordinate among themselves for the effective implementation of EMP as committed including Green Belt Development Water sprinkling, tree plantation, blasting etc.,	The members of the cluster management committee will be instructed to carry out EMP in coordination.
3	The List of members of the committee formed shall be submitted to AD/Mines before the execution of mining lease and the same shall be updated every year to the AD/Mines.	The list of members of the committee formed will be submitted to AD/Mines before the execution of mining lease.
4	Detailed Operational Plan must be submitted which must include the blasting frequency with respect to the nearby quarry situated in the cluster, the usage of haul roads by the individual quarry in the form of route map and network.	All the information has been discussed in Section 2.6 & 2.7 under Chapter II, pp.17-29.

5	The committee shall deliberate on risk	It will be informed to the committee
5	management plan pertaining to the cluster in	
	a holistic manner especially during natural	
	calamities like intense rain and the	
	mitigation measures considering the	
	inundation of the cluster and evacuation	
	plan.	
6	The Cluster Management Committee shall	It will be advised to the cluster
	form Environmental Policy to practice	management committee to practice
	sustainable mining in a scientific and	sustainable mining in a scientific and
	systematic manner in accordance with the	systematic manner in accordance with
	law. The role played by the committee in	the law. The role played by the
	implementing the environmental policy	committee in implementing the
	devised shall be given in detail.	environmental policy devised will be
		given in detail.
7	The committee shall furnish action plan	A proper action plan regarding the
	regarding the restoration strategy with	restoration will be followed by the
	respect to the individual quarry falling under	committee.
	the cluster in a holistic manner.	
8	The committee shall furnish the Emergency	The committee will submit the
	Management plan within the cluster.	emergency management plan to the
		respective authority in the stipulated
		time period.
9	The committee shall deliberate on the health	The information on the health of the
	of the workers/staff involved in the mining	workers and the local people will be
	as well as the health of the public.	updated periodically.
10	The committee shall furnish an action plan	A proper action plan with reference to
	to achieve sustainable development goals	water, sanitation & safety will be
	with reference to water, sanitation & safety.	devised and submitted by the committee
		to the respective authority.
11	The committee shall furnish the fire safety	The committee will submit the fire
	and evacuation plan in the case of fire	safety and evacuation plan as discussed
	accidents.	in Section 7.2 under Chapter VII,
		pp.141-145.
L		

		Impact study	of Mining
12	Deta	ailed study shall be carried out in regard	to impact of mining around the proposed
	min	e lease area covering the entire mine lease	period as per precise area communication
	orde	er issued from reputed research institutions	s on the following
	a	Soil health & soil biological, physical land chemical features.	Soil health and biodiversity have been discussed in Sections 3.1 and 3.5 respectively under Chapter III, pp.31-40
			& pp.69-95.
	b	Climate change leading to Droughts, Floods etc.	Climatic condition of the proposed project area has been discussed in Section 3.3 under Chapter III, pp.54-65.
	с	Pollution leading to release of Greenhouse gases (GHG), rise in Temperature, & Livelihood of the local People.	The information about CO2 emission has been added to Section 4.6 under Chapter IV, pp.119-126.
	d	Possibilities of water contamination and impact on aquatic ecosystem health.	Possibilities of both surface and ground water contamination have been discussed in Section 4.3 under Chapter IV, pp.106 & 107. The impact on aquatic species has been discussed in Section 4.6 under Chapter IV, pp.119- 126.
	e	Agriculture, Forestry, & Traditional practices.	Sorgum, millet, groundnut, and coconut are the primary crops that are cultivated in the study area.
	f	Hydrothermal/Geothermal effect due to destruction in the Environment.	The average geothermal gradient of earth is 25° C/km. As the proposed depth of mining is 30 m below the local ground level, the temperature will increase by 0.83° C at the depth of mining.
	g	Bio-geochemical processes and its foot prints including environmental stress.	Data is not included.

	h	Sediment geochemistry in the surface	The details are given in the Table 3.4
		streams.	under Chapter III, p.40.
		Agriculture & Agr	ro-Biodiversity
13	Impa	act on surrounding agricultural fields	There shall be negligible air emissions
	arou	nd the proposed mining area.	or effluents from the project site. During
			loading the truck, dust generation will be
			likely. This shall be a temporary effect
			and not anticipated to affect the
			surrounding vegetation significantly, as
			shown in Section 4.6 under Chapter IV,
			pp.119-126.
14	Impa	act on soil flora & vegetation around the	The details on flora have been provided
	proje	ect site.	in Section 3.5 under Chapter III, pp.69-
			95. There is no schedule I species of
			animals observed within study area as
			per Wildlife Protection Act, 1972 and no
			species falls in vulnerable, endangered
			or threatened category as per IUCN.
			There is no endangered red list species
			found in the study area.
15	Deta	ils of type of vegetations including no.	Details of vegetation in the lease area
	of t	rees & shrubs within the proposed	have been provided in Section 3.5 under
	mini	ng area shall be given and if so,	Chapter III, pp.69-95. Details about
	trans	plantation of such vegetations all along	transplantation of plants have been
	the	boundary of the proposed mining area	provided in Section 4.6 under Chapter
	shall	committed mentioned in EMP.	IV, pp.119-126.
16	The	Environmental Impact Assessment	The ecological details have been
	shou	ld study the biodiversity, the natural	provided in Section 3.5 under Chapter
	ecos	ystem, the soil micro flora, fauna and	III, pp.69-95 and measures have been
	soil	seed banks and suggest measures to	provided in Section 4.6 under Chapter
	mair	tain the natural Ecosystem.	IV, pp.119-126.
17	Acti	on should specifically suggest for	All the essential environmental
	susta	inable management of the area and	protective measures will be followed by
			XV

	restoration of ecosystem for flow of goods	the proponent to manage the surrounding
	and services.	environment and restore the ecosystem,
		as discussed in Chapter IV, pp.105-130.
18	The project proponent shall study and	The impact of project on the land
10		1 1 0
	furnish the impact of project on plantations	environment has been discussed in
	in adjoining patta lands, Horticulture,	Section 4.1 under Chapter IV, pp.105-
	Agriculture and livestock.	106.
	Fores	
19	The project proponent shall study on impact	The project proponent shall do barbed
	of mining on Reserve forests free ranging	wire fencing work and develop a green
	wildlife.	belt around the lease area to prevent
		wildlife from entering the site.
20	The Environmental Impact Assessment	The impacts of the project on ecology
	should study impact on forest, vegetation,	and biodiversity have been discussed in
	endemic, vulnerable and endangered	Section 4.6 under Chapter IV, pp.119-
	indigenous flora and fauna.	126.
21	The Environmental Impact Assessment	The impacts of the project on standing
	should study impact on standing trees and	trees and the existing trees have been
	the existing trees should be numbered and	discussed in Section 4.6 under Chapter
	action suggested for protection.	IV, pp.119-126.
22	The Environmental Impact Assessment	There are no protected areas, National
	should study impact on protected areas,	Parks, Corridors and Wildlife pathways
	Reserve Forests, National parks, corridors	near project site. The list of
	and wildlife pathways, near project site.	environmentally sensitive areas within
	1 2 7 1 3	10 km radius has been provided in Table
		3.43 under Chapter III, p.102.
	Water Envi	ronment
23	Hydro-geological study considering the	Detailed hydrogeological study was
	contour map of the water table detailing the	carried out. The results have been
	number of ground water pumping & open	discussed Section 3.2 under Chapter III,
	wells, and surface water bodies such as	pp.41-54.
	rivers, tanks, canals, ponds etc. within 1 km	
	(radius) so as to assess the impacts on the	
L		

	nearby waterbodies due to mining activity.	
	Based on actual monitored data, it may	
	clearly be shown whether working will	
	intersect groundwater. Necessary data and	
	documentation in this regard may be	
	provided, covering the entire mine lease	
	period.	
24	Erosion control measures.	Garland drainage structures will be
		constructed around the lease area to
		control the erosion, as discussed in
		Section 4.3 under Chapter IV, pp.106 &
		108.
25	Detailed study shall be carried out in regard	The matter has been discussed under
	to impact of mining around the proposed	Chapter IV, pp.105-130.
	mine lease area on the nearby villages,	
	waterbodies/rivers & any ecological fragile	
	areas.	
26	The project proponent shall study impact on	An analysis for food chain in aquatic
	fish habitats and the food WEB/food chain	ecosystem has been discussed in Section
	in the water body and Reservoir.	3.5.1 under Chapter 3, pp.70-86.
27	The project proponent shall study and	The impacts of the proposed project on
	furnish the details on potential fragmentation	the surrounding environment have
	impact on natural environment, by the	discussed in Chapter IV, pp105-130.
	activities.	
28	The project proponent shall study and	The impact of the proposed project on
	furnish the impact on aquatic plants and	aquatic plants and animals in water
	animals in water bodies and possible scars	bodies has been discussed in Section 4.6
	on the landscape, damages to nearby caves,	under Chapter IV, pp.119-126.
	heritage site, and archaeological sits possible	
	land form changes visual and aesthetic	
	impacts.	
29.	The Terms of Reference should	The impact of mining on soil
		-

	specifically study impact on soil health, soil	environment has been discussed in
	erosion, the soil physical, chemical	Section 4.2 under Chapter IV, pp.106.
	components.	
30	The Environmental Impact Assessment	The impacts on water bodies, streams,
	should study on wetlands, water bodies,	lakes have been discussed in Section 4.3
	rivers streams, lakes and farmer sites.	under Chapter IV, pp.106 - 108.
	Energy	
31	The measures taken to control Noise, Air,	The measures taken to control noise, air,
	water, Dust control and steps adopted to	water, and dust have been given under
	efficiently utilise the Energy shall be	
	furnished.	1 /11 /2 /2
	Climate Cha	
32	The Environmental Impact Assessment shall	<u> </u>
52	study in detail the carbon emission and also	to mitigate carbon emission have been
	suggest the measures to mitigate carbon	discussed in Section 4.6 under Chapter
	emission including development of carbon	
	sinks and temperature reduction including	1v, pp. 117 120.
	control of other emission and climate	
	mitigation activities.	
33	The Environmental Impact Assessment	The matter has been discussed in
	should study impact on climate change,	Chapter IV, pp. 105-130.
	temperature rise, pollution and above soil &	
	below soil carbon stock.	
	Mine Closu	ıre Plan
34	Detailed Mine closure plan covering the	A progressive mine closure plan has
	entire mine lease period as per precise area	been attached with the approved mining
	communication order issued.	plan report in Annexure III. The budget
		details for the progressive mine closure
		plan are shown in Table 2.9a under
		Chapter II, p.24.
	EMI	Р

35	Detailed Environment Management plan	A detailed Environment Management
	along with adaptation, mitigation & remedial	plan has been given under Chapter X,
	strategies covering the entire mine lease	pp.155-175.
	period as per precise area communication	
	order issued.	
36	The Environmental Impact Assessment	A detailed Environment Management
	should hold detailed study on EMP with	plan has been given in Tables 10.10 &
	budget for green belt development and mine	10.11 under Chapter X, pp.167-175.
	closure plan including disaster management	
	plan.	
	Risk Asse	ssment
37	To furnish risk assessment and management	The risk assessment and management
	plan including anticipated vulnerabilities	plan for this project has been provided in
	during operational and post operational	Section 7.1 under Chapter VII, pp.137-
	phases of Mining.	140.
	Disaster Manag	gement Plan
38	To furnish disaster management plan and	The disaster management plan for this
	disaster mitigation measures in regard to all	project has been provided in Section 7.2
	aspects to avoid/reduce vulnerability to	under Chapter VII, pp.141-145.
	hazards & to cope with disaster/untoward	
	accidents in & around the proposed mine	
	lease area due to the proposed method of	
	mining activity & its related activities	
	covering the entire mine lease period as per	
	precise area communication order issued.	
	Othe	rs
39.	The project proponent shall furnish VAO	The VAO certificate of 300 m radius is
	certificate with reference to 300 m radius	enclosed in the Annexure IV.
	regard to approved habitations, schools,	
	Archaeological sites, structures, railway	
	lines, roads, water bodies such as streams,	
	odai, vaari, canal, river, lake pond, tank etc.	

	40	As per the MoEF & CC office memorandum F.No.22-65/2017-IA.III dated: 30.09.2020 and 20.10.2020 the proponent shall address the concerns raised during the public consultation and all the activities proposed shall be part of the Environment Management plan.	The concerns raised during public consultation will be submitted in the final EIA report.
	41	The project proponent shall study and furnish the possible pollution due to plastic and microplastic on the environment. The ecological risks and impacts of plastic & microplastics on aquatic environment and fresh water systems due to activities, contemplated during mining may be investigated and reported.	The matter on plastic waste management has been given in Section 7.4 under Chapter VII, p.148 & 149.
		STANDARD TERMS O	FREFERENCE
	1.	Year-wise production details since 1994 should be given, clearly stating the highest production achieved in any one year prior to 1994. It may also be categorically informed whether there had been any increase in production after the EIA Notification 1994 came into force, w.r.t. the highest production achieved prior to 1994.	Not applicable. This is not a violation category project. This proposal falls under B1 category.
	2.	A copy of the document in support of the fact that the proponent is the rightful lessee of the mine should be given.	The proposed site for quarrying is a Government Poramboke land. A copy of the document showing that the proponent is the rightful lessee has been enclosed along with the approved mining plan in Annexure III.
	3.	All documents including approved mine plan, EIA and Public Hearing should be compatible with one another in terms of the mine lease area, production levels, waste generation and its management, mining technology etc. and should be in the name of the lessee. All corner coordinates of the mine lease	All the documents are in the name of the lessee. All corner coordinates of the mine lease
F	4.	All corner coordinates of the mine lease	All corner coordinates of the mine lea

	area, superimposed on a High-Resolution	area have been superimposed on a high-
	Imagery/ toposheet, topographic sheet,	resolution Google Earth Image, as
	geomorphology and geology of the area	shown in Figure 2.4, under Chapter II,
	should be provided. Such an Imagery of the	p.13.
	proposed area should clearly show the land	P.10.
	use and other ecological features of the	
	study area (core and buffer zone).	
5.	Information should be provided in Survey of	Toposheets of Survey of India have been
5.	India Toposheet in 1:50,000 scale indicating	used for showing sampling locations of
	geological map of the area, geomorphology	air, soil, water, and noise, as shown in
	of land forms of the area, existing minerals	Chapter III, pp.30-104.
	and mining history of the area, important	
	water bodies, streams and rivers and soil	
	characteristics.	
6.	Details about the land proposed for mining	The lease area was inspected by the
	activities should be given with information	officers of Department of Geology along
	as to whether mining conforms to the land	with revenue officials and found that the
	use policy of the State; land diversion for	land is fit for quarrying under the policy
	mining should have approval from State land	of State Government.
	use board or the concerned authority.	
7.	It should be clearly stated whether the	The proponent has framed
	proponent Company has a well laid down	Environmental Policy and the same has
	Environment Policy approved by its Board	been discussed in Section 10.1 under
	of Directors? If so, it may be spelt out in the	Chapter X, p.155 & 156.
	EIA Report with description of the	
	prescribed operating process/ procedures to	
	bring into focus any infringement/ deviation/	
	violation of the environmental or forest	
	norms/conditions? The hierarchical system	
	or administrative order of the Company to	
	deal with the environmental issues and for	
	ensuring compliance with the EC conditions	
	may also be given. The	

	system of reporting of non-compliances /	
	violations of environmental norms to the	
	Board of Directors of the Company and/or	
	shareholders or stakeholders at large, may	
	also be detailed in the EIA Report.	
8.	Issues relating to Mine Safety, including	It is an opencast quarrying operation
	subsidence study in case of underground	proposed to operate in Manual method.
	mining and slope study in case of open cast	The rough stone formation is a hard,
	mining, blasting study etc. should be	compact and homogeneous body. The
	detailed. The proposed safeguard measures	height and width of the bench will be
	in each case should also be provided.	maintained as 5m with 90^0 bench angles.
		Quarrying activities will be carried out
		under the supervision of Competent
		Persons like Mines Manager, Mines
		Foreman and Mining Mate. Necessary
		permissions will be obtained from
		DGMS after obtaining Environmental
		Clearance.
9.	The study area will comprise of 10 km zone	The study area considered for this study
	around the mine lease from lease periphery	is of 5 km radius for air, soil, water, and
	and the data contained in the EIA such as	noise level sample collections, while the
	waste generation etc., should be for the life	study area is 10 km radius for ecology
	of the mine / lease period.	and biodiversity studies and all data
		contained in the EIA report such as
		waste generation etc., is for the life of
		the mine / lease period.
10.	Land use of the study area delineating forest	Land use of the study area delineating
	area, agricultural land, grazing land, wildlife	forest area, agricultural land, grazing
	sanctuary, national park, migratory routes of	land, wildlife sanctuary, national park,
	fauna, water bodies, human settlements and	migratory routes of fauna, water bodies,
	other ecological features should be	human settlements and other ecological
	indicated. Land use plan of the mine lease	features has been discussed in Section
	area should be prepared to encompass	3.1, under Chapter III, pp.31-40. The
L		

	preoperational, operational and post	details of surrounding sensitive
	operational phases and submitted. Impact, if	ecological features have been provided
	any, of change of land use should be given.	in Table 3.43 under Chapter III, p.102.
		Land use plan of the project area
		showing pre-operational, operational and
		post-operational phases are discussed in
11		Table 2.7 under Chapter II, p.21.
11.	Details of the land for any over burden	It is not applicable as no dumps have
	dumps outside the mine lease, such as extent	been proposed outside the lease area.
	of land area, distance from mine lease, its	The entire quarried out rough stone will
	land use, R&R issues, if any, should be	be transported to the needy customers.
	given	
12.	Certificate from the Competent Authority in	It is not applicable as there is no forest
	the State Forest Department should be	land involved within the proposed
	provided, confirming the involvement of	project area. The details have been
	forest land, if any, in the project area. In the	discussed in Table 3.43 under Chapter
	event of any contrary claim by the Project	III, p.102.
	Proponent regarding the status of forests, the	
	site may be inspected by the State Forest	
	Department along with the Regional Office	
	of the Ministry to ascertain the status of	
	forests, based on which, the Certificate in	
	this regard as mentioned above be issued. In	
	all such cases, it would be desirable for	
	representative of the State Forest	
	Department to assist the Expert Appraisal	
	Committees.	
13.	Status of forestry clearance for the broken-	It is not applicable as the proposed
	up area and virgin forestland involved in the	project area does not involve any forest
	Project including deposition of net present	land.
	value (NPV) and compensatory afforestation	
	(CA) should be indicated. A copy of the	
	forestry clearance should also be furnished.	

14.	Implementation status of recognition of	Not Applicable.
	forest rights under the Scheduled Tribes and other Traditional Forest Dwellers (Recognition of Forest Rights) Act, 2006 should be indicated.	The project doesn't attract Recognition of Forest Rights Act, 2006 as there are neither forests nor forest dwellers / forest dependent communities in the mine lease area. There shall be no forest impacted families (PF) or people (PP). Thus, the rights of Traditional Forest Dwellers will not be compromised on account of the project.
15.	The vegetation in the RF / PF areas in the	The vegetation in the RF/PF areas in the
	study area, with necessary details, should be	study area has been discussed Section
	given.	3.5.1, under Chapter III, pp.70-86.
16.	A study shall be got done to ascertain the	There is no any wildlife/protected area
	impact of the Mining Project on wildlife of	within 10 km radius from the periphery
	the study area and details furnished. Impact	of the project area. Information
	of the project on the wildlife in the	regarding the same has been given in
	surrounding and any other protected area	Table 3.43 under Chapter III, p.102.
	and accordingly, detailed mitigative	
	measures required, should be worked out	
	with cost implications and submitted.	
17.	Location of National Parks, Sanctuaries,	There are No National Parks, Biosphere
	Biosphere Reserves, Wildlife Corridors,	Reserves, Wildlife Corridors, and
	Ramsar site Tiger/ Elephant	Tiger/Elephant Reserves within 10 km
	Reserves/(existing as well as proposed), if	radius from the periphery of the project
	any, within 10 km of the mine lease should	area. Information regarding the same has
	be clearly indicated, supported by a location	been given in Table 3.43 under Chapter
	map duly authenticated by Chief Wildlife	III, p.102.
	Warden. Necessary clearance, as may be	
	applicable to such projects due to proximity	
	of the ecologically sensitive areas as	
	mentioned above, should be obtained from	

	the Standing Committee of National Board	
	of Wildlife and copy furnished	
18.	A detailed biological study of the study area	A detailed biological study was carried
10.	[core zone and buffer zone (10 KM radius of	out in both core and buffer zones and the
	the periphery of the mine lease)] shall be	results have been discussed in Section
	carried out. Details of flora and fauna,	
		3.5 under Chapter III, pp.69-95.
	endangered, endemic and RET Species duly	
	authenticated, separately for core and buffer	
	zone should be furnished based on such	
	primary field survey, clearly indicating the	
	Schedule of the fauna present. In case of any	
	scheduled-I fauna found in the study area,	
	the necessary plan along with budgetary	
	provisions for their conservation should be	
	prepared in consultation with State Forest	
	and Wildlife Department and details	
	furnished. Necessary allocation of funds for	
	implementing the same should be made as	
	part of the project cost.	
19.	Proximity to Areas declared as 'Critically	Not Applicable.
	Polluted' or the Project areas likely to come	Project area / Study area is not declared
	under the 'Aravalli Range', (attracting court	in 'Critically Polluted' Area and does
	restrictions for mining operations), should	not come under 'Aravalli Range.
	also be indicated and where so required,	not come under Aravam Kange.
	clearance certifications from the prescribed	
	Authorities, such as the SPCB or State	
	Mining Department should be secured and	
	furnished to the effect that the proposed	
	mining activities could be considered.	
20.	Similarly, for coastal Projects, A CRZ map	Not Applicable
	duly authenticated by one of the authorized	The project doesn't attract the C.R.Z.
	agencies demarcating LTL. HTL, CRZ area,	Notification, 2018.
	location of the mine lease w.r.t CRZ, coastal	
	features such as mangroves, if any, should	

he furnished (Note: The Mining Projects	
Management Authority).	
R&R Plan/compensation details for the Project Affected People (PAP) should be furnished. While preparing the R&R Plan, the relevant State/National Rehabilitation & Resettlement Policy should be kept in view. In respect of SCs /STs and other weaker sections of the society in the study area, a need-based sample survey, family-wise, should be undertaken to assess their requirements, and action programmes prepared and submitted accordingly, integrating the sectoral programmes of line departments of the State Government. It may be clearly brought out whether the village(s) located in the mine lease area will be shifted or not. The issues relating to shifting of village(s) including their R&R and socio- economic aspects should be discussed in the	Not Applicable. There are no approved habitations of SCs/STs and other weaker sections in the lease area. Therefore, R&R Plan / Compensation Plan for the Project Affected People (PAP) are not provided.
Report.	
One season (non-monsoon) [i.e., March-	Baseline data were collected for the
May (Summer Season); October-December	period of March-May 2023 as per CPCB
(post monsoon season); December-February	notification and MoEF & CC
(winter season)] primary baseline data on	Guidelines. Primary baseline data and
ambient air quality as per CPCB Notification	the results have been included in
of 2009, water quality, noise level, soil and	Sections 3.1-3.8 under Chapter III, pp.
flora and fauna shall be collected and the	31-104.
AAQ and other data so compiled presented	
date-wise in the EIA and EMP Report. Site-	
	R&R Plan/compensation details for the Project Affected People (PAP) should be furnished. While preparing the R&R Plan, the relevant State/National Rehabilitation & Resettlement Policy should be kept in view. In respect of SCs /STs and other weaker sections of the society in the study area, a need-based sample survey, family-wise, should be undertaken to assess their requirements, and action programmes prepared and submitted accordingly, integrating the sectoral programmes of line departments of the State Government. It may be clearly brought out whether the village(s) located in the mine lease area will be shifted or not. The issues relating to shifting of village(s) including their R&R and socio- economic aspects should be discussed in the Report. One season (non-monsoon) [i.e., March- May (Summer Season); October-December (post monsoon season); December-February (winter season)] primary baseline data on ambient air quality as per CPCB Notification of 2009, water quality, noise level, soil and flora and fauna shall be collected and the AAQ and other data so compiled presented

	meteorological data should also be collected.	
	The location of the monitoring stations	
	should be such as to represent whole of the	
	study area and justified keeping in view the	
	pre-dominant downwind direction and	
	location of sensitive receptors. There should	
	be at least one monitoring station within 500	
	m of the mine lease in the pre-dominant	
	downwind direction. The mineralogical	
	composition of PM10, particularly for free	
	silica, should be given.	
23.	Air quality modelling should be carried out	Air quality modelling for prediction of
	for prediction of impact of the project on the	incremental GLCs of pollutants was
	air quality of the area. It should also take	carried out using AERMOD view
	into account the impact of movement of	11.2.0. The model results have been
	vehicles for transportation of mineral. The	given in Section 4.4 under the Chapter
	details of the model used and input	IV, pp.108-169.
	parameters used for modelling should be	
	provided. The air quality contours may be	
	shown on a location map clearly indicating	
	the location of the site, location of sensitive	
	receptors, if any, and the habitation. The	
	wind roses showing pre-dominant wind	
	direction may also be indicated on the map.	
24.	The water requirement for the project, its	The water requirement for the project, its
	availability and source should be furnished.	availability and source have been
	A detailed water balance should also be	provided in Table 2.9 under Chapter II,
	provided. Fresh water requirement for the	p.24.
	project should be indicated.	
25.	Necessary clearance from the competent	Not Applicable.
	Authority for drawl of requisite quantity of	Water for dust suppression, greenbelt
	water for the project should be provided.	development and domestic use will be
		sourced from accumulated

26.	Description of water conservation measures proposed to be adopted in the Project should be given. Details of rainwater harvesting	rainwater/seepage water in mine pits and purchased from local water vendors through water tankers on daily requirement basis. Drinking water will be sourced from the approved water vendors. Part of the working pit will be allowed to collect rain water during the spell of rain. The water thus collected will be
	proposed in the Project, if any, should be provided.	used for greenbelt development and dust suppression. The mine closure plan has been prepared for converting the excavated pit into rain water harvesting structure and serve as water reservoir for the project village during draught season.
27.	Impact of the Project on the water quality, both surface and groundwater, should be assessed and necessary safeguard measures, if any required, should be provided.	Impact studies and mitigation measures of water environment including surface water and ground water have been discussed in Section 4.3 under Chapter IV, pp. 106 & 108.
28.	Based on actual monitored data, it may clearly be shown whether working will intersect groundwater. Necessary data and documentation in this regard may be provided. In case the working will intersect groundwater table, a detailed Hydro Geological Study should be undertaken and Report furnished. The Report inter-alia, shall include details of the aquifers present and impact of mining activities on these aquifers. Necessary permission from Central Ground Water Authority for working below	Not Applicable. The ground water table is found at the depth of 60 m below ground level. The ultimate depth of quarry is 30 m BGL. Therefore, the mining activity will not intersect the ground water table. Data regarding the occurrence of groundwater table have been provided in Section 3.2 under Chapter III, pp.41-54.

	ground water and for pumping of ground	
	water should also be obtained and copy	
	furnished.	
20		Not Applicable
29.	Details of any stream, seasonal or otherwise,	Not Applicable.
	passing through the lease area and	There are no streams, seasonal or other
	modification / diversion proposed, if any,	water bodies passing within the project
	and the impact of the same on the hydrology	area. Therefore, no modification or
	should be brought out.	diversion of water bodies is anticipated.
30.	Information on site elevation, working	The highest elevation of the project area
	depth, groundwater table etc. Should be	is 474 m AMSL. Ultimate depth of the
	provided both in AMSL and BGL. A	mine is 30 m BGL. Depth to the water
	schematic diagram may also be provided for	level in the area is 60 m BGL.
	the same.	
31.	A time bound Progressive Greenbelt	Greenbelt development plan has been
	Development Plan shall be prepared in a	given in Section 4.6 under Chapter IV,
	tabular form (indicating the linear and	pp.119-126.
	quantitative coverage, plant species and time	
	frame) and submitted, keeping in mind, the	
	same will have to be executed up front on	
	commencement of the Project. Phase-wise	
	plan of plantation and compensatory	
	afforestation should be charted clearly	
	indicating the area to be covered under	
	plantation and the species to be planted. The	
	details of plantation already done should be	
	given. The plant species selected for green	
	belt should have greater ecological value and	
	should be of good utility value to the local	
	population with emphasis on local and	
	native species and the species which are	
	tolerant to pollution.	
32.	Impact on local transport infrastructure due	Traffic density survey was carried out to

	4 4 D 4 1 111 1 4 D 4 1 D 4 1			
	to the Project should be indicated. Projected	analyse the impact of transportation in		
	increase in truck traffic as a result of the	the study area as per IRC guidelines		
	Project in the present road network	1961 and it is inferred that there is no		
	(including those outside the Project area)	significant impact due to the proposed		
	should be worked out, indicating whether it	transportation from the project area.		
	is capable of handling the incremental load.	Details have been provided in Section		
	Arrangement for improving the	3.7 under Chapter III, p.98 & 99.		
	infrastructure, if contemplated (including			
	action to be taken by other agencies such as			
	State Government) should be covered.			
	Project Proponent shall conduct Impact of			
	Transportation study as per Indian Road			
	Congress Guidelines.			
33.	Details of the onsite shelter and facilities to	Infrastructure & other facilities will be		
	be provided to the mine workers should be	provided to the mine workers after the		
	included in the EIA Report.	grant of quarry lease and the same has		
		been discussed in Section 2.6.under		
		Chapter II, pp.17-28.		
34.	Conceptual post mining land use and	Progressive mine closure plan has been		
	Reclamation and Restoration of mined out	prepared for this project and is given in		
	areas (with plans and with adequate number	Section 2.6 under Chapter II, p.17-28.		
	of sections) should be given in the EIA			
	report.			
35.	Occupational Health impacts of the Project	Occupational health impacts of the		
	should be anticipated and the proposed	project and preventive measures have		
	preventive measures spelt out in detail.	been explained in detail in Section 4.8		
	Details of pre-placement medical	under Chapter IV, pp.127 & 129.		
	examination and periodical medical			
	examination schedules should be			
	incorporated in the EMP. The project			
	specific occupational health mitigation			
	measures with required facilities proposed in			
	the mining area may be detailed.			

36.	Public health implications of the Project and	No public health implications are
	related activities for the population in the	anticipated due to this project. Details of
	impact zone should be systematically	1 1 0
	evaluated and the proposed remedial	discussed in Sections 8.6 and 8.7 under
	measures should be detailed along with	
	budgetary allocations.	1 /11
37.	Measures of socio-economic significance	No negative impact on socio-economic
0,1	and influence to the local community	environment of the study area is
	proposed to be provided by the Project	Ĵ
	Proponent should be indicated. As far as	the socio-economic environment by
	possible, quantitative dimensions may be	offering employment for 22 people
	given with time frames for implementation.	directly as discussed in Section 8.1
	given with time frames for implementation.	under Chapter VIII, p.151.
38.	Detailed environmental management plan	A detailed Environment Management
50.	(EMP) to mitigate the environmental	Plan has been prepared and provided in
	impacts which, should inter-alia include the	Tables 10.10 & 10.11 under Chapter X,
	impacts of change of land use, loss of	-
		pp.107-175.
	agricultural and grazing land, if any, occupational health impacts besides other	
20	impacts specific to the proposed Project.	
39.	Public Hearing points raised and	
	commitment of the Project Proponent on the	submitted in the final EIA report.
	same along with time bound Action Plan	
	with budgetary provisions to implement the	
	same should be provided and also	
	incorporated in the final EIA/EMP Report of	
	the Project.	
40.	Details of litigation pending against the	No litigation is pending in any court
	project, if any, with direction /order passed	against this project.
	by any Court of Law against the Project	
	should be given.	
41	The cost of the Project (capital cost and	Project Cost is Rs.3,00,70,000/-
	recurring cost) as well as the cost towards	CER Cost is Rs. 6,00,000/-

	implementation of EMP should be clearly	In order to implement the environmental		
	spelt out.	protection measures, an amount of		
		Rs.7759172 as capital cost and		
		Rs.1144880 as recurring cost/annum is		
		proposed considering present market		
		price considering present market		
		scenario for the proposed project. After		
		the adjustment of 5% inflation per year,		
		the total recurring cost over 5 years is		
		Rs.6389765 and the overall EMP cost		
		for 5 years will be Rs.14148937as		
		shown in Tables 10.9 & 10.10 under		
		Chapter X, pp.155-175.		
42	A disaster management Plan shall be	The disaster management plan for this		
	prepared and included in the EIA/EMP	project has been provided in Section 7.2		
	Report.	under Chapter VII, pp.141-145.		
43.	Benefits of the Project if the Project is	Benefits of the project details have been		
	implemented should be spelt out. The	given under Chapter VIII, pp.151-153.		
	benefits of the Project shall clearly indicate			
	environmental, social, economic,			
	employment potential, etc.			
44.	Besides the above, the below mentioned gener	al points are also to be followed:		
a)	Executive Summary of the EIA/EMP Report	Executive summary has been enclosed		
		as a separate booklet.		
b)	All documents to be properly referenced	All the documents have been properly		
	with index and continuous page numbering.	referenced with index and continuous		
		page numbering.		
c)	Where data are presented in the Report	List of tables and source of the data		
	especially in Tables, the period in which the data were collected and the sources should	collected have been mentioned.		
	be indicated.			
d)	Project Proponent shall enclose all the	Original Baseline monitoring report will		
	analysis/testing reports of water, air, soil,	be submitted during final EIA report.		

	noise etc. using the MoEF & CC/NABL	
	6	
	accredited laboratories. All the original	
	analysis/testing reports should be available	
	during appraisal of the Project	
e)	Where the documents provided are in a	All the documents provided here are in
	language other than English, an English	English language.
	translation should be provided.	
f)	The Questionnaire for environmental	The questionnaire will be submitted in
	appraisal of mining projects as devised	the final EIA report.
	earlier by the Ministry shall also be filled	
	and submitted.	
g)	While preparing the EIA report, the	Instructions issued by MoEF & CC
5)	instructions for the Proponents and	O.M. No. J-11013/41/2006-IA. II (I)
	instructions for the Consultants issued by	
	MoEF & CC vide O.M. No. J-	followed while preparing the EIA report.
	11013/41/2006-IA. II(I) dated 4th August,	
	2009, which are available on the website of	
	this Ministry, should be followed.	
h)	Changes, if any made in the basic scope and	No changes are made in the basic scope
	project parameters (as submitted in Form-I	and the project parameters.
	and the PFR for securing the TOR) should	
	be brought to the attention of MoEF & CC	
	with reasons for such changes and	
	permission should be sought, as the TOR	
	may also have to be altered. Post Public	
	Hearing changes in structure and content of	
	the draft EIA/EMP (other than modifications arising out of the P.H. process) will entail	
	conducting the PH again with the revised	
	documentation.	
i)	As per the circular no. J-11011/618/2010-	It is a fresh lease area and so the
	IA. II(I) Dated: 30.5.2012, certified report of	condition is not applicable.
	the status of compliance of the conditions	
	stipulated in the environment clearance for	

	the existing operations of the project, should	
	be obtained from the Regional Office of	
	Ministry of Environment, Forest and	
	Climate Change, as may be applicable.	
j)	The EIA report should also include (i)	All the plans including surface &
	surface plan of the area indicating contours	geological plans, and progressive closure
	of main topographic features, drainage and	plan have been included in Annexure III.
	mining area, (ii) geological maps and	
	sections and (iii) sections of the mine pit and	
	external dumps, if any, clearly showing the	
	land features of the adjoining area.	

CHAPTER NO.		TITLE		PAGE No.	
Ι	Introduction			1-7	
	1.0	Preamble			1
	1.1	Purpose of the report			1
	1.2	Enviro	nmental c	learance	2
	1.3	Terms of reference (ToR)			4
	1.4	Post en	Post environment clearance monitoring		
	1.5	Transfe	Transferability of environmental clearance		
	1.6	Generie	c structur	e of EIA document	5
	1.7	Identifi	cation of	the project proponent	5
	1.8	Brief d	escriptior	1 of the project	6
	1.9	Scope of	of the stu	dy	7
	1.10	Refere	ences		7
II			PR	OJECT DESCRIPTION	8-29
	2.0	Introduction		8	
	2.1	Descrip	Description of the project		8
	2.2	Locatio	on and acc	cessibility	9
	2.3	Leasehold area			10
	2.4	Geolog	Geology		
	2.5	Quantit	ty of rese	rves	17
	2.6	Mining	; method		17
	2.7	Project	Impleme	entation Schedule	29
III		Ι	DESCRIPTION OF THE ENVIRONMENT		30-104
	3.0	Genera	ral		30
	3.1	Land en	Land environment		31
		3.1.1	Geology and Geomorphology		31
		3.1.2	Land U	se/Land Cover	32
		3.1.3	Topogra	aphy	32
		3.1.4	Drainage pattern		32
	3.1.5 Seismic sensitivity		32		
		3.1.6	Soil		32
			3.1.6.1 Methodology		37
	3.1.6.2 Results and Discussion		37		
3.2 Water Environment		lent	41		

TABLE OF CONTENTS

		3.2.1	Surface Water Resources and Quality	41
		3.2.2	Ground water Resources and Quality	41
		3.2.3	Hydrogeological Studies	42
			3.2.3.1 Groundwater level and flow direction	42
			3.2.3.2 Electrical resistivity investigation	53
	3.3	Air En	vironment	54
		3.3.1	Meteorology	54
			3.3.1.1 Climatic Variables	54
			3.3.1.2 Wind Pattern	56
		3.3.2	Ambient Air Quality Study	60
	3.4	Noise I	Environment	66
	3.5	Biolog	ical Environment	69
		3.5.1	Flora	70
		3.5.2	Fauna	86
		3.5.3	Agriculture & Horticulture in Krishnagiri district	90
	3.6	Socio-l	Economic environment	95
		3.6.1	Objectives of the Study	95
		3.6.2	Scope of work	95
		3.6.3	Socio-Economic status of Study area	96
		3.6.4	Recommendation and Suggestion	98
		3.6.5	Summary & Conclusion	98
	3.7	Traffic	density	98
	3.8	Site Sp	ecific Features	99
IV		ANTI	CIPATED ENVIRONMENTAL IMPACTS AND MITIGATION MEASURES	105-130
	4.0	Genera		105
	4.1	Land E	nvironment	105
		4.1.1	Anticipated Impact	105
		4.1.2	Common Mitigation Measures from Proposed Project	105
	4.2	Soil En	wironment	106
		4.2.1	Impact on Soil Environment	106
		4.2.2	Mitigation Measures for Soil Conservation	106
	4.3	Water	Environment	106
		4.3.1	Anticipated Impact	106
		4.3.2	Common Mitigation Measures from Proposed	107

			Project	
	4.4	Air Env	vironment	108
		4.4.1	Anticipated impact from Proposed Project	108
			4.4.1.1 Emission Estimation	108
			4.4.1.2 Frame work of Computation and Model Details	109
			4.4.1.3 Modelling of Incremental Concentration	109
			4.4.1.4 Model Results	109
		4.4.3	Common Mitigation Measures	115
	4.5	Noise E	Environment	116
		4.5.1	Anticipated Impact	117
		4.5.2	Common Mitigation Measures	118
		4.5.3	Ground Vibrations	119
	4.6	Ecolog	y And Biodiversity	119
		4.6.1	Impact on Ecology and Biodiversity	119
		4.6.2	Mitigation Measures on Flora	119
		4.6.3	Anticipated Impact on Fauna	122
			4.6.3.1 Mitigation Measures	122
		4.6.4	Impact on Aquatic Biodiversity	122
		4.6.5	Impact Assessment on Biological Environment	122
		4.6.6	Impact on agriculture and horticulture crops in 1km Radius	125
		4.6.7	Mitigation Measures on agriculture and horticulture crops	126
	4.7	Socio E	Economic Environment	126
		4.7.1	Anticipated Impact	126
		4.7.2	Mitigation Measures	126
[4.8	Occupa	tional Health and Safety	127
[4.8.1	Respiratory Hazards	127
		4.8.2	Noise	127
		4.8.3	Physical Hazards	128
		4.8.4	Occupational Health Survey	128
		4.8.5	Post COVID Health Management Plan for Workers	128
		4.8.6	Plastic Waste Management	129
	4.9	Mine C	losure	129
		4.9.1	Mine Closure Criteria	129

			4.9.1.1	Physical Stability	130
			4.9.1.2	Chemical Stability	130
			4.9.1.3	Biological Stability	130
V		ANA	LYSIS OI	F ALTERNATIVES (TECHNOLOGY AND SITE)	131
	5.0	Introdu	ction		131
	5.1	Factors	behind th	e Selection of Project Site	131
	5.2	Analys	is of Alter	native Site	131
	5.3	Factors	behind Se	election of Proposed Technology	131
	5.4	Analys	is of Alter	native Technology	131
VI		ENV	/IRONMI	ENTAL MONITORING PROGRAM	132-136
	6.0	Genera	1		132
	6.1	Method	lology of I	Monitoring Mechanism	132
	6.2	Implem	nentation S	chedule of Mitigation Measures	134
	6.3	Monito	ring Schee	lule and Frequency	134
	6.4	Budget	ary provis	ion for Environment Monitoring Program	136
	6.5	Reporti	ing schedu	les of monitored data	136
VII			Α	DDITIONAL STUDIES	137-150
	7.0	Genera	1		137
	7.1	Risk A	ssessment	for Proposed Project	137
	7.2	Disaste	r Manager	nent Plan for Proposed Project	141
		7.2.1	Roles and	d Responsibilities of Emergency Team	142
		7.2.2	Emergen	cy Control Procedure	143
		7.2.3	Proposed	fire extinguishers at different locations	144
	7.3	Cumula	ative Impa	ct Study	145
		7.3.1	Air Envi	ronment	146
			7.3.1.1	Cumulative Impact of Air Pollutants	146
		7.3.2	Noise En	vironment	147
		7.3.3	Socio Ec	onomic Environment	147
		7.3.4	Ecologic	al Environment	148
		7.3.5	Traffic D	Density	148
	7.4	Plastic	Waste ma	nagement Plan for Proposed Project	148
		7.4.1	Objective	2	148
	7.5	Post Co	ovid health	management Plan for Proposed Project	149
		7.5.1	Post-Cov	rid follow-up Protocol	149

VIII		PROJECTS BENEFITS	151-153
	8.0	General	151
	8.1	Employment Potential	151
	8.2	Socio-Economic Welfare Measures Proposed	151
	8.3	Improvement in Physical Infrastructure	151
	8.4	Improvement in Social Infrastructure	151
	8.5	Other Tangible Benefits	152
	8.6	Corporate Social Responsibility	152
	8.7	Corporate Environment Responsibility	153
	8.8	Summary of project benefits	153
IX		ENVIRONMENTAL COST BENEFIT ANALYSIS	154
X		ENVIRONMENTAL MANAGEMENT PLAN	155-175
	10.0	General	155
	10.1	Environmental Policy	155
		10.1.1 Description of the Administration and Technical setup	155
	10.2	Land Environment Management	156
	10.3	Soil Management	157
		10.3.1 Top Soil Management	157
		10.3.2 Overburden / Waste and Side Burden Management	157
	10.4	Water Management	158
	10.5	Air Quality Management	158
	10.6	Noise Pollution Control	159
	10.7	Ground Vibration and Fly rock control	160
	10.8	Biological Environment Management	161
		10.8.1 Green Belt Development Plan	161
	10.9	Occupational Safety & Health Management	162
		10.9.1 Medical Surveillance and Examinations	162
		10.9.2 Proposed Occupational Health and Safety Measures	163
		10.9.3 Health and Safety Training Program	165
		10.9.4Budgetary ManagementProvision forfor Environmental	166
	10.10	Conclusion	175
XI		SUMMARY AND CONCLUSION	176-186
	11.0	Introduction	176

11.1	Project Description	176
11.2	Description of the Environment	177
	11.2.1 Land Environment	177
	11.2.2 Soil Characteristics	177
	11.2.3 Water Environment	177
11.3	Air Environment	178
11.4	Noise Environment	178
11.5	Biological Environment	179
11.6	Socio-Economic Environment	179
11.7	Anticipated Environmental Impacts and Mitigation Measures for Proposed Project	179
11.8	Analysis of Alternatives	183
11.9	Environmental Monitoring Program	183
11.10	Additional Studies	184
11.11	Project Benefits for Proposed Project	185
11.12	Environment Management Plan	185
11.13	Conclusion	185

LIST OF TABLES

TABLENo.	CONTENTS	PAGE No.
1.1	Details of Quarries within the cluster area of 500 m radius	2
1.2	Details of project proponent	6
1.3	Salient Features of the Proposed Project	6
2.1	Site connectivity to the project area	10
2.2	Corner coordinates of proposed project	10
2.3	Estimated resources and reserves of the project	17
2.4	Year-wise production details	17
2.5	Operational details for proposed project	18
2.6	Machinery details	18
2.7	Land use data at present, during scheme of mining, and at the end of mine life	21
2.8	Progressive Mine Closure Budget	24
2.9	Water requirement for the project	24
2.10	Fuel requirement details	27

2.11	Employment potential for the proposed project	28
2.12	Capital requirement details	28
2.13	Expected time schedule	29
3.1	Monitoring Attributes and Frequency of Monitoring	30
3.2	LULC statistics of the study area	32
3.3	Soil sampling locations	37
3.4	Soil quality of the study area	40
3.5	Water sampling locations	41
3.6a	Surface Water Quality Result	44
3.6b	Ground Water Quality Result	45
3.7a	Weighted Arithmetic Water Quality Index (WAWQI) Method for ground water (Brown et al., 1972)	46
3.7b	Weighted Arithmetic Water Quality Index as per WAWQIMethod for surface water (Brown et al., 1972)	46
3.8	Pre-monsoon water level of Open wells within 2 km radius	47
3.9	Post-monsoon water level of Open wells within 2 km radius	47
3.10	Pre-monsoon water level of bore wells within 2 km radius	48
3.11	Post-monsoon water level of bore wells within 2 km radius	48
3.12	Vertical electrical sounding data	53
3.13	Onsite Meteorological Data	55
3.14	Methodology and Instrument used for AAQ analysis	60
3.15	National ambient air quality standards	60
3.16	Ambient air quality (AAQ) monitoring locations	61
3.17	Summary of AAQ result	63
3.18	Noise Monitoring Locations	66
3.19	Ambient Noise Quality Result	66
3.20	Calculation of density, frequency (%), dominance, relative density, relative frequency, relative dominance & important value index	70
3.21	Calculation of Species Diversity by Shannon – Wiener Index, Evenness and Richness	70
3.22	Flora in mine lease area	71

3.23	Flora in 300 m Radius	72
3.24	Calculation of Species Diversity in 300-meter radius	74
3.25	Species Richness (Index) in 300-meter radius	75
3.26	Flora in Buffer Zone	76-79
3.27	Calculation of Species Diversity in buffer Zone	80
3.28	Species Richness (Index) in Buffer Zone	82
3.29	Aquatic Vegetation	85
3.30	Methodology applied during survey of fauna	86
3.31	Fauna in Core Zone	87
3.32	Fauna in buffer zone	88
3.33	Major Crops in 1km radius	90
3.34	Major Field Crops & Horticulture cultivation in 1km radius	91
3.35	Karandapalli Village Population Facts	96
3.36	Population and Literacy Data of Study Area	96
3.37	Details on Educational Facilities, Water, and Drainage & Health Facilities	97
3.38	Workers' Profile of Study Area	97
3.39	Traffic Survey Locations	98
3.40	Existing Traffic Volume	99
3.41	Multi Colour Granite Transportation Requirement	99
3.42	Summary of Traffic Volume	99
3.43	Details of Environmentally Sensitive Ecological Features in the Study Area	102
4.1	Empirical formula for emission rate from overall mine	108
4.2	Estimated emission rate	109
4.3	Incremental & Resultant GLC of PM2.5	114
4.4	Incremental & Resultant GLC of PM10	114
4.5	Incremental & resultant GLC of SO ₂	114
4.6	Incremental & resultant GLC of NO _X	115
4.7	Activity and noise level produced by machinery	117
4.8	Predicted noise incremental values	117

4.9	Carbon Released During Five Years of Multi -Colour Granite	119
	Production	119
4.10	CO ₂ Sequestration	120
4.11	Recommended Species for Greenbelt Development Plan	120
4.12	Greenbelt development plan	121
4.13	Budget for greenbelt development plan	121
4.14	Ecological Impact Assessments	123
4.15	Anticipated Impact of Ecology and Biodiversity	124
4.16	Action Plan	129
6.1	Implementation schedule for proposed project	134
6.2	Proposed monitoring schedule post EC for the proposed quarry	135
6.3	Environment monitoring budget	136
7.1	Risk assessment& control measures for proposed project	138-140
7.2	Proposed teams for emergency situation	142
7.3	Proposed fire extinguishers at different locations in (P1)	144
7.4	Salient Features of Proposed Projects Site (P2)	145
7.5	Cumulative Production Load of Granite	146
7.6	Incremental and Resultant Ground Level Concentration from the	1.47
7.6	two Quarry	147
7.7	Predicted Noise Incremental Values from Cluster	147
7.8	Socio Economic Benefits from 2 Mines	148
7.9	Employment Benefits from 2 Mines	148
7.10	Greenbelt Development Benefits from Mine	148
7.11	Action Plan to Manage Plastic Waste	149
8.1	CER – action plan	153
8.2	Project Benefits to the state Government	153
10.1	Proposed controls for land environment	156
10.2	Proposed Controls for Soil Management	157
10.3	Proposed controls for water environment	158
10.4	Proposed controls for air environment	159
10.5	Proposed controls for noise environment	159
10.6	Proposed controls for ground vibrations & fly rock	160
	Proposed greenbelt development plan	

10.8	Medical examination schedule	163
10.9	List of periodical trainings proposed for employees	165
10.10	EMP budget for proposed project	167-174
10.11	Estimation of Overall EMP Budget after Adjusting 5% Annual Inflation	175
11.1	Anticipated impacts & mitigation measures	179-183

LIST OF FIGURES

FIGURE		PAGE NO.
NO.	TITLE	
1.1	Location of the proposed and existing quarries in the cluster of	3
1.1	500m radius	5
2.1	Overall view of proposed project site	9
2.2	Key map showing location of the project site	11
2.3	Site connectivity to the Lease Area	12
2.4	Google earth image showing lease area with pillars	13
2.5	Surface Plan	14
2.6	Geological Plan	15
2.7	Geological Sections	16
2.8	Year wise Development and Production Plan	19
2.8a	Year wise Development and Production Section	20
2.9	Progressive Quarry Closure Plan	22
2.9a	Progressive Quarry Closure Sections	23
2.10	Conceptual Plan	25
2.10a	Conceptual Sections	26
3.1	Geology Map of the Proposed Project Site	33
3.2	Geomorphology Map of the Proposed Project Site	34
3.3	LULC map of 5km radius from the proposed project site	35
3.4	Drainage map of 5 km radius from the proposed project site	36
5.4	showing a portion of dendritic pattern	30
3.5	Soil Erosion map within 5 km Radius around the Proposed	38
5.5	Project Site	50
3.6	Map showing soil sampling location within 5 km radius	39
5.0	around the proposed project site	<i>, , , , , , , , , ,</i>

	Map showing water sampling locations within 5 km radius	
3.7	around the proposed project site	43
3.8	Open well static groundwater elevation map showing the direction of groundwater flow during per-monsoon season	49
3.9	Open well static groundwater elevation map showing the direction of groundwater flow during post-monsoon season	50
3.10	Borewell static groundwater elevation map showing the direction of groundwater flow during pre-monsoon season	51
3.11	Borewell static groundwater elevation map showing the direction of groundwater flow during post-monsoon season	52
3.12	Graph showing occurrence of water bearing fracture zones at the depth range of 60 m below ground level in proposed project	54
3.13	Long-term monthly average rainfall vs monthly rainfall	56
3.14	Windrose Diagram for 2019 and 2020 (March to May)	57
3.14a	Windrose Diagram for 2021 and 2022 (March to May)	58
3.15	Onsite Wind Rose Diagram	59
3.16	Map showing ambient air quality monitoring station locations around 5 km radius from the proposed project site	62
3.17	Bar chart showing maximum, minimum, and the average concentrations of PM _{2.5} measured from the nine air quality monitoring stations within 5 km radius	63
3.18	Bar chart showing maximum, minimum, and the average concentrations of PM_{10} measured from the nine air quality monitoring stations within 5km radius	64
3.19	Bar chart showing maximum, minimum, and the average concentrations of SO ₂ measured from the nine air quality monitoring stations within 5 km radius	64
3.20	Bar chart showing maximum, minimum, and the average concentrations of NO ₂ measured from the nine air quality monitoring stations within 5km radius	65
3.21	Bar chart showing maximum, minimum, and the average concentrations of pollutants in the atmosphere within 5km radius	65
3.22	Bar Chart Showing Day Time Noise Levels Measured in Core and Buffer Zones	67
3.23	Bar Chart Showing Night Time Noise Levels Measured in Core and Buffer Zones	67
3.24	Map showing Noise Level Monitoring Station Location Around 5 Km Radius from the Proposed Project Site	68

3.25	Quadrates sampling methods of flora	69
3.26	Species Richness (Index) in 300-meter radius	75
3.27	Species Richness (Index) in 300-meter radius	82
3.28	Flora in Core and Buffer Area	85
3.29	Agricultural land in the study area	94
3.30	Traffic Density Map	100
3.31	500 Metter Radius Habitation Map	101
3.32	Field study & Socio- Economic Study Photographs	104
4.1	Predicted incremental concentration of PM _{2.5}	110
4.2	Predicted incremental concentration of PM ₁₀	111
4.3	Predicted incremental concentration of SO ₂	112
4.4	Predicted incremental concentration of NO _X	113
6.1	Proposed environmental monitoring chart	133
10.1	Personal protective equipment to the mine workers	164

LIST OF ANNEXURES

Annexure No.	Contents	Page No.
Ι	Copy of ToR letter	187-208
II	Copy of 500 m radius letter	209-211
III	Approved mining plan along with mining plan AD/DD letter/original mining plan plates / modified plates	212-309
IV	VAO 300m radius letter	310
V	Rain Water Harvesting Management Plan	311-323
VI	NABET certificate of EIA consultant	324

CHAPTER I

INTRODUCTION

1.0 PREAMBLE

Environmental Impact Assessment (EIA) study is a process used to identify the environmental, social and economic impacts of a project prior to decision-making. EIA systematically examines both beneficial and adverse consequences of the proposed project and ensure that these impacts are considered during the project designing. According to the Ministry of Environment and Forests, Govt. of India, EIA notification S.O. 1533(E) of 14th September 2006 and its subsequent amendments as per Gazette Notification S.O. 3977 (E) of 14th August 2018, all the mining projects are broadly classified into two categories, i.e., category A and category B, based on the spatial extent of the projects. The category B projects are further divided in to B1 and B2 on the basis of the guidelines issued of the Ministry of Environment and Forests. All mining projects included in category B2 require an EIA report for obtaining environmental clearance from the State Environment Impact Assessment Authority (SEIAA). As the proposed project falls within the cluster of quarries of overall extent of greater than 5 ha and less than 100 ha, the proposed project falls under the category B1 and the project requires preparation and submission of an EIA report after public consultation to SEIAA for obtaining environmental clearance.

In compliance with ToR obtained vide Letter No. SEIAA-TN/F.No.10214/SEAC/ToR-1559/2023 dated 27.09.2023. This EIA report is prepared for the project proponent, Tmt.M.Sadhana applied for Colour Granite quarry lease in the Poramboke land falling in S.F.No. 366 (Part) over an extent of 1.87.0 ha in Jagadevipalayam Village, Bargur Taluk, Krishnagiri District and Tamil Nadu. Considering cumulative load of all the colour granite quarry projects including two proposed quarries and two existing quarries falling in the cluster of 500 m radius from the periphery of the proposed project. The total extent of all the quarries in the cluster is 8.78.5 ha. All the quarries in the cluster are shown in Figure 1.1.

1.1 PURPOSE OF THE REPORT

The purpose of the report is to study baseline environmental conditions in and around the proposed project area for the period of **October-December 2023** according to the provisions of MoEF & CC Office Memorandum dated 29.08.2017 and MoEF & CC Notification, S.O. 996 (E) dated 10.04.2015.

	Proposed Quarries					
Code	Name of the Lease	S.F. No	Village	Extent (ha)	Lease Period	
P1	Tmt.M.Sadhana	366 (Part)	Jagadevipalayam	1.87.0	Proposed Area	
P2	M/s. Pranita Granites	10 (Part)	Pasinayanapalli	3.46.0	Mining Plan forwarded to CGM	
I		Existing	Quarry	I		
E1	Thiru.K.Sekaran	367/1N1, 362/2N2 (P), 367/201 (P)	Jagadevipalayam	1.10.5	13.07.2012 to 12.07.2032	
E2	Thiru.V.Venu	5	Jagadevipalayam	2.35.0	16.12.2015 to 15.12.2035	
 	Expired Quarry					
	Total Cluster Extent8.78.5					

Table 1.1 Details of quarries within the cluster area of 500 m radius

Source:

DD Letter - Rc.No.1049/2020/Mines dated 22.05.2023

Note: Cluster area is calculated as per MoEF & CC Notification – S.O. 2269 (E) Dated: 01.07.2016.

1.2 ENVIRONMENTAL CLEARANCE

The Environmental Clearance process for the project will comprise of four stages. These stages are given below:

- ✤ Screening
- ✤ Scoping
- Public consultation &
- ✤ Appraisal

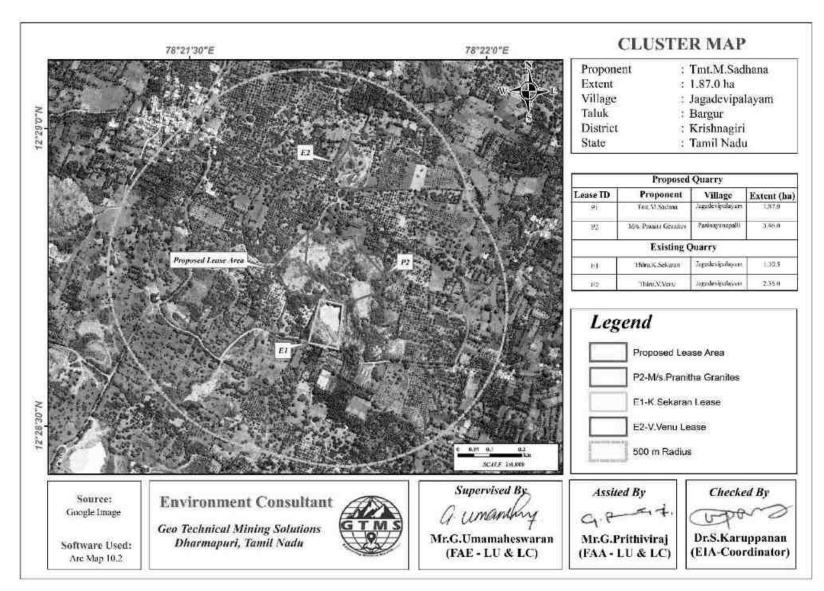


Figure 1.1 Location of Proposed and Existing Quarries in the Cluster of 500 m Radius

Screening

Screening is the first stage of the EIA process. In this stage, the State level Expert Appraisal Committee (SEAC) examined the application of EC made by the proponent in Form 1 through online (Proposal No. SIA/TN/MIN/435951/2023 dated:08.07.2023) and decided that the project requires detailed environmental studies for the preparation of EIA report. Therefore, the proponent submitted application for Terms of Reference (ToR) on 17.07.2023.

Scoping

The proposal was placed in the 407th meeting of SEAC on 07.09.2023. Based on the presentation and documents furnished by the project proponent, SEAC decided to recommend the proposal for the grant of Terms of Reference (ToR) and the recommendation for ToR is subjected to the outcome of the Honourable NGT, Principal Bench, New Delhi (O.A No.186 O.A. of 2016 (M.A.No.350/2016) and No.200/2016 O.A.No.580/2016 and (M.A.No.1182/2016) and O.A.No.102/2017 and O.A.No.404/2016 (M.A.No. 758/2016, M.A.No.920/2016, M.A.No.1122/2016, M.A.No.12/2017 & M.A. No. 843/2017) and O.A.No.405/2016 and O.A.No.520 of 2016 (M.A.No. 981/2016, M.A.No.982/2016 & M.A.No.384/2017).

Public Consultation

In this stage, an application along with the draft of EIA and EMP report will be made to the Member Secretary of the Tamil Nadu Pollution Control Board (TNPCB) to conduct Public Hearing ensuring public participation at the project site or in its close proximity in the district. During public hearing, an opportunity will be given to the people living nearby the project site to express their opinions about the impact of the proposed project on the environment. The outcome of the public hearing meeting will be updated in the final EIA report for appraisal.

Appraisal

In this stage, an application along with final EIA report including the outcome of the public consultations will be made to the SEIAA. The application thus made will be scrutinized by the SEAC. Then, the SEAC will make recommendations to grant EC or reject the application to the SEIAA.

1.3 TERMS OF REFERENCE (ToR)

The SEAC framed a comprehensive Terms of Reference (ToR) based on the information provided in the Form 1 and information collected from the proposed project site visit and issued ToR to the proponent vide Letter No. SEIAA-TN/F.No.10214/SEAC/ToR-1559/2023 dated 27.09.2023. for the preparation of an EIA report.

1.4 POST ENVIRONMENT CLEARANCE MONITORING

For category B projects, irrespective of its clearance by MoEF/SEIAA, the project proponent shall prominently advertise in the newspapers indicating that the project has been accorded environmental clearance and the details of MoEF website where it is displayed. After obtaining EC, the project proponent will submit a half-yearly compliance report of stipulated environmental clearance terms and conditions to MoEF & CC Regional Office & SEIAA on 1st June and 1st December of every year.

1.5 TRANSFERABILITY OF ENVIRONMENTAL CLEARANCE

A prior environmental clearance granted for a specific project or activity to an applicant may be transferred during its validity to another legal person entitled to undertake the project or activity on application by the transferor or the transferee with a written "no objection" by the transferor, to, and by the regulatory authority concerned, on the same terms and conditions under which the prior environmental clearance was initially granted, and for the same validity period (EIA Guidance Manual for Mining of Minerals, 2010).

1.6 GENERIC STRUCTURE OF EIA DOCUMENT

The overall contents of the EIA report follow the list of contents prescribed in the EIA Notification 2006 and the "Environmental Impact Assessment Guidance Manual for Mining of Minerals" published by MoEF & CC. The generic structure of the EIA document should be as under:

- Introduction
- Project Description
- Description of the Environment
- Anticipated Environmental Impact & Mitigation Measures
- Analysis of Alternatives (Technology & Site)
- Environmental Monitoring Program
- Additional Studies
- Project Benefits
- Environmental Cost Benefit Analysis
- Environmental Management Plan (EMP)

1.7 IDENTIFICATION OF THE PROJECT PROPONENT

The profile of the project proponent who has involved in this quarrying project has been given in Table 1.2.

Name of the Project Proponent	Tmt.M.Sadhana	
	No.2/A2, 3rd Cross,	
Address	Gopalakrishna Colony,	
	Krishnagiri District – 635 001	
Status	us Proprietor	

Table 1.2 Details of Project Proponent

1.8 BRIEF DESCRIPTION OF THE PROJECT

The proposed project deals with excavation of colour granite which is primarily used in construction projects. The method adopted for colour granite excavation is open cast semimechanized method involving formation of benches with 5 m height and 5 m width. The proposed project site is located in Jagadevipalayam Village, Bargur Taluk, Krishnagiri District, Tamil Nadu. Some of the important features of the proposed project have been provided in Table 1.3.

Name of the Quarry	Tmt.M.Sadhana Colour granite			
S.F.No.	366 (Part)			
Land Type	Government land			
Extent		1.87.0 ha		
Proposed Depth for 5 years	30m (1	5m AGL+ 15m BG	iL)	
Toposheet No		57 L/07		
Latitude between	12°28'42.19792"N to 12°28'49.68820"N			
Longitude between	78°21'38.32342"E to 78°21'45.51566"E			
Highest Elevation		474 m ASML		
Topography	Ele	evated Topography		
Geological Reserves	Granite 20%	Granite 80%	Top Soil	
Geological Reserves	129823	519290	3145	
Mineable Reserves	Granite 20%	Granite 80%	Top Soil	
Wincable Reserves	45062	180246	1560	
Proposed production for 5 years	Granite 20%	Granite 80%	Top Soil	
Troposed production for 5 years	14031	56123	1560	
Method of Mining	The quarrying operation is carried out by Open cast semi mechanized mining method with 5.0 m vertical bench with a bench width of 5.0 m.			

Table 1.3 Details of the Project

	Jack Hammer	4	
Machinery	Compressor	2	
proposed	Tippers	2	
proposed	Excavator 1		
Proposed manpower deployment	22		
Project cost	Rs. 3,00,70,000/-		
CER cost	Rs 6,00,000/-		
Proposed Water Requirement	3.3 KLD		

Source: Approved mining plan book

1.9 SCOPE OF THE STUDY

The main scope of the EIA study is to quantify the cumulative impact of the quarries in the cluster on the study area and formulate the effective mitigation measures for each individual lease. A detailed account of the emission sources, emissions control equipment, background air quality levels, meteorological measurements, dispersion model and all other aspects of pollution like effluent discharge, and dust generation has been provided in this report. The baseline monitoring study has been carried out during the period of **October-December 2023** for various environmental components such as land, soil, air, water, noise, ecology, etc. to assess the anticipated impacts of the cluster quarry projects on the environment and suggest suitable mitigation measures for likely adverse impacts due to the proposed project. The sampling methodologies for the various environmental parameters required for the study, frequency of sampling, method of sample analysis, etc., are given in Table 3.1 in chapter III.

1.10 REFERENCES

The report has been prepared using the following references:

- Guidance Manual of Environmental Impact Assessment for Mining of Minerals, Ministry of Environment and Forests, February, 2010
- EIA Notification, 14th September, 2006
- Terms of Reference (ToR) issued by SEIAA
- Approved Mining Plan of this project
- In addition, other relevant standards for individual activities such as sampling and testing of environmental attributes.

CHAPTER II

PROJECT DESCRIPTION

2.0 INTRODUCTION

The open cast mining method, also known as open-pit mining has been proposed to extract the mineral deposit. It is the most commonly used surface mining method all over the world and is generally suitable for mining low-grade mineral deposits that are found close to the surface of the earth and distributed uniformly over a large area. Open pits are also termed quarries when the pits are used for the extraction of building materials and dimension stones.

Opencast mining starts with the development of benches, the widths of which will be determined in such a way to accommodate the use of heavy machinery. The walls of open pits will be dug at an angle that will be decided based on well-established industry standards to provide safety. In some cases where the walls are composed of weak material such as soil and highly weathered rocks, dewatering holes will be drilled horizontally to relieve the water pressure to avoid wall collapse inside the mine site.

The required mine-related infrastructures will be established close to the open pit. The mining infrastructures may include an administration building, a maintenance garage, and a warehouse. The materials mined from open pits will be brought to the surface using trucks. The waste rocks will be piled up in a suitable location, usually close to the open pit. The structure produced by the waste rock pile is known as a waste dump. The dimension of the waste dump will be determined based on industrial safety standards to prevent the rocks from falling into the surrounding area.

2.1 DECSCRIPTION OF THE PROJECT

The proponent Tmt.M.Sadhana Colour Granites is involved in the undertaking of establishment, construction, development, and closure of open cast mines. He, through the exploration phase, identified the proposed project site as the one that has a great potential of producing an economically viable quantity of granite. Therefore, the proponent had applied for quarry lease on 07.11.2020 to extract granite and produce dimension stones. The precise area communication letter was issued by Industries (MME.2) Department, Secretariat Chennai Rc.no.901/MME.2/2021-1, dated.26.02.2021. Based on the precise area communication letter, mining plan was prepared. The mining plan thus prepared was approved by Director of Geology and Mining, Chennai (Rc.No.6943/MM4/2020, dated:12.05.2023). The overall view of the project site is shown in Figure 2.1.




Figure 2.1 Overall View of Proposed Project Site 2.2 LOCATION AND ACCESSIBILITY

The proposed project area is Jagadevipalayam Village, Bargur Taluk, Krishnagiri District as shown in Figure 2.2. The area is located between a latitude of 12°28'42.19792"N to 12°28'49.68820"N and a longitude of 78°21'38.32342"E to 78°21'45.51566"E. Accessibility details to the proposed project site have been given in Table 2.1.

Nearest Roadways	NH – 77 Krishnagiri - Uthangarai	2.59 km	SW
Nearest Railway Station	Kakankarai	17.6 km	SE
Nearest Town	Bargur	7.2 km	N
Nearest Airport	Salem	82.8 km	S
Nearest Port	Chennai	220.4 km	NE
	Bagimanur	0.52 km	NW
Nearest Village	Kappalvadi	2.5 km	NE
ivearest village	Thogarapalli	2.9 km	S
	Jagadevipalayam	3.23 km	W

 Table 2.1 Site Connectivity to the Project Area

2.3 LEASEHOLD AREA

- ✤ The proposed project is site specific.
- There is no mineral beneficiation or processing proposed inside the project area.
- There is no forest land involved in the proposed area and is devoid of major vegetation and trees.

Corner Coordinates

The extent of the proposed project site is **1.87.0 ha**. The boundary corner coordinates are given in Table 2.2 and the location of 6 boundary corners are shown in Figure 2.4.

Pillar ID	Latitude	Longitude
1	12°28'49.68820"N	78°21'42.02501"E
2	12°28'46.43263"N	78°21'41.69574"E
3	12°28'42.19792"N	78°21'45.51566"E
4	12°28'43.54916"N	78°21'40.12823"E
5	12°28'45.77887"N	78°21'38.32342"E
6	12°28'47.66583"N	78°21'39.92715"E

 Table 2.2 Corner Coordinates of Proposed Project

Source: Approved Mining plan

2.4 GEOLOGY

The lease area geologically occurs on Biotite Hornblende Gnesis. Also, the lease area geomorphologically occurs pediment pediplain complex

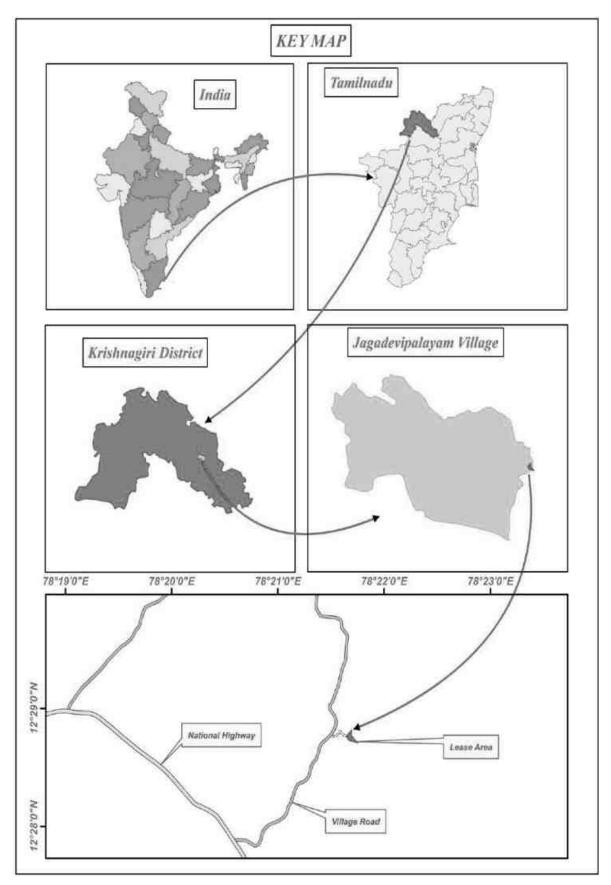


Figure 2.2 Key Map Showing Location of Project Site

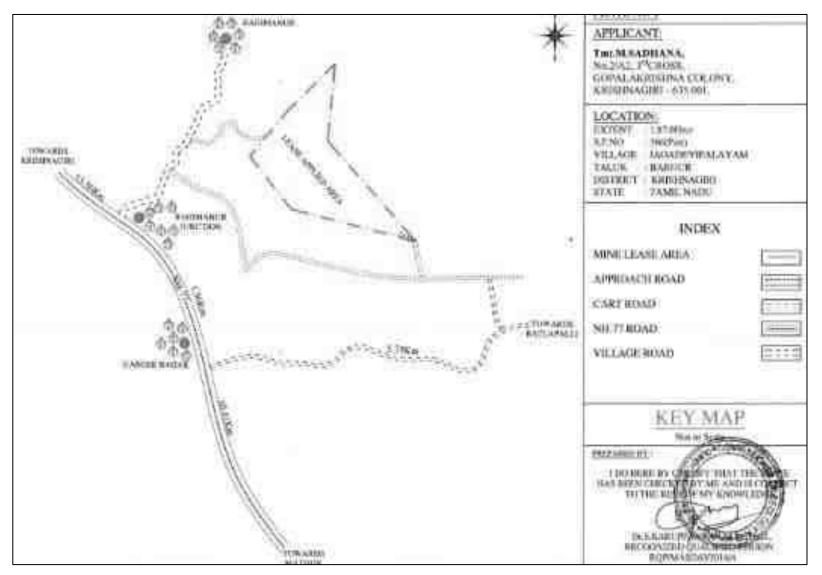


Figure 2.3 Site Connectivity of the Lease Area




Figure 2.4 Google Earth Image Showing Lease Area with Pillar

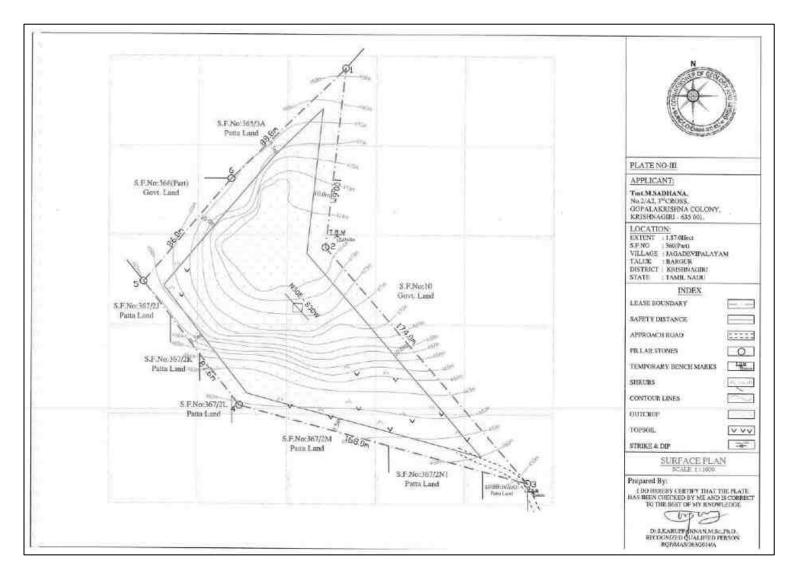


Figure 2.5 Surface Plan

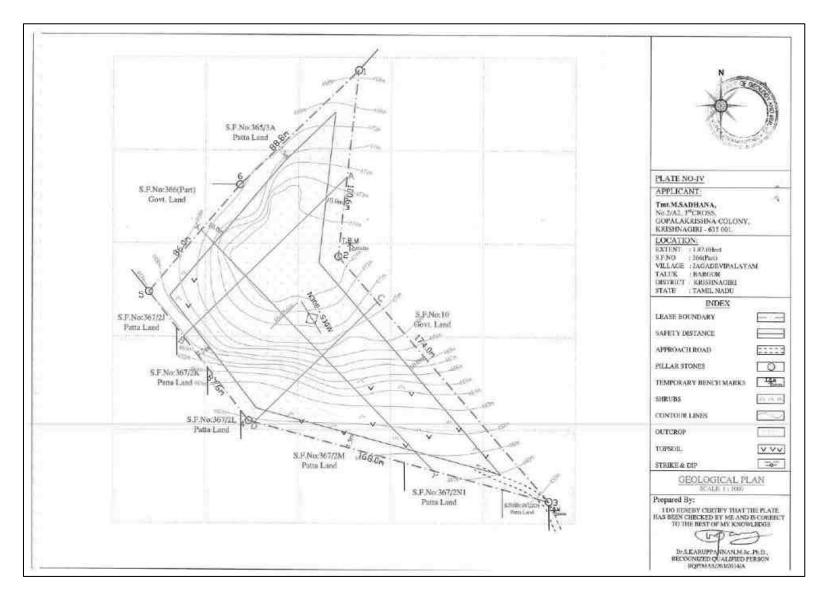


Figure 2.6 Geological Plan

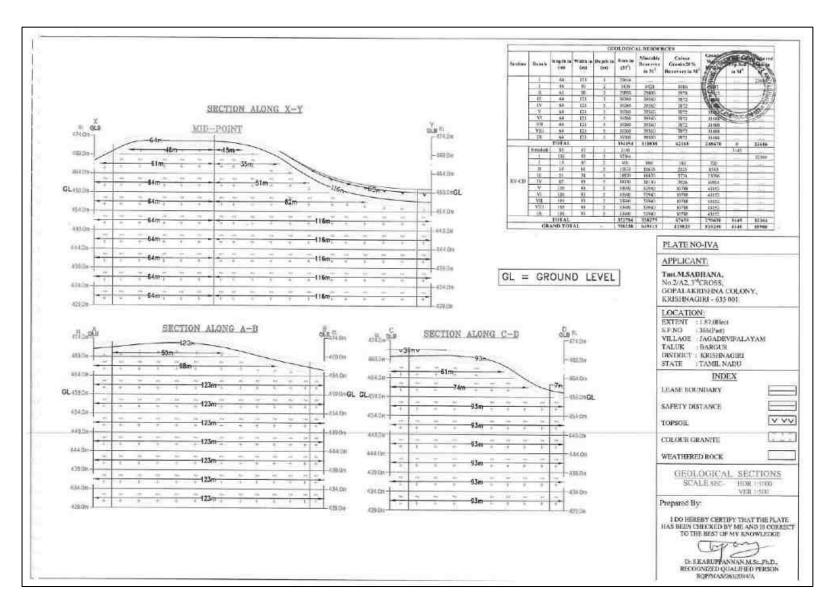


Figure 2.7 Geological Sections

2.5 RESOURCES AND RESERVES

The estimated geological resources and mineable reserves of the proposed project is provided in Table 2.3.

Description	ROM in (m ³)	Granite Waste @ 80 % (m ³)	Colour Granite @ 20% Recovery(m ³)	Top Soil (m ³)	Weathered Rock (m ³)
Geological Resources	708238	519290	129823	3145	55980
Mineable Reserves	268892	180246	45062	1560	42024

Table 2.3 Estimated Resources and Reserves of the Project

Year-Wise Production

On the basis of year-wise development plan and its sections, as shown in Figures 2.8 & 2.8a, year-wise production details are given in Table 2.4.

Year	ROM in m ³	Colour Granite @ 20% Recovery in m ³	Granite Waste @ 80 % in m ³	Topsoil in m ³	Weathered Rock in m ³
Ι	32244	3119	12475		16650
II	34840	2780	11120	1560	19380
III	15200	3040	12160		
IV	13740	2748	10992		
V	11720	2344	9376		
Total	107744	14031	56123	1560	36030

Table 2.4 Year wise Production Details

Source: Approved Mining plans

2.6 MINING METHOD

The quarrying operation is proposed to be carried out by opencast semi-mechanized mining method with the bench height and width of 5m each. The open cast mining method offers several benefits to the proponent when compared to the more complex underground mining methods. The most important benefits include relatively smaller capital and operating costs, lesser safety hazards, ease of use for mass production, small closure costs, no restrictions on the use of heavy machinery if required, and easy drainage of subsurface water. Moreover, it provides a reasonable return on investments to the proponent and contributes to the growth of

the local economy. A part of the profits generated from such mining practices will be used for the development of the local community infrastructures, social services, and capacity building. Excavator, eco-friendly diamond wire saw cutting will be used in this method. In addition, drilling and blasting activities are inevitable in any quarry operations. In this project, shallow drilling with spacing of 0.1-0.3 m, burden of 1.6 m, and the depth of 5m is proposed. After drilling, expanding chemicals like calcium carbide powder will be used for splitting the required size of dimensional stone blocks. In this project primary (deep hole drill) blasting is not practiced. Some of the important aspects of mining are discussed below.

Magnitude of Operation

Based on the results of estimated production for the 5 years as shown in Table 2.5, details about the size of operation have been provided.

	Colour Granite Recovery @ 20 % in m ³	Granite Waste @ 80 % in m ³
Quantity of Material to be Quarried out in five years	14031	56123
Number of working days/Annum	270	270
Production of /Day (m ³)	10	41
No. of Lorry Loads	2	7

Table 2.5 Operational Details for Proposed Project

Extent of Mechanization

To achieve the above-mentioned production, various machineries are proposed for the quarrying operation, as given in Table 2.6.

Drilling Equipment					
Туре	No. of Unit	Dia. of Hole (mm)	Size capacity	Make	Motive Power
Compressor	2	-	-		Compressor Air
Jack Hammer	4	32	-		
Diamond wire saw machine	2				
Line drilling machinery	1				
		Loading E	quipment		
Excavator	1	-			Diesel/ Electrical
Haulage & Transport Equipment					
Tipper	2				Diesel

 Table 2.6 Machinery Details

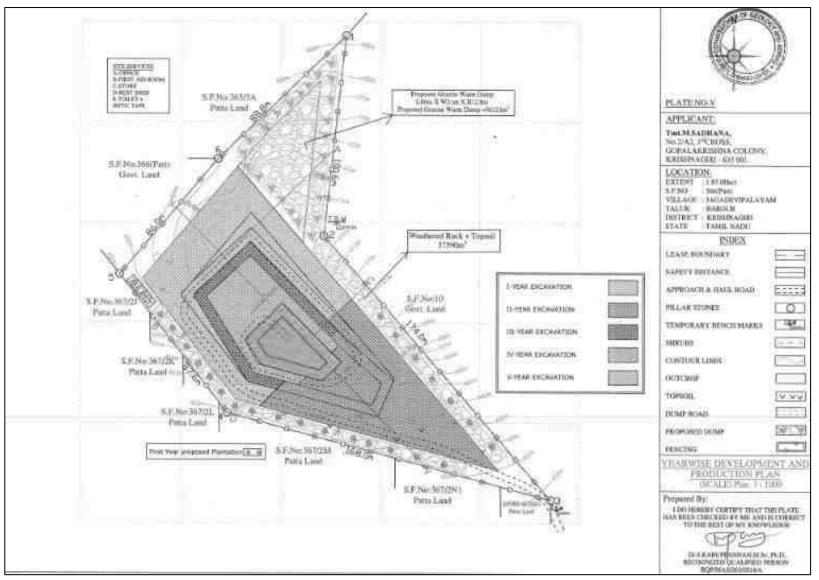


Figure 2.8 Year-Wise Development Production Plan




Figure 2.8a Year-Wise Development Production Sections

Stacking of Granite Rejects and Disposal of Waste

There is generation of topsoil is about 1560 m³ for the during this five-year mining plan period. The top soil will be preserved all along the safety barrier and utilized for construction of bund and afforestation purpose. The total waste to be produced during this mining scheme period is around 92153 m³ (Granite waste). The same will be temporarily dumped on the northern side with dimensions of 86 m (L) x 51m (W) x 12.8 m (H). Dumps are properly terraced systematically by multi-level dumping. As and when there is accumulation of waste, the same is loaded into the tipper by loading machines and dumped in the respective places earmarked for the purpose.

Progressive Quarry closure plan

The progressive quarry closure plan of the proposed project showing present, and future land use statistics is provided in Table 2.7. According to data shown in the table, at the end of the quarry life, about 1.04.00 ha of land would have been utilized for quarrying, 0.43.86 ha of land for waste dump, 0.02.00 ha for infrastructures, 0.04.0 ha for roads, 0.30.00 ha for green belt development, and the remaining 0.03.14 ha would have been left as unutilized area.

Table 2.7 Land use data at present, during scheme of mining, and at the end of mine life

Description	Present Land Use Area (ha)	Land Use Area at the end of mine life (ha)
Area under quarry	Nil	1.04.00
Infrastructure	Nil	0.02.00
Roads	Nil	0.04.00
Unutilized	1.87.0	0.03.14
Waste Dump	Nil	0.43.86
Green Belt + Topsoil + Weathered Rock	Nil	0.30.00
Total	1.87.0	1.87.0

Conceptual Mining Plan

On the basis of conceptual plan and its sections, as shown in Figures 2.10 and 2.10a, the ultimate pit dimension of the quarry is 109 m in length, 106 m in width, and 45 m in depth.

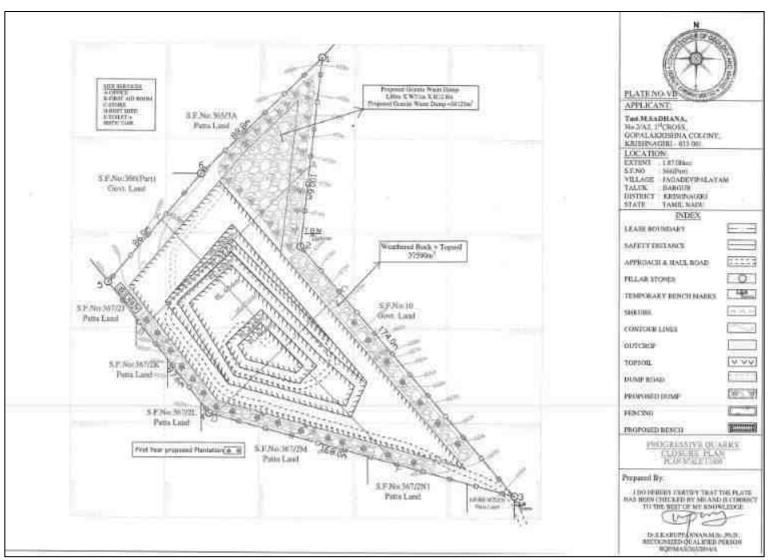


Figure 2.9 Progressive Quarry Closure Plan

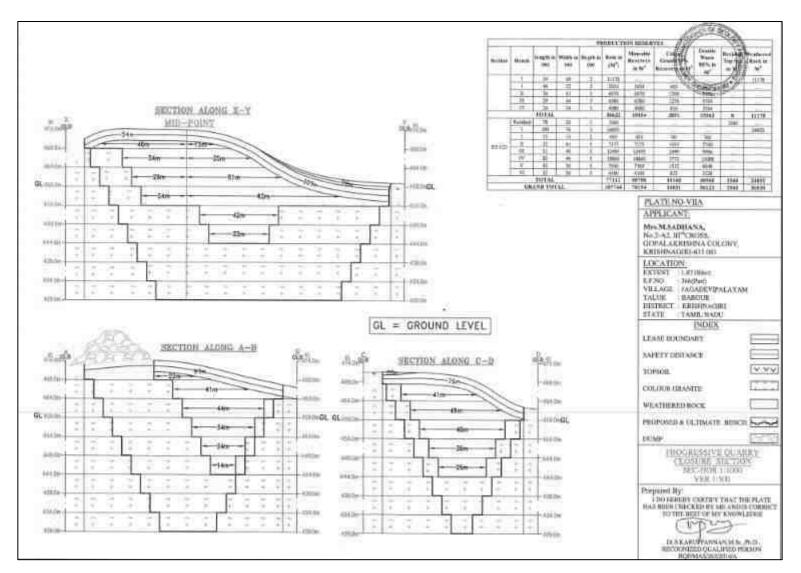


Figure 2.9a Progressive Quarry Closure Sections

Mine closure

As the proposed project has the enormous potential for continuous operations even after the expiry of lease period, mine closure plan is not proposed for now. Based on the progressive mine closure plan, as shown in Figures 2.9 and 2.9a for the scheme period, the progressive mine closure cost is given in Table 2.8.

Activity	Capital Cost	Recurring
		Cost/Annum
374 plants inside the lease area	74800	11220
561 plants outside the lease area	168300	16830
Wire Fencing	374000	18700
Garland Drain	18700	9350
Total	6,35,800	56,100

 Table 2.8 Progressive Mine Closure Budget

Source: Environment Management Plan

Project Requirement

The project requires water, power, fuel, and other infrastructures as discussed below:

i) Water Requirement

Detail of water requirement in 3.3 KLD is given in Table 2.9.

Purpose	Quantity Required (KLD)	Source
Domestic & Drinking	1.3	Water for domestic, dust suppression, and
Dust Suppression	1.0	green belt development purposes will be
Green Belt	1.0	sourced from existing bore wells and
Total	3.3	drinking water from approved water
		vendors.

 Table 2.9 Water Requirement for the Project

Source: Prefeasibility Report

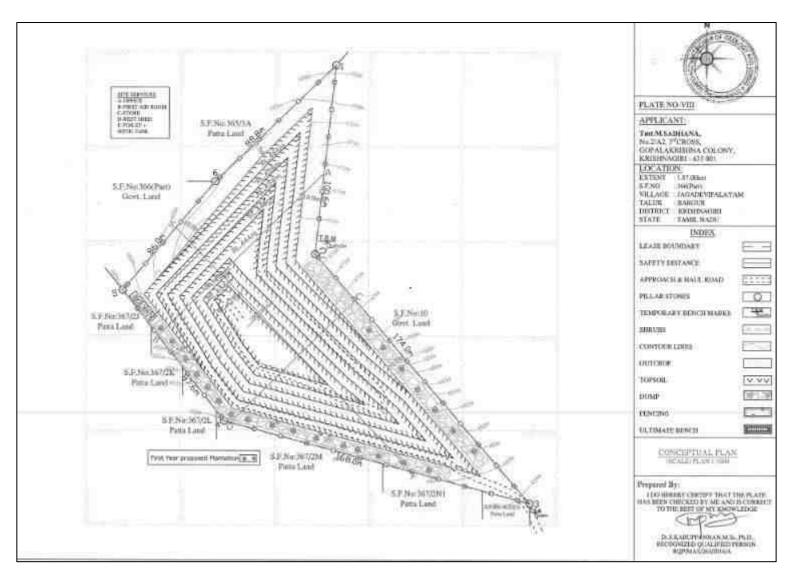


Figure 2.10 Conceptual Plan




Figure 2.10a Conceptual Sections

ii) Energy Requirement

The electricity from high tension power supply is utilized for diamond wire saw cutting machine, disc double blade cutting machine, air compressor, derrick crane and pumps for dewatering and is also used for mines office and lighting purpose

In addition to electricity, around 4,39,154 litres of HSD are used for total diesel consumption for Excavator, Compressor and Tipper. It will be brought to the site from nearby diesel pumps. Details on the estimation of fuel requirements are provided in Table 2.10.

Fuel Requirement for Excavator						
Details	Colour Granite Recovery @20% (14031m ³)	Granite Waste @80% (56123 m ³)	Weathered Rock (36030m ³)	Top Soil 1560m ³	Total Diesel (litre)	
Average Rate of Fuel Consumption (l/hr)	16	16	16	10		
Working Capacity (m ³ /hr)	20	20	20	60		
Time Required (hours)	702	2806	1802	26		
Total Diesel Consumption for 5 years (litre)	11225	44898	28824	260	85,207	
Fuel Requirement for Tipper						
Average Rate of Fuel Consumption/Trip (litre)	20	20	20			
Carrying Capacity in m ³	6	6	6			
Number of Trips / days	2	7	4			
Number of Trips / 5 years	2339	9354	6005			
Total Diesel Consumption for 5 years (litre)	46770	187077	120100		3,53,947	
Total Diesel Consum	ption by Exca	vator, Compre	essor and Tip	per	4,39,154	

iii) Emloyment Requirement

The skilled, competent qualified statutory persons will be engaged for quarrying operation, preference will be given to the local community. Number of employees required for this project have been provided in Table 2.11.

S. No.	No. Category Role		Nos.
1		Quarry Manager	1
	Highly Skilled	Mines Forman	1
		Mechanical Engineer	1
		Accountant cum & admin	1
2		Earth moving operator	1
	Skilled	Line Drilling Operator	1
	Skilled	Wire Saw Operator	2
		Driver	1
3	Semi-Skilled	Helpers/Greasers	1
4	Unskilled	Cutter	4
4	Uliskineu	Musdoor / Labours	8
	11	Total	22

 Table 2.11 Employment Potential for the proposed project

Source: Approved Mining Plan

iv) Infrastructure Requirement

Infrastructures like mines office, temporary rest shelters for workers, latrine and urinal facilities have been proposed as per the mine rule and will be established after the grant of quarry lease. There is no proposal for the mineral processing or ore beneficiation plants in this project. Hence, there will not be any process effluent generation from the proposed lease area. Domestic effluent from the mine office will be discharged to septic tank and soak pit. As there is no toxic effluent expected to generate in the form of solid, liquid or gaseous form, there is no requirement of waste treatment plant.

v) Capital Requirement

The summary of capital required for the project is provided in Table 2.12.

 Table 2.12 Capital Requirement Details

S. No.	Description	Cost (Rs.)
1	Fixed Asset Cost	2,42,20,000/-
2	Machinery Cost	25,00,000/-
3	Expenditure Cost	33,50,000/-
	Total Project Cost	3,00,70,000/-

Source: Mining plan report

2.7 PROJECT IMPLEMENTATION SCHEDULE

The commercial operation will commence after the grant of Environmental Clearance. CTO and CTE will be obtained from the Tamil Nadu State Pollution Control Board. The conditions imposed during the environmental clearance will be compiled before the start of mining operation. Expected time schedule for the quarrying operation is given Table 2.13.

S. No.	Particulars	Time Schedule (in months)		Remarks if any			
		1 st	2 nd	3 rd	4 th	5 th	-
1	Environmental Clearance						
2	Consent to Establish						
3	Consent to operate						Project establishment period.
							Production starting period.
Time	line may vary; subjected to	o rules	and re	egulati	ons /8	t other	r unforeseen circumstances

Source: Anticipated based on Timelines framed in EIA Notification & CPCB Guidelines

CHAPTER III DESCRIPTION OF THE ENVIRONMENT

3.0 GENERAL

This chapter presents a regional background to the baseline data at the very onset, which will help in better appreciation of micro-level field data, generated on several environmental and ecological attributes of the study area. The baseline status of the project environment is described section wise for better understanding of the broad-spectrum conditions. The baseline environment quality represents the background environmental scenario of various environmental components such as land, water, air, noise, biological and socio-economic status of the study area. Field monitoring studies to evaluate the base line status of the project site were carried out covering **October through December**, **2023** with CPCB guidelines. Environmental baseline data were collected by an NABL accredited and MoEF notified **Excellence Laboratory** for the environmental attributes including soil, water, air, and noise and by FAEs for ecology and biodiversity, traffic, and socio-economy.

Study Area

The study area has been divided into two zones: core zone and buffer zone. Core zone is considered as lease area and buffer zone as 5 km radius from the periphery of the cluster, except for ecological study, which considers 10 km as buffer zone. Both core and buffer zones are taken as the study area. The data was collected from the study area to understand the existing environment conditions of the above-mentioned environmental components. Sampling methodologies for the various environmental parameters, including frequency of sampling, method of sample analysis, etc., are briefly given in Table 3.1.

Attribute	Parameters	Frequency of Monitoring	No. of Locations	Protocol
Land Use/ Land Cover	Land-use Pattern within 5 km radius of the study area	Once during the study period	Study Area	Satellite Imagery & Primary Survey
*Soil	Physico- Chemical characteristics	Once during the study period	7 (1 nearby core & 6 in buffer zone)	IS 2720 Agriculture Handbook - Indian Council of

Table 3.1	Monitoring	Attributes and	Frequency	of Monitoring
		The second second	1 I oquonoj	or monitoring

				Agriculture
				Research, New
				Delhi
*Water Quality	Physical, Chemical and Bacteriological Parameters	Once during the study period	8 (3 surface water & 5 ground water)	IS 10500 & CPCB Standards
Meteorology	Wind speed Wind direction Temperature Cloud cover Dry bulb temperature Rainfall	1 hourly continuous mechanical/auto matic weather station	1	Site specific primary data & secondary data from IMD Station
*Ambient Air Quality	PM ₁₀ , PM _{2.5} SO ₂ , NO _X , and Fugitive dust	24 hours, twice a week	6 (1 core & 5 buffer)	IS 5182 Part 1-23 National Ambient Air Quality Standards, CPCB
*Noise Levels	Ambient noise	Hourly observation for 24 hours per location	6 (1 core & 5 buffer zone)	IS 9989 As per CPCB Guidelines
Ecology	Existing flora and fauna	Through field visit during the study period	Study area	Primary Survey by Quadrate & Transect Study Secondary Data – Forest Working Plan
Socio Economic Aspects	Socio-economic characteristics, population statistics and existing infrastructure in the study area	Site visit & Census Handbook, 2011	Study area	Primary Survey, census handbook & need based assessments.

*All monitoring and testing have been carried out as per the guidelines of CPCB and MoEF & CC.

3.1 LAND ENVIRONMENT

3.1.1 Geology and Geomorphology

Study area is mainly composed of biotite hornblende genesis and grey hornblende biotite genesis, as shown in Figure 3.1.

Among the geomorphic units, shallow weathered/buried pediplain and pediment dominate the study area, as shown in Figure 3.2. The lease area occurs in shallow weathered/buried pediplain terrain.

3.1.2 Land Use/ Land Cover

Land Use and Land Cover (LU/LC) map, as shown in Figure 3.3 was prepared using Sentinel II image for the study area of 5 km radius. Totally, 7 LULCs were mapped. The areal extent of each LULC is provided in Table 3.2. Of the total area, mining area covers only 12.83 ha of which lease area of 1.87.0 ha contributes only about 0.02%. This small percentage of mining activities shall not have any significant impact on the land environment.

S. No	Classification	Extent (ha)	Area (%)
1	Barren Rocky/stony waste	219.32	2.87
2	Crop Land	3357.04	43.99
3	Dense Forest	238.65	3.13
4	Land with or without scrub	1308.64	17.15
5	Mining / Industrial lands	12.83	0.17
6	Plantations	2482.33	32.53
7	Settlements	11.87	0.16
	Total	7630.67	100.0

Source: Sentinel II Satellite Imagery

3.1.3 Topography

The applied lease area exhibits an elevated topography, which is elevation difference of 15 m. The highest elevation observed in lease area is 474 m AMSL, whereas the lowest elevation is 459 m AMSL.

3.1.4 Drainage Pattern

Drainage pattern is the pattern formed by the streams, rivers, and lakes in a particular drainage basin over time that reveals characteristics of the kind of rocks and geological structures in a landscape. The proposed area shows dendritic drainage pattern indicating uniform lithology beneath the surface, as shown in Figure 3.4.

3.1.5 Seismic Sensitivity

The proposed lease area is situated in a Seismic Zone II, as defined by National Centre for Seismology (<u>Official Website of National Center of Seismology</u>). The Zone II is defined as the region where only minor damage is expected from seismic events. In this respect, the proposed lease area is located in a low earthquake hazard area.

3.1.6 Soil Environment

Soil is one of the important components of the land environment. Composite soil samples were collected from the study area and analysed for different parameters to determine the baseline soil characteristics of the study area.




Figure 3.1 Geology Map of 5 km Radius from the Proposed Project Site

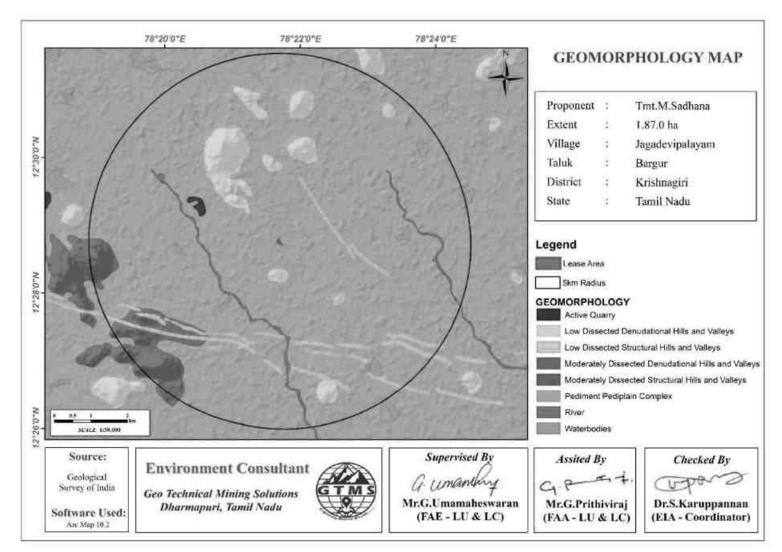


Figure 3.2 Geomorphology Map of 5 km Radius from the Proposed Project Site

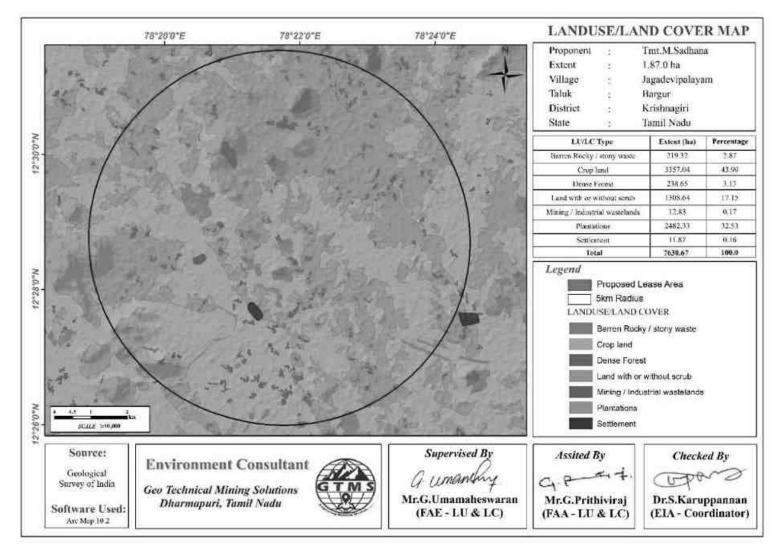


Figure 3.3 LULC Map of 5 km Radius from the Proposed Project Site

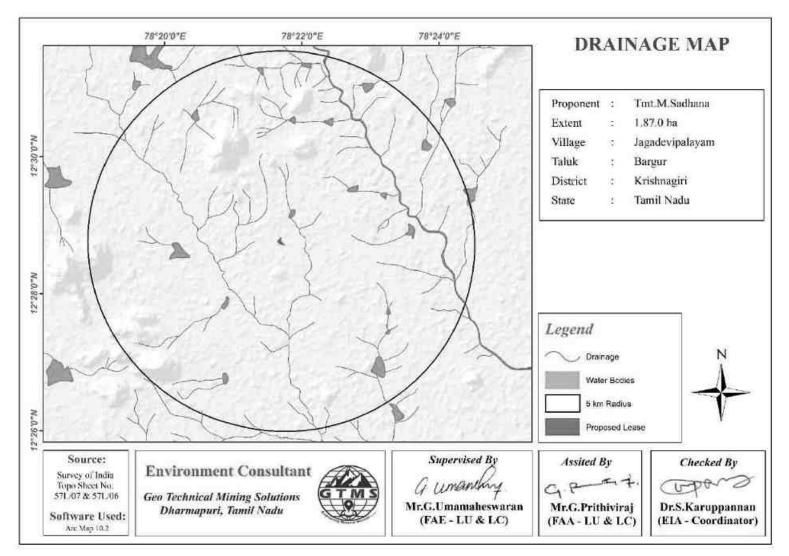


Figure 3.4 Drainage Map of 5 km Radius from the Proposed Project Site Showing Dendritic Pattern

3.1.6.1 Methodology

7 locations were selected for soil sampling based on soil types, vegetative cover, and industrial & residential activities including infrastructure facilities. Soil samples were collected up to 90 cm depth, filled in polythene bags, coded and sent to laboratory for analysis. The locations of the sampling sites are shown in Table 3.3 and Figure 3.6. The samples thus collected were analysed for physical and chemical characteristics as per the standard methods prescribed in "Soil Chemical Analysis (M.L. Jackson, 1967) & Department of Agriculture, Cooperation & Farmers Welfare, Ministry of Agriculture & Farmers Welfare, Government of India". The physical and chemical characteristic results of soil samples are provided in Table 3.4.

S. No.	Sampling ID	Location	Distance	Direction	Coordinates
1	S01	Sadhana Core			12°28'43.32"N, 78°21'42.18"E
2	S02	Pranitha Core	0.03	NE	12°28'49.38"N, 78°21'42.90"E
3	S03	Bagimanoor	0.50	NNW	12°29'1.68"N, 78°21'30.90"E
4	S04	Battlapalli	3.52	SE	12°27'48.06"N, 78°23'28.20"E
5	S05	Mallapadi	3.94	NNE	12°30'50.40"N, 78°22'26.16"E
6	S06	Vedarkottai	3.19	W	12°28'31.38"N, 78°19'53.82"E
7	S07	Thogarapalli	4.74	SSW	12°26'18.72"N, 78°20'47.82"E

Table 3.3 Soil Sampling Locations

Source: On-site monitoring/sampling by Excellence Laboratory (P) Limited, in association with GTMS.

3.1.6.2 Results and Discussion

Physical Characteristics

The soil samples in the study area show loamy textures varying between silty clay loam, silty loam and sandy loam. pH of the soil varies from 6.2 to 7.8 indicating slightly acidic to slightly alkaline nature. Electrical conductivity of the soil varies from 45 to 560 μ s/cm Water Content ranges between 1.2 and 5.9%.

Chemical Characteristics

Nitrogen ranges between 0.8 and 1.4 mg/kg. Phosphate ranges between 0.03 and 0.09%. Potassium ranges between 0.018 and 0.055% Calcium ranges between <1.0 and <1.0 mg/kg. Organic matter content ranges between 3.1 and 9.4 %.

Soil erosion

Soil erosion map shows that:

- Soil erosion is moderate in the proposed lease area
- Low to moderate soil erosion is in South side of the lease area. Showing in Figure 3.5
 Soil erosion map

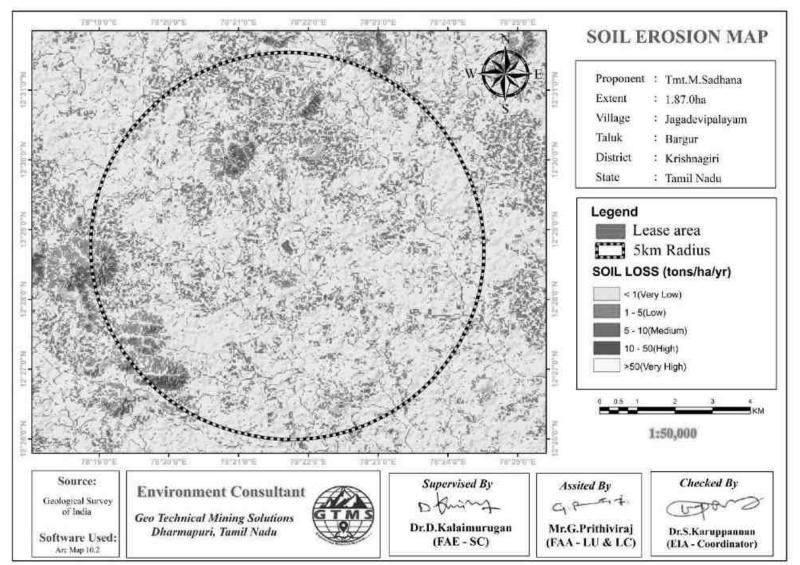


Figure 3.5 Soil Erosion Map within 5 km Radius around the Proposed Project Site




Figure 3.6 Toposheet Showing Soil Sampling Locations within 5 km Radius around the Proposed Project Site

S. No	Name of the Test	Units	S1 Sadhana Core	Minimu m	Maximum	Average
1	Arsenic	mg/Kg	<0.1	<0.1	<0.1	<0.1
2	Cadmium (as Cd)	mg/Kg	<1.0	<1.0	<1.0	<1.0
3	Cation Exchange Capacity	meq%	<1.0	<1.0	0.27	0.15
4	Chromium (as Cr)	mg/Kg	<2.0	<2.0	42	22.3
5	Copper (as Cu)	mg/Kg	7.9	3.3	13	8.2
6	Lead (as Pb)	mg/Kg	<1.0	<1.0	<1.0	<1.0
7	Manganese. (as Mn)	mg/Kg	57	26	120	87
8	Nickel (asNi)	mg/Kg	<1.0	<1.0	16	7.5
9	Nitrogen (as N)	%	1.3	0.8	1.4	1.117
10	Organic Matter @ 155°C	%	2.4	3.1	9.4	5.833
11	pH value @ 25°C		6.2	6.2	7.8	7.11
12	Phosphate (as P)	%	0.07	0.03	0.09	0.068
13	Potassium (as K)	%	0.030	0.018	0.055	0.034
14	Sodium (as Na)		0.007	0.006	0.024	0.014
15	Specific Electrical Conductivity@25° C	μS/C m	66	45	560	208.000
16	Water Content @110°C	%	0.2	1.2	5.9	3.167
17	Zinc (as Zn)	mg/Kg	45	20	100	57.167
18	Bulk density	g/cm3	2.6	1.7	3.6	2.7
19	Texture*		Sandy Clay Loam	Sandy Clay Loam		
20	Sand	%	63.50	10.12	65.4	45.353
21	Clay	%	28.30	16.8	45.2	31.733
22	Silt	%	8.20	6.2	49.8	22.913

Table 3.4 Soil Quality of the Study Area

Source: Sampling Results by Excellence Laboratory (P) Limited, in association with GTMS

3.2 WATER ENVIRONMENT

The water resources, both surface and groundwater play a significant role in the development of the area. The purpose of this study is to assess the baseline quality of surface and ground water.

S. No.	Sampling ID	Location	Distance	Direction	Coordinates
1	SW1	Mattur River	2.16	SSW	12°27'37.76"N, 78°21'17.14"E
2	SW2	Bargur River	3.50	E	12°29'7.16"N, 78°23'36.46"E
3	SW3	Kumaranganapalli Lake	4.52	NE	12°30'13.48"N, 78°23'45.11"E
4	BW1	Vedarkottai	3.45	W	12°28'27.41"N, 78°19'47.16"E
5	BW2	Nearby Core	0.30	S	12°28'33.84"N, 78°21'39.12"E
6	OW1	Verupanakuppam	4.75	NW	12°29'51.58"N, 78°19'15.87"E
7	OW2	Venkatapuram	4.52	Ν	12°31'15.93"N, 78°21'26.56"E
8	OW3	Thogarapalli	3.99	SSW	12°26'41.54"N, 78°20'54.90"E

Table 3.5 Water Sampling Locations

Source: On-site monitoring/sampling by Excellence Laboratory (P) Limited, in association with GTMS.

3.2.1 Surface Water Resources and Quality

Mattur River, Bargur River and Kumaranganapalli Lakes are the three prominent surface water resources present in the study area. These are ephemeral in nature, which convey water only after rainfall events. Three surface water samples, known as SW1, SW2 and SW3 were collected from the three surface water bodies to assess the baseline water quality. Table 3.6*a* summarizes surface water quality data of the three samples.

Results for surface water samples in the Table 3.6*a* indicate that the physical, chemical and biological parameters, and heavy metals are within permissible limits in comparison with standards of IS10500:2012.

3.2.2 Ground Water Resources and Quality

Groundwater in the study area occurs in the Peninsular Gneiss and Charnockite Gneiss. The movement of the groundwater is controlled by the intensity of weathering and fracturing of crystalline rocks. Dug wells and bore wells are the most common ground water abstraction structures in the area. However, in dry season, people in the study area heavily rely on bore wells for their domestic and agriculture purpose.

Five groundwater samples, known as BW1, BW2, OW1, OW2 and OW3 were collected from open well and bore well and analysed for physico-chemical conditions, heavy metals and bacteriological contents in order to assess baseline quality of ground water. Ground water sampling locations and their distance and direction from the lease area are provided in Table 3.5 and the spatial occurrence of water sampling locations is shown in Figure 3.7. Table 3.6*b* summarizes ground water quality data of the five samples.

Results for ground water samples in the Table 3.6*b* indicate that the physical, chemical and biological parameters, and heavy metals are within permissible limits in comparison with standards of IS10500:2012.

3.2.3 Hydrogeological Studies

The area within 2 km radius consists of numerous open wells and deep wells. Groundwater level data were collected both from open wells and bore wells for two monsoon seasons as discussed in the following section.

3.2.3.1 Groundwater Levels and Flow Direction

Data regarding depth to groundwater levels are essential to infer the direction of groundwater movement within the study area. Knowledge of groundwater flow direction is must in choosing location for background groundwater quality monitoring well and in locating recharge and discharge areas. Therefore, data regarding groundwater elevations were collected from 9 open wells and 9 bore wells at various locations within 2 km radius around the proposed project sites for the period from March through May, 2023 (Pre-Monsoon Season) and from October through December, 2023 (Post Monsoon Season).

The open well water level data thus collected onsite are provided in Tables 3.7 and 3.8. According to the data, average depths to the static water table in open wells range from 12.7 to 14.5 m BGL in pre monsoon and 11.4 to 13.5 m BGL in post monsoon. The bore well data thus collected onsite are provided in Tables 3.9 and 3.10. The average depths to static potentiometric surface in bore wells for the period of October through December 2023 (Post-Monsoon Season) vary from 72.3 to 76.6 m and from 74.6 to 77.8 m for the period of March through May, 2023 (Pre-Monsoon Season). Data on the depths to static water table and potentiometric surface were used to draw contour lines connecting groundwater elevation (also known as equipotential hydraulic head) to determine the groundwater flow direction perpendicular to the contour lines.




Figure 3.7 Toposheet showing water sampling locations within 5 km radius around the proposed project site

				Result			IS:2296-1982
S.No.	Parameters	Units	Minimum	Maximum	Average	10500:2012 (Acceptable)	Standards For Class A
1	Barium (Ba)	mg /l	<0.1	<0.1	<0.1	0.5	1
2	Boron (B)	mg /l	<0.1	<0.1	<0.1	0.5	-
3	Calcium (Ca)	mg /l	41	79	53.75	75	80.10
4	Chloride (Cl)	mg /l	63	134	94	250	250
5	Colour	CU	2	5	3.5	5	10
6	Copper (Cu)	mg/l	< 0.02	< 0.02	< 0.02	0.05	1.5
7	Fluoride (F)	mg/l	<0.1	<0.1	<0.1	1.0	1.5
8	Free Residual Chlorine (RFC)	mg/l	<0.1	<0.1	<0.1	0.2	-
9	Iron (Fe)	mg/l	< 0.05	< 0.05	< 0.05	0.3	0.3
10	Lead (Pb)	mg/l	< 0.01	<0.01	< 0.01	0.01	0.1
11	Magnesium (Mg)	mg/l	19	33	24.8	30	24.28
12	Mercury (Hg)	mg/l	< 0.001	< 0.001	< 0.001	0.001	0.001
13	Nitrate (NO ₃₎	mg/l	1.8	4.5	3.04	45	20
14	Odour		Agreeable	Agreeable	Agreeable	Agreeable	Unobjectionable
15	pH value @ 25°C		6.9	7.1	7	6.5-8.5	6.5-8.5
16	Phenolic Compounds	mg/l	<0.001	<0.001	<0.001	0.001	0.002
17	EC @ 25°C	mg/l	789	981	882.2	-	-
18	Sulphates (SO ₄)	mg/l	29	39	34.2	200	400
19	Total Alkalinity	mg/l	143	193	169.6	200	
20	Arsenic (As)	mg/l	< 0.005	< 0.005	< 0.005	0.01	0.05
21	Chromium (Cr)	mg/l	<0.05	<0.05	< 0.05	0.05	0.05
22	TDS	mg/l	571	1215	836.6	500	500
23	TH (CaCO ₃)	mg/l	513	638	573.6	200	300
24	Turbidity	NTU	211	250	233.4	1	5
25	Zinc (Zn)	mg/l	8.3	19	14.32	5	15
26	Total Silica (SiO ₂)	mg/l	0.5	1	0.8	0.1	0.5
27	Coliforms Bacteria	MPN	Present	Present	Present	Shall not be detectable in any 100 ml sample	50
28	E.Coli	MPN	Present	Present	Present	Shall not be detectable in any 100 ml sample	-

Table 3.6a Surface Water Quality Results

Source: Sampling Results by Excellence Laboratory (P) Limited, in association with GTMS

G N		.		Result		10500:2012	10500:2012
S.No.	Parameters	Units	Minimum	Maximum	Average	(Acceptable)	(Permissible)
1	Barium (Ba)	mg /l	<0.1	<0.1	<0.1	0.5	No relaxation
2	Boron (B)	mg /l	<0.1	<0.1	<0.1	0.5	1.0
3	Calcium (Ca)	mg /l	110	175	142.4	75	200
4	Chloride (Cl)	mg /l	95	202	153.4	250	1000
5	Colour	CU	<1.0	<1.0	<1.0	5	15
6	Copper (Cu)	mg/l	< 0.02	< 0.02	< 0.02	0.05	1.5
7	Fluoride (F)	mg/l	0.23	1.2	0.8	1.0	1.5
8	Free Residual Chlorine (RFC)	mg/l	<0.1	<0.1	<0.1	0.2	1.0
9	Iron (Fe)	mg/l	< 0.05	< 0.05	< 0.05	0.3	No relaxation
10	Lead (Pb)	mg/l	<0.01	<0.01	<0.01	0.01	No relaxation
11	Magnesium (Mg)	mg/l	5.8	49	24.51	30	100
12	Mercury (Hg)	mg/l	<0.001	<0.001	<0.001	0.001	No relaxation
13	Nitrate (NO ₃₎	mg/l	4	6.8	5.53	45	No relaxation
14	Odour		Agreeable	Agreeable	Agreeable	Agreeable	Agreeable
15	pH value @ 25°C		7.1	7.8	7.34	6.5-8.5	No relaxation
16	Phenolic Compounds	mg/l	<0.001	<0.001	<0.001	0.001	0.002
17	EC @ 25°C	mg/l	987	1756	1295.71	-	-
18	Sulphates (SO ₄)	mg/l	38	92	66.57	200	400
19	Total Alkalinity	mg/l	215	318	272.57	200	600
20	Arsenic (As)	mg/l	< 0.005	< 0.005	< 0.005	0.01	0.05
21	Chromium (Cr)	mg/l	< 0.05	< 0.05	< 0.05	0.05	No relaxation
22	TDS	mg/l	642	1144	882	500	2000
23	TH (CaCO ₃)	mg/l	326	533	429.14	200	600
24	Total Silica (SiO ₂)	mg/l	18	33	25.57	-	1
25	Turbidity	NTU	<0.1	<0.1	<0.1	5	15
26	Zinc (Zn)	mg/l	<0.01	<0.01	<0.01	0.1	0.3
27	Coliforms Bacteria	MPN	Present	Present	Present	Shall not be detectable in any 100 ml sample	Shall not be detectable in any 100 ml sample
28	E. Coli	MPN	Absent	Absent	Absent	Shall not be detectable in any 100 ml sample	Shall not be detectable in any 100 ml sample

 Table 3.6bGround Water Quality Results

Source: Sampling Results by Excellence Laboratory (P) Limited, in association with GTMS

Table 3.7a Weighted Arithmetic Water Quality Index (WAWQI) Method for ground water (Brown et al., 1972)

S. No.	Wa	Water Quality Index (WQI)					Classification	Grading
	BW1	BW2	OW1	OW2	OW3	Range		-
1		24.44		20.13	21.56	0-25	Excellent	А
2	29.56		37.10			25 - 50	Good	В
3						50 - 75	Poor	С
4						75 – 100	Very Poor	D
5						> 100	Unsuitable	E

 Table 3.7b
 Weighted Arithmetic Water Quality Index as per WAWQI Method for surface water (Brown et al., 1972)

S.	Wat	er Quality I	ndex (WQI)	WQI	Classification	Grading	
No.	SW1	SW2	SW3	- Range			
1	19.63	20.01	19.98	0 - 25	Excellent	А	
2				25 - 50	Good	В	
3				50 - 75	Poor	С	
4				75 - 100	Very Poor	D	
5				> 100	Unsuitable	Е	

The WQI is a unique digital rating expression that expresses overall water quality status viz: excellent, good, poor, very poor and unsuitable based on various water quality parameters. It is used as an important tool to compare the quality of groundwater and their management in a particular region. The WQI of the ground water, as shown Table 3.7*a* indicates that three groundwater samples is of excellent quality and two groundwater samples is of good quality. The WQI of ground water samples fall under excellent and good quality indicating their suitability for drinking, domestic and agriculture purpose. The WQI of the surface water, as shown in Table 3.7*b* shows that all the three surface water samples fall under excellent quality indicating their suitability for drinking, domestic and agriculture purpose.

From the maps of open well groundwater flow direction shown in Figures 3.8 -3.9, it is understood that most of the open well groundwater for the post- and pre-monsoon seasons flows towards the open well number 9 located in SE direction of the proposed project site. The groundwater flow maps in Figure 3.10-3.11 show that most of the bore well groundwater for the post- and pre-monsoon seasons flow towards the bore well number 8. It is located in East direction of the proposed project site. On the basis of the groundwater flow information, both open wells and bore wells mentioned above can be chosen for water quality monitoring purpose as the wells may get easily affected by the contaminants resulting from the mining activities of the sites in future.

Station ID	Depth t	o Static Wa	ter Table BG	L (m)	Latitude	Longitude
Station ID	Mar-2023	Apr-2023	May- 2023	Average	Latitude	Longitude
DW01	19	20	21	20.00	12°29'6.50"N	78°21'27.85"E
DW02	20	21	22	21.00	12°28'48.78"N	78°21'23.42"E
DW03	18	19	21	19.00	12°28'40.56"N	78°21'32.98"E
DW04	17	18	19	18.00	12°28'28.57"N	78°21'49.57"E
DW05	20	21	22	21.00	12°28'56.65"N	78°22'10.77"E
DW06	16	17	18	17.00	12°29'5.04"N	78°21'46.23"E
DW07	18	19	20	19.00	12°29'24.89"N	78°21'56.38"E
DW08	17	18	19	18.00	12°28'4.18"N	78°22'10.86"E
DW09	19	20	21	20.00	12°28'0.68"N	78°21'14.67"E

Table 3.8 Pre-Monsoon Water Level of Open Wells within 2 km Radius

Source: Onsite monitoring data

Table 3.9 Post-Monsoon Water Level of Open Wells within 2 km Radius

Station	Depth t	o Static Wa	ter Table BC	GL (m)	Latitude	Longitude	
ID	Oct-2023	Nov-2023	Dec-2023	Average	Latitude	Longitude	
DW01	15	16	17	20.00	12°29'6.50"N	78°21'27.85"E	
DW02	13	14	15	21.00	12°28'48.78"N	78°21'23.42"E	
DW03	16	17	18	19.00	12°28'40.56"N	78°21'32.98"E	
DW04	13	14	15	18.00	12°28'28.57"N	78°21'49.57"E	
DW05	12	13	14	21.00	12°28'56.65"N	78°22'10.77"E	
DW06	14	15	16	17.00	12°29'5.04"N	78°21'46.23"E	
DW07	13	14	15	19.00	12°29'24.89"N	78°21'56.38"E	
DW08	12	13	14	18.00	12°28'4.18"N	78°22'10.86"E	
DW09	11	12	13	20.00	12°28'0.68"N	78°21'14.67"E	

Source: Onsite monitoring data

Station	Depth t	o Static Pote	entiometric Su	urface		
ID		BGL	<i>μ</i> (m)		Latitude	Longitude
ID.	Mar-2023	Apr-2023	May- 2023	Average		
BW01	57	58	60	58.00	12°28'49.18"N	78°22'3.63"E
BW02	58	60	61	59.00	12°28'23.99"N	78°22'12.07"E
BW03	59	60	61	60.00	12°27'58.57"N	78°21'51.96"E
BW04	58	59	60	59.00	12°27'52.78"N	78°21'20.19"E
BW05	56	59	61	58.00	12°28'36.29"N	78°21'5.43"E
BW06	56	57	59	57.00	12°29'8.57"N	78°21'9.02"E
BW07	57	59	61	59.00	12°29'25.81"N	78°22'16.41"E
BW08	59	60	61	60.00	12°28'47.04"N	78°22'31.94"E
BW09	56	57	58	57.00	12°28'26.94"N	78°21'35.36"E

Table 3.10 Pre-Monsoon Water Level of Bore Wells within 2 km Radius

Source: Onsite monitoring data

 Table 3.11 Post-Monsoon Water Level of Bore Wells within 2 km Radius

Station	Depth	to Static Pote	entiometric Su	ırface		
ID		BGI	L(m)		Latitude	Longitude
ID.	Oct-2023	Nov-2023	Dec-2023	Average		
BW01	47	49	50	48	12°28'49.18"N	78°22'3.63"E
BW02	48	50	51	49	12°28'23.99"N	78°22'12.07"E
BW03	50	51	53	51	12°27'58.57"N	78°21'51.96"E
BW04	52	53	54	53	12°27'52.78"N	78°21'20.19"E
BW05	51	52	53	52	12°28'36.29"N	78°21'5.43"E
BW06	49	51	52	51	12°29'8.57"N	78°21'9.02"E
BW07	48	49	51	49	12°29'25.81"N	78°22'16.41"E
BW08	50	51	51	50	12°28'47.04"N	78°22'31.94"E
BW09	45	47	48	47	12°28'26.94"N	78°21'35.36"E

Source: Onsite monitoring data

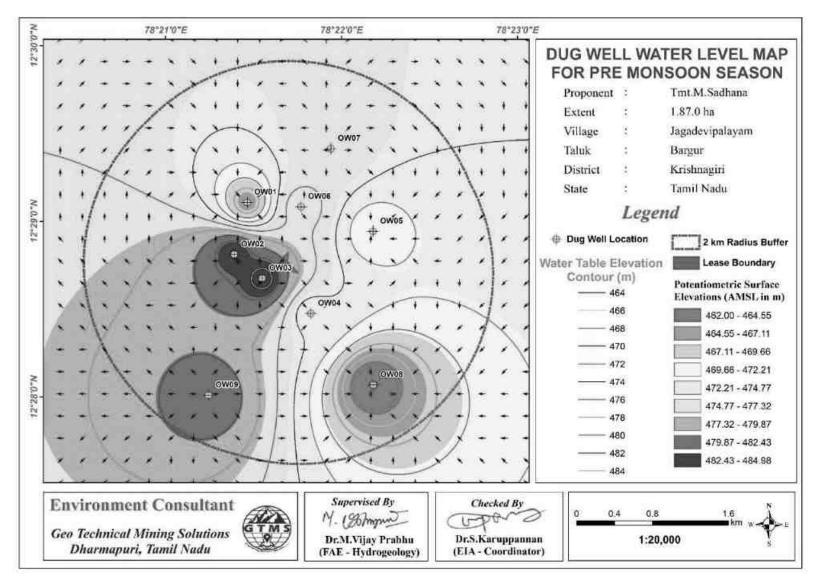


Figure 3.8 Open well Static Groundwater Elevation Map Showing Direction of Groundwater Flow during Pre-Monsoon Season

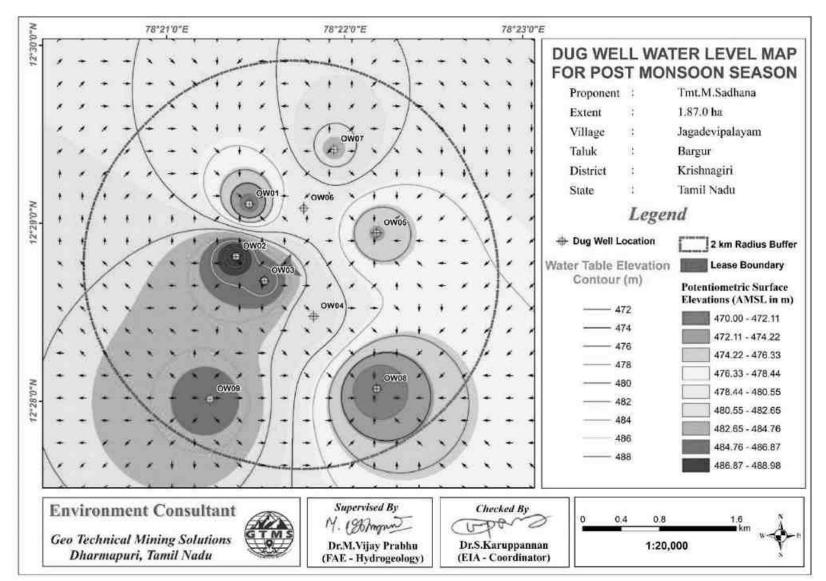


Figure 3.9 Open well Static Groundwater Elevation Map Showing Direction of Groundwater Flow during Post-Monsoon Season

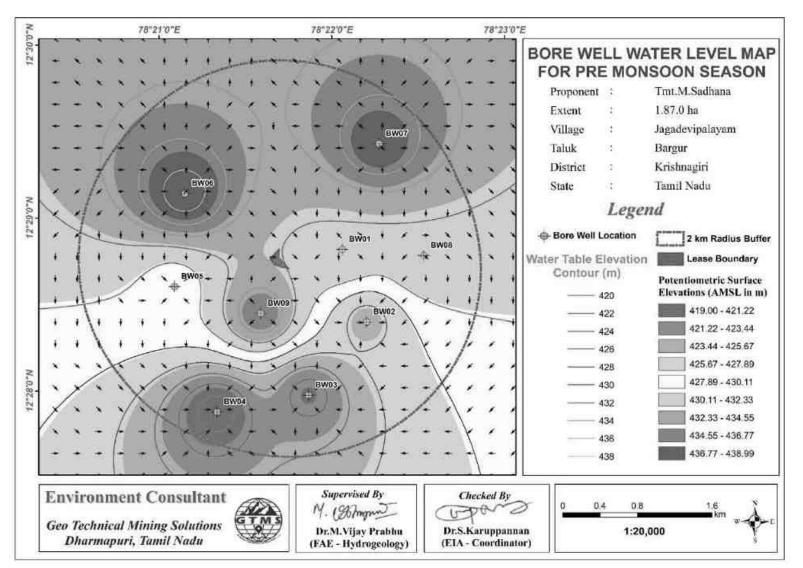


Figure 3.10 Borewell Static Groundwater Elevation Map Showing Direction of Groundwater Flow during Pre-Monsoon Season

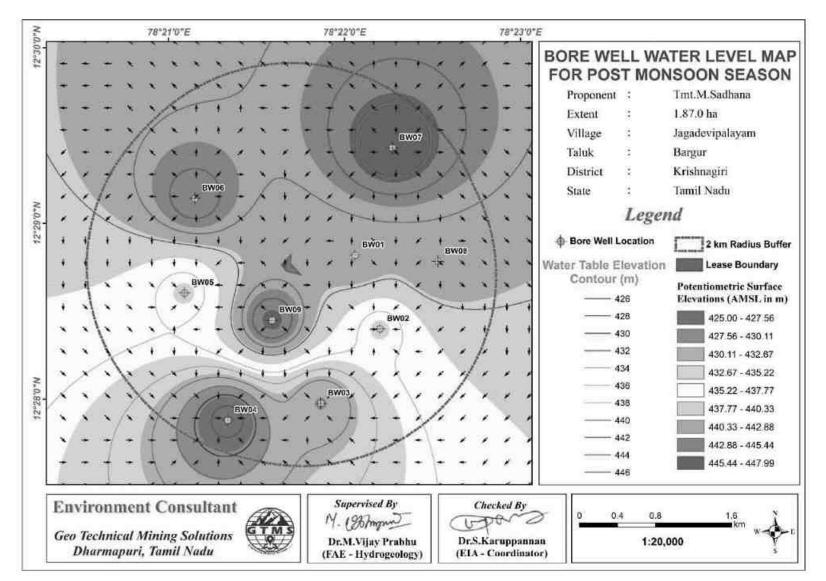


Figure 3.11 Borewell Static Groundwater Elevation Map Showing Direction of Groundwater Flow during Post-Monsoon Season

3.2.3.2 Electrical Resistivity Investigation

Electrical resistivity investigation is especially useful in the areas where there are no adequate exploratory well data about the aquifer conditions. The present study makes use of vertical electric sounding (VES) to delineate earth's subsurface layers. The electrical resistivity investigation uses four electrodes set up where current is sent through outer electrodes into the ground and the inner electrodes measure the potential difference.

Result

The Geophysical VES data obtained from the project site have been shown in Table 3.12. The field data obtained from a detailed geophysical investigation were plotted using excel spreadsheet for interpretation. The plot for the purpose of interpretation has been shown in Figure 3.10.

Location Coordinates - 12°28'43.23"N 78°21'42.42"E									
S. No.	AB/2	MN/2	Geometrical	Resistance in	Apparent				
5. INU.	(m)	(m)	Factor (G)	Ω	Resistivity in Ω m				
1	5	2	16.5	8.016	132.26				
2	10	2	75.43	2.578	194.48				
3	15	5	62.86	4.699	295.38				
4	20	5	117.86	3.345	394.22				
5	25	5	188.58	2.683	505.96				
6	25	10	82.5	6.061	500.05				
7	30	10	125.72	4.288	539.12				
8	35	10	176.79	4.117	727.76				
9	40	10	235.73	3.722	877.48				
10	45	10	302.51	3.583	1083.91				
11	50	20	165.01	7.270	1199.65				
12	60	20	251.44	3.167	796.42				
13	70	20	353.59	3.535	1249.9				
14	80	20	471.45	2.739	1291.12				
15	90	20	605.03	2.573	1556.68				
16	100	20	754.32	2.380	1795.32				

Table 3.12 Vertical Electrical Sounding Data

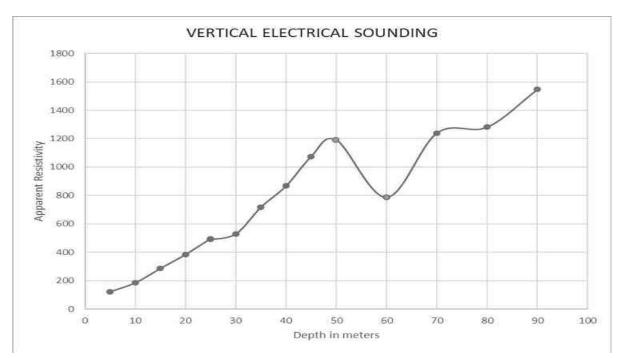


Figure 3.12 Graph Showing Occurrence of Water Bearing Fracture Zones at the Depth of 60 m Below Ground Level in the Proposed Project Area

The rock formation of low resistivity values indicates occurrence of water at the depth of about 60 m below ground level. The maximum depth proposed for the proposed project is 30m (15m AGL + 15m BGL). Therefore, the mining operation will not affect the aquifer throughout the entire mine life period.

3.3 AIR ENVIRONMENT

The baseline studies on air environment include identification of specific air pollutants and their existing levels in ambient air. The sources of air pollution in the region are mostly due to vehicular traffic, dust arising from unpaved village road and domestic & agricultural activities.

3.3.1 Meteorology

3.3.1.1 Climatic Variables

A temporary meteorological station was installed at the project sites by covering cluster quarries. The station was installed at a height of 3 m above the ground level as there are no obstructions facilitating flow of wind, wind speed, wind direction, humidity and temperature. Meteorological data obtained from the onsite monitoring station are provided in Table 3.13.

According to the onsite data, the temperature in October, 2023 varied from 15.33 to 30.28° C with the average of 23.83° C; in November, 2023 from 12.49 to 29.24° C with the average of 22.0° C; and in December, 2023 from 14.02 to 27.78° C with the average of 21.06° C.

In October, 2023, relative humidity ranged from 40.81 to 100 % with the average of 81.67%; in November, 2023, from 49.19 to 100 % with the average of 88.20 %; and in December,2023, from 42.94 to 100 % with the average of 85.88%. The wind speed in October, 2023 varied from 0.52 to 7.68 m/s with the average of 2.56 m/s; in November, 2023 from 0.65 to 6.40 m/s with the average of 2.68 m/s; and in December, 2023 from 0.15 to 8.42 m/s with the average of 3.39 m/s. In October,2023, wind direction varied from 1.07 to 359.60 with the average of 125.55°; in November, 2023, from 0.22 to 359.81° with the average of 90.53°; and in December, 2023, from 0.76 to 357.83° with the average of 89.92°. In October,2023, surface pressure varied from 93.58 to 94.47kPa with the average of 94.08 kPa; in November, 2023, from 93.66 to 94.52kPa with the average of 94.09 kPa; and in December, 2023, from 92.96 to 94.80 kPa with the average of 94.05 kPa

S. No.	Parameters	Oct, 2023	Nov,2023	Dec,2023	
		Min	15.33	12.49	14.02
1	Temperature (⁰ C)	Max	30.28	29.24	27.78
		Avg	23.83	22.00	21.06
		Min	40.81	49.19	42.94
2	Relative Humidity (%)	Max	100.00	100.00	100.00
		Avg	81.67	86.63	85.88
		Min	0.52	0.65	0.15
3	Wind Speed (m/s)	Max	7.68	6.40	8.42
		Avg	2.56	2.68	3.39
	Wind Direction	Min	1.07	0.22	0.76
4	(degree)	Max	359.60	359.81	357.83
	(degree)	Avg	125.55	90.53	89.92
		Min	93.58	93.66	92.96
5	Surface Pressure(kPa)	Max	94.47	94.52	94.80
		Avg	94.08	94.09	94.05

Table 3.13 Onsite Meteorological Data

Source: On-site monitoring/sampling by Excellence Laboratory (P) Limited in association with GTMS

Rainfall

Rainfall data for the study area were collected for the period of 1981-2021(<u>POWER</u>] <u>Data Access Viewer (nasa.gov)</u>. Long term monthly average rainfall was estimated from the data of 1981-2022 and compared with the monthly rainfall for the year 2022, shown in Figure 3.13. The Figure 3.13 shows that monthly rainfall in 2022 is generally high in the months of May, August, September and October, when compared to the long term monthly average rainfall.

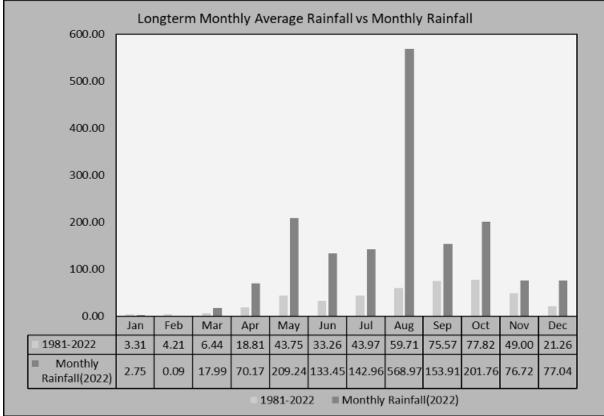


Figure 3.13 Long-term monthly average rainfall vs monthly rainfall

3.3.1.2 Wind Pattern

Wind pattern will largely influence the dispersion pattern of air pollutants and noise from the proposed project site. Analysis of wind pattern requires hourly site-specific data of wind speed and direction. Two types of wind rose were generated: historical seasonal wind rose for the period of October through December of the years from 2018 to 2021 and the seasonal wind rose for the study period of October through December 2022. The wind rose diagrams thus produced are shown in Figures 3.14-3.14a. Figure 3.15 reveals that:

- The measured average wind velocity during the study period is 2.88m/s.
- Predominant wind was dominant in the directions ranging from East to West.


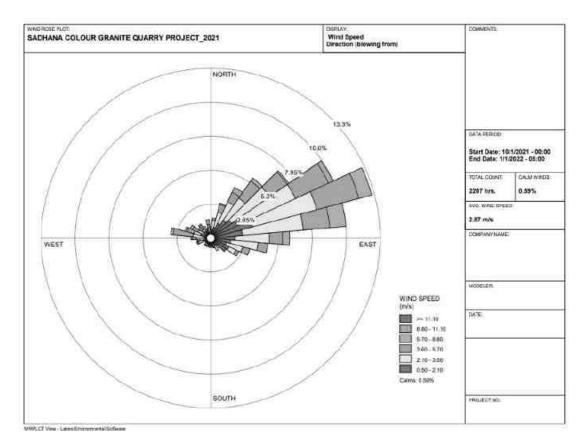


Figure 3.14 Windrose Diagram for 2019 and 2020 (October to December)



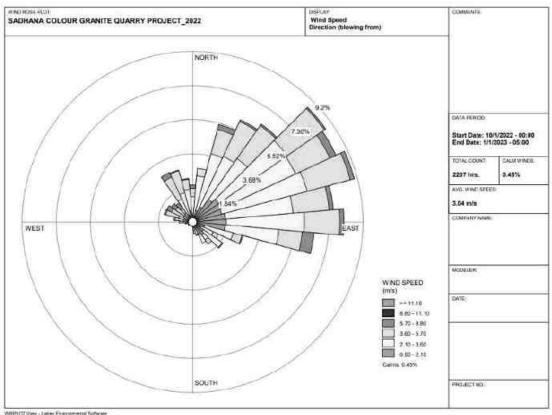


Figure 3.14(a) Windrose Diagram for 2020 and 2021 (October to December)

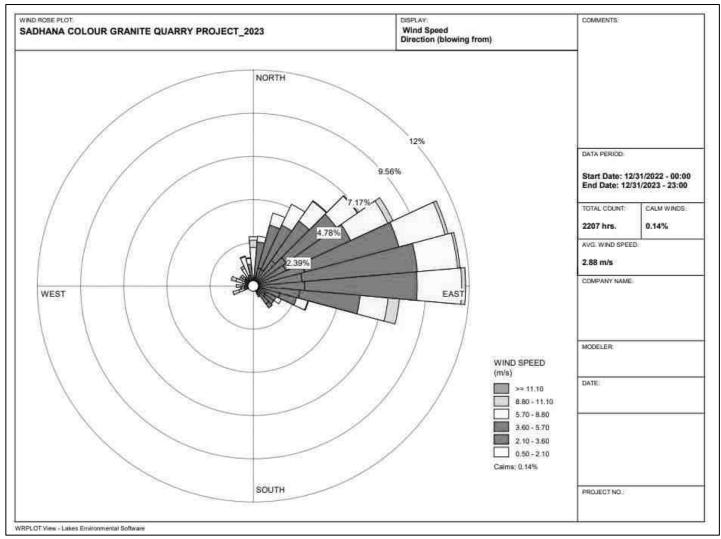


Figure 3.15 Onsite Windrose Diagram

3.3.2 Ambient Air Quality Study

The baseline ambient air quality is studied through a scientifically designed ambient air quality monitoring network considering the followings:

- Meteorological condition on synoptic scale
- Topography of the study area
- Representatives of regional background air quality for obtaining baseline status
- Location of residential areas representing different activities
- ✤ Accessibility and power availability

Parameter	Method	Instrument		
	Gravimetric method	Fine Particulate Sampler		
PM _{2.5}	Beta attenuation	Make – Thermo Environmental Instruments – TEI		
	method	121		
	Gravimetric method	Respirable Dust Sampler		
PM ₁₀	Beta attenuation	Make -Thermo Environmental Instruments - TEI		
	method	108		
	IS-5182 Part II			
SO_2	(Improved West &	Respirable Dust Sampler with gaseous attachment		
	Gaeke method)			
NOx	IS-5182 Part II			
	(Jacob & Hoch heiser	Respirable Dust Sampler with gaseous attachment		
	modified method)			
Free Silica	NIOSH – 7601	Visible Spectrophotometry		

Table 3.14 Methodology and Instrument Used for AAQ Analysis

Source: Sampling Methodology based on Excellence Laboratory (P) Limited & CPCB Notification

	Pollutant		Concentration in ambient air		
S. No.		Time Weighted	Industrial, Residential,	Ecologically Sensitive area	
5. 110.		Average	Rural & other	(Notified by	
		_	areas	Central Govt.)	
1	$SO_2 (\mu g/m^3)$	Annual Avg.*	50.0	20.0	
		24 hours**	80.0	80.0	
2	$NO_2 (\mu g/m^3)$	Annual Avg.	40.0	30.0	
		24 hours	80.0	80.0	
3	$PM_{10} (\mu g/m^3)$	Annual Avg.	60.0	60.0	
		24 hours	10°.0	10°.0	
4	PM _{2.5} (µg/m3)	Annual Avg.	40.0	40.0	
		24 hours	60.0	60.0	

Table 3.15 National Ambient Air Quality Standards

Source: NAAQS CPCB Notification No. B-29016/20/90/PCI-I Dated: 18th Nov 2009

Methodology

Ambient air quality monitoring was carried out with a frequency of two samples per week at Six (6) locations, adopting a continuous 24 hourly (3 shift of 8-hour) schedule for the period October-December, 2023 as per the CPCB, MoEF guidelines and notifications.

It was ensured that the equipment was placed preferably at a height of at least 3 ± 0.5 m above the ground level at each monitoring station for negating the effects of wind-blown ground dust. The equipment was placed at space free from trees and vegetation which otherwise act as a sink of pollutants resulting in lower levels in monitoring results. The baseline data of ambient air were generated for PM₁₀, PM_{2.5}, sulphur dioxide (SO₂) and nitrogen dioxide (NO_X). The sampling locations are shown in Figure 3.16 and average concentrations of air pollutants are summarized in Tables 3.16.

S. No	Location Code	Monitoring Locations	Distance (km)	Direction	Coordinates	
					Lat	Long
1	AAQ1	Core			12°28'47.86"N	78°21'41.71"E
2	AAQ2	Kondappanayakempalli	1.08	N	12°29'24.55"N	78°21'37.59"E
3	AAQ3	Jagadevi	2.70	SW	12°28'5.55"N	78°20'19.27"E
4	AAQ4	Jagadevi	4.46	NW	12°29'16.08"N	78°19'13.86"E
5	AAQ5	Billakottai	3.71	SSW	12°26'42.99"N	78°21'29.60"E
6	AAQ6	Sakilinatham	3.72	NE	12°29'49.26"N	78°23'29.08"E

Table 3.16 Ambient Air Quality (AAQ) Monitoring Locations

Source: On-site monitoring/sampling by Excellence Laboratory (P) Limited in association with GTMS

Results

As per the monitoring data, $PM_{2.5}$ ranges from 15.5 µg/m³ to 21.5 µg/m³; PM_{10} from 35.7 µg/m³ to 43.5µg/m³; SO_2 from 11.9 µg/m³ to 16.2 µg/m³; NO_2 from 15.9 µg/m³ to 22.3 g/m³. The concentration levels of the pollutants fall within the acceptable limits of NAAQS prescribed by CPCB.




Figure 3.16 Ambient Air Quality Monitoring Station Locations around 5 km Radius from the Proposed Project Site

		PM2.5			PM10				
Station ID	Max	Min	Mean	98 th Percentile	Max	Min	Mean	98 th Percentile	
AAQ1	20.0	14.1	17.2	19.8	44.2	33.2	38.5	44.1	
AAQ2	17.8	11.9	15.0	17.6	42.8	33.6	39.1	42.8	
AAQ3	23.1	17.5	19.8	21.5	43.8	38.6	41.3	43.8	
AAQ4	23.2	18.9	21.3	23.0	44.7	39.4	41.8	44.6	
AAQ5	23.4	16.6	20.3	23.4	47.4	39.6	42.5	46.6	
AAQ6	21.6	14.2	17.4	21.5	37.9	29.7	34.1	37.9	
SO ₂						NO ₂			
AAQ1	14.5	8.6	11.7	14.3	20.1	14.2	17.3	19.9	
AAQ2	13.8	9.4	11.0	13.4	21.3	14.7	17.0	20.8	
AAQ3	19.4	15.0	16.9	18.1	24.5	20.1	22.0	24.3	
AAQ4	18.5	15.4	17.0	18.5	24.3	17.8	21.3	24.0	
AAQ5	19.0	15.9	17.5	19.0	24.2	17.1	20.3	24.2	
AAQ6	12.2	7.3	9.4	11.8	19.4	11.6	15.8	19.3	

Table 3.17 Summary of AAQ Result

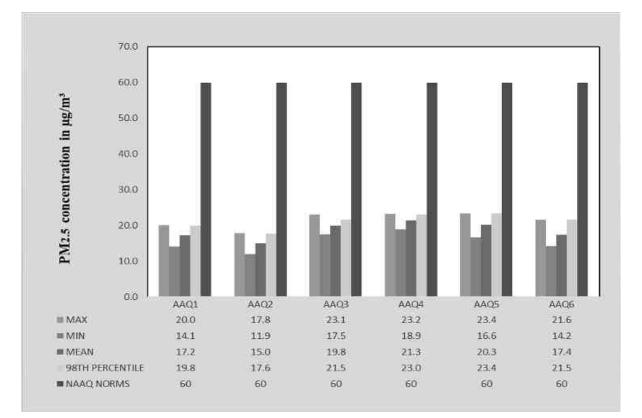


Figure 3.17 Bar Chart Showing Maximum, Minimum, and Average Concentrations of PM_{2.5} Measured from 6 Air Quality Monitoring Stations within 5 km Radius

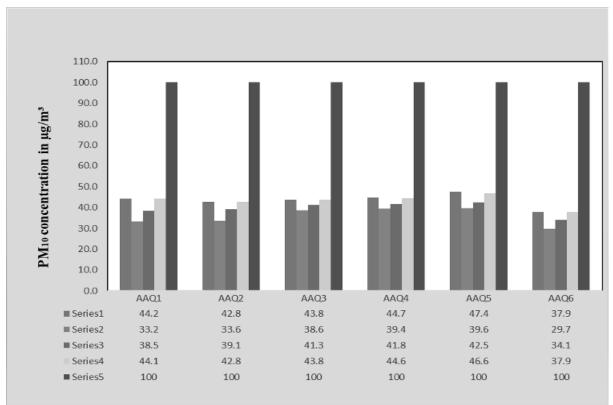


Figure 3.18 Bar Chart Showing Maximum, Minimum, and Average Concentrations of PM₁₀ Measured from 6 Air Quality Monitoring Stations within 5 km Radius

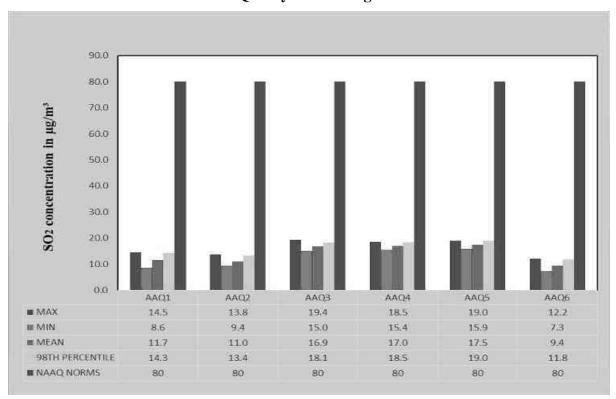


Figure 3.19 Bar Chart Showing Maximum, Minimum, and Average Concentrations of SO₂ Measured from 6 Air Quality Monitoring Stations within 5 km Radius

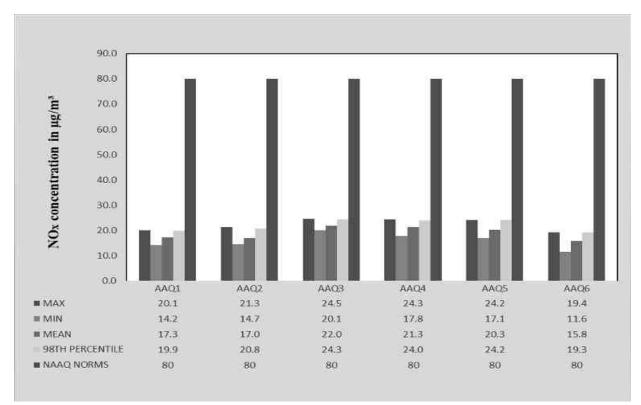


Figure 3. 20 Bar Chart Showing Maximum, Minimum, And Average Concentrations of NOx Measured from 6 Air Quality Monitoring Stations within 5 km Radius

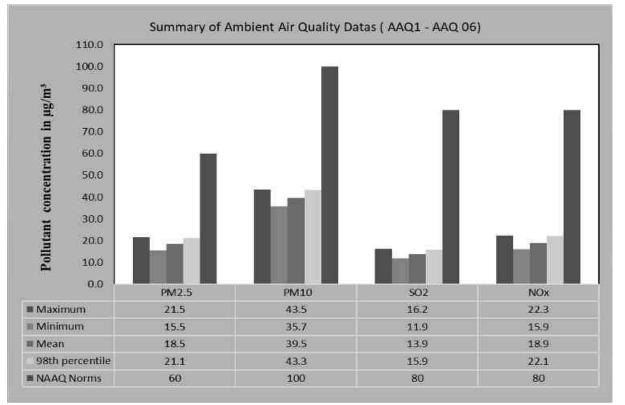


Figure 3.21 Bar Chart Showing Maximum, Minimum, and Average Concentrations of Pollutants in the Atmosphere within 5 km Radius

3.4 NOISE ENVIRONMENT

The vehicular movement on road and mining activities is the major sources of noise in the study area. The main objective of noise monitoring in the study area is to establish the baseline noise level, which will in turn be used to assess the impact of the total noise expected to be generated during the project operations around the project site. In order to assess the ambient noise levels within the study area, noise monitoring was carried out at six (6) locations covering commercial, residential, rural areas within the radius of 5 km. Details of noise monitoring locations are provided in Table 3.18 and spatial occurrence of the locations are shown in Figure 3.24.

S.	Location	Monitoring	Distance	Direction	Coord	inates
No	Code	Locations	in km		Lat	Long
1	N1	Core			12°28'49.12"N	78°21'41.94"E
2	N2	Bagimanoor	0.42	N	12°28'59.10"N	78°21'32.05"E
3	N3	Jagadevi	2.70	SW	12°28'6.44"N	78°20'20.15"E
4	N4	Jagadevi	4.46	NW	12°29'13.02"N	78°19'12.19"E
5	N5	Billakottai	3.71	SSW	12°26'39.66"N	78°21'26.82"E
6	N6	Sakilnatham	3.72	NE	12°29'46.12"N	78°23'31.06"E

Table 3.18 Noise Monitoring Locations

Source: On-site monitoring/sampling by Excellence Laboratory (P) Limited in association with GTMS

 Table 3.19 Ambient Noise Quality Result

Station ID	Location	Environmen tal setting	Average day noise level(dB(A))	Average night noise level (dB(A))	Day time (6.00 AM – 10.00 PM)	Night time (10.00 PM – 6.00 AM)	
					Standard (Leqin dB(A))		
N1	Core	Industrial area	37.3	35.8	75	70	
N2	Bagimanoor		43.2	39.9	55	45	
N3	Jagadevi	Desidential	45.6	42.2	55	45	
N4	Jagadevi	Residential	45.8	43.3	55	45	
N5	Billakottai	area	45.4	41.4	55	45	
N6	Sakilnatham		39.5	35.9	55	45	

Source: On-site monitoring/sampling by Excellence Laboratory (P) Limited in association with GTMS

The Table 3.19 shows that noise level in core zone was 37.3dB (A) Leq during day time and 35.8 dB (A) Leq during night time. Noise levels recorded in buffer zone during day time varied from 39.5 to 45.8 dB (A) Leq and during night time from 35.9 to 43.3 dB (A) Leq. Thus, the noise level for industrial and residential area meets the requirements of CPCB. The results are also depicted below in Figures 3.22 and 3.23.

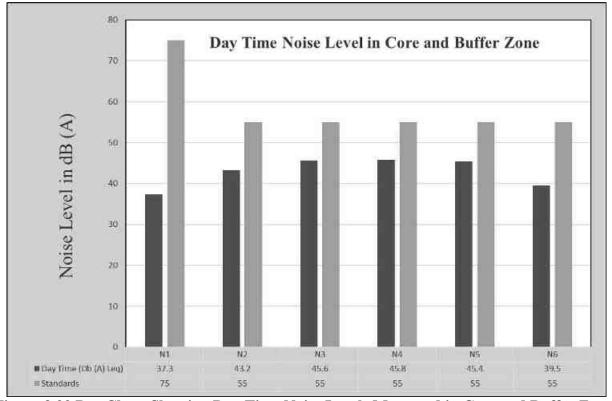


Figure 3.22 Bar Chart Showing Day Time Noise Levels Measured in Core and Buffer Zones

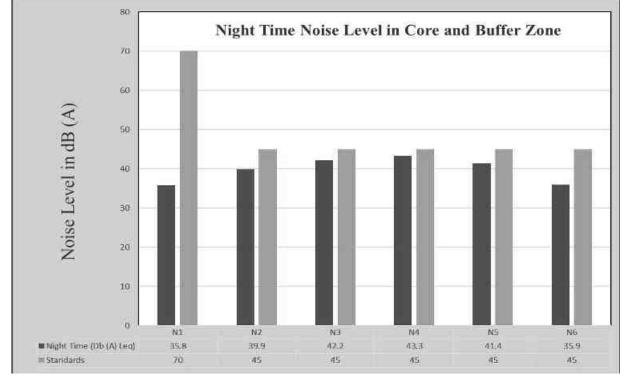


Figure 3.23 Bar Chart Showing Night Time Noise Levels Measured in Core and Buffer Zones




Figure 3.24 Noise Level Monitoring Station Locations around 5 km Radius from the Proposed Project Site

3.5 BIOLOGICAL ENVIRONMENT

An ecological survey was conducted to collect the baseline data regarding flora and fauna in the study area of 10 km radius. Data were also collected from different sources, i.e., government departments such as District Forest Office, Government of Tamil Nadu. On the basis of onsite observations as well as forest department records the checklist of flora and fauna was prepared.

Methodology

Sampling locations were selected with reference to topography, land use, vegetation pattern, etc. In this study, quadrats of 25 m \times 25 m were laid down to assess trees and quadrats of 10 m \times 10 m were laid down for shrubs, as shown in Figure 3.25.



Figure 3.25 Quadrates Sampling Methods of Flora

Phyto-Sociological Studies

Phyto sociological parameters, such as *Density, Frequency, Abundance and Importance Value Index* of individual species were determined in randomly placed quadrat of different sizes in the study area, as shown in Table 3.20. Relative frequency, and relative density were calculated and the sum of these three represented Importance Value Index (IVI) for various species. For shrubs, herbs and grasses, *Density, Frequency, Relative Density & Relative Frequency were found*. Sample plots were selected in such a way to get maximum representation of different types of vegetation and plots were laid out in different part of the study area of 10 km radius. Analysis of the vegetation will help in determining the relative importance of each species in the study area and to reveal if any economically valuable species is threatened in the process.

Table 3.20 Calculation of Density, Frequency (%), Dominance, Relative Density, RelativeFrequency, Relative Dominance & Important Value Index

Parameters	Formula
Density	Total No. of individuals of species/ Total No. of Quadrats used in
	sampling
Frequency (%)	(Total No. of Quadrats in which species occur/ Total No. of Quadrats
	studied)100
Abundance	Total No. of individuals of species/ No. of Quadrats in which they occur
Relative Density	(Total No. of individuals of species/Sum of all individuals of all species)
	* 100
Relative	(Total No. of Quadrats in which species occur/ Total No. of Quadrats
Frequency	occupied by all species) * 100
Important Value	Relative Density + Relative Frequency
Index	
Channen Winnen	L. J

Shannon – Wiener Index, Evenness and Richness

Biodiversity index is a quantitative measure that reflects how many different types of species, there are in a dataset, and simultaneously takes into account how evenly the basic entities (such as individuals) are distributed among those types of species. The value of biodiversity index increases both when the number of types increases and when evenness increases. For a given number of type of species, the value of a biodiversity index is maximized when all type of species is equally abundant. The corresponding formulas are given in Table 3.21.

Table 3.21 Calculation of Species Diversity by Shannon – Wiener Index, Evenness and
Richness

Description	Formula
Species diversity –	$\mathbf{H} = \sum [(\mathbf{p}_i)^* \mathbf{I} \mathbf{n}(\mathbf{p}_i)]$
Shannon – Wien	Where p _i : Proportion of total sample represented by species
Index	i: number of individuals of species i/ total number
	samples
Evenness	H/H max
	$H_{max} = ln(s) = maximum diversity possible$
	S=No. of species
Species Richness by	$RI = S-1/\ln N$
Margalef	Where $S = Total$ Number of species in the community
	N = Total Number of individuals of all species in the
	Community

3.5.1 Flora

Flora study was conducted using the above said methodology to inventory the existing terrestrial plants in both core and buffer zones. Details of plants have been described in the succeeding sections. Photographs showing various species are provided in Figure 3.28.

Flora in mine lease area (core zone)

The mine lease area contains total of 17 species belonging to 12 families have been recorded from the mine lease area. 2 trees 6 shrubs, 9 herbs were identified. It is a grassy land. There are no endangered species in mine lease area. Details of vegetation with scientific name indicated in Table 3.22.

S.no	Local name	Scientific name	Family name	No of plants				
		Tree						
1	Wetpalai maram	Wrightia tinctoria	Fabaceae	2				
2	Unjai maram	Albizia amara	Apocynaceae	3				
	Shrubs							
1	Avaram chadi	Senna auriculata	Fabaceae	4				
2	Earuku	Calotropis gigantea	Apocynaceae	6				
3	communist pacha	Chromolaena odorata	Asteraceae	12				
4	Unnichadi	Lantana camara	Verbenaceae	8				
5	Thuthi	Abutilon indicum	Meliaceae	7				
6	Sithapalam	Annona squamosa	Annonaceae	1				
		Herbs /Climber						
1	Perandai	Cissus quadrangularis	Vitaceae	2				
2	Thathapondu	Tridax procumbens	Asteraceae	12				
3	Kolunji chadi	Tephrosia purpurea	Fabaceae	11				
4	Nayuruvi	Achyranthes aspera	Amaranthaceae	7				
5	Nearunji mull	Tribulus zeyheri Sond	Zygophyllaceae	10				
6	Pill	Cenchrus ciliaris	Poaceae	12				
7	Pulapoo	Aerva lanata	Amaranthaceae	5				
8	American mint	Hyptis suaveolens	Lamiaceae	9				
9	Tumbai	Leucas aspera	Lamiaceae	14				

Table 3.22 Flora in mine lease area

Flora within 300 m radius buffer zone

From buffer zone it is containing a total of 38 species belonging to 26 families have been recorded from the buffer zone. 10 Trees, 7 Shrubs and 21 Herbs and Climbers were identified. Details of flora with the scientific name details and of diversity species Richness index were mentioned in Table 3.23-3.25 and Figure 3.26. There is no threat to the Flora species in 300 m radius.

Flora within 10 km radius buffer zone

Similar type of environment also in buffer area but with more flora diversity compare than core zone area. It contains a total of species belonging to 39 families have been recorded from the buffer zone. The floral (80) varieties among them 31 Trees, 11 Shrubs, Herbs and Climbers, Creeper, Grass & Cactus, 38 were identified. Details of flora with the scientific name details of diversity species rich ness index were mentioned in Table 3.26-3.28 and Figure 3.27.

S. No	Local Name	Scientific name	Family name	Total No. of species	Total of Quadrants with species	Total No. of Quadrants	Density	Frequency (%)	Abundance	Relative Density	Relative Frequency	IVI	IUCN Conservation Status
]	ree			-	n			n	n	
1	Velikathan maram	Prosopis juliflora	Fabaceae	7	6	8	0.9	75.0	1.2	10.6	10.7	21.3	Not Listed
2	Pongam oiltree	Pongamia pin nata	Fabaceae	6	5	8	0.8	62.5	1.2	9.1	8.9	18.0	Not Listed
3	Panai maram	Borassus flabellifer	Arecaceae	8	7	8	1.0	87.5	1.1	12.1	12.5	24.6	Not Listed
4	Nochi	Vitex negundo	Lamiaceae	6	5	8	0.8	62.5	1.2	9.1	8.9	18.0	Not Listed
5	Nuna maram	Morinda citrifolia	Rubiaceae	5	4	8	0.6	50.0	1.3	7.6	7.1	14.7	Not Listed
6	Vembu	Azadirachtaindica	Meliaceae	7	6	8	0.9	75.0	1.2	10.6	10.7	21.3	Not Listed
7	Manga maram	Mangifera indica	Anacardiaceae	8	7	8	1.0	87.5	1.1	12.1	12.5	24.6	Not Listed
8	Thennai maram	Cocos nucifera	Arecaceae	5	4	8	0.6	50.0	1.3	7.6	7.1	14.7	Not Listed
9	Wetpalai maram	Wrightia tinctoria	Apocynaceae	6	5	8	0.8	62.5	1.2	9.1	8.9	18.0	Not Listed
10	Unjai maram	Albizia amara	Fabaceae	8	7	8	1.0	87.5	1.1	12.1	12.5	24.6	Not Listed
				rubs			-	n			n	n	
1	Unichedi	Lantana camara	Verbenaceae	7	6	8	0.9	75.0	1.2	14.9	15.0	29.9	Not Listed
2	Sundaika	Solanum torvum	Solanaceae	8	7	8	1.0	87.5	1.1	17.0	17.5	34.5	Not Listed
3	Erukku	Calotropis gigantea	apocynaceae	6	5	8	0.8	62.5	1.2	12.8	12.5	25.3	Not Listed
4	Avarai	Senna auriculata	Fabaceae	7	6	8	0.9	75.0	1.2	14.9	15.0	29.9	Not Listed
5	Sappathikalli	Cereus pterogonus	Cactus	8	7	8	1.0	87.5	1.1	17.0	17.5	34.5	Not Listed
6	Kattamanaku	Jatropha gossypiifolia L	Euphorbiaceae	5	4	8	0.6	50.0	1.3	10.6	10.0	20.6	Not Listed

Table 3.23 Flora in 300-meter radius

7	Karunochi	Vitex negundo	Lamiaceae	6	5	8	0.8	62.5	1.2	12.8	12.5	25.3	Not Listed
		<u> </u>	Herbs, Clin	nbers &	Grass		•						
1	Thumbai	Leucas aspera	Lamiaceae	7	6	8	0.9	75.0	1.2	5.0	5.0	10.0	Not Listed
2	Kantang kathrikai	Solanum virginianum	Solanaceae	6	5	8	0.8	62.5	1.2	4.3	4.2	8.5	Not Listed
3	Arugampul	Cynodon dactylon	Poaceae	8	7	8	1.0	87.5	1.1	5.7	5.9	11.6	Not Listed
4	Poolai poondu	Aerva lanata	Amaranthaceae	7	6	8	0.9	75.0	1.2	5.0	5.0	10.0	Not Listed
5	Korai	Cyperus rotundus	Cyperaceae	5	4	8	0.6	50.0	1.3	3.6	3.4	6.9	Not Listed
6	Nerunji	Tribulus terrestris	Zygophyllales	8	7	8	1.0	87.5	1.1	5.7	5.9	11.6	Not Listed
7	Nayuruvi	Achyranthes aspera	Amaranthaceae	7	6	8	0.9	75.0	1.2	5.0	5.0	10.0	Not Listed
8	Thottalchinungi	Mimosa pudica	Mimosaceae	6	5	8	0.8	62.5	1.2	4.3	4.2	8.5	Not Listed
9	Anachundaikai	Solanum violaceum Ortega	Solanaceae	5	4	8	0.6	50.0	1.3	3.6	3.4	6.9	Not Listed
10	Kombumul	Acanthospermum hispidum	Asteraceae	6	5	8	0.8	62.5	1.2	4.3	4.2	8.5	Not Listed
11	Ponnangani	Alternanthera pungens	Amaranthaceae	7	6	8	0.9	75.0	1.2	5.0	5.0	10.0	Not Listed
12	wild thulasi	Hyptis suaveolens (L.)	Lamiaceae	8	7	8	1.0	87.5	1.1	5.7	5.9	11.6	Not Listed
13	Gopuram Tangi	Andrographis echioides	Acanthaceae	7	6	8	0.9	75.0	1.2	5.0	5.0	10.0	Not Listed
14	Amman Paccharisi	Euphorbia hirta	Euphorbiaceae	6	5	8	0.8	62.5	1.2	4.3	4.2	8.5	Not Listed
15	Paca poondu	Pavonia gallaensis	Malvaceae	5	4	8	0.6	50.0	1.3	3.6	3.4	6.9	Not Listed
16	Perandai	Cissus quadrangularis	Vitaceae	8	7	8	1.0	87.5	1.1	5.7	5.9	11.6	Not Listed
17	Vishnukrandai	Evolvulus alsinoides	Convolvulaceae	7	6	8	0.9	75.0	1.2	5.0	5.0	10.0	Not Listed
18	Musumusukkai	Mukia maderaspatana	Cucurbitaceae	6	5	8	0.8	62.5	1.2	4.3	4.2	8.5	Not Listed
19	Sirupunaikkali	Passiflora foetida	Passifloraceae	7	6	8	0.9	75.0	1.2	5.0	5.0	10.0	Not Listed
20	Nagathali	Opuntia dillenii	Cactaceae	8	7	8	1.0	87.5	1.1	5.7	5.9	11.6	Not Listed
21	Agave	Agave sisalana	Asparagaceae	6	5	8	0.8	62.5	1.2	4.3	4.2	8.5	Not Listed

S. No	Common name	Scientific name	No. of	Pi	In (Pi)	Pi x in	
			Species			(Pi)	
Tree							
1	Velikathan maram	Prosopis juliflora	7	0.11	-2.24	-0.24	
2	Pongam oiltree	Pongamia pin nata	6	0.09	-2.40	-0.22	
3	Panai maram	Borassus flabellifer	8	0.12	-2.11	-0.26	
4	Nochi	Vitex negundo	6	0.09	-2.40	-0.22	
5	Nuna maram	Morinda citrifolia	5	0.08	-2.58	-0.20	
6	Vembu	Azadirachtaindica	7	0.11	-2.24	-0.24	
7	Manga maram	Mangifera indica	8	0.12	-2.11	-0.26	
8	Thennai maram	Cocos nucifera	5	0.08	-2.58	-0.20	
9	Wetpalai maram	Wrightia tinctoria	6	0.09	-2.40	-0.22	
10	Unjai maram	Albizia amara	8	0.12	-2.11	-0.26	
		H (Shannon Diversity Inde	x) =2.29		I		
		Shrubs					
1	Unichedi	Lantana camara	7	0.15	-1.90	-0.28	
2	Sundaika	Solanum torvum	8	0.17	-1.77	-0.30	
3	Erukku	Calotropis gigantea	6	0.13	-2.06	-0.26	
4	Avarai	Senna auriculata	7	0.15	-1.90	-0.28	
5	Sappathikalli	Cereus pterogonus	8	0.17	-1.77	-0.30	
6	Kattamanaku	Jatropha gossypiifolia L	5	0.11	-2.24	-0.24	
7	Karunochi	Vitex negundo	6	0.13	-2.06	-0.26	
		H (Shannon Diversity Inde	x) =1.93		I		
		HERBS					
1	Thumbai	Leucas aspera	7	0.05	-3.00	-0.15	
2	Kantang kathrikai	Solanum virginianum	6	0.04	-3.15	-0.13	
3	Arugampul	Cynodon dactylon	8	0.06	-2.86	-0.16	
4	Poolai poondu	Aerva lanata	7	0.05	-3.00	-0.15	
5	Korai	Cyperus rotundus	5	0.04	-3.33	-0.12	
6	Nerunji	Tribulus terrestris	8	0.06	-2.86	-0.16	
7	Nayuruvi	Achyranthes aspera	7	0.05	-3.00	-0.15	
8	Thottalchinungi	Mimosa pudica	6	0.04	-3.15	-0.13	
9	Anachundaikai	Solanum violaceum Ortega	5	0.04	-3.33	-0.12	

Table 3.24 Calculation of Species Diversity in 300 m Radius

74 | P a g e

10	Kombumul	Acanthospermum hispidum	6	0.04	-3.15	-0.13	
11	Ponnangani	Alternanthera pungens	7	0.05	-3.00	-0.15	
12	wild thulasi	Hyptis suaveolens (L.)	8	0.06	-2.86	-0.16	
13	Gopuram Tangi	Andrographis echioides	7	0.05	-3.00	-0.15	
14	Amman Paccharisi	Euphorbia hirta	6	0.04	-3.15	-0.13	
15	Paca poondu	Pavonia gallaensis	5	0.04	-3.33	-0.12	
16	Perandai	Cissus quadrangularis	8	0.06	-2.86	-0.16	
17	Vishnukrandai	Evolvulus alsinoides	7	0.05	-3.00	-0.15	
18	Musumusukkai	Mukia maderaspatana	6	0.04	-3.15	-0.13	
19	Sirupunaikkali	Passiflora foetida	7	0.05	-3.00	-0.15	
20	Nagathali	Opuntia dillenii	8	0.06	-2.86	-0.16	
21	Agave	Agave sisalana	6	0.04	-3.15	-0.13	
	H (Shannon Diversity Index) =3.03						

Table 3.25 Species Richness (Index) in 300 m Radius

Details	Н	H max	Evenness	Species Richness
Tree	2.29	2.30	0.99	2.15
Shrubs	1.93	1.95	0.99	1.56
Herbs	3.03	3.04	1.00	4.05

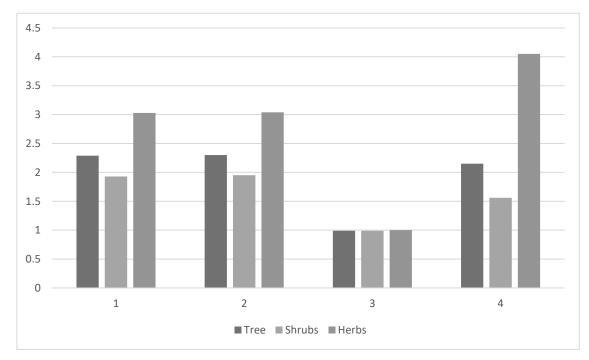


Figure. 3.26 Species Richness (Index) in 300-meter radius

IUCN Conservation Status Total of Quadrants with Total No. of Quadrants Relative Frequency Total No. of species Relative Density Scientific name Frequency (%) Family name Local Name Abundance Density species No No ΙΝ v Tree Azadirachta indica Meliaceae 10 Not Listed 1 Vembu 6 5 0.6 50.0 2.8 0.6 1.2 2.7 Pongam oiltree Pongamia pinnata Fabaceae 7 10 Not Listed 2 6 0.7 60.0 3.2 3.2 0.7 1.2 Not Listed Karuvelam Acacia nilotica Mimosaceae 10 3 8 7 0.8 70.0 1.1 3.7 3.7 0.8 Thennai maram Not Listed 4 Cocos nucifera Arecaceae 5 4 10 0.5 40.0 1.3 2.3 2.1 0.5 5 Ficus religiosa Moraceae 4 3 10 Not Listed Arasanmaram 0.4 0.4 30.0 1.3 1.8 1.6 Tamarindus indica Not Listed Puliyamaram Legumes 7 6 10 6 0.7 60.0 1.2 3.2 3.2 0.7 7 Punnai Calophyllu inophyllum Calophyllaceae 8 7 10 Not Listed 0.8 70.0 3.7 3.7 0.8 1.1 Ficus recemosa Moraceae Not Listed 8 Athi 7 10 6 0.7 3.2 0.7 60.0 1.2 3.2 Vazhaimaram Not Listed Musaceae 10 9 Musa 6 5 1.2 2.8 2.7 0.6 50.0 0.6 Terminalia chebula 5 10 Not Listed 10 Kadukka puli 4 0.5 Combretaceae 0.5 40.0 1.3 2.3 2.1 Nettilinkam Polylathia longifolia 7 10 Not Listed 6 11 Annonaceae 0.7 3.2 0.7 60.0 1.2 3.2 Bambusa bambos Perumungil Poaceae 8 7 10 Not Listed 12 0.8 3.7 70.0 3.7 0.8 1.1 Manilkara zapota 9 8 10 Not Listed 13 Sapota Sapotaceae 0.9 4.3 80.0 1.1 4.1 0.9 Eucalyptus globules Eucalyptus 5 10 Not Listed 14 Myrtaceae 6 0.6 50.0 1.2 2.8 2.7 0.6

Table 3.26 Flora in Buffer Zone

76 | Page

15	Navalmaram	Sygygium cumini	Myrtaceae	7	6	10	0.7	60.0	1.2	3.2	3.2	0.7	Not Listed
16	Ezhumuchai maram	Citrus lemon	Rutaceae	8	7	10	0.8	70.0	1.1	3.7	3.7	0.8	Not Listed
17	Alamaram	Ficus benghalensis	Moraceae	6	5	10	0.6	50.0	1.2	2.8	2.7	0.6	Not Listed
18	Panai maram	Borassus flabellifer	Arecaceae	5	4	10	0.5	40.0	1.3	2.3	2.1	0.5	Not Listed
19	Manga	Mangifera indica	Anacardiaceae	9	8	10	0.9	80.0	1.1	4.1	4.3	0.9	Not Listed
20	Thekku	Tectona grandis	Verbenaceae	7	6	10	0.7	60.0	1.2	3.2	3.2	0.7	Not Listed
21	Nelli	Emblica officinalis	Phyllanthaceae	6	5	10	0.6	50.0	1.2	2.8	2.7	0.6	Not Listed
22	Nettilinkam	Polylathia longifolia	Annonaceae	8	7	10	0.8	70.0	1.1	3.7	3.7	0.8	Not Listed
23	Vellai Karuvelam	Vachellia nilotica	Fabaceae	7	6	10	0.7	60.0	1.2	3.2	3.2	0.7	Not Listed
24	Palamaram	Artocarpus	Moraceae	6	5	10							Not Listed
24		heterophyllus		0	5	10	0.6	50.0	1.2	2.8	2.7	0.6	Not Listed
25	Vadanarayani	Delonix elata	Fabaceae	7	6	10	0.7	60.0	1.2	3.2	3.2	0.7	Not Listed
26	Marudaani	Lawsonia inermis	Lythraceae	9	8	10	0.9	80.0	1.1	4.1	4.3	0.9	Not Listed
27	Pappali maram	Carica papaya L	Caricaceae	8	7	10	0.8	70.0	1.1	3.7	3.7	0.8	Not Listed
28	Nuna maram	Morinda citrifolia	Rubiaceae	6	5	10	0.6	50.0	1.2	2.8	2.7	0.6	Not Listed
29	Коууа	Psidium guajava	Myrtaceae	10	9	10	1.0	90.0	1.1	4.6	4.8	1.0	Not Listed
30	Seethapazham	Annona reticulata	Annonaceae	9	8	10	0.9	80.0	1.1	4.1	4.3	0.9	Not Listed
31	Moonghil	Bambusa bambo	Poaceae	7	6	10	0.7	60.0	1.2	3.2	3.2	0.7	Not Listed
	·	·	Sh	rubs									
1	Avarai	Senna auriculata	Fabaceae	8	7	10	0.8	70.0	1.1	9.5	9.6	19.1	Not Listed
2	Sundaika	Solanum torvum	Solanaceae	9	8	10	0.9	80.0	1.1	10.7	11.0	21.7	Not Listed
3	Arali	Nerium indicum	Apocynaceae	7	6	10	0.7	60.0	1.2	8.3	8.2	16.6	Not Listed
4	Idlipoo	xoracoc cinea	Rubiaceae	6	5	10	0.6	50.0	1.2	7.1	6.8	14.0	Not Listed
5	Neermulli	Hydrophila auriculata	Acanthaceae	7	6	10	0.7	60.0	1.2	8.3	8.2	16.6	Not Listed
6	Icham	Phoenix pusilla	Arecaceae	8	7	10	0.8	70.0	1.1	9.5	9.6	19.1	Not Listed

7	Chaturakalli	Euphorbia antiquorum	Euphorbiaceae	9	8	10	0.9	80.0	1.1	10.7	11.0	21.7	Not Listed
8	Kattamanakku	Jatropha curcas	Euphorbiaceae	6	5	10	0.6	50.0	1.2	7.1	6.8	14.0	Not Listed
9	Thuthi	Abutilon indicum	Meliaceae	7	6	10	0.7	60.0	1.2	8.3	8.2	16.6	Not Listed
10	Chemparuthi	Hibiscu rosa-sinensis	Malvaceae	9	8	10	0.9	80.0	1.1	10.7	11.0	21.7	Not Listed
11	Erukku	Calotropis gigantea	Apocynaceae	8	7	10	0.8	70.0	1.1	9.5	9.6	19.1	Not Listed
	Herbs, Climber, Creep						ctus						
1	Thumbai	Leucas aspera	Lamiaceae	9	8	12	0.8	66.7	1.1	3.1	3.1	6.2	Not Listed
2	Parttiniyam	Parthenium	Asteraceae	7	6	12	0.6	50.0	1.2	2.4	2.4	4.8	Not Listed
3	Thoiya keerai	Digeria muricata	Amarantheceae	8	7	12	0.7	58.3	1.1	2.7	2.8	5.5	Not Listed
4	Pulliyari	Oxalis corniculata	Oxalidaceae	6	5	12	0.5	41.7	1.2	2.1	2.0	4.0	Not Listed
5	Mukuratthai	Boerhavia diffusa	Nyctaginaceae	5	4	12	0.4	33.3	1.3	1.7	1.6	3.3	Not Listed
6	Thulasi	Ocimum tenuiflorum	Lamiaceae	10	9	12	0.8	75.0	1.1	3.4	3.5	7.0	Not Listed
7	Arugampul	Cynodon dactylon	Poaceae	11	10	12	0.9	83.3	1.1	3.8	3.9	7.7	Not Listed
8	Manjal	Curcuma longa	Zingiberaceae	9	8	12	0.8	66.7	1.1	3.1	3.1	6.2	Not Listed
9	Manathakkali	Solanumnigrum	Solanaceae	7	6	12	0.6	50.0	1.2	2.4	2.4	4.8	Not Listed
10	Nai kadugu	Celome viscosa	Capparidaceae	6	5	12	0.5	41.7	1.2	2.1	2.0	4.0	Not Listed
11	Koraikkilangu	Cyperus articulates	Cyperaceae	8	7	12	0.7	58.3	1.1	2.7	2.8	5.5	Not Listed
12	Karisilanganni	Eclipta prostata	Asteraceae	9	8	12	0.8	66.7	1.1	3.1	3.1	6.2	Not Listed
13	Korai	Cyperus rotundus	Cyperaceae	7	6	12	0.6	50.0	1.2	2.4	2.4	4.8	Not Listed
14	Kunnakora	Cyperus compressus	Cyperaceae	6	5	12	0.5	41.7	1.2	2.1	2.0	4.0	Not Listed
15	Mukurattai	Boerhavia diffusa	Nyctaginaceae	8	7	12	0.7	58.3	1.1	2.7	2.8	5.5	Not Listed
16	Kovai	Coccinia grandis	Cucurbitaceae	9	8	12	0.8	66.7	1.1	3.1	3.1	6.2	Not Listed
17	Perandai	Cissus quadrangularis	Vitaceae	10	9	12	0.8	75.0	1.1	3.4	3.5	7.0	Not Listed
18	Mudakkotan	Cardiospermum	Sapindaceae	6	5	12	0.5	41.7	1.2	2.1	2.0	4.0	Not Listed
		helicacabum		U	5	12	0.5	71.7	1.2	2.1	2.0	т.0	THE LISTER

19	Sangupoo	Clitoriaternatia	Fabaceae	7	6	12	0.6	50.0	1.2	2.4	2.4	4.8	Not Listed
20	Malli	Jasminum	Oleaceae	5	4	12							Not Listed
		augustifolium					0.4	33.3	1.3	1.7	1.6	3.3	
21	Vallikeerai	Ipomoea aquatica	Convolvulaceae	8	7	12	0.7	58.3	1.1	2.7	2.8	5.5	Not Listed
22	Siru puladi	Desmodium triflorum	Fabaceae	9	8	12	0.8	66.7	1.1	3.1	3.1	6.2	Not Listed
23	Sithrapaalavi	Euphorbia prostrata	Euphorbiaceae	7	6	12	0.6	50.0	1.2	2.4	2.4	4.8	Not Listed
24	mookuthi poondu	Wedelia trilobata	Asteraceae	8	7	12	0.7	58.3	1.1	2.7	2.8	5.5	Not Listed
25	Pullu	Eragrostis ferruginea	Poaceae	11	10	12	0.9	83.3	1.1	3.8	3.9	7.7	Not Listed
26	Chevvarakupul	Chloris barbata	Amaranthaceae	9	8	12	0.8	66.7	1.1	3.1	3.1	6.2	Not Listed
27	Nagathali	Opuntia dillenii	Nagathali	8	7	12	0.7	58.3	1.1	2.7	2.8	5.5	Not Listed
28	Nayuruvi	Achyranthes aspera	Amaranthaceae	7	6	12	0.6	50.0	1.2	2.4	2.4	4.8	Not Listed
29	Veetukaayapoondu	Tridax procumbens	Asteraceae	6	5	12	0.5	41.7	1.2	2.1	2.0	4.0	Not Listed
30	Kaattu piral	Hibiscus hispidissimus	Malvaceae	5	4	12	0.4	33.3	1.3	1.7	1.6	3.3	Not Listed
31	Kuppaimeni	Acalypha indica	Euphorbiaceae	9	8	12	0.8	66.7	1.1	3.1	3.1	6.2	Not Listed
32	Karisilanganni	Eclipta prostata	Asteraceae	8	7	12	0.7	58.3	1.1	2.7	2.8	5.5	Not Listed
33	Korai	Cyperus rotundus	Cyperaceae	7	6	12	0.6	50.0	1.2	2.4	2.4	4.8	Not Listed
34	Kumattikkirai	Allmania nodiflora	Amaranthaceae	6	5	12	0.5	41.7	1.2	2.1	2.0	4.0	Not Listed
35	Kunnakora	Cyperus compressus	Cyperaceae	7	6	12	0.6	50.0	1.2	2.4	2.4	4.8	Not Listed
36	Keelaneeli	Phyllanthus niruri	Phyllanthaceae	8	7	12	0.7	58.3	1.1	2.7	2.8	5.5	Not Listed
37	Kanamvazhalai	Commelina	Commelinaceae	9	8	12							Not Listed
		benghalensis		9	0	12	0.8	66.7	1.1	3.1	3.1	6.2	INOU LISIED
38	Thottalchinungi	Mimosa pudica	Mimosaceae	7	6	12	0.6	50.0	1.2	2.4	2.4	4.8	Not Listed

S.	Common name	Scientific name	No. of	Pi	In	Pi x in
No			Species		(Pi)	(Pi)
	1	Tree				
1	Vembu	Azadirachta indica	6	0.03	-3.59	-0.10
2	Pongam oiltree	Pongamia pinnata	7	0.03	-3.44	-0.11
3	Karuvelam	Acacia nilotica	8	0.04	-3.31	-0.12
4	Thennai maram	Cocos nucifera	5	0.02	-3.78	-0.09
5	Arasanmaram	Ficus religiosa	4	0.02	-4.00	-0.07
6	Puliyamaram	Tamarindus indica	7	0.03	-3.44	-0.11
7	Punnai	Calophyllu inophyllum	8	0.04	-3.31	-0.12
8	Athi	Ficus recemosa	7	0.03	-3.44	-0.11
9	Vazhaimaram	Musa	6	0.03	-3.59	-0.10
10	Kadukka puli	Terminalia chebula	5	0.02	-3.78	-0.09
11	Nettilinkam	Polylathia longifolia	7	0.03	-3.44	-0.11
12	Perumungil	Bambusa bambos	8	0.04	-3.31	-0.12
13	Sapota	Manilkara zapota	9	0.04	-3.19	-0.13
14	Eucalyptus	Eucalyptus globules	6	0.03	-3.59	-0.10
15	Navalmaram	Sygygium cumini	7	0.03	-3.44	-0.11
	Ezhumuchai	Citrus lemon	8	0.04	-3.31	0.12
16	maram		0	0.04	-3.31	-0.12
17	Alamaram	Ficus benghalensis	6	0.03	-3.59	-0.10
18	Panai maram	Borassus flabellifer	5	0.02	-3.78	-0.09
19	Manga	Mangifera indica	9	0.04	-3.19	-0.13
20	Thekku	Tectona grandis	7	0.03	-3.44	-0.11
21	Nelli	Emblica officinalis	6	0.03	-3.59	-0.10
22	Nettilinkam	Polylathia longifolia	8	0.04	-3.31	-0.12
23	Vellai Karuvelam	Vachellia nilotica	7	0.03	-3.44	-0.11
24	Palamaram	Artocarpus heterophyllus	6	0.03	-3.59	-0.10
25	Vadanarayani	Delonix elata	7	0.03	-3.44	-0.11
26	Marudaani	Lawsonia inermis	9	0.04	-3.19	-0.13
27	Pappali maram	Carica papaya L	8	0.04	-3.31	-0.12
28	Nuna maram	Morinda citrifolia	6	0.03	-3.59	-0.10
29	Коууа	Psidium guajava	10	0.05	-3.08	-0.14
30	Seethapazham	Annona reticulata	9	0.04	-3.19	-0.13
31	Moonghil	Bambusa bambo	7	0.03	-3.44	-0.11
		H (Shannon Diversity Inde	ex) = 3.41			
	1	Shrubs	1	1	1	
1	Avarai	Senna auriculata	8	0.10	-2.35	-0.22
2	Sundaika	Solanum torvum	9	0.11	-2.23	-0.24
3	Arali	Nerium indicum	7	0.08	-2.48	-0.21
4	Idlipoo	xoracoc cinea	6	0.07	-2.64	-0.19

 Table 3.27 Calculation of Species Diversity in Buffer Zone

5	Neermulli	Hydrophila auriculata	7	0.08	-2.48	-0.21
6	Icham	Phoenix pusilla	8	0.10	-2.35	-0.22
7	Chaturakalli	Euphorbia antiquorum	9	0.11	-2.23	-0.24
8	Kattamanakku	Jatropha curcas	6	0.07	-2.64	-0.19
9	Thuthi	Abutilon indicum	7	0.08	-2.48	-0.21
10	Chemparuthi	Hibiscu rosa-sinensis	9	0.11	-2.23	-0.24
11	Erukku	Calotropis gigantea	8	0.10	-2.35	-0.22
		H (Shannon Diversity Inde	x) =2.39			
	He	erbs, Climber, Creeper, Gra	ss & Cact	us		
1	Thumbai	Leucas aspera	9	0.03	-3.48	-0.11
2	Parttiniyam	Parthenium	7	0.02	-3.73	-0.09
3	Thoiya keerai	Digeria muricata	8	0.03	-3.60	-0.10
4	Pulliyari	Oxalis corniculata	6	0.02	-3.88	-0.08
5	Mukuratthai	Boerhavia diffusa	5	0.02	-4.07	-0.07
6	Thulasi	Ocimum tenuiflorum	10	0.03	-3.37	-0.12
7	Arugampul	Cynodon dactylon	11	0.04	-3.28	-0.12
8	Manjal	Curcuma longa	9	0.03	-3.48	-0.11
9	Manathakkali	Solanumnigrum	7	0.02	-3.73	-0.09
10	Nai kadugu	Celome viscosa	6	0.02	-3.88	-0.08
11	Koraikkilangu	Cyperus articulates	8	0.03	-3.60	-0.10
12	Karisilanganni	Eclipta prostata	9	0.03	-3.48	-0.11
13	Korai	Cyperus rotundus	7	0.02	-3.73	-0.09
14	Kunnakora	Cyperus compressus	6	0.02	-3.88	-0.08
15	Mukurattai	Boerhavia diffusa	8	0.03	-3.60	-0.10
16	Kovai	Coccinia grandis	9	0.03	-3.48	-0.11
17	Perandai	Cissus quadrangularis	10	0.03	-3.37	-0.12
18	Mudakkotan	Cardiospermum	6			
		helicacabum	0	0.02	-3.88	-0.08
19	Sangupoo	Clitoriaternatia	7	0.02	-3.73	-0.09
20	Malli	Jasminum augustifolium	5	0.02	-4.07	-0.07
21	Vallikeerai	Ipomoea aquatica	8	0.03	-3.60	-0.10
22	Siru puladi	Desmodium triflorum	9	0.03	-3.48	-0.11
23	Sithrapaalavi	Euphorbia prostrata	7	0.02	-3.73	-0.09
24	mookuthi poondu	Wedelia trilobata	8	0.03	-3.60	-0.10
25	Pullu	Eragrostis ferruginea	11	0.04	-3.28	-0.12
26	Chevvarakupul	Chloris barbata	9	0.03	-3.48	-0.11
27	Nagathali	Opuntia dillenii	8	0.03	-3.60	-0.10
28	Nayuruvi	Achyranthes aspera	7	0.02	-3.73	-0.09
29	Veetukaayapoondu	Tridax procumbens	6	0.02	-3.88	-0.08
30	Kaattu piral	Hibiscus hispidissimus	5	0.02	-4.07	-0.07
31	Kuppaimeni	Acalypha indica	9	0.03	-3.48	-0.11
32	Karisilanganni	Eclipta prostata	8	0.03	-3.60	-0.10

33	Korai	Cyperus rotundus	7	0.02	-3.73	-0.09		
34	Kumattikkirai Allmania nodiflora		6	0.02	-3.88	-0.08		
35	Kunnakora	Cyperus compressus	7	0.02	-3.73	-0.09		
36	Keelaneeli	Phyllanthus niruri	8	0.03	-3.60	-0.10		
37	37 Kanamvazhalai Commelina benghalensis			0.03	-3.48	-0.11		
38	38 Thottalchinungi Mimosa pudica		7	0.02	-3.73	-0.09		
	H (Shannon Diversity Index) =3.62							

Table 3.28 Species Richness (Index) in Buffer Zone

Details	Н	H max	Evenness	Species Richness
Tree	3.41	3.43	0.99	5.57
Shrubs	2.39	2.40	1.00	2.26
Herbs	3.62	3.64	0.99	6.52

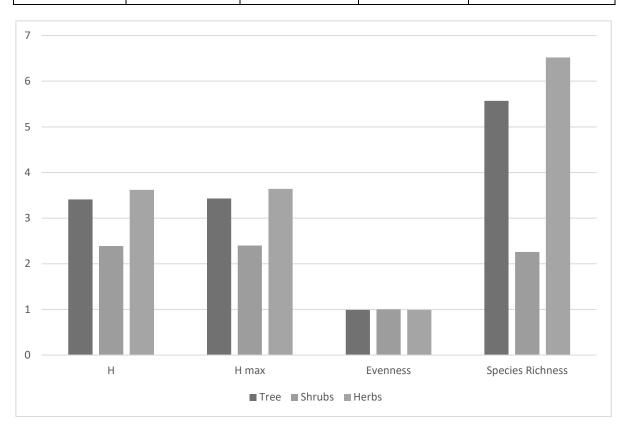


Figure. 3.27 Species Richness (Index) in 300-meter radius



Prosopis juliflora



Senna siamea



Croton bonplandianus



Wrightia tinctoria



Cissus quadrangularis



Agave sisalana



Stachytarpheta jamaicensis



Tephrosia purpurea



Sida cordifolia L



Hyptis suaveolens



sida acuta




Lantana camara





Albizia amara

Leucas aspera



Azadirachta indica



Annona squamosa



Mangifera indica

Opuntia

Figure 3.28 Flora in Core and Buffer Area

Aquatic Vegetation

The field survey for assessing the aquatic vegetation was also undertaken during the study period. The list of aquatic plants observed in the study area is given in Table 3.29.

S.No.	Scientific name	Common Name	IUCN Red List Status
1	Eichornia crassipes	Water hyacinth	NA
2	Aponogetonnatans	Floating lace plant	NA
3	Carex cruciata	Cross Grass	NA
4	Cynodon dactylon	Scutch grass	LC
		Aquatic fauna	
5	Oreochromis mossambicus	Jalebi	VU
6	Labeo catla	Catla catla	LC
7	Channa striata	Korava meen	LC

Table 3.29 Aquatic Vegetation

*LC- Least Concern, NA-Not yet assessed

The food chain in aquatic ecosystems often begins with the algae or phytoplankton producers, and then the zooplankton that feed on them. Table 3.29 lists the aquatic plants and animals commonly found in rivers, ponds and lakes within a radius of 5 km from the quarry. Phytoplankton, zooplankton, fish and Artiola form this food chain.

Eg: Phytoplankton-zooplankton-small fish-large fish

Forest details

There are no or Biosphere Reserves or Wildlife Sanctuaries or National Parks or Bird Areas (IBAs) and faunal migration routes within 10 km radius. The area under study (mining lease area and 10 km buffer zone) is not ecologically sensitive. There is no reserve forest in 1km radius and reserve forest details mention in Table 3.44

Endangered and endemic species as per the IUCN Red List

There are no rare, endangered and endemic species found in the study area. There are no biosphere reserves or wildlife sanctuaries or National parks or Important Bird Areas (IBAs), ecologically sensitive zone in 10km radius.

3.5.2 Fauna

The faunal survey was carried out for Mammals, Birds, Reptiles, Amphibians and Butterflies. There are no rare, endangered, threatened (RET) and endemic species present in core area.

Fauna Methodology

S.No.	Taxa	Method of Sampling	References	
1	Insects	Random walk, Opportunistic observations	Pollard (1977); Kunte (2000)	
2	Reptiles	Visual encounter survey (Direct Search)		
3	Amphibians	Visual encounter survey (Direct Search)	Daniel J.C (2002)	
4	Mammals	Tracks and Signs	Menon V (2014)	
5 Avian		Random walk, Opportunistic observations	Grimmett R (2011); Ali S (1941)	

Table 3.30 Methodology Applied during Survey of Fauna

Fauna in Core Zone

A total of 26 varieties of species observed in the Core zone of Jagadevipayam Village, among them numbers of Insects 10, Reptiles 3, Mammals 4 and Avian 9. A total of 26 species belonging to 18 families have been recorded from the core Zone. There is no schedule I and II species. A total of 10 species of bird were sighted in the study area. Details of fauna in core zone with the scientific name were mentioned in Table. 3.31.

Fauna in Buffer Zone

Taxonomically a total of 82 species belonging to 49 families have been recorded from the buffer zone area. Based on habitat classification the majority of species were Birds 50, followed by insects 13, reptiles 11, mammals 5 and amphibians 3. A total of 50 species of bird were sighted in the buffer zone. There are no critically endangered, endangered, vulnerable and endemic species were observed. Details of fauna in buffer zone with the scientific name were mentioned in Table. 3.34. data collation in secondary data.

C	Table 3.31 Fauna in Core ZoneS.noCommonScientific NameFamily nameIUCN Red									
5. no	Common Name/English Name	Scientific Name	Family name	List data						
	Name/English Name	Insects		List uata						
1	Chocolate pansy	Junonia iphita	Nymphalidae	NA						
2	Lime swallowtail	Papilio demoleus	Papilionidae	NA						
3	Common Mormon	Papilio polytes	Papilionidae	NA						
4	Crimson dropwing	Trithemis aurora	Libellulidae							
5	Lemon pansy	Junonia lemonias	Nymphalidae	NA						
6	Tawny coster	Acraea terpsicore	Nymphalidae	NA						
7	Slender skimmer	Orthetrum sabina	Libellulidae							
8	Plaina tiger butterfly	Danaus chrysippus	Nymphalidae	LC						
<u> </u>			Pieridae	LC						
-	Mottled emigrant	Catopsilia pyranthe Aularches miliaris		LC						
10	Spotted locust		Pyrgomorphidae	LC						
		Reptiles		LG						
1	Oriental garden lizard	Calotes uersicolor	Agamidae	LC						
2	Fan-Throated Lizard	Sitanaponticeriana	Agamidae	LC						
3	Common skink	Mabuya carinatus	Scincidae	LC						
		Aves								
1	Baya weaver	Ploceus philippinus	Ploceidae	LC						
2	White – browed Wagtail	Motacilla	Motacillidae	LC						
		maderaspatensis								
3	Great cormorant	Phalacrocorax carbo	Phalacrocoracidae	LC						
4	Indian robin	Copsychus fulicatus	Muscicapidae	LC						
5	Indian Roller	Coracias	Coraciidae	LC						
		benghalensis								
6	Indian paradise	Terpsiphone paradisi	Monarchidae	LC						
	flycatcher									
7	Common myna	Acridotheres tristis	Sturnidae	LC						
8	European bee- eater	Merops apiaster	Meropidae	LC						
9	Black drongo	Dicrurus	Dicruridae	LC						
		macrocercus								
	1	Mammals	1	1						
1	House mouse	Mus musculus	Muridae	LC						
2	Indian hare	Lepus nigricollis	Leporidae	LC						
3	Cow	Bos taurus	Bovidae	NA						
4	Goat	Capra hircus	Bovidae	NA						
		ncorn NT Noor Throaton								

Table 3.31 Fauna in Core Zone

*NE- Not Evaluated; LC- Least Concern, NT –Near Threatened, T-Threatened

S. No	Common Name/English Name	Scientific Name	Family name	IUCN Red List data
	1	Insects		
1	Chocolate pansy	Junonia iphita	Nymphalidae	NA
2	Lime swallowtail	Papilio demoleus	Papilionidae	NA
3	Common Mormon	Papilio polytes	Papilionidae	NA
4	Crimson dropwing	Trithemis aurora	Libellulidae	LC
5	Lemon pansy	Junonia lemonias	Libellulidae	NA
6	Tawny coster	Acraea terpsicore	Nymphalidae	NA
7	Slender skimmer	Orthetrum sabina	Libellulidae	LC
8	Plaina tiger butterfly	Danaus chrysippus	Nymphalidae	LC
9	Danaid eggfly	Hypolimnas misippus	Nymphalidae	LC
10	Bark blue tiger butterfly	Tirumala septentrionis	Nymphalidae	NA
11	Mottled emigrant	Catopsilia pyranthe	Pieridae	NA
12	Spotted locust	Aularches miliaris	Pyrgomorphidae	NA
13	Ditgh jewel	Brachythemis contaminata	Libellulidae	LC
		Reptiles		
1	Oriental garden lizard	Calotes uersicolor	Agamidae	NA
2	Fan-Throated Lizard	Sitanaponticeriana	Agamidae	NA
3	Common skink	Mabuya carinatus	Scincidae	NA
4	Buff striped keelback	Amphiesma stolatum	Colubridae	LC
5	Common bronzeback tree snake	Dendrelaphis tristis	Colubridae	LC
6	Common krait	Bungarus caeruleus	Elapidae	LC
7	Russells wolf snake	Lycodon fasiolatus	Colubridae	LC
8	Brahminy blindsnake	Indotyphlope braminus	Typhlopidae	LC
9	Rock dragon	Psammophilus dorsalis	Agamidae	LC
10	Indian vine snake	Ahaetulla oxyrhynca	Colubridae	NA
11	Blotched house gecko	Hemidactylus triedrus	Gekkonidae	LC
		Aves		
1	Baya weaver	Ploceus philippinus	Ploceidae	LC
2	White – browed Wagtail	Motacilla maderaspatensis	Motacillidae	LC
3	Great cormorant	Phalacrocorax carbo	Phalacrocoracidae	LC
4	Indian robin	Copsychus fulicatus	Muscicapidae	LC
5	Indian Roller	Coracias benghalensis	Coraciidae	LC
6	Indian paradise flycatcher	Terpsiphone paradisi	Monarchidae	LC
7	Red junglefowl	Gallus gallus	Phasianidae	LC
8	Common myna	Acridotheres tristis	Sturnidae	LC

Table 3.32 Fauna in Buffer Zone

9	European bee- eater	Merops apiaster	Meropidae	LC
10	Black drongo	Dicrurus	Dicruridae	LC
	5	macrocercus		
11	Black – winged stilt	Himantopus	Recurvirostridae	LC
	C	Himantopus		
12	Crested serpent eagle	Spilornis cheela	Accipitridae	LC
13	Brahminy kite	Haliastur indus	Accipitridae	LC
14	Spotted owlet	Athene brama	Strigidae	LC
15	Black rumped flameback	Dinopium	Picidae	LC
		benghalense		
16	White -browed bulbul	Pycnonotus luteolus	Pycnonotidae	LC
17	House sparrow	Passer domesticus	Passeridae	LC
18	Grey heron	Ardea cinerea	Ardeidae	LC
19	Indian peafowl	Pavo cristatus	Phasianidae	LC
20	Rose -ringed parakeet	Psittacula krameri	Psittaculidae	LC
21	Scaly – breasted munia	Lonchura punctulata	Estrildidae	LC
22	White -throated	Halcyon smyrnensis	Alcedinidae	LC
	kingfisher			
23	House crow	Corvus splendens	Corvidae	LC
24	Asian koel	Eudynamys	Cuculidae	LC
		scolopaceus		
25	Asian green bee- Eater	Merops orientails	Meropidae	LC
26	Little cormorant	Microcarbo niger	Microcarbo	LC
27	Painted stork	Mycteria leucocephala	Ciconiidae	NT
28	Shikra	Accipiter badius	Accipitridae	LC
29	Indian robin	Copsychus fulicatus	Muscicapidae	LC
30	Indian roller	Coracias	Coraciidae	LC
		benghalensis		
31	Indian paradise flycatcher	Terpsiphone paradisi	Monarchidae	LC
32	Yellow – billed babbler	Argya affinis	Leiothrichidae	LC
33	Ashy – crowned sparrow	Eremopterix griseus	Alaudidae	LC
	lark			
34	Small pratincole	Glareola lactea	Glareolidae	LC
35	Great egret	Ardea alba	Ardeidae	LC
36	Rock pigeon	Columba livia	Columbidae	LC
37	Eurasian collared – dove	Streptopelia	Columbidae	LC
		decaocto		
38	Eurasian coot	Fulica atra	Rallidae	LC
39	Northern shoveler	Spatula clypeata	Anatidae	LC
40	Black kite	Milvus migrans	Accipitridae	LC
41	Red junglefowl	Gallus gallus	Phasianidae	LC
42	Common kingfisher	Alcedo atthis	Alcedo atthis	LC
43	Commen sandpiper	Actitis hypoleucos	Scolopacidae	LC
44	Striated heron	Butorides striata	Ardeidae	LC
45	Laughine dove	Spilopelia senegalensis	Columbidae	LC
	Red vented bulbul	Pycnonotus cafer	Pycnonotidae	LC

				1
47	Black winked kite	Elanus caeruleus	Accipitridae	LC
48	Common tailorbire	Orthotomus sutorius	Cisticolidae	LC
49	Indian pond -heron	Ardeola grayii	Ardeidae	LC
50	Greater racket tailed	Dicrurus paradiseus	Dicruridae	LC
	drongo			
		Mammals		
1	House mouse	Mus musculus	Muridae	LC
2	Indian hare	Lepus nigricollis	Leporidae	LC
3	Jungle cat	Felis chaus	Felidae	LC
4	Cow	Bos taurus	Bovidae	NA
5	Goat	Capra hircus	Bovidae	NA
		Amphibians		
1	Asian common toad	Duttaphrynus	Bufonidae	LC
		melanostictus		
2	Chunam tree frog	Polypedates	Rhacophoridae	LC
		maculatus		
3	Common skittering frog	Euphlycits	Dicroglossidae	LC
		cyanophlyctis	-	

*NL-Not listed, LC-Least concern, NT-Near threatened.

3.5.3 Agriculture & Horticulture in Krishnagiri district

Krishnagiri district is one of the potential districts for cultivation of agricultural and horticultural crops. Total cultivated area of 224767 Hectares, out of which 180902 Ha Net cultivated area against the 5,14,325 Ha. of total geographical area. The total normal area cultivated under all crops is 224767 Hectares out of which 73046 Ha is under irrigated and 151720 ha area under rained crops. The major agricultural crops in the district are grown Paddy, Ragi, Redgram, Cowpea, Maize, Cumbu, Groundnut, Horsegram and minor millets. The major cultivated area of agricultural crops occupied by rained agriculture. The total number of 2,81,733 famers engaged in agriculture out of which 213023 are Marginal farmers (76%), 45970 are small farmers (16%), remaining 4615 farmers (8%) are medium and large farmers. Details of major field crops and horticulture within 1 km radius are given below.

Major Agricultural Crops

Major horticulture crops cultivated in this district are fruit crops like mango, banana, Sapota and guava, vegetables like tomato, brinjal, chillies, onion and turmeric. Details of major field crops and horticulture in 1km radius is given in Table. 3.33 and Figure 3.29 Agricultural land in the study area.

S. No	Major crops	Scientific name	Families
1	Sorghum	Sorghum bicolor	Poaceae
2	Gingelly	Sesamum indicum	Pedaliaceae
3	Groundnut	Arachis hypogaea	Legumes
4	Sugarcane	Saccharum officinarum	Poaceae
5	Millets	Panicum miliaceum L	Poaceae
6	Sesame	Sesamum indicum	Pedaliaceae

Table 3.33 Major Crops in 1km radius

Major Horticulture Crops


Horticulture includes cultivation of fruits, vegetables, nuts, seeds, herbs, sprouts, mushrooms, algae, flowers, seaweeds and non-food crops such as grass and ornamental trees and plants. It also includes plant conservation, landscape restoration, landscape and garden design.


Horticulture

Major horticulture crops cultivated in this district are fruit crops like mango, banana, Sapota and guava, vegetables like tomato, brinjal, Veandai, chillies, onion and tapioca, spices like turmeric. Details of major field crops and horticulture cultivation in 1km radius is given in Table 3.34.

SI.NO	Common Name	Scientific Name	Family
I		Major Horticultural Crops	
1	Banana	Musa	Musaceae
2	Mango	Mangifera indica	Anacardiaceae
4	Guava	Psidium guajava	Myrtaceae
5	Sapota	Manilkara zapota	Sapotaceae
6	Lemon	Citrus × limon	Rutaceae
7	Papaya	Carica papaya	Caricaceae
		Vegetables	
8	Onion	Allium cepa	Amaryllidaceae
9	Tapioca	Manihot esculenta	Spurges
10	Brinjal	Solanum melongena	Nightshade
11	Tomato	Solanum lycopersicum	Nightshade
12	Bottle Gourd	Lagenaria siceraria	Cucurbits
13	Veandai kai	Abelmoschus esculentus	Mallows
14	Moringa	Moringa oleifera	Moringaceae
15	Mullangi	Raphanus sativus	Brassicaceae
		Flowers	
18	Jasmine	Jasminum	Jasminaceae
20	Sambanthi poo	Crysanthimum	Asteraceae
21	Rose & Jathi	Rosa	Rosaceae
23	Tuberose	Polianthes tuberosa	Asparagus
		Spices and Condiments	
24	Chillies	Capsicum frutescens	Solanaceae
25	Turmeric	Curcuma longa	Zingiberaceae
26	Tamarind	Tamarindus indica	Legumes
27	Curry leaf	Murraya koenigii	Rutaceae

Table 3.34 Major Field Crops & Horticulture cultivation in 1km radius.








Figure 3.29 Agricultural land in the study area

Results

Biological assessment of the site was done to identify ecologically sensitive areas and whether there are any rare, endangered, endemic or threatened (REET) species of flora & fauna in the core area as well its buffer zone to be impacted. The study has also been designed to suggest suitable mitigation measures, if necessary, for protection of wildlife habitats and conservation of REET species if any. The study found that there is no endemic, endangered migratory fauna found in the area. This area is not also a migratory path of any faunal species. Hence, this small mining operation over short period of time will not have any significant impact on the surrounding flora and fauna.

3.6 SOCIO ECONOMIC ENVIRONMENT

Socio-economic study is an essential part of environmental study. It is a measure of an individual's or family's or group of people's economic and social position based on education, income, health, and occupation. Socio-economic most important determinant of livelihoods as levels of knowledge, skill and income conditions which mean for their living. People from one income group to another consumption power is also differ among income groups of population This will help in visualizing and predicting the possible impact depending upon the nature and magnitude of the project It is expected that the socio-economic status of the area will substantially improve because of this proposed project. As the proposed project will provide direct and indirect employment and improve the infrastructural facilities in that area, thus leading to the improvement of their standard of living.

3.6.1 Objectives of the Study

The main objectives of the study are as follows:

- To study the demographic conditions by level of income of sample population in the study area.
- To analyses the level of education among different income groups of population.
- To investigate the housing situation by level of income of the sample population in the study unit

3.6.2 Scope of Work

- To study the Socio-economic Environment of the area from the secondary sources;
- Data Collection & Analysis
- Prediction of project impact
- Mitigation Measure

3.6.3 Socio-Economic Status of Study area

The study area covers 9 villages including Mallapadi, Achamangalam, Kondappanayakempalli, Jagadevipalayam, Batlapalli, Ikondamkothapalli, Guttur, Kannandahalli, Mahadevagollahalli. Jagadevipalayam is the village in which the proposed project site is located, the summary of population facts for the village is exclusively provided in Table 3.35 and for other 8 villages in Tables 3.36 - 3.38.

Jagadevipalayam								
Number of Households	974							
Population	6,747							
Male Population	2150(51.45%)							
Female Population	2029(48.55%)							
Children Population	452							
Sex-ratio	944							
Literacy	75.07%							
Male Literacy	76%							
Female Literacy	58.5%							
Scheduled Tribes (ST) %	0							
Scheduled Caste (SC) %	14.62%							
Total Workers	2,720							
Main Worker	2.093							
Marginal Worker	627							

Source: https://www.census2011.co.in/data/village/635497-kuppam-tamil-nadu.html

Table 3.36 Population and Literacy	Data of Study Area
------------------------------------	--------------------

Village	No of Households	Total Population Person	Total Population Male	Total Population Female	Literates Population Person	Literates Population Male	Literates Population Female	Illiterate Persons	Illiterate Male	Illiterate Female
Mallapadi	1840	7707	3902	3805	5084	2846	2238	2623	1056	1567
Achamangalam	974	4179	2150	2029	2821	1634	1187	1358	516	842
Kondappanayakempalli	846	3653	1903	1750	2312	1331	981	1341	572	769
Jagadevipalayam	1607	6747	3398	3349	4474	2464	2010	2273	934	1339
Batlapalli	1199	5036	2625	2411	3156	1797	1359	1880	828	1052
Ikondamkothapalli.	977	3964	1982	1982	2484	1376	1108	1480	606	874
Guttur	1175	4996	2562	2434	3269	1808	1461	1727	754	973
Kannandahalli	2055	8562	4485	4077	5690	3273	2417	2872	1212	1660
Mahadevagollahalli	1395	5855	3015	2840	3477	2028	1449	2378	987	1391

Village	Private Primary School (Numbers)	Govt Vocational Training School/ITI	Primary Health Centre (Numbers)	Tap Water Untreated	River/Canal	Is the Area Covered under Total Sanitation Campaign (TSC)?	Telephone (landlines)	Public Bus Service	Gravel (kutcha) Roads	Commercial Bank	Agricultural Credit Societies	Self - Help Group (SHG)	Nutritional Centres-Anganwadi Centre	Community Centre with/without TV	Power Supply for Domestic Use
Mallapadi	2	0	0	1	2	2	1	2	1	2	1	2	1	2	1
Achamangalam	2	0	0	1	2	2	1	1	1	2	1	1	1	1	1
Kondeppanayanapa															
lli	2	0	0	1	2	1	1	1	1	2	2	1	1	1	1
Jagadevipalayam	2	0	1	1	2	1	1	1	1	1	1	1	1	1	1
Batlapalli	2	0	0	1	2	2	2	1	1	2	2	2	1	1	1
Ikondamkothapalli	2	0	0	1	2	2	1	1	1	2	2	1	1	1	1
Guttur	2	0	0	1	2	2	1	1	1	2	2	1	1	1	1
Kannandahalli	2	0	1	1	2	1	1	1	1	1	1	1	1	1	1
Mahadevagollahalli	2	0	0	1	2	2	1	1	1	2	2	1	1	1	1

 Table 3.37 Details on Educational Facilities, Water, and Drainage & Health Facilities

Table 3.38 Workers' Profile of Study Area

Village	Total Worker Population Person	Total Worker Population Male	Total Worker Population Female	Main Working Population Person	Main Working Population Male	Main Working Population Female	Main Cultivator Population Person	Main Agricultural Labourers Population Person	Main Other Workers Population Person	Non-Working Population Person
Mallapadi	3208	2226	982	3015	2130	885	423	936	1604	4499
Achamangalam	2157	1310	847	1688	1140	548	403	637	634	2022
Kondappanayakempalli	1666	1121	545	1445	936	509	222	701	512	1987
Jagadevipalayam	2720	1911	809	2093	1566	527	253	755	1033	4027
Batlapalli	2311	1487	824	1893	1372	521	219	836	718	2725
Ikondamkothapalli.	1985	1179	806	1670	1008	662	283	879	499	1979
Guttur	2566	1531	1035	2011	1246	765	245	1366	376	2430
Kannandahalli	3877	2599	1278	2723	1935	788	391	936	1360	4685
Mahadevagollahalli	2899	1810	1089	2491	1642	849	512	1106	825	2956

3.6.4 Recommendation and Suggestion

- Awareness program should be conducted to make the population aware of education and to get a better livelihood.
- Vocational training programme should be organized to make the people self employed, particularly for women and unemployed youth.
- Based on qualification and skills local community may be preferred. Long term and shortterm employments should be generated.
- Health care centre and ambulance facility should be provided to the population to get easy access to medical facilities. Apart from that, as these areas are prone to various diseases a hospital with modern facilities should be opened on a priority basis in a central place to provide better health facilities to the villagers around the project.
- While developing an Action Plan, it is very important to identify the population who falls under the marginalized and vulnerable groups. Therefore, that special attention can be given to these groups with special provisions while making action plans.

3.6.5 Summary & Conclusion

The socio-economic study in the study area gives a clear picture of its population, average household size, literacy rate and sex ratio etc. It is also found that a part of population is suffering from a lack of permanent job to run their day-to-day life. Their expectation is to earn some income for their sustainability on a long-term basis. The proposed project will aim to provide preferential employment to the local people there by improving the employment opportunity in the area and in turn the social standards will improve.

3.7 TRAFFIC DENSITY

The traffic survey conducted based on the transportation route of material, the Colour Granite is proposed to be transported mainly through Village Rode and Uthangarai to Krishnagiri NH-77 road as shown in Table 3.39-3.42 and in Figure 3.30.and 500-meter radius residential map shown in Figure 3.31. Traffic density measurements were made continuously for 24 hours by visual observation and counting of vehicles under three categories, viz., Heavy motor vehicles, light motor vehicles and two/three wheelers. As traffic densities on the roads are high, two skilled persons were deployed simultaneously at each station. During each shift one person on either direction for counting the traffic. At the end of each hour, fresh counting and recording was undertaken. Direction for counting the traffic. At the end of each hour, fresh counting and recording was undertaken.

Station Code	Road Name	Distance and Direction	Type of Road
TS1	Village Rode	0.24 Km W	Village Road
TS2	Uthangarai – Krishnagri NH77	2.59 km SW	Uthangarai – Krishnagri NH77

Table 3.39 Traffic Survey Locations

Source: On-site monitoring by GTMS FAE & TM

Table 3.40 Existing Traffic Volume

Station code	HMV		LMV		2/3 W	heelers	Total PCU	
	No	PCU	No	PCU	No	PCU	Total PCU	
TS1	18	54	30	30	60	30	114	
TS2	117	351	50	50	98	49	450	

Source: On-site monitoring by GTMS FAE & TM

* PCU conversion factor: HMV (Trucks and Bus) = 3, LMV (Car, Jeep and Auto) = 1 and 2/3

Wheelers = 0.5

Table 3.41Multi Colour Granite Transportation Requirement

Transportation of Multi Colour Granite per day					
Capacity of trucks	No. of Trips per day	Volume in PCU			
15 tonnes	2	6			

Source: Approved Mining Plan

Table 3.42 Summary of Traffic Volume

Route	Existing traffic volume in PCU	Incremental traffic due to the project	Total traffic volume	Hourly Capacity in PCU as per IRC – 1960guidelines
Village Rode	114	6	120	1200
Uthangarai – Krishnagri NH77	450	6	456	1500

Source: On-site monitoring analysis summary by GTMS FAE & TM

Due to these projects the existing traffic volume will not exceed the traffic limit. As per the IRC 1960 this existing village road can handle 1,200 PCU in hour and Major district road can handle 1500 PCU in hour. Hence there will not be any conjunction due to this proposed transportation.

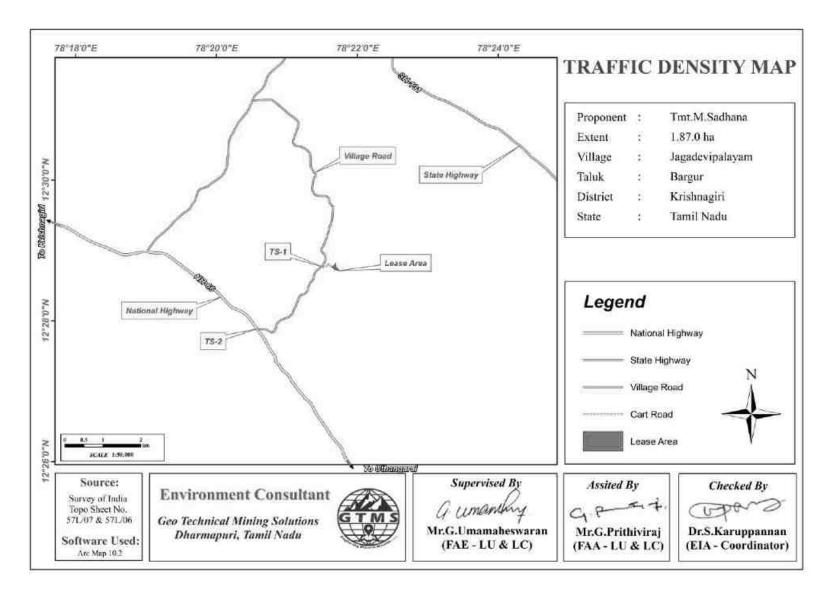


Figure 3.30 Traffic Density Map

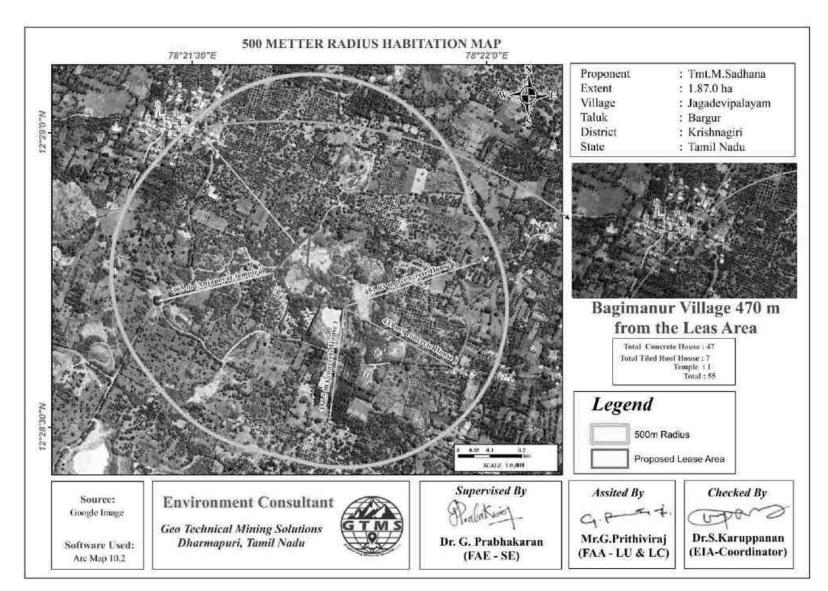


Figure 3.31 500 Metter Radius Habitation Map

3.8 SITE SPECIFIC FEATURES

There are no Wildlife Sanctuaries, National Park within the project area to10km radius. There is no Protected Forest area within 10 km radius from the proposed project area. Therefore, there will be no need of acquisition/diversion of forest land. The details related to the environment sensitivity around the proposed mine lease area i.e., 10 km radius and the nearby water bodies are given in the Table 3.43. Field photographs of baseline data collection are shown in Figure 3.32.

S. No	Sensitive Ecological Features	Name	Areal Distance in km from cluster
1	National Park / Wild life Sanctuaries	None	Nil within 10 km radius
		Togarappalli R.F	2.35km -SW
		Bargur R.F	6.50km-North
2	Reserve Forest	Nandhibanda R.F	7.57km-NE
2	Reserve Porest	Varatanapalli R.F	8.24km-NW
		Baleguli II R.F	9.18km-SW
		Neralakotta R.F	10.29km-NW
3	Lakes/Reservoirs/	Lake	0.63km North
5	Dams/Streams/Rivers	Mattur River	1.68km SW
4	Tiger Reserve/Elephant Reserve/ Biosphere Reserve	None	Nil within 10 km radius
5	Critically Polluted Areas	None	Nil within 10 km radius
6	Mangroves	None	Nil within 10 km radius
7	Mountains/Hills	None	Nil within 10 km radius
8	Notified Archaeological Sites	None	Nil within 10 km radius
9	Industries/ Thermal Power Plants	None	Nil within 10 km radius
10	Defence Installation	None	Nil within 10km radius

Table 3.43 Details of Environmentall	v Sensitive Ecological	Features in the Study	Area
Tuble 3.45 Details of Environmental	bensieve Beological	i catal to in the Stady	1 M Cu

Source: Survey of India Toposheet







Figure 3.32 Field Photographs Showing Baseline Data Collection

CHAPTER IV

ANTICIPATED ENVIRONMENTAL IMPACTS AND MITIGATION MEASURES 4.0 GENERAL

Environmental impacts both direct and indirect on various environmental attributes due to proposed mining activity will be created in the surrounding environment, during the operational and post-operational phases. The occurrence of mineral deposits, being site specific, their exploitation, often, does not allow for any choice except adoption of eco-friendly operation. The methods are required to be selected in such a manner, so as to maintain environmental equilibrium ensuring sustainable development. In order to maintain the environmental commensuration with the mining operation, it is essential to undertake studies on the existing environmental scenario and assess the impact on different environmental components. This would help in formulating suitable management plans sustainable resource extraction. The following parameters are of significance in the Environmental Impact Assessment and are being discussed in detail: land, soil, water, air, noise, biological and socioeconomic environments. Based on the baseline environmental status at the project site, the environmental factors that are likely to be affected (Impacts) are identified, quantified and assessed.

4.1 LAND ENVIRONMENT

4.1.1 Anticipated Impact

The proposed project would result in:

- Destruction of unique geological resources to the extent of about 225308 m³ of coloured granite,42024 m³ of weathered rock and 1560 m³ of topsoil in the five years.
- Substantial change to topographic features or significant change in surface relief
- Permanent or temporary change on land use and land cover.
- Problems to agricultural land and human habitations due to dust, and noise caused by movement of heavy vehicles
- Soil erosion and sediment deposition in the nearby water bodies due to earthworks during the rainy season
- Siltation of water course due to wash off from the exposed working area

4.1.2 Common Mitigation measures for the proposed Project

In order to minimize the adverse effects, the following control measures will be implemented:

- After completion of the quarrying operation, the land will be partially backfilled with dumped material and part of the area will be allowed to collect rainwater which will act as temporary reservoir
- Topsoil will be utilized for greenbelt development in the safety barrier to prevent noise and sound propagation to the nearby lands
- Garland drains will be constructed all around the quarry pit and check dams will be constructed at suitable locations in lower elevations to prevent soil erosion due to surface runoff during rainfall and also to collect the storm water within the proposed area
- ✤ Barbed wire fencing will be reconstructed at the conceptual stage
- Security will be posted round the clock, to prevent inherent entry of the public and cattle

4.2 SOIL ENVIRONMENT

4.2.1 Impact on Soil Environment

- The proposed project would cause loss of about 1560 m³ of topsoil from the lease area in the five years. The topsoil removal will affect the soil structure and its productivity even if it is stockpiled and reused after reclamation.
- As the proposed project produces solid waste in the form of granite waste and weathered rock, the topsoil in the site allocated for dumps will be removed. As there is neither a toxic effluent nor solid waste from the mine, quality of soil around the project area is not expected to be adversely affected.

4.2.2 Mitigation Measures for Soil Conservation

- The top soil will be preserved in the safety barrier and kept in moisture condition. The preserved topsoil will be utilized for greenbelt development in the safety barrier and utilized for plantation on the top bench
- Garland drains will be constructed around the project area to arrest any soil from the quarry area being carried away by the rainwater. This will also avoid the soil erosion and siltation in the mining pits and maintaining the stability of the benches
- Retaining wall with weep hole, garland drain will be provided around the dump areas
- Proper angle of repose will be maintained
- Grasses will be grown over the dump areas for stability.

4.3 WATER ENVIRONMENT

4.3.1 Anticipated Impact

As the water required for the mining operations, as given in Table 2.10 is obtained from the approved water supplying agency, the project does not develop any abstraction structures in the lease area. Therefore, no impact responsible for the water table declination is anticipated.

Surface and ground water resources may be contaminated due to mine pit water discharge, domestic sewage, waste water from vehicle washing, washouts from surface exposure or working areas, discharge of oil & grease, and suspended solids due to waste from washing of machineries. To address this impact, some of the important mitigation measures is provided as below.

4.3.2 Common Mitigation Measures for the Proposed Project

- Garland drainage system and settling tank will be constructed along the proposed mining lease area. The garland drainage will be connected to settling tank and sediments will be trapped in the settling tanks and only clear water will be discharged to the natural drainage
- Rainwater from the mining pits will be collected in sump and will be allowed to store and pumped out to surface settling tank of 15 m x 10m x 3m to remove suspended solids if any. This collected water will be judiciously used for dust suppression and such sites where dust likely to be generated and for developing green belt. The proponent will collect and judicially utilize the rainwater as part of rainwater harvesting system
- Benches will be provided with inner slopes and through a system of drains and channels, rain water will be allowed to descent into surrounding drains to minimize the effects of erosion and water logging arising out of uncontrolled descent of water
- The water collected will be reused during storm for dust suppression and greenbelt development within the mines
- Interceptor traps/oil separators will be installed to remove oils and greases. Water from the tipper wash-down facility and machinery maintenance yard will be passed through interceptor traps/oil separators prior to its reuse
- Flocculating or coagulating agents will be used to assist in the settling of suspended solids during monsoon seasons
- Periodic (every 6 month once) analysis of ground water quality of quarry pit water and ground water of nearby villages will be conducted.
- Domestic sewage from site office and urinals/latrines provided in ML is discharged in septic tank followed by soak pits
- Waste water discharge from mine will be treated in settling tanks before using for dust suppression and tree plantation purposes
- De-silting will be carried out before and immediately after the monsoon season

 Regular monitoring (once every 6 months) and analysing the quality of water in open well, bore wells and surface water

4.4 AIR ENVIRONMENT

4.4.1 Anticipated Impact from proposed project

Emission of air pollutants such as particular matter (PM), gases such as sulphur dioxide, oxides of nitrogen at various stages of activities such as excavation, drilling and transportation of materials. The rate of emission and the incremental concentration of pollutants is estimated in the following sections before providing mitigation measures.

4.4.1.1 Emission Estimation

Emission resulting from different mining activities is estimated using relevant empirical formulae developed by Chaulya et al.,2001. The equations used for SPM, SO₂, and NO_X emission estimation have been given in Table 4.1

Source	Pollutant	Source Type	Empirical Equation	Parameters
Overall Mine	SPM	Area	E=[u0.4a0.2{9.7+0.01p +b/(4+0.3b)}]	 u = Wind speed(m/s); p = Mineral production (Mt/yr); b = Overburden handling (Mm³/yr); a = Lease area(km²); E = Emission rate(g/s).
Overall Mine	SO ₂	Area	E=a0.14{u/(1.83+0.93u)} [{p/(0.48+0.57p)} +{b/(14.37+1.15b)}]	 u = Wind speed(m/s); p = Mineral production (Mt/yr); b = Overburden handling (Mm³/yr); a = Lease area(km²); E = Emission rate(g/s).
Overall Mine	NOx	Area	E=a0.25{u/(4.3+32.5u)} [1.5p+{b/(0.06+0.08b)}]	 u = Wind speed(m/s); p = Mineral production (Mt/yr); b= Overburden handling (Mm³/yr); a = Lease area(km²); E = Emission rate(g/s).

Table 4.1 Empirical Formula for Emission	Rate from Overall Mine
--	------------------------

The emission rate thus calculated using the empirical formula is used as one of the inputs in the AERMOD modelling. As the SPM emission calculation for overall mine is not

considering pollution control measures, one-third of the SPM value is taken for derivation of PM_{10} keeping in mind that proper control measures are followed. It is important to note that PM_{10} emission rate is derived from the SPM estimation in the background that PM_{10} constitutes 52% of SPM emission. The PM_{10} , SO₂ and NO_X emission results have been given in Table 4.2.

Activity	Pollutant	Calculated	Lease Area in	Calculated
Activity	Ponutani	Value (g/s)	m ²	Value (g/s/m ²)
Overall Mine	PM _{2.5}	0.0258064431	18700	1.38002E-06
Overall Mine	PM ₁₀	0.0393613063	18700	2.10488E-06
Overall Mine	SO_2	0.1222278089	18700	6.53625E-06
Overall Mine	NO _X	0.0122618777	18700	6.55715E-07

 Table 4.2 Estimated Emission Rate

4.4.1.2 Frame work of Computation & Model details

By using the above-mentioned inputs, Ground Level Concentrations (GLC) due to the quarrying activities have been estimated to know the incremental concentration in ambient air quality and impact in the study area. The model was used to predict the impact on the ambient air environment at each receptor at various localities within 5 km radius around the project site and the maximum incremental GLC at the project site. All the prediction models in Figures 4.1- 4.4 shows the maximum concentrations of PM_{2.5}, PM₁₀, SO₂ and NO_x, close to the proposed project site due to low to moderate wind speeds.

4.4.1.3 Modelling of Incremental Concentration

The air borne particulate matter such as PM_{10} and $PM_{2.5}$ generated by quarrying operation, transportation, and wind erosion of the exposed areas and emissions of sulphur dioxide (SO₂) and oxides of nitrogen (NOx) due to excavation and loading equipment and vehicles plying on haul roads are the significant air pollutants arising from mining operation, leading to an adverse impact on the ambient air environment in and around the project area. Anticipated incremental concentration and net increase in emissions due to quarrying activities is predicted by AERMOD Software and the incremental values of the air pollutants were added to the base line data monitored at the proposed site to predict total GLC of the pollutants.

4.4.1.4 Model Results

The post project Resultant Concentrations of PM10, PM2.5, SO2 & NOX (GLC) is given in the table shown below:

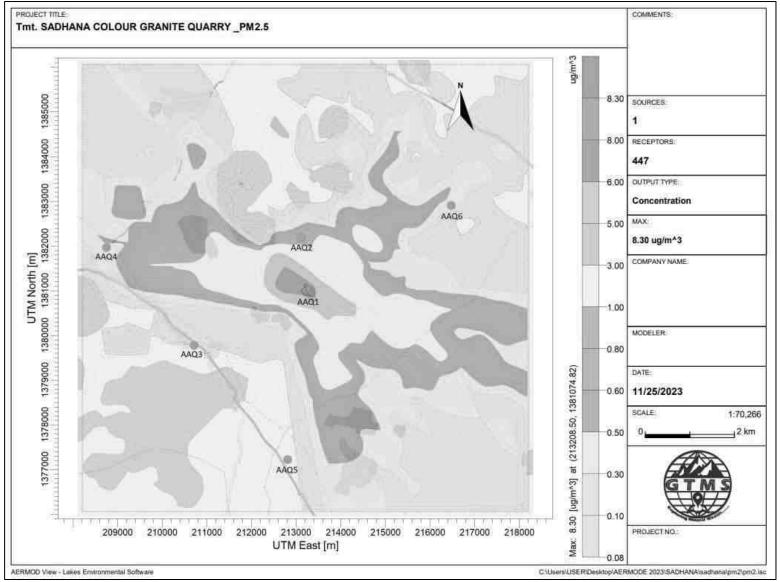


Figure 4.1 Predicted Incremental Concentration of PM_{2.5}

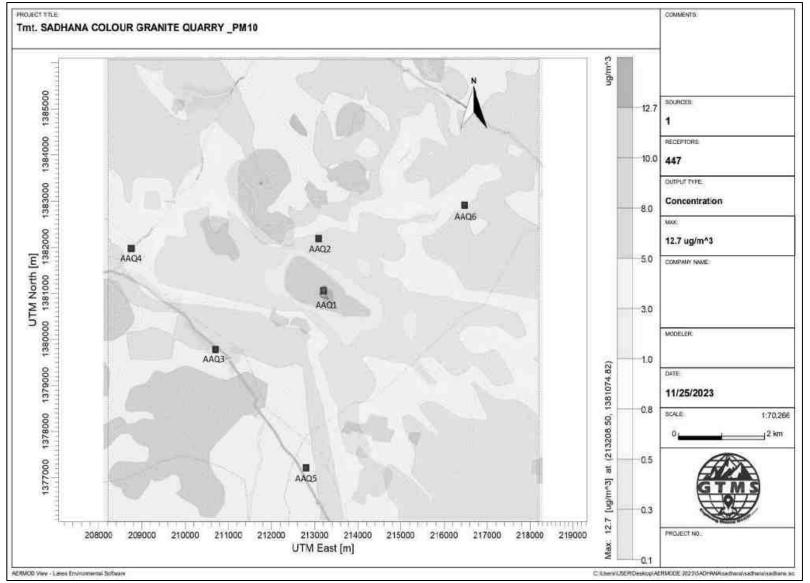


Figure 4.2 Predicted Incremental Concentration of PM₁₀

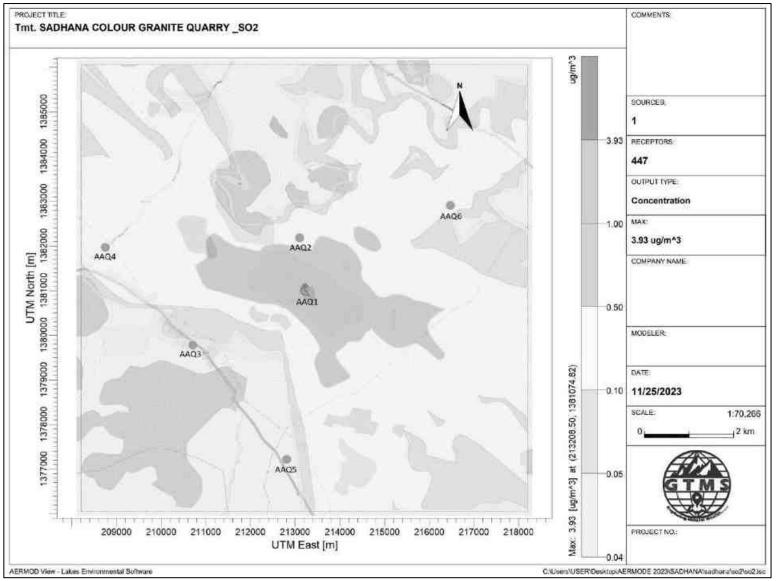


Figure 4.3 Predicted Incremental Concentration of SO₂

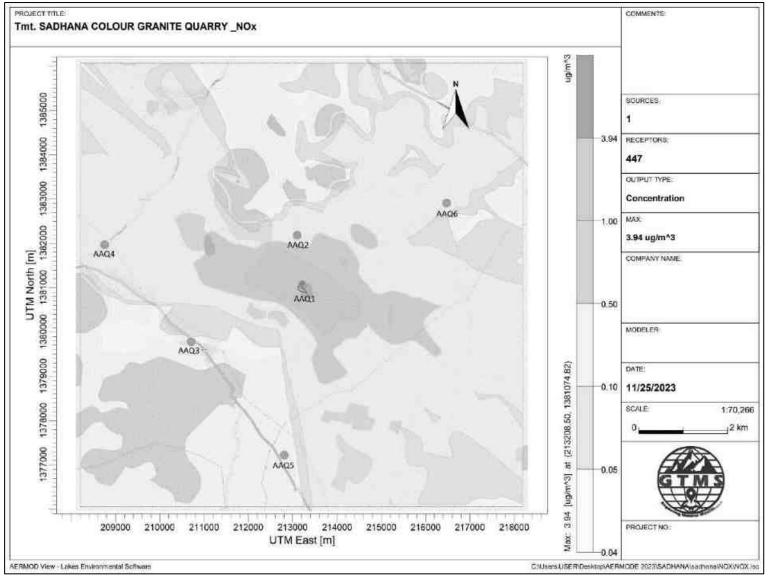


Figure 4.4 Predicted Incremental Concentration of NO_x

	to a	8		PM _{2.5} concentrations(µg/m ³)				• of	ce
Station ID	Distance to core area	Direction	Baseline	Predicted	Total	Comparison against air quality standard (60 μg/m ³)	Magnitude of change (%)	Significance	
AAQ1			17.2	8.3	25.5		48.3		
AAQ2	1.08	N	15.0	1	16	ard	6.7	ant	
AAQ3	2.70	SW	19.8	0	19.8	Below standard	0.0	significant	
AAQ4	4.46	NW	21.3	0.5	21.8	s MC	2.3	sig1	
AAQ5	3.71	SSW	20.3	0	20.3	Bel	0.0	Not	
AAQ6	3.72	NE	17.4	0.5	17.9		2.9		

Table 4.3 Incremental & Resultant GLC of PM_{2.5}

Table 4.4 Incremental & Resultant GLC of PM₁₀

D	to a	c	PM ₁₀	concentratio	ns(µg/m ³)	on y I	e of %)	lce
Station ID	Distance to core area	Direction	Baseline	Predicted	Total	Comparison against air quality standard (100 µg/m ³)	Magnitude of change (%)	Significance
AAQ1			38.5	12.7	51.2		33.0	
AAQ2	1.08	N	39.1	3	42.1	ard	7.7	ant
AAQ3	2.70	SW	41.3	0	41.3	standard	0.0	significant
AAQ4	4.46	NW	41.8	0.8	42.6	s wo	1.9	t sigı
AAQ5	3.71	SSW	42.5	0	42.5	Below	0.0	Not
AAQ6	3.72	NE	34.1	0.8	34.9		2.3	

Table 4.5 Incremental & Resultant GLC of SO₂

0	0 e	ſ	SO ₂ c	oncentra	tions(µg/m ³)		; of ()	ce
Station ID	Distance to core area	Direction	Baseline	Predicted	Total	Comparison against air quality standard (80 μg/m ³)	Magnitude o change (%)	Significance
AAQ1			11.7	3.93	15.63		33.6	
AAQ2	1.08	N	11.0	0.5	11.5	ard	4.5	ant
AAQ3	2.70	SW	16.9	0	16.9	Below standard	0.0	Not significant
AAQ4	4.46	NW	17.0	0.5	17.5	ow s	2.9	t sigi
AAQ5	3.71	SSW	17.5	0	17.5	Bel	0.0	Not
AAQ6	3.72	NE	9.4	0.5	9.9		5.3	

	(NO _x con	NOx concentrations(µg/m ³)		lity	f	
Station ID	Distance to core area (km)	Direction	Baseline	Predicted	Total	Comparison Against air quality standard (80 μg/m ³)	Magnitude of change (%)	Significance
AAQ1			17.3	3.94	21.24		22.8	
AAQ2	1.08	N	17.0	0.5	17.5	ard	2.9	ant
AAQ3	2.70	SW	22.0	0	22	Below standard	0.0	Not significant
AAQ4	4.46	NW	21.3	0.5	21.8	IS MC	2.3	sigr
AAQ5	3.71	SSW	20.3	0	20.3	Belo	0.0	Not
AAQ6	3.72	NE	15.8	0.5	16.3		3.2	

Table 4.6 Incremental & Resultant GLC of NOx

From the resultant of cumulative concentration i.e., background + incremental, concentration of pollutants in all the receptor locations without effective mitigation measures are still within the prescribed NAAQ limits of 100, 60, 80 and $80\mu g/m^3$ for PM₁₀, PM_{2.5}, SO₂ and NO_x, respectively. By adopting suitable mitigation measures, the pollutant levels in the atmosphere can be further being controlled.

4.4.2 Common Mitigation Measures

Drilling

To control dust at source, wet drilling will be practiced. Where there is a scarcity of water, suitably designed dust extractor will be provided for dry drilling along with dust hood at the mouth of the drill-hole collar.

Haul Road & Transportation

- Water will be sprinkled on haul roads, Loading Points twice a day to avoid dust generation during transportation
- Transportation of material will be carried out during day time and material will be covered with tarpaulin
- The speed of tippers plying on the haul road will be limited below 20 km/hr to avoid generation of dust.
- Main source of gaseous pollution will be from vehicle used for transportation of mineral; therefore, weekly maintenance of machines improves combustion process & makes reduction in the pollution.
- ✤ The un-metalled haul roads will be compacted weekly before being put into use.

- Over loading of tippers will be avoided to prevent spillage.
- ✤ It will be ensured that all transportation vehicles carry a valid PUC certificate.
- Grading of haul roads and service roads to clear accumulation of loose materials.

Green Belt

- Planting of trees all along main mine haul road and regular grading of haul roads will be practiced to prevent the generation of dust due to movement of dumpers/trucks
- ✤ Green belt of adequate width will be developed around the project area

Occupational Health

- Dust mask will be provided to the workers and their use will be strictly monitored
- Annual medical check-ups, trainings and campaigns will be arranged to ensure awareness about importance of wearing dust masks among all mine workers & tipper drivers
- Ambient Air Quality Monitoring will be conducted six months once to assess effectiveness of mitigation measures proposed

4.5 NOISE ENVIRONMENT

Noise pollution is mainly due to operation like drilling & blasting (Occasionally) and plying of trucks & HEMM. These activities will not cause any problem to the inhabitants of this area because there is no human settlement in close proximity to the project area. Noise modelling has been carried out considering blasting and compressor operation (drilling) and transportation activities. Predictions have been carried out to compute the noise level at various distances around the working pit due to these major noise-generating sources.

Noise at a point generates spherical waves, which are propagated outwards from the source through the air at a speed of 1,100 ft/sec, with the first wave making an ever-increasing sphere with time. As the wave spreads the intensity of noise diminishes as the fixed amount of energy is spread over an increasing surface area of the sphere. The assumption of the model is based on point source relationship i.e., for every doubling of the distance the noise levels are decreased by 6 dB (A).

For hemispherical sound wave propagation through homogeneous loss free medium, one can estimate noise levels at various locations at different sources using model based on first principle.

$Lp2 = Lp1 - 20 \log (r2/r1) - Ae1, 2$

Where:

Lp₁& Lp₂ are sound levels at points located at distances r_1 & r_2 from the source.

 $Ae_{1,2}$ is the excess attenuation due to environmental conditions. Combined effect of all sources can be determined at various locations by logarithmic addition.

Lp total = $10 \log \{10(Lp1/10) + 10(Lp2/10) + 10(Lp3/10) +\}$

4.5.1 Anticipated Impact

Attenuation due to Green Belt has been taken to be 4.9 dB (A). The inputs required for the model are:

- Source data
- Receptor data
- Attenuation factor

Source data has been computed taking into account of all the machinery and activities used in the mining process. Same has been listed in Table 4.7.

S.No.	Machinery /	Impact on	Noise Produced in dB(A) at 50 ft
	Activity	Environment	from source*
1	Jack Hammer	Yes	88
2	Compressor	No	81
3	Excavator	No	85
4	Tipper	No	84
]	Total Noise Produced	91.22

Table 4.7 Activity and Noise Level Produced by Machinery

*50 feet from source = 15.24 meters

Source: U.S. Department of Transportation (Federal Highway Administration) – Construction Noise Handbook

The total noise to be produced by mining activity is calculated to be 91.22 dB (A). Therefore, we have considered equipment and operation noise levels (max) to be approx. 91.22 dB (A) for noise prediction modelling. The results of noise prediction modelling are shown in Table 4.8.

 Table 4.8 Predicted Noise Incremental Values

Noise Monitoring Location	Distance From Project Site(m)	Baseline Noise Level (dBA)m During Day Time	Predicted Noise Level(dBA)	Total(dBA)
Core	100	37.3	39.38	41.47
Bagimanoor	420	43.2	26.91	43.30
Jagadevi	2700	45.6	10.75	45.60

Jagadevi	4460	45.8	6.39	45.80
Billakottai	3710	45.4	7.99	45.40
Sakilnatham	3720	39.5	7.97	39.50
NAAQ Standards	Industrial Day Residential D		A) & Night Time	

The incremental noise level is found within the range of 39.38 dB (A) in core zone and 7.97 – 18.71 dB (A) in Buffer zone. The noise level at different receptors in buffer zone is lower due to the distance involved and other topographical features adding to the noise attenuation. The resultant Noise level due to monitored values and calculated values at the receptors are based on the mathematical formula considering attenuation due to several factors including ground reflection, atmosphere, wind speed, temperature, trees, and buildings as 35.5 dB (A), the barrier effect. From the above table, it can be seen that the ambient noise levels at all the locations near habitations are within permissible limits of Residential Area (buffer zone) as per THE NOISE POLLUTION (REGULATION AND CONTROL) RULES, 2000(The Principal Rules were published in the Gazette of India, vide S.O.123(E), dated 14.2.2000 and subsequently amended vide S.O. 1046(E), dated 22.11.2000, S.O. 1088(E), dated 11.10.2002, S.O. 1569 (E), dated 19.09.2006 and S.O. 50 (E) dated 11.01.2010 under the Environment(Protection) Act, 1986.).

4.5.2 Mitigation measures for Control of Noise

The following noise mitigation measures are proposed for control of Noise

- Usage of sharp drill bits while drilling which will help in reducing noise;
- Proper maintenance, oiling and greasing of machines will be done every week to reduce generation of noise;
- Provision of sound insulated chambers for the workers working on machines (HEMM) producing higher levels of noise;
- Silencers / mufflers will be installed in all machineries;
- Green Belt will be developed around the project areas and along the haul roads. The plantation minimizes propagation of noise;
- Personal Protective Equipment (PPE) like ear muffs/ear plugs will be provided to the operators of HEMM and persons working near HEMM and their use will be ensured though training and awareness.
- Regular medical check-up and proper training to personnel to create awareness about adverse noise level effects

4.5.3 Ground Vibrations

Major source of ground vibrations due to mining activities is blasting. In this mining project, no explosives are proposed to break the rocks. Instead, cracking powder has been proposed for cracking the solid rock along line of drilling. Therefore, it is not necessary to calculate peak particle velocity.

4.6 ECOLOGY AND BIODIVERSITY

4.6.1 Impact on Ecology and Biodiversity

- There shall be negligible air emissions or effluents from the project site. During loading the truck, dust generation will be likely. This shall be a temporary effect and not anticipated to affect the surrounding vegetation significantly
- Most of the land in the buffer area is undulating terrain with crop lands, grass patches and small shrubs. Hence, there will be no effect on flora of the region.
- A total of 17 species belonging to 12 families have been recorded from the mining lease area. 2 trees, 6 shrubs and 9 herbs were identified. The survival rate of uprooted trees is 30% Quarry so instead of one tree 10 saplings are bought and planted in 7.5 conservation zone.
- Carbon released from quarrying machineries and tippers during quarrying would be 872 kg per day, 235386 kg per year and 1176932 kg over five years, as provided in Table 4.9.

	Per day	Per year	Per five years
Fuel consumption of excavator	63	17041	85207
Fuel consumption of tipper	262	70789	353947
Total fuel consumption in liters	325	87831	439154
Co ₂ emission in kg	872	235386	1176932

4.6.2 Mitigation Measures on Flora

- During conceptual stage, the top bench will be re-vegetated by planting local /native species and lower benches will be converted into rainwater harvesting structure following completion of mining activities, which will replace habitat resources for fauna species in this locality over a longer time.
- Existing roads will be used; new roads will not be constructed to reduce impact on flora.

Carbon Sequestration

- To mitigate carbon emission due to mining activities, we recommend planting trees around the quarry to offset the carbon emission during quarrying. A tree can sequester 22418 kg of carbon per year. Therefore, we recommend planting large number of trees around the quarry and near school campuses, government wasteland, roadsides etc.
- As per the greenbelt development plan as recommended by SEAC (Table 4.13), about 935 trees will be planted within three months from the beginning of mining. These trees, when grown up would sequester carbon of about 8874 kg of the total carbon, as provided in Table 4.10.

CO ₂ sequestration in kg	83	22418	112088	
Remaining CO ₂ not sequestered in kg	789	212969	1064845	
Trees required for environmental compensation	8874			
Area required for environmental compensation in hectares 18				
Greenbelt Development				

Table 4.10 CO2 Sequestration

The main objective of the green belt is to provide a barrier between the source of pollution and the surrounding areas. In order to compensate the loss of vegetation cover, it is suggested to carry out afforestation program mainly inside and outside of the lease area in different phases. This habitat improvement program would ensure the faunal species to re-colonize and improve the abundance status in the core zone. Greenbelt development plan and budget required for green belt development plan are given in Tables 4.11-4.13. For greenbelt development, species are recommended, as shown in Table 4.11 on the basis of:

- * Natural growth of existing species and survival rate of various species.
- Suitability of a particular plant species for a particular type of area.
- Creating of biodiversity.
- Fast growing, thick canopy copy, perennial and evergreen large leaf area.
- Efficient in absorbing pollutants without major effects of natural growth.

S. No.	Botanical Name of the Plant	Family Name	Common Name	Category	Dust Capturing Efficiency Features	
1	Azadirachta indica	Meliaceae	Neem, Vembu	Tree	Well distinct thick	
2	Techtona grandis	Lamiaceae	Teak	Tree	at both the layer	
3	Polyalthia longifolia	Annonaceae	Nettilingam	Tree	Well distinct in Palisade & Spongy	

Table 4.11 Recommended Species for Greenbelt Development Plan

4	Albizia lebbeck	Fabaceae	Vagai	Tree	parenchyma.
5	Delonix regia	Fabaceae	Cemmayir- konrai	Tree	Spongy parenchyma is
6	Bauhinia racemosa	Fabaceae	Aathi	Tree	present at lower
7	Cassia fistula	Fabaceae	Sarakondrai	Tree	epidermis Many
8	Aegle marmelos	Rutaceae	Vilvam	Tree	vascular bundles
9	Pongamia pinnata	Fabaceae	Pungam	Tree	arranged almost parallel series
10	Thespesia populnea	Malvaceae	Puvarasu	Tree	paraner series

Table 4.12 Greenbelt Development Plan

	No. of trees proposed for plantation	No. of trees expected to survive @ 80%	Area to be covered(m ²)		
Plantation in the	Number of plants inside the mine lease area				
construction phase (3	374	299	3366		
months)	Number of plants outside the mine lease area				
monuloj	561	449	5049		
Total	935	748	8415		

Table 4.13 Budget for Greenbelt Development Plan

Activity	Plantation in the construction phase(3Months)	Cost	Capital Cost (Rs.)	Recuring Cost-per annum
Plantation inside the mine lease area (in safety margins)	374	Site clearance, preparation of land, digging of pits / trenches, soil amendments, transplantation of saplings @ 200 per plant (capital) for plantation inside the lease area and @ 30 per plant maintenance (recurring))"	74800	11220
Plantation outside the area	561	Avenue Plantation @ 300 per plant (capital) for plantation outside the lease area and @ 30 per plant maintenance (recurring)	168300	16830
	То	otal	2,43,100	28,050

Source: EMP budget

After complete extraction of mineral, the excavated pits will be allowed to collect rainwater and seepage water to serve as a reservoir to charge the nearby wells. Fish culture will also be attempted. A bund will be constructed around the pits. In order to minimize the impact of mining on the vegetation outside the mine lease area, it is recommended that adequate protection measures must be implemented. As mining involves movement of vehicles and increased anthropogenic activities, some of the areas can be fenced by involving local people and educating them about increased benefits of such activities.

4.6.3. Anticipated Impact on Fauna

- There is no Wildlife Sanctuary and Biosphere Reserve within 10 km radius of the project site.
- No rare, endemic & endangered species are reported in the buffer zone. However, during the course of mining, the management will practice scientific method of mining with proper Environmental Management Plan including pollution control measures especially for air and noise, to avoid any adverse impact on the surrounding wildlife.
- Fencing around all the proposed mine lease areas will be constructed to restrict the entry of stray animals.
- Green belt development will be carried out which will help in minimizing adverse impact on the flora found in the area.

4.6.3.2. Mitigation Measures

- Undertaking mitigative measures for conducive environment to the flora and fauna in consultation with Forest Department.
- Dust suppression system will be installed within mine and periphery of mine for proposed project
- Plantation around mine area will help in creating habitats for small faunal species and to create better environment for various fauna. Creating and developing awareness for nature and wildlife in the adjoining villages.

4.6.4. Impact on Aquatic Biodiversity

Mining activities will not disturb the existing aquatic ecology as there is no effluent discharge proposed from the Malt colour Granit quarry. There is no natural perennial surface water body within the mine lease area. Hence, aquatic biodiversity is not observed in the mine lease area.

4.6.5. Impact Assessment on Biological Environment

A detail of impact and assessments was mentioned in Table 4.12.

S. S.	Attributes	Assessment
1	Activities of the project affects the	No breeding and nesting site was identified
	breeding/nesting sites of birds and	in mining lease site. The fauna sighted
	animals	mostly migrated from buffer area.
2	Located near an area populated by rare	No endangered, critically endangered,
		vulnerable species sighted in core mining
	or endangered species	lease area.
3		Togarappalli R.F, 2.35 km SW
		Bargur R.F, 6.50km N
		Nandhibanda R.F,7.57km NE
	Proximity to national park/wildlife	Varatanapalli R.F,8.24km NW
	sanctuary/reserve forest /mangroves/	Baleguli II R.F,9.18km SW
	coastline/estuary/sea	Neralakotta R.F,10.29km NW
		No national park or eco-sensitive zone
		around 10km radius.
4	Proposed project restricts access to	No
	waterholes for wildlife	
5	Proposed mining project impact	No scheduled or threatened wildlife animal
	surface water quality that also provide	sighted regularly core in core area.
	water to wildlife	
6	Proposed mining project increase	Surface runoff management such as drains is
	siltation that would affect nearby	constructed properly so there will be no
	biodiversity area.	siltation affect in nearby mining area.
7	Risk of fall/slip or cause death to wild	No
	animals due to project activities	
8	The project release effluents into a	No water body near to core zone so chances
	water body that also supplies water to	of water become polluted is low.
	a wildlife	
9	Mining project effect the forest-based	No
	livelihood/ any specific forest product	
	on which local livelihood depended	
10	Project likely to affect migration routes	No migration route observed during
		monitoring period.

Table 4.14 Ecological Impact Assessments

11	Project likely to affect flora of an area,	No
	which have medicinal value	
12	Forestland is to be diverted, has carbon	There was no forest land diverted.
	high sequestration	
13	The project likely to affect wetlands,	Wetland was not present in near core Mining
	Fish breeding grounds, marine ecology	lease area. No breeding and nesting ground
		present in core mining area.

Table 4.15 Anticipated Impact of Ecology and Biodiversity

S. No.	Aspect Description	Likely Impacts on Ecology and Biodiversity (EB)	Impact Consequenc e - Probability Description / Justification	Significance	Mitigation Measures		
	Pre-Mining Phase						
1	Uprooting of	Site specific	Site possesses		No immediate		
	vegetation of	loss of	common floral (not		action required.		
	lease area	common	trees) species.		However,		
		floral	Clearance of these		Greenbelt		
		diversity	species will not result		/plantation will		
		(Direct	in loss of flora		be developed in		
		impact)			project site and		
		Site specific	Site supports only		in periphery of		
		loss of	common species,	ere	the project		
		associated	which use wide variety	Less severe	boundary,		
		faunal	of habitats of the buffer	Less	which will		
		diversity	zone reserve forest		improve flora		
		(Partial	area. So, there is no		and fauna		
		impact)	threat of faunal		diversity of the		
			diversity.		project area.		
		-Loss of	Site does not form				
		Habitat	Unique / critical				
		(Direct	habitat structure for				
		impact)	unique flora or fauna.				
	Mining Phase						

vere should not be
vere should not be
operated after
5PM.
Excavation of
dump and
transportation
work should
stop before
7PM.
ess All vehicles will
vere be certified for
appropriate
Emission levels.
More plantation
has been
suggested
Upgrade the
vehicles with
alternative fuel
such biodiesel,
methanol and
biofuel around
the mining area.

4.6.6 Impact on agriculture and horticulture crops in 1km Radius

- Problems to agricultural and horticulture land due to dust caused by movement of heavy vehicles.
- Soil erosion and sediment deposition in the nearby water bodies due to earthworks during the rainy season.
- The fugitive dust released from the mining operations may cause effect on the agricultural and horticulture land who are directly exposed to the fugitive dust.
- Dust from the quarries is likely to affect reproductive systems in nearby agricultural and horticulture lands.
- Dust from quarries can affect plant growth and reduce vegetable yields.

4.6.7 Mitigation Measures on agriculture and horticulture crops.

- The main objective of the green belt is to provide a barrier between the source of pollution and the surrounding areas. In order to compensate the loss of vegetation cover, it is suggested to carry out afforestation program mainly inside and outside of the lease area in different phases.
- It is a granite quarry, no explosives are used, there is no possibility of vibration and dust, thus there is no possibility of damage to the adjacent agricultural land.
- Quarry approach roads are sprayed with water 3 times a day to control dust. Thus, the damage to the nearby farmlands is controlled.
- ✤ A green belt will be created in 7.5m and 10m safety zone around the quarry to contain the dust from the quarry and prevent the dust from spreading to the adjacent agricultural land.
- Transportation of material will be carried out during day time and material will be covered with tarpaulin
- The speed of tippers plying on the haul road will be limited to < 20 km/hr to avoid generation of dust.</p>

4.7 SOCIO ECONOMIC ENVIRONMENT

The socio-economic impacts of mining are many. Impacts of a mine project may be positive or Negative. The adverse impacts attribute to physical displacement due to land acquisition, which is followed by loss of livelihood, mental agony, changes in social structure, and risk to food security etc., People are also directly affected due to pollution. Social Impact Assessment (SIA) is a process of analysis, monitoring and managing the social consequences of a project. Study on Socio-economic status has already been carried out using primary socioeconomic survey for generating the baseline data of Socio-economic status.

4.7.1 Anticipated Impact

From the primary Socio-economic survey & through secondary data available from established literature and census data 2011, it is found that there would be positive impact on Socio-economic condition of the nearby area. There is no habitation within 300 m of the proposed mining lease area. Therefore, no major impact is anticipated on the nearby habitation during the entire life of the mine.

4.7.2 Mitigation Measures

 Good maintenance practices will be adopted for plant machinery and equipment, which will help to avert potential noise problems

- Green belt will be developed in and around the project site as per Central Pollution Control Board (CPCB) guidelines
- Air pollution control measure will be taken to minimize the environmental impact within the core zone
- For the safety of workers, personal protective appliances like hand gloves, helmets, safety shoes, goggles, aprons, nose masks and ear protecting devices will be provided as per mines act and rules
- Benefit to the State and the Central governments through financial revenues by way of royalty, tax, duties, etc., from this project directly and indirectly
- From above details, the quarry operations will have highly beneficial positive impact in the area.

4.8 OCCUPATIONAL HEALTH AND SAFETY

Occupational health and safety hazards will occur during the operational phase of mining and primarily include the following:

- Respiratory hazards
- Noise
- Physical hazards
- Occupational Health Survey

4.8.1 Respiratory Hazards

Long-term exposure to silica dust may cause silicosis. The following measures are proposed:

- ✤ Cabins of excavators and tippers will be enclosed with AC and sound proof
- ✤ Use of personal dust masks will be made compulsory

4.8.2 Noise

Workers are likely to get exposed to excessive noise levels during mining activities.

The following measures are proposed for implementation

- The use of hearing protection will be enforced actively when the equivalent sound level over 8 hours reaches 85 dB(A), the peak sound levels reach 140 dB(C), or the average maximum sound level reaches 110 dB(A)
- No employee will be exposed to a noise level greater than 85 dB(A) for a duration of more than 8 hours per day without hearing protection
- Ear muffs provided will be capable of reducing sound levels at the ear to at least 85 dB(A)

Periodic medical hearing checks will be performed on workers exposed to high noise levels

4.8.3 Physical Hazards

The following measures are proposed for control of physical hazards

- Specific personnel training on work-site safety management will be taken up;
- Work site assessment will be done by rock scaling of each surface exposed to workers to prevent accidental rock falling and / or landslide, especially after blasting activities;
- Natural barriers, temporary railing, or specific danger signals will be provided along rock benches or other pit areas where work is performed at heights more than 2m from ground level.
- Maintenance of yards, roads and footpaths, providing sufficient water drainage and preventing slippery surfaces with an all-weather surface, such as coarse gravel will be taken up.

4.8.4 Occupational Health Survey

All the persons will undergo pre-employment and periodic medical examination. Employees will be monitored for occupational diseases by conducting general physical tests, audiometric tests, full chest, X-ray, lung function tests, spiro metric tests, periodic medical examination – yearly, Lung function/ Silicosis test – yearly, those who are exposed to dust and eye test.

Essential medicines will be provided at the site. The medicines and other test facilities will be provided at free of cost. The first aid box will be made available at the mine for immediate treatment. First aid training will be imparted to the selected employees regularly. The lists of first aid trained members shall be displayed at strategic places.

4.8.5 Post COVID Health Management Plan for Workers

The following Health Management plan will be strictly implemented in the Mines, Mines officials like Mines Manager and Foreman will be Act as a Controller of Health Management of the workers.

- Temperature will be checked to all the workers while arriving to work on each day
- If any persons/employees have fever of 100.4 or higher, chills, shortness of breath will be sent to Hospital and the persons will be employed after fourteen days
- All the persons inside the mine area instructed to wear fabric or disposable pleated masks covering Nose and Mouth
- Social distancing of 6 feet will be maintained all the time

Temporary Hand washing points will be installed near the working places, workers will be initiated to Wash hands frequently with soap and water for a minimum of 20 seconds and advised to avoid touching face. This is an essential contagion-control mechanism

4.8.6 Plastic Waste Management

As per the Tamil Nadu Government Order (Ms) No. 84 Environment and Forest (EC.2) Department Dated 25.06.2018 following kind of plastics will not be used in the mines area.

Use and throw away plastics such as carry bags, plastic bags, plastic sheets used for food wrapping, spreading, plastic plates, plastic coated tea cups and plastic tumblers will not be used in the mines.

Action Plan	Responsibility
All the employees will be checked for plastics before entering the quarry.	Watchman
Every week or month a meeting of workers under the chairmanship of the	Mine Foreman &
mine manager will be held to explain the disadvantages of plastic use.	Mining Mate
They will be advised not to bring plastic materials into the mines and those	Mines Manager
who are involved in such activities will not be allowed to work on the day	
of the snow.	
The miners will be provided with areca nut plates and mugs to help reduce	Mines owner
the use of plastics.	

Table 4.16 Action Plan

4.9 MINE CLOSURE

Mine closure plan is the most important environmental requirement in mineral mining projects. The mine closure plan should cover technical, environmental, social, legal and financial aspects dealing with progressive and post closure activities. The closure operation is a continuous series of activities starting from the decommissioning of the project.

Objective of Mine closure

- To create a productive and sustainable after-use for the site, acceptable to mine owners, regulatory agencies, and the public
- ✤ To protect public health and safety of the surrounding habitation
- ✤ To minimize environmental damage
- ✤ To conserve valuable attributes and aesthetics
- ✤ To overcome adverse socio-economic impacts.

4.9.1 Mine Closure criteria

The criteria involved in mine closure are discussed below:

4.9.1.1 Physical Stability

All anthropogenic structures, which include mine workings, buildings, rest shelters etc., remaining after mine decommissioning should be physically stable. They should present no hazard to public health and safety as a result of failure or physical deterioration and they should continue to perform the functions for which they were designed. The design periods and factors of safety proposed should take full account of extreme events such as floods, hurricane, winds or earthquakes, etc. and other natural perpetual forces like erosion, etc.

4.9.1.2 Chemical Stability

The solid wastes on the mine site should be chemically stable. This means that the consequences of chemical changes or conditions leading to leaching of metals, salts or organic compounds should not endanger public health and safety nor result in the deterioration of environmental attributes. If the pollutant discharges likely to cause adverse impacts is predicted in advance, appropriate mitigation measures like settling of suspended solids or passive treatment to improve water quality as well as quantity, etc. could be planned. Monitoring should demonstrate that there is no adverse effect of pollutant concentrations exceeding the statutory limits for the water, soil and air qualities in the area around the closed mine.

4.9.1.3 Biological Stability

The stability of the surrounding environment is primarily dependent upon the physical and chemical characteristics of the site, whereas the biological stability of the mine site itself is closely related to rehabilitation and final land use. Nevertheless, biological stability can significantly influence physical or chemical stability by stabilizing soil cover, prevention of erosion/wash off, leaching, etc.,

A vegetation cover over the disturbed site is usually one of the main objectives of the rehabilitation programme, as vegetation cover is the best long-term method of stabilizing the site. When the major earthwork components of the rehabilitation programme have been completed, the process of establishing a stable vegetation community begins. For re-vegetation, management of soil nutrient levels is an important consideration. Additions of nutrients are useful under three situations.

- Where the nutrient level of spread topsoil is lower than material in-situ e.g., for development of social forestry
- Where it is intended to grow plants with a higher nutrient requirement than those occurring naturally, e.g., planning for agriculture
- Where it is desirable to get a quick growth response from the native flora during those times when moisture is not a limiting factor e.g., development of green barriers
- The Mine closure plan should be as per the approved mining plan. The mine closure is a part of approved mining plan and activities of closure shall be carried out as per the process described in mine closure plan (Annexure III).

CHAPTER V

ANALYSIS OF ALTERNATIVES (TECHNOLOGY AND SITE) 5.0 INTRODUCTION

Consideration of alternatives to a proposed project is a requirement of EIA process. During the scoping process, alternatives to a proposed project can be considered or refined, either directly or by reference to the key issues identified. A comparison of alternatives helps to determine the best method of achieving the project objectives with minimum environmental impacts or indicates the most environmentally friendly and cost-effective options.

5.1 FACTORS BEHIND THE SELECTION OF PROJECT SITE

The proposed project is site specific and has the following advantages:

- The mineral deposit occurs in a non-forest area.
- There is no habitation within the project area; hence no R & R issues exist.
- There is no river, stream, nallah and water bodies in the applied mine lease area.
- Availability of skilled, semi-skilled and unskilled workers in this region.
- All the basic amenities such as medical, firefighting, education, transportation, communication and infrastructural facilities are well connected and accessible.
- The mining operations will not intersect the ground water level. Hence, no impact on ground water environment.
- As the proposed project area falls in seismic zone II, there is no major history of landslides, earthquake, subsidence etc., recorded in the past history.

5.2 ANALYSIS OF ALTERNATIVE SITE

No alternatives are suggested as the mine site is mineral specific.

5.3 FACTORS BEHIND SELECTION OF PROPOSED TECHNOLOGY

The proposed mining lease areas have following advantages:

- As the mineral deposition is homogeneous and batholith formation, opencast method of working is preferred over underground method.
- The material will be loaded with the help of excavators into tractors/tippers and transported to the need by customers.
- Semi-skilled labours fit for quarrying operations are easily available around the nearby villages.

5.4 ANALYSIS OF ALTERNATIVE TECHNOLOGY

Open cast mechanized method has been selected for this project. This technology is having least gestation period, economically viable, safest and less labour intensive. The method has inbuilt flexibility for increasing or decreasing the production as per market condition.

CHAPTER VI

ENVIRONMENTAL MONITORING PROGRAMME

6.0 GENERAL

The monitoring and evaluation of environmental parameters indicates potential changes occurring in the environment, which paves way for implementation of rectifying measures wherever required to maintain the status of the natural environment. Evaluation is also a very effective tool to judge the effectiveness or deficiency of the measures adopted and provides insight for future corrections. The main objective of environmental monitoring is to ensure that the obtained results in respect of environmental attributes and prevailing conditions during operation stage are in conformity with the prediction during the planning stage. In case of substantial deviation from the earlier prediction of results, this forms as base data to identify the cause and suggest remedial measures. Environmental monitoring is mandatory to meet compliance of statutory provisions under the Environment (Protection) Act, 1986, relevant conditions regarding monitoring covered under EC orders issued by the SEIAA-TN as well as the conditions set forth under the order issued by Tamil Nadu Pollution Control Board while granting CTE/CTO.

6.1 METHODOLOGY OF MONITORING MECHANISM

Implementation of EMP and periodic monitoring will be carried out by respective project proponents. A comprehensive monitoring mechanism has been devised for monitoring of impacts due to proposed project; Environmental protection measures like dust suppression, control of noise and blast vibrations, maintenance of machinery and vehicles, housekeeping in the mine premises, plantation, implementation of Environmental Management Plan and environmental clearance conditions will be monitored by the respective mine management. On the other hand, implementation of area level protection measures like green belt development, environmental quality monitoring etc., are taken up by a senior executive who reports to their Mine Management.

An Environment monitoring cell (EMC) will be constituted to monitor the implementation of EMP and other environmental protection measures in the proposed quarry. The responsibilities of this cell will be:

- Implementation of pollution control measures
- ✤ Monitoring programme implementation
- Post-plantation care
- ✤ To check the efficiency of pollution control measures taken
- ✤ Any other activity as may be related to environment

✤ Seeking expert's advice when needed.

The environmental monitoring cell will co-ordinate all monitoring programs at site and data thus generated will be regularly furnished to the State regulatory agencies as compliance status reports.

The sampling and analysis report of the monitored environmental attributes will be submitted to the Tamil Nadu Pollution Control Board (TNPCB) at a frequency of half-yearly and yearly by the proposed project proponent. The half-yearly reports are submitted to Ministry of Environment and Forest, Regional Office and SEIAA-TN as well.

The sampling and analysis of the environmental attributes will be as per the guidelines of Central Pollution Control Board (CPCB)/Ministry of Environment, Forest and Climate Change (MoEF & CC). The Environmental Monitoring Cell will be formed for the proposed project. The structure of the cell will be as shown in Figure 6.1.

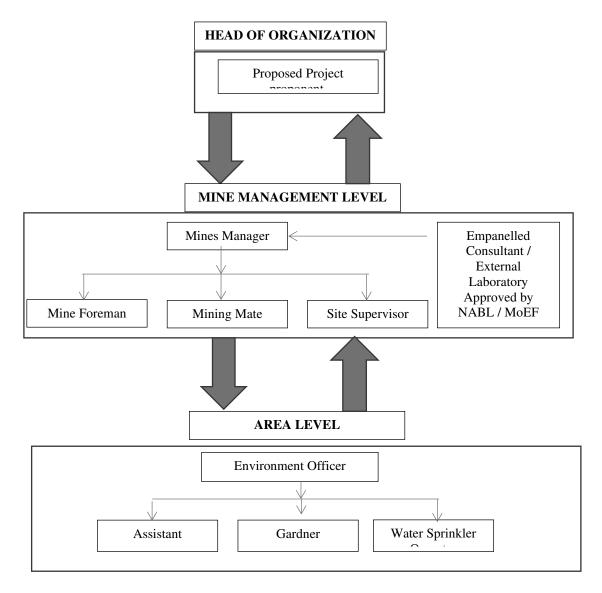


Figure 6.1 Proposed environmental monitoring chart

6.2 IMPLEMENTATION SCHEDULE OF MITIGATION MEASURES

The mitigation measures proposed in chapter IV will be implemented so as to reduce the impact on the environment due to the operations of the proposed project. Implementation schedule of mitigation measures is given in Table 6.1.

S. No.	Recommendations	Time Period	Schedule
1	Land Environment Control Measures	Before commissioning of the project	Immediately after the commencement of project
2	Soil Quality Control Measures	Before commissioning of the project	Immediately after the commencement of project
3	Water Pollution Control Measures	Before commissioning of the project and along with mining operation	Immediately and as project progress
4	Air Pollution Control Measures	Before commissioning of the project and along with mining operation	Immediately and as project progress
5	Noise Pollution Control measures	Before commissioning of the project and along with mining operation	Immediately and as project progress
6	Ecological Environment	Phase wise implementation every year along with mine operations	Immediately and as project progress

Table 6.1 Implementation Schedule for Proposed Project

6.3 MONITORING SCHEDULE AND FREQUENCY

Monitoring shall confirm that commitments are being met. This may take the form of direct measurement and recording of quantitative information, such as amounts and concentrations of discharges, emissions and wastes, for measurement against statutory standards. Monitoring may include socio-economic interaction, through local liaison activities or even assessment of complaints.

The environmental monitoring will be conducted in the mine operations as follows:

- ✤ Air quality
- ✤ Water and wastewater quality
- ✤ Noise levels

- ✤ Soil quality and
- ✤ Greenbelt development

The details of proposed monitoring schedule have been provided in Table 6.2.

S.	Environment	I a sati su	Mon	itoring	Demonsterne
No.	Attributes	Location	Duration	Frequency	Parameters
1	Air Quality	2 Locations (1 Core & 1 Buffer)	24 hours	Once in 6 months	Fugitive Dust, PM _{2.5} , PM ₁₀ , SO ₂ and NO _x .
2	Meteorology	At mine site before start of Air Quality Monitoring & IMD Secondary Data	Hourly / Daily	Continuous online monitoring	Wind speed, Wind direction, Temperature, Relative humidity and Rainfall
3	Water Quality Monitoring	2 Locations (1SW & 1 GW)	-	Once in 6 months	Parameters specified under IS:10500, 1993 & CPCB Norms
4	Hydrology	Water level in open wells in buffer zone around 1 km at specific wells	_	Once in 6 months	Depth in m BGL
5	Noise	2 Locations (1 Core & 1 Buffer)	Hourly – 1 Day	Once in 6 months	Leq, Lmax, Lmin, Leq Day & Leq Night
6	Vibration	At the nearest habitation (in case of reporting)	_	During blasting operation	Peak particle velocity
7	Soil	2 Locations (1 Core & 1 Buffer)	_	Once in six months	Physicalandchemicalcharacteristics
8	Greenbelt	Within the project area	Daily	Monthly	Maintenance

Table 6.2 Proposed Monitoring Schedule Post EC for the Proposed Quarry

Source: Guidance of manual for mining of minerals, February 2010

6.4 BUDGETARY PROVISION FOR ENVIRONMENT MONITORING PROGRAM

The cost in respect of monitoring of environmental attributes, parameter to be monitored, sampling/monitoring locations with frequency and cost provision against each proposal is shown in Table 6.3. Monitoring work will be outsourced to external laboratory approved by NABL / MoEF. The proposed recurring cost for Environmental Monitoring Programme is Rs **2,95,000** /- per annum for the proposed project site.

S. No.	Parameter	Capital Cost	Recurring Cost per annum
1	Air Quality	-	Rs 60,000/-
2	Meteorology	-	Rs 15,000/-
3	Water Quality	-	Rs 20,000/-
4	Water Level Monitoring		Rs 10,000/-
5	Soil Quality	-	Rs 20,000/-
6	Noise Quality	-	Rs 10,000/-
7	Vibration Study	-	Rs 1,50,000/-
8	Greenbelt	-	Rs 10,000/-
	Total	-	Rs 2,95,000 /-

Table 6.3 Environment Monitoring Budget

Source: Field Data

6.5 REPORTING SCHEDULES OF MONITORED DATA

The monitored data on air quality, water quality, noise levels and other environmental attributes will be periodically examined by the Cluster Mine Management Coordinator and Respective Head of Organization for taking necessary corrective measures. The monitoring data will be submitted to Tamil Nadu State Pollution Control Board in the Compliance to CTO Conditions & environmental audit statements every year to MoEF & CC and Half-Yearly Compliance Monitoring Reports to MoEF & CC Regional Office and SEIAA.

Periodical reports to be submitted to:

- ✤ MoEF & CC Half yearly status report
- TNPCB Half yearly status report
- Department of Geology and Mining: quarterly, half yearly annual reports

Besides the Mines Manager/Agent of respective project will submit the periodical reports to:

- Director of mines safety
- ✤ Labour enforcement officer
- Controller of explosives as per the norms stipulated by the department.

CHAPTER - VII

ADDITIONAL STUDIES

7.0 GENERAL

The following Additional Studies were done as per items identified by project proponent and items identified by regulatory authority. And items identified by public and other stakeholders will be incorporated after Public Hearing.

- Public Consultation
- Risk Assessment
- Disaster Management Plan
- Open Pit Slope Stability Analysis
- CAG Action Plan

7.1 RISK ASSESSMENT FOR PROPOSED PROJECT

The methodology for the risk assessment has been based on the specific risk assessment guidance issued by the Directorate General of Mine Safety (DGMS), Dhanbad, vide Circular No.13 of 2002, dated 31st December, 2002. The DGMS risk assessment process is intended to identify existing and probable hazards in the work environment and all operations and assess the risk levels of those hazards in order to prioritize those that need immediate attention. Further, mechanisms responsible for these hazards are identified and their control measures, set to timetable are recorded along with pinpointed responsibilities.

The whole quarry operation will be carried out under the direction of a qualified Competent Mine manager holding certificate of competency to manage a metalliferous mine granted by the DGMS, Dhanbad. Risk Assessment is all about prevention of accidents and to take necessary steps to prevent it from happening. Factors of risks involved due to human induced activities in connection with mining & allied activities with detailed analysis of causes and control measures for the mine is given in below Table 7.1.

S.	Risk factors	Causes of risk	Control measures
No.			
1	Accidents due to explosives and heavy mining machineries	Improper handling and unsafe working practice	 All safety precautions and provisions of Mine Act, 1952, Metalliferous Mines Regulation, 1961 and Mines Rules, 1955 will be strictly followed during all mining operations; Entry of unauthorized persons will be prohibited; Firefighting and first-aid provisions in the mine office complex and mining area; Provisions of all the safety appliances such as safety boot, helmets, goggles etc. will be made available to the employees and regular check for their use Working of quarry, as per approved plans and regularly updating the mine plans; Cleaning of mine faces shall be daily done in order to avoid any overhang or undercut; Handling of explosives, charging and firing shall be carried out by competent persons only under the supervision of a Mine Manager; Maintenance and testing of all mining equipment as per manufacturer guidelines.
2	OB / Waste Dump	Sliding of benches Height and slope of the benches Drainage facilities	 Dumps benches are maintained with proper 3 m height and 37° slope to prevent slope failure and terraced. Dumping in the waste dump in layers and dozing daily. Vegetation of the top and slopes of the dump to prevent erosion and providing water drainage channels

Table 7.1 Risk Assessment & Control measures for Proposed Project

and dump ar	roper drainage facilities in mine
una aump u	rea.
	n of retaining wall around dump
	sliding of material.
	ins to be made around OB dump
area	
	ting procedure established for
Wire Saw and unsafe drilling (SO)	P) will be strictly followed.
Cutting practices • Only trained	d operators will be deployed.
Due to high• No drilling	shall be commenced in an area
pressure of where shot	ts have been fired until the
compressed air, blaster/blast	ing foreman has made a
hoses may burst thorough Ex	amination of all places,
Drill Rod may Drill& Wire	e saw operator shall examine the
break drilling and	wire saw equipment and satisfy
himself	
Drilling &	cutting operations shall not be
carried on si	imultaneously on the benches at
places direct	tly one above the other.
	preventive maintenance and
	t of worn-out accessories in the
	and drill equipment and wire
	ent as per operator manual.
	d wire saw unit shall be provided
	rilling and cutting arrangement
	5 5 5
	ll be maintained in efficient
working in c	
	all regularly use all the personal
protective ed	
	num charge per delay and by
vibration, Noise optimum bla	ast hole pattern, vibrations will
and dust. Improper be controlle	ed within the permissible limit
charging, and blast car	n be conducted safely.
stemming &	

	Blasting/ fining ofblastholesVibrationduetomovementofvehicles	 SOP for Charging, Stemming & Blasting/Firing of Blast Holes will be followed by blasting crew during initial stage of operation Shots are fired during daytime only.
		 All holes charged on any one day shall be fired on the same day. The danger zone is and will be distinctly demarcated (by means of red flags)
5 Transportation	Potential hazards and unsafe workings contributing to accident and injuries Overloading of material While reversal & overtaking of vehicle Operator of truck leaving his cabin when it is loaded.	 Before commencing work, drivers personally check the dumper/truck/tipper for oil(s), fuel and water levels, tyre inflation, general cleanliness and inspect the brakes, steering system, warning devices including automatically operated audio-visual reversing alarm, rear view mirrors, side indicator lights etc., are in good condition. Not allow any unauthorized person to ride on the vehicle nor allow any unauthorized person to ride on the vehicle nor should be kept at all corners All vehicles should be fitted with reverse horn with one spotter at every tipping point Loading according to the vehicles as per operator manual
6 Natural calamities	Unexpected happenings	 Escape Routes will be provided to prevent inundation of storm water Garland drains will be provided at the toe of dump Fire Extinguishers & Sand Buckets
7 Failure of Mine Benches and Pit Slope	Slope geometry, Geological structure	Ultimate or over all pit slope shall be below 60° and each bench height shall be 5m height.

7.2 DISASTER MANAGEMENT PLAN FOR PROPOSED PROJECT

The Disaster Management Plan is aimed to ensure safety of life, protection of environment, protection of installation, restoration of production and salvage operations in this same order of priorities.

The objective of the Disaster Management Plan is to make use of the combined resources of the mine and the outside services to achieve the following:

- Effect the rescue and medical treatment of casualties;
- Safeguard other people;
- Minimize damage to property and the environment;
- Initially contain and ultimately bring the incident under control;
- Secure the safe rehabilitation of affected area; and
- Preserve relevant records and equipment for the subsequent inquiry into the cause and circumstances of the emergency

It is to optimize operational efficiency to rescue rehabilitation and render medical help and to restore normalcy. To tackle the consequences of a major emergency inside the mines or immediate vicinity of the mines, a disaster management plan must be formulated, and this planned emergency document is called "Disaster Management Plan".

In case a disaster takes place, despite preventive actions, disaster management will have to be done in line with the descriptions below. There is an organization proposed for dealing with the emergency situations and the coordination among key personnel and their team has been shown in Fig 7.1.

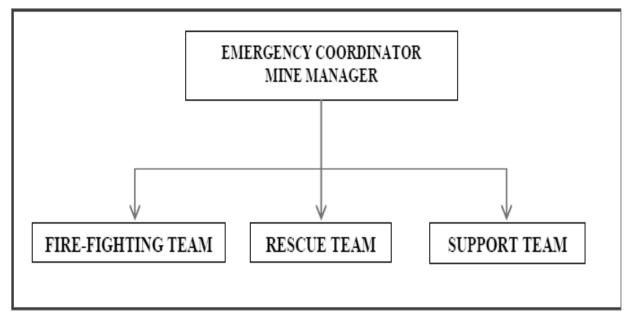


Figure 7.1 Disaster management team layout for Proposed Project

The emergency organization shall be headed by emergency coordinator who will be qualified competent mines manager. In his absence senior most people available at the mine shall be emergency coordinator till arrival of mines manager. There would be three teams for taking care of emergency situations – Fire-Fighting Team, Rescue Team and Support Team. The proposed composition of the teams is given in Table 7.2.

Designation	Qualification								
Fire-Fighting Team									
Team Leader	Mines Manager								
Team Member	Mines Foreman								
Team Member	Mining Mate								
R	lescue Team								
Team Leader	Mines Manager								
Team Member	Environment Officer								
Team Member	Mining Foreman								
Sı	ipport Team								
Team Leader	Mines Manager								
Assistant Team Leader	Environment Officer								
Team Member	Mining Mate								
Security Team	Mines Foreman								

Table 7.2 Proposed Teams to	Deal with Emergency Situation
-----------------------------	--------------------------------------

Once the mine becomes operational, the above table along with names of personnel will be prepared and made easily available to workers. A mobile communication network and wireless shall connect Mine Emergency Control Room (MECR) to control various departments of the mine, fire station and neighbouring industrial units/mines.

7.2.1 Roles and responsibilities of emergency team

(a) Emergency coordinator (EC)

The emergency coordinator shall assume absolute control of site and shall be located at MECR.

(b) Incident controller (IC)

Incident controller shall be a person who shall go to the scene of emergency and supervise the action plan to overcome or contain the emergency. Shift supervisor or Environmental Officer shall assume the charge of IC.

(c) Communication and advisory team

The advisory and communication team shall consist of heads of Mining Departments i.e., Mines Manager

(d) Roll call coordinator

The Mine Foreman shall be Rollcall Coordinator. The roll call coordinator will conduct the roll call and will evacuate the mine personnel to assembly point. His prime function shall be to account for all personnel on duty.

(e) Search and rescue team

There shall be a group of people trained and equipped to carryout rescue operation of trapped personnel. The people trained in first aid and fire-fighting shall be included in search and rescue team.

(f) Emergency security controller

Emergency Security Controller shall be senior most security person located at main gate office and directing the outside agencies e.g., fire brigade, police, doctor and media men etc.,

7.2.2 Emergency control procedure

The onset of emergency, will in all probability, commence with a major fire or explosion or collapse of wall along excavation and shall be detected by various safety devices and also by members of operational staff on duty. If located by a staff member on duty, he (as per site emergency procedure of which he is adequately briefed) will go to nearest alarm call point, break glass and trigger off the alarms. He will also try his best to inform about location and nature of accident to the emergency control room. In accordance with work emergency procedure the following key activities will immediately take place to interpret and take control of emergency.

- On site fire crew led by a fireman will arrive at the site of incident with fire foam tenders and necessary equipment.
- Emergency security controller will commence his role from main gate office
- Incident controller shall rush to the site of emergency and with the help of rescue team and will start handling the emergency.
- Site main controller will arrive at MECR with members of his advisory and communication team and will assume absolute control of the site.
- He will receive information continuously from incident controller and give decisions and directions to:
 - ✤ Incident controller
 - Mine control rooms
 - Emergency security controller

7.2.3 Proposed fire extinguishers at different locations

The following type of fire extinguishers has been proposed at strategic locations within the mine.

Table 7.5 Proposed Fire Extinguisners at Different Locations P1					
Location	Type of Fire Extinguishers				
Electrical Equipment's	CO ₂ type, foam type, dry chemical powder type				
Fuel Storage Area	CO ₂ type, foam type, dry chemical powder type, Sand bucket				
Office Area	Dry chemical type, foam type				
Location	Type of Fire Extinguishers				

Table 7.3 Proposed Fire Extinguishers at Different Locations P1

Alarm system to be followed during disaster

On receiving the message of disaster from Site Controller, fire-fighting team, the mine control room attendant will sound siren wailing for 5 minutes. Incident controller will arrange to broadcast disaster message through public address system. On receiving the message of "Emergency Over" from Incident Controller the emergency control room attendant will give "All Clear Signal", by sounding alarm straight for 2 minutes. The features of alarm system will be explained to one and all to avoid panic or misunderstanding during disaster. In order to prevent or take care of hazard / disasters if any the following control measures have been adopted.

- All safety precautions and provisions of Metalliferous Mines Regulations (MMR), 1961 is strictly followed during all mining operations.
- Observance of all safety precautions for blasting and storage of explosives as per MMR 1961.
- Entry of unauthorized persons into mine & allied areas is completely prohibited.
- Firefighting and first-aid provisions in the mines office complex and mining area are provided.
- Provisions of all the safety appliances such as safety boot, helmets, goggles, dust masks, ear plugs and ear muffs etc. are made available to the employees and the use of same is strictly adhered to through regular monitoring.
- Training and refresher courses for all the employees working in hazardous premises.
- Working of mine, as per approved plans and regularly updating the mine plans.
- Cleaning of mine faces is regularly done.
- Checking and regular maintenance of garland drains and earthen bunds to avoid any inflow of surface water in the mine pit.

- Provision of high-capacity standby pumps with generator sets with enough quantity of diesel for emergency pumping especially during monsoon.
- Regular maintenance and testing of all mining equipment were carried out as per manufacturer's guidelines.

7.3 CUMULATIVE IMPACT STUDY

The cumulative impact on air & noise environment is mainly anticipated due to drilling, excavation, movement of HEMM and transportation activities in all the quarries (proposed and existing) within the cluster. For this cumulative study, 2 proposed projects, known as P1&P2. are taken into consideration. The details of P1 have been given in Table 1.2 and the detail of P2 is given in the Table 7.4

Name of the Quarry	M/s. Pranita Granites					
Type of Land	Government Land					
Extent	3.46.0 ha					
S.F. No.		10(Part)				
Toposheet No.		57 L/07				
Maximum Elevation		467m MSL				
Latitude	12°28'42.3	501"N to 12°28'49.6385"N	I			
Longitude	78°21'41.4	4649"E to 78°21'49.6891"E				
Ultimate Depth of Mining		10m				
	Colour Granite	Granite Waste	Topsoil			
Geological Resource	20% Recovery (m ³)	80% Recovery (m ³)	(m ³)			
	320079	1280316	340			
	Colour Granite	Granite Waste	Topsoil			
Mineable Reserves	20% Recovery (m ³)	80% Recovery (m ³)	(m ³)			
	110805	443220	340			
Duon ago di nua du ati an	Colour Granite	Granite Waste	Topsoil			
Proposed production	20% Recovery (m ³)	80% Recovery (m ³)	(m ³)			
for 5 years	27729	110916	340			
Method of Mining	Open Cast Semi Mechanized Mining					
Topography	Hilly Terrain					
Machinery proposed	Jack hammer	4				
Machinery proposed	Compressor 2					

Table 7.4 Salient Features of Proposed Project Site "P2"

	Excavator	1				
	Tipper	2				
	Quarrying operation is	carried out by splitting of rock mass of				
Blasting Method	considerable volume	from the parent rock mass by				
	jackhammer, drilling and blasting.					
Proposed Manpower	27 persons					
Deployment						
Project Cost		Rs.3,80,41,500 /-				
Proposed Water	4.28 KLD					
Requirement	4.20 KLD					

7.3.1 Air Environment

Calculation of the cumulative production load of granite from the 2 proposed project within the cluster have been given in the Table.7.5

	Colour Granite @20% recovery in m ³			Granite Waste @ 80% in m ³			Weathered Rock in m ³					
Quarry	5 years in m ³	Per Year in m ³	Per Day in m ³	Lorry Load Per day	5 years in m ³	Per Year in m ³	Per Day in m ³	Lorry Load Per day	5 years in m ³	Per Year in m ³	Per Day in m ³	Lorry Load Per day
P1	14031	2806	10	2	56123	11225	41	7	36030	7206	27	4
P2	27729	5546	21	4	110916	22183	82	14	20253	4051	15	3
Total	41760	8352	31	6	167039	33408	123	21	56283	11257	42	7

 Table 7.5 Cumulative Production Load of Granite

The overall production of 2 quarries is of about granite recovery of 20% is $31m^3$ per day with a capacity of 6 trips per day, about granite waste @80% is $123m^3$ per day with a capacity of 21 trips and weathered rock is of $42m^3$ per day with a capacity of 7 trips per day.

7.3.1.1 Cumulative Impact of Air Pollutants

The results on the cumulative impact from the two proposed projects on air environment of the cluster have been provided in Table 7.6. The cumulative values resulting from the two projects for each pollutant do not exceed the permissible limits set by CPCB

	Baseline	Incremental Values(µg/m ³)		Cumulative
Pollutants	Data(µg/m ³)	P1	P2	Value (µg/m ³)
PM _{2.5}	18.5	8.3	9.8	36.6
PM10	39.5	12.7	15.2	67.4
SO ₂	13.9	3.93	4.73	22.56
NO ₂	18.9	3.94	4.74	27.58

 Table 7.6 Incremental and Resultant Ground Level Concentration from the two Quarry

Source: Emission Calculations

7.3.2 Noise Environment

Noise pollution is mainly due to operation like drilling plying of trucks & HEMM. Cumulative Noise modelling has been carried out considering compressor operation (drilling) and transportation activities. Predictions have been carried out to compute the noise level at various distances around the different quarries within the 500 m radius.

Location ID	Distance (m)	Direction	Background Value (Day) dB(A)	Incremental Value dB(A)	Total Predicted dB(A)	Residential Area Standards dB(A)
Habitation Near P1	420	N	43.2	26.91	43.30	
Habitation Near P2	420	N	43.2	26.91	43.30	
Cumulative Noise (dB(A))				46.31		

Table 7.7 Predicted Noise Incremental Values from Cluster

Source: Lab Monitoring Data

The cumulative analysis of noise due to two proposed project shows that habitation near P1 will receive about 46.31dB (A), as shown in Table 7.7. The cumulative results for the habitation in consideration do not exceed the limit set by CPCB for residential areas for day time.

7.3.3 Socio Economic Environment

Socio Economic benefits of the 2 proposed projects were calculated and the results have been shown in Table 7.8 and the 2 projects together will contribute Rs.13,60,000 towards CER fund.

Location ID	Project Cost	CER Cost		
P1	Rs.3,00,70,000	Rs. 6,00,000		
P2	Rs.3,80,41,500	Rs. 7,60,000		
Grand Total	Rs.6,81,11,500	Rs. 13,60,000		
Table 7.9 Employment Benefits from 2 Mines				
Location ID		Employment		
P1		22		
P2		27		

 Table 7.8 Socio Economic Benefits from 2 Mines

A total of 49 people will get direct employment due to 2 proposed mines in cluster

7.3.4 Ecological Environment

Grand Total

ID	No of Trees proposed to be planted	Area to be Covered(m ²)	Name of the Species	No. of Trees expected to be grown @ 80% survival rate
P1	935	8415	Neem,	748
P2	1730	15570	Pongamia, Teak,	1384
Total	2665	23985	etc.,	2132

Table 7.10 Greenbelt Development Benefits

49

Cumulative studies show that the two proposed projects will plant about 2665 native tree species like Neem, Teak, etc both inside and outside the lease area. It is expected that 80 % of trees, i.e., 2132 trees will survive in this green belt development program.

7.3.5 Traffic Density

The proposed project will add 34 truckloads per day, accounting for an increase of 102 PCUs to the nearby roads.

7.4 PLASTIC WASTE MANAGEMENT PLAN FOR PROPOSED PROJECT

All the Project Proponent shall comply with Tamil Nadu Government Order (Ms) No. 84 Environment and Forest (EC.2) Department Dated: 25.06.2018 regarding ban on one time use and throw away plastics irrespective of thickness with effect from 01.01.2019 under Environment (Protection) Act, 1986.

7.4.1 Objective

• To investigate the actual supply chain network of plastic waste.

• To identify and propose a sustainable plastic waste management by installing bins for collection of recyclables with all the plastic waste

 Preparation of a system design layout, and necessary modalities for implementation and monitoring.

A detailed action plan to manage plastic waste has been provided in Table 7.11.

S. No.	Activity	Responsibility
1	Framing of Layout Design by incorporating provision of the	Mines Manager
	Rules, user fee to be charged from waste generators for plastic	
	waste management, penalties/fines for littering, burning plastic	
	waste or committing any other acts of public nuisance.	
2	Enforcing waste generators to practice segregation of bio-	Mines Manager
	degradable, recyclable and domestic hazardous waste.	
3	Collection of plastic waste.	Mines Foreman
4	Setting up of Material Recovery Facilities.	Mines Manager
5	Segregation of Recyclable and Non-Recyclable plastic waste at	Mines Foreman
	Material Recovery Facilities.	
6	Channelization of Recyclable Plastic Waste to registered	Mines Foreman
	recyclers.	
7	Channelization of Non-Recyclable Plastic Waste for use either	Mines Foreman
	in Cement kilns, in Road Construction.	
8	Creating awareness among all the stakeholders about their	Mines Manager
	responsibility.	
9	Surprise checking's of littering, open burning of plastic waste	Mine Owner
	or committing any other acts of public nuisance.	

Table 7.11 Action Plan to Manage Plastic Waste

Source: Proposed by FAEs and EC

7.5 POST COVID HEALTH MANAGEMENT PLAN FOR PROPOSED PROJECT

COVID – 19 diseases caused by SARS-CoV-2 Coronavirus is relatively a new disease, with fresh information being known on a dynamic basis about the natural history of the disease, especially in terms of post-recovery events.

After acute COVID-19 illness, recovered patients may continue to report wide variety of signs and symptoms including fatigue, body ache, cough, sore throat, difficulty in breathing, etc. As of now there is limited evidence of post-COVID sequalae and further research is required and is being actively pursued. A holistic approach is required for follow up care and well-being of all post COVID recovering patients.

7.5.1 Post-COVID Follow Up Protocol

- Continue COVID appropriate behaviour (use of mask, hand & respiratory hygiene, physical distancing).
- ✤ Drink adequate amount of warm water (if not contra-indicated).
- ✤ Make sure your workplaces are clean and hygienic
- Surfaces (e.g., desks and tables) and objects (e.g., telephones, helmet) need to be wiped with disinfectant regularly

- Put sanitizing hand rub dispensers in prominent places around the workplace. Make sure these dispensers are regularly refilled
- Display posters promoting hand-washing
- Make sure that staff, contractors and customers have access to places where they can wash their hands with soap and water
- ✤ Display posters promoting respiratory hygiene.
- Brief your employees, contractors and customers that if COVID-19 starts spreading in your community anyone with even a mild cough or low-grade fever (37.3°C or more) need to stay at home. They should also stay home (or work from home) if they have had to take simple medications, such as paracetamol/acetaminophen, ibuprofen or aspirin, which may mask symptoms of infection
- Keep communicating and promoting the message that people need to stay at home even if they have just mild symptoms of COVID-19.
- Consider whether a face-to-face meeting or event is needed. Could it be replaced by a teleconference or online event?
- Could the meeting or event be scaled down so that fewer people attend?
- Pre-order sufficient supplies and materials, including tissues and hand sanitizer for all employees. Have surgical masks available to offer anyone who develops respiratory symptoms.
- It is also suggested by the Ministry of AYUSH that the use of Chyawanprash in the morning (1 teaspoonful) with Luke warm water/milk is highly recommended (under the direction of Registered Ayurveda physician) as in the clinical practice Chyawanprash is believed to be effective in post-recovery period.
- If there is persistent dry cough / sore throat, do saline gargles and take steam inhalation. The addition of herbs/spices for gargling/steam inhalation. Cough medications, should be taken on advice of medical doctor or qualified practitioner of Ayush.
- * Look for early warning signs like high grade fever, breathlessness, Sp $0_2 < 95\%$, unexplained chest pain, new onset of confusion, focal weakness.
- Avoid smoking and consumption of alcohol.
- Communicate to your employees and contractors about the plan and make sure they are aware of what they need to do – or not do – under the plan. Emphasize key points such as the importance of staying away from work even if they have only mild symptoms or have had to take simple medications (e.g., paracetamol, ibuprofen) which may mask the symptoms
- The plan should address how to keep your business running even if a significant number of employees, contractors and suppliers cannot come to your place of business - either due to local restrictions on travel or due to illness.

CHAPTER VIII PROJECT BENEFITS

8.0 GENERAL

The proposed project at Jagadevipalayam Village aims to produce 14031 m^3 of colour granite over a period of 5 years. This will enhance the socio-economic activities in the adjoining areas and will result in the following benefits:

- ✤ Increase in Employment Potential
- ✤ Improvement in Socio-Economic Welfare
- Improvement in Physical Infrastructure
- Improvement in Social infrastructure

8.1 EMPLOYMENT POTENTIAL

It is proposed to provide employment to about 22 persons for carrying out mining operations and give preference to the local people in providing employment in this cluster. In addition, there will be an opportunity for indirect employment to about 13 persons in the form of contractual jobs, business opportunities, and service facilities etc. Because of this, the economic status of the local people will improve.

8.2 SOCIO-ECONOMIC WELFARE MEASURES PROPOSED

The impact of mining activity in the area will be more positive on the socio-economic environment in the immediate project impact area. The employment opportunities both direct and indirect will contribute to enhanced money incomes to job seekers with minimal skill sets especially among the local communities.

8.3 IMPROVEMENT IN PHYSICAL INFRASTRUCTURE

The proposed quarry project is located in Jagadevipalayam Village, Bargur Taluk, Krishnagiri District and Tamil Nadu. The area has already well-established communications roads and other facilities. The following physical infrastructure facilities will further improve due to proposed project.

- Road transport facilities
- Communications
- Medical, Educational and social benefits will be made available to the nearby civilian population in addition to the workmen employed in the mine.

8.4 IMPROVEMENT IN SOCIAL INFRASTRUCTURE

Employment is expected during civil construction period, in trade, garbage lifting, sanitation and other ancillary services, Employment in these sectors will be primarily

temporary or contractual and involvement of unskilled labour will be more. A major part of the labour force will be mainly from local villagers who are expected to engage themselves both in agriculture and mining activities. This will enhance their income and lead to overall economic growth of the area.

8.5 OTHER TANGIBLE BENEFITS

The proposed mine is likely to have other tangible benefits as given below.

- Indirect employment opportunities to local people in contractual works like construction of infrastructural facilities, transportation, sanitation for supply of goods and services to the mine and other community services
- * Additional housing demand for rental accommodation will increase
- Cultural, recreation and aesthetic facilities will also improve
- Improvement in communication, transport, education, community development and medical facilities and overall change in employment and income opportunity
- The State Government will also benefit directly from the proposed mine, through increased revenue from royalties, cess, DMF, GST, Green fund etc.,

8.6 CORPORATE SOCIAL RESPONSIBILITY

Individual Project Proponents will take responsibility to develop awareness among all levels of their staff about CSR activities and the integration of social processes with business processes. Those involved with the undertaking of CSR activities will be provided with adequate training and re-orientation.

Under this programme, the project proponents will take-up following programmes for social and economic development of villages within 10 km of the project site. For this purpose, separate budget will be provided every year. For finalization of these schemes, proponent will interact with LSG. The schemes will be selected from the following broad areas –

- Health Services
- Social Development
- ✤ Infrastructure Development
- Education & Sports
- Self-Employment
- CSR Cost Estimation
- CSR activities mainly contributing to education, health, training of women self-help groups and infrastructure etc., will be taken up in the Jagadevipalayam Village. CSR budget is allocated as 2.5% of the profit.

8.7 CORPORATE ENVIRONMENT RESPONSIBILITY

Allocation for Corporate Environment Responsibility (CER) shall be made as per Government of India, MoEF & CC Office Memorandum F.No.22-65/2017-IA.III dated 01.05.2018. As per para 6 (II) of the office memorandum, being a green field project & capital investment is ≤ 100 crores, the proposed project shall contribute 2% of capital investment towards CER as per directions of EAC/SEAC. However, the SEAC has suggested to allocate CER fund on the basis of the extent of the project. Therefore, **Rs. 600000** is allocated for CER. The proposed utilization of the budget of CER activities is given in Table 8.1.

S.	Activity	Budget (Rs.in
No.		Lakh)
1	The applicant Indents to involve in corporate environment responsibilities (CER) activities such as renovation of existing toilet, plantation within the school premises, donating environment related books to the nearby school library, etc.	Rs.600000
	Total	Rs.600000

Table 8.1 CER Action Plan

Source: Field survey conducted by FAE in consultation with project proponent

8.8 SUMMARY OF PROJECT BENEFITS

The project would pay about **Rs.71198060** to the state government through various ways, as provided in Table 8.2.

	Budget (Rs.)		
Particulars	@ 20%	80%	
	Granite Recovery	Granite Wastage	
CER	600000		
Seigniorage @ Rs.3133/m ³ of Granite recovery Rs.265/m ³ of Granite wastage	43959123	14872595	
District Mineral Foundation Tax @ 10% of Seigniorage	4395912	1487259	
Green Tax @ 10% of Seigniorage	4395912	1487259	
Total	53350947	17847113	

Table 8.2 Project Benefits to the State Government

CHAPTER IX

ENVIRONMENTAL COST BENEFIT ANALYSIS

Not Applicable, Since Environmental Cost Benefit Analysis not recommended at the Scoping stage.

CHAPTER X

ENVIRONMENTAL MANAGEMENT PLAN

10.0 GENERAL

Environment Management Plan (EMP) aims at the preservation of ecological system by considering in-built pollution abatement facilities at the proposed site. Good practices of environmental management plan will ensure to keep all the environmental parameters of the project in respect of ambient air quality, water quality, socio economic improvement standards. Mitigation measures at the source level and an overall environment management plan at the study area are elicited so as to improve the supportive capacity of the receiving bodies. The EMP presented in this chapter discusses the administrative aspects ensuring that mitigative measures are implemented and their effectiveness monitored after approval of the EIA.

10.1 ENVIRONMENTAL POLICY

The project proponent is committed to conduct all its operations and activities in an environmentally responsible manner and to continually improve environmental performance. The Proponent, **Tmt.M.Sadhana granites** will:

- Meet the requirements of all laws, acts, regulations, and standards relevant to its operations and activities.
- Implement a program to train employees in general environmental issues and individual workplace environmental responsibilities.
- Allocate necessary resources to ensure the implementation of the environmental policy.
- Ensure that an effective closure strategy is in place at all stages of project development and that progressive reclamation is undertaken as early as possible to reduce potential long-term environmental and community impacts.
- Implement monitoring programs to provide early warning of any deficiency or unanticipated performance in environmental safeguards.
- Conduct periodic reviews to verify environmental performance and to continuously strive towards improvement.

10.1.1 Description of the Administration and Technical Setup

The environment monitoring cell discussed under chapter VI will ensure effective implementation of environment management plan and to ensure compliance of environmental statutory guidelines through mine management level of each proposed quarry. The said team will be responsible for:

- Monitoring of the water/ waste water quality, air quality and solid waste generated.
- ✤ Analysis of the water and air samples collected through external laboratory.

- Implementation and monitoring of the pollution control and protective measures/ devices which shall include financial estimation, ordering, installation of air pollution control equipment, waste water treatment plant, etc.
- Co-ordination of the environment related activities within the project as well as with outside agencies.
- Collection of health statistics of the workers and population of the surrounding villages.
- Green belt development.
- ✤ Monitoring the progress of implementation of the environmental monitoring program.
- Compliance to statutory provisions, norms of State Pollution Control Board, Ministry of Environment and Forests and the conditions of the environmental clearance as well as the consents to establish and consents to operate.

10.2 LAND ENVIRONMENT MANAGEMENT

Landscape of the area will be changed due to the quarrying operation, restoration of the land by converting the quarry pit into temporary reservoir and the remaining part of the area (unutilized areas, infrastructure, haul roads) will be utilized for greenbelt development. Aesthetic of the environment will not be affected. There is no major vegetation in the project area. During the course of quarrying operation and after completion of the quarrying operation thick plantation will be developed under greenbelt development program. A detailed land environment management plan has been provided in Table 10.1.

Control	Responsibility
Design vehicle wash-down areas so that all runoff water is captured and passed through oil water separators and sediment catchment devices.	Mines Manager
Refueling to be undertaken in a safe location away from vehicle movement pathways & 100m away of any watercourse. Refueling activity to be under visual observation at all times. Drainage of refueling areas to sumps with oil/water separation.	Mine Foreman & Mining Mate
Soil and groundwater testing as required following up a particular incident of contamination.	Mines Manager
At conceptual stage, the mining pits will be converted into Rain Water Harvesting. Remaining area will be converted into greenbelt area.	Mines Manager
No external dumping i.e., outside the project area.	Mine Foreman

Table 10.1 Proposed Controls for Land Environment

Garland drains with catch pits / settlement traps to be provided all around	Mines Manager
the project area to prevent run off affecting the surrounding lands.	Willes Manager
The periphery of project area will be planted with thick plantation to	Mines Manager
arrest the fugitive dust, which will also act as acoustic barrier.	wines wanager

Source: Proposed by FAEs & EIA Coordinator

10.3 SOIL MANAGEMENT

10.3.1 Top Soil Management

About 1560 m^3 of top soil will be removed and preserved all along the boundary barrier. The preserved soil will be used for the greenbelt development and bund construction. A detailed soil environment management plan has been provided in Table 10.2.

10.3.2 Overburden / Waste and Side Burden Management

It is anticipating to remove 92153 m³ of waste (Granite waste + Weathered rock) which will temporarily store at predetermined places as per mining plan.

Control	Responsibility
backfilling process during mine closure as per mining plan	Mines Manager
The dump slopes will be planted with deep rooting shrubs, grasses	Environment Officer
and creepers for stabilizing them	
Garland drains are to be paved around the dump area to arrest	Mines Manager
possible wash off in the rainy seasons	
Surface run-off from the surface dumps via garland drains will be	Mine Foreman &
diverted to the mine pits	Mining Mate
The backfilled area shall be covered with the soil for green belt	Environment Officer
development	
Design haul roads and other access roads with drainage systems to	Environment Officer
minimize concentration of flow and erosion risk	
keeping records of mitigation of erosion events, to improve on	Environment Officer
management techniques	
The overall slope of the dump is maintained at angle of repose not	Mines Manager
exceeding 37° from horizontal	
The retaining wall has to be made to arrest the waste dump spills	Mines Manager
A monitoring map with information including their GPS	Environment Officer
coordinates, erosion type, intensity, and the extent of the affected	

Table 10.2 Proposed Controls for Soil Management

area, as well as existing control measures and assessment of their	
performance	
Empty sediment from sediment traps	Environment Officer
Maintain, repair or upgrade garland drain system	
Test soils for pH, EC, chloride, exchangeable cations, particle size	Mines Manager
and water holding capacity	

10.4 WATER MANAGEMENT

In the proposed quarrying project, no process is involved for the effluent generation, only oil & grease from the machinery wash and domestic sewage from mines office is anticipated. The quarrying operation is proposed up to a depth of 30m (15AGL+15BGL). The water table in the area is at 60 m below ground level. Hence, the proposed project will not intersect the ground water table during entire quarry period. A detailed water environment management plan has been provided in Table 10.3.

Control	Responsibility
To maximize the reuse of pit water for water supply	Mines Foreman
Temporary and permanent garland drain will be constructed to contain	Mines Monogor
the catchments of the mining area and to divert runoff from undisturbed areas through the mining areas	Mines Manager
Natural drains/nallahs/brooklets outside the project area should not be disturbed at any point of mining operations	Mines Manager
Ensure there is no process effluent generation or discharge from the project area into water bodies	Mines Foreman
Domestic sewage generated from the project area will be disposed in septic tank and soak pit system	Mines Foreman
Monthly or after rainfall, inspection for performance of water management structures and systems	Mines Manager
Conduct ground water and surface water monitoring for parameters specified by CPCB	Manager Mines

Table 10.3 Proposed Controls for Water Environment

Source: Proposed by FAEs & EIA Coordinator

10.5 AIR QUALITY MANAGEMENT

The proposed quarrying activity would result in the increase of particulate matter concentrations in the ambient air. Daily water sprinkling on the haul roads, approach roads in

the vicinity will be undertaken and will be continued as there is possibility for dust generation due to truck mobility. It will be ensured that vehicles are properly maintained to comply with exhaust emission requirements. A detailed ambient air environment management plan is provided in Table 10.4.

Control	Responsibility
Generation of dust during excavation is minimized by daily (twice) water	Mines
sprinkling on working face and daily (twice) water sprinkling on haul road	Manager
Wet drilling procedure /drills with dust extractor system to control dust	Mines
generation during drilling at source itself is implemented	Manager
Maintenance as per operator manual of the equipment and machinery in	Mines
the mines to minimizing air pollution	Manager
Ambient air quality Monitoring carried out in the project area and in surrounding villages to access the impact due to the mining activities and	Mines
the efficacy of the adopted air pollution control measures	Manager
Provision of dust mask to all workers	Mines
	Manager
Greenbelt development all along the periphery of the project area	Mines
	Manager

Table 10.4 Proposed Controls for Air Environment

Source: Proposed by FAEs & EIA Coordinator

10.6 NOISE POLLUTION CONTROL

There will be intermittent noise levels due to vehicular movement, trucks loading, drilling and blasting and cutting activities. No mining activities are planned during night time. A detailed noise environment management plan has been provided in Table 10.5.

 Table 10.5 Proposed Controls for Noise Environment

Control	Responsibility
Development of thick greenbelt all along the buffer zone (7.5 meters) of	Mines Manager
the project area to attenuate the noise and the same will be maintained	Willes Wallager
Preventive maintenance of mining machinery and replacement of worn-	Mines Foreman
out accessories to control noise generation	Willes Poreman
Deployment of mining equipment with an inbuilt mechanism to reduce	Mines Manager
noise	winnes wianager

Provision of earmuff / ear plugs to workers working in noise prone zones in the mines	Mining Mate
Provision of effective silencers for mining machinery and transport vehicles	Mines Manager
Provision of sound proof AC operator cabins to HEMM	Mines Manager
Sharp drill bits are used to minimize noise from drilling	Mines Foreman
Controlled blasting technologies are adopted by using delay detonators to minimize noise from blasting	Mines Manager
Annual ambient noise level monitoring is carried out in the project area and in surrounding villages to access the impact due to the mining activities and the efficacy of the adopted noise control measures. Additional noise control measures will be adopted if required as per the observations during monitoring	Mines Manager
Reduce maximum instantaneous charge using delays while blasting	Mining Mate
Change the burden and spacing by altering the drilling pattern and/or delay layout, or altering the hole inclination	Mines Manager
Undertake noise or vibration monitoring	Mines Manager
Sources Dropogod by EAEs & ELA Coordington	

Source: Proposed by FAEs & EIA Coordinator

10.7 GROUND VIBRATION AND FLY ROCK CONTROL

The multi-color granite quarry operation creates vibration due to the blasting and movement of heavy earth moving machineries, fly rocks due to the blasting. A detailed ground vibration management plan has been provided in Table 10.6.

Table 10.6 Proposed Controls for Ground Vibrations & Fly Rock

Control	Responsibility
Controlled blasting using delay detonators will be carried out to	
maintain the PPV value (below 8Hz) well within the prescribed	Mines Manager
standards of DGMS	
Drilling and blasting will be carried under the supervision of	Mines Manager
qualified persons	ivinies ivianagei
Proper stemming of holes should be carried out with statutory	
competent qualified blaster under the supervision of statutory mines	Mines Manager
manager to avoid any anomalies during blasting	

Suitable spacing and burden will be maintained to avoid misfire / fly rocks	Manager Mines
Number of blast holes will be restricted to control ground vibrations	Manager Mines
Blasting will be carried out only during noon time	Mining Mate
Undertake noise or vibration monitoring	Mines Manager
ensure blast holes are adequately stemmed for the depth of the hole and stemmed with suitable angular material	Mines Foreman

Source: Proposed by FAEs & EIA Coordinator

10.8 BIOLOGICAL ENVIRONMENT MANAGEMENT

The proponent will take all necessary steps to avoid the impact on the ecology of the area by adopting suitable management measures in the planning and implementation stage. During mining, thick plantation will be carried out around the project periphery, on safety barrier zone, on top benches of quarried out area etc. Following control measures are proposed for its management and will be the responsibility of the mines manager.

- Greenbelt development all along the safety barrier of the project area.
- It is also proposed to implement the greenbelt development program and post plantation status will be regularly checked for every season.
- The main attributes that retard the survival of sapling is fugitive dust, this fugitive dust can be controlled by water sprinkling on the haul roads and installing a sprinkler unit near the newly planted area.
- Year wise greenbelt development will be recorded and monitored based on the area of plantation, period of plantation, type of plantation, spacing between the plants, type of manuring and fertilizers and its periods, lopping period, interval of watering, survival rate and density of plantation.
- The ultimate reclamation planned leaves a congenial environment for development of flora & immigration of small fauna through green belt and water reservoir. The green belt and water reservoir developed within the Project at the end of mine life will attract the birds and animals towards the project area in the post mining period.

10.8.1 Green Belt Development Plan

The main objectives of the greenbelt development plan are to:

- Combat the dispersal of dust in the adjoining areas.
- Protect the erosion of the soil and conserve moisture of the soil.
- Increase the rate of recharge of ground water.

Restore the ecology of the area, restore aesthetic beauty of the locality and meet the requirement of fodder, fuel and timber of the local community. The proposed green belt development plan is given in Table 10.7.

	No. of trees proposed for plantation	No. of trees expected to survive @ 80%	Area to be covered(m ²)	
Plantation in the	Number of plants inside the mine lease area			
construction phase (3	374	299	3366	
months)	Number of plants outside the mine lease area			
	561	449	5049	
Total	935	748	8415	

Table 10.7 Proposed Greenbelt Development Plan

Source: Proposed by FAEs & EIA Coordinator

About 935 saplings will be planted in and around the lease area with the survival rate of 80%. A well-planned green belt of trees with long canopy leaves shall be developed with dense plantations around the boundary and along the haul roads to prevent air, dust noise propagation to undesired places and efforts will be taken for the enhancement of survival rate.

10.9 OCCUPATIONAL SAFETY & HEALTH MANAGEMENT

Occupational safety and health are very closely related to productivity and good employer-employee relationship. The main factors of occupational health impact in quarries are fugitive dust and noise. Safety of employees during quarrying operation and maintenance of mining equipment will be taken care as per Mines Act 1952 and Rule 29 of Mines Rules 1955. To avoid any adverse effect on the health of workers due to dust, noise and vibration sufficient measures have been provided.

10.9.1 Medical Surveillance and Examinations

- Identifying workers with conditions that may be aggravated by exposure to dust & noise and establishing baseline measures for determining changes in health.
- Evaluating the effect of noise on workers.
- Enabling corrective actions to be taken when necessary.
- Providing health education.

The health status of workers in the mine shall be regularly monitored under an occupational surveillance program. Under this program, all the employees are subjected to a detail medical examination at the time of employment. The medical examination covers the following tests under mines act 1952.

- ✤ General Physical Examination and Blood Pressure.
- ✤ X-ray Chest and ECG.
- Sputum Test, Sperm Count Test.
- Detailed Routine Blood and Urine Examination.

The medical histories of all employees will be maintained in a standard format annually. Thereafter, the employees will be subject to medical examination annually. The below tests (Table 10.8) keep upgrading the database of medical history of the employees.

S. No.	Activi	ities	1 st	2 nd	3 rd	4 th	5 th
			Year	Year	Year	Year	Year
1	Initial Medical Examination (Mine Workers)						
А	Physical Check-u	ıp					
В	Psychological Te	st					
С	Audiometric Test	t					
D	Respiratory Test						
2	Periodical Medic	al Examination	(Mine Wo	orkers)			
А	Physical Check –	- up					
В	Audiometric Test	t					
С	Eye Check – up						
D	Respiratory Test						
3	Medical Camp (N	Aine Workers					
	& Nearby Village	ers)					
4	Training (Mine V	Vorkers)					
Medica follows	l Follow ups: Wor	k force will be c	livided in	to three targ	geted grou	ps age wis	e as
	Age Group PME as per N		/lines Rul	es 1955	Special	Examinat	ion
Less th	an 25 years	Once in a Thre	e Years		In case of emergencies		cies
Between 25 to 40 Years Once in a Thre		ee Years		In case of emergencies		cies	
	Above 40 Years Once in a Three				In case of emergencies		
Medical help on top priority immediately after diagnosis/ accident is the essence of							
prevent	ive aspects.						

 Table 10.8 Medical Examination Schedule

10.9.2 Proposed Occupational Health and Safety Measures

- The mine site will have adequate drinking water supply so that workers do not get dehydrated.
- ◆ Lightweight and loose-fitting clothes having light color will be preferred to wear.

- Noise exposure measurements will be taken to determine the need for noise control strategies.
- The personal protective equipment will be provided for mine workers.
- Supervisor will be instructed for reporting any problems with hearing protectors or noise control equipment.
- ✤ At noisy working activity, exposure time will be minimized.
- Dust generating sources will be identified and proper control measure will be adopted.
- Periodic medical examinations will be provided for all workers.
- Strict observance of the provisions of DGMS Acts, Rules and Regulations in respect of safety both by management and the workers.
- The width of road will be maintained more than thrice the width of the vehicle. A code of traffic rules will be implemented.
- In respect of contract work, safety code for contractors and workers will be implemented. They will be allowed to work under strict supervision of statutory person/officials only after they will impart training at vocational training centers. All personal protective equipment's will be provided to them.
- A safety committee meeting every month will be organized to discuss the safety of the mines and the persons employed.
- Celebration of annual mines safety week and environmental week in order to develop safety awareness and harmony amongst employees and co quarry owners.



Figure 10.1 Personal Protective Equipment to the Mine Workers

10.9.3 Health and Safety Training Program

The Proponents will provide special induction program along with machinery manufacturers for the operators and co-operators to run and maintain the machinery effectively and efficiently. The training program for the supervisors and office staffs will be arranged in the Group Vocational Training Centers in the State and engage Environmental Consultants to provide periodical training to all the employees to carry out the mining operation in and eco-friendly manner, as shown in Table 10.9.

Course	Personnel	Frequency	Duration	Instruction
New-Employee Training	All new employees exposed to mine hazards	Once	One week	 Employee rights, Supervisor responsibilities Self-rescue Respiratory devices Transportation controls Communication systems Escape and emergency evacuation Ground control hazards Occupational health hazards Electrical hazards and First aid Explosives
Task Training Like Drilling, Blasting, Stemming, safety, Slope stability, Dewatering,	Employees assigned to new work tasks	Before new Assignments	Variable	 ✓ Task-specific health &safety procedures and SOP for various mining activity ✓ Supervised practice in assigned work tasks.

 Table 10.9 List of Periodical Trainings Proposed for Employees

Haul Road				
maintenance.				
Refresher Training	All employees who received new-hire training	Yearly	One week	 ✓ Required health and safety standards ✓ Transportation controls ✓ Communication systems ✓ Escape ways, emergency evacuations ✓ Fire warning ✓ Ground control hazards ✓ First aid on electrical hazards ✓ Accident prevention ✓ Explosives ✓ Respirator devices
Hazard Training	All employees exposed to mine hazards	Once	Variable	 ✓ Hazard recognition and avoidance ✓ Emergency evacuation procedures ✓ Health standards ✓ Safety rules
			DOMON	✓ Respiratory devices

Source: Proposed by FAEs & EIA Coordinator as per DGMS Norms

10.9.4 Budgetary Provision for Environmental Management

Adequate budgetary provision has been made by the company for execution of Environmental Management Plan. The Table 10.10 gives overall investment on the environmental safeguards and recurring expenditure for successful monitoring and implementation of control measures.

Attribute	Mitigation measures	Provision for Implementation	Capital Cost (Rs.)	Recurring Cost/annum (Rs.)
Air Environment	Compaction, gradation and drainage on both sides	Rental Dozer & drainage construction on haul road @ Rs. 10,000/- per hectare and yearly maintenance @ Rs. 10,000/- per hectare	18700	18700
	Fixed Water Sprinkling Arrangements + Water sprinkling by own water tankers	Fixed sprinkler installation and new water tanker cost for capital; and water sprinkling (thrice a day) cost for recurring	800000	50000
	Air quality will be regularly monitored as per norms within ML area & ambient area	Yearly compliance as per CPCB norms	0	50000
	Muffle blasting – To control fly rocks during blasting	Blasting face will be covered with sand bags / steel mesh / old tyres / used conveyor belts	0	5000

Table 10.10 EMP Budget for Proposed Project

	Wet drilling procedure / latest eco-friendly drill machine with separate dust extractor unit	Dust extractor @ Rs. 25,000/- per unit deployed as capital & @ Rs. 2500 per unit recurring cost for maintenance	100000	10000
	No overloading of trucks/tippers/tractors	Manual Monitoring through Security guard	0	5000
	Stone carrying trucks will be covered by tarpaulin to avoid escape of fines to the atmosphere	Monitoring if trucks will be covered by tarpaulin	0	10000
	Enforcing speed limits of 20 km/hr within ML area	Installation of speed Governors @ Rs. 5000/- per tipper/dumper deployed	10000	0
	Regular monitoring of exhaust fumes as per RTO norms	Monitoring of exhaust fumes	0	2500
	Regular sweeping and maintenance of roads for at least about 200 m from quarry entrance	Provision for 2 labours @ Rs.10,000/labour (Contractual)	0	37400

	Installing wheel wash system near exit gate of quarry	Installation + Maintenance + Supervision	50000	20000
	Total Air Environment	978700	208600	
Noise Environment	Source of noise will be transportation vehicles, and HEMM. For this, proper maintenance will be done at regular intervals.	Provision made in Operating Cost	0	0
	Oiling & greasing of Transport vehicles and HEMM at regular interval will be done.	Provision made in Operating Cost	0	0
	Adequate silencers will be provided in all the diesel engines of vehicles.	Provision made in Operating Cost	0	0
	It will be ensured that all transportation vehicles carry a fitness certificate.	Provision made in Operating Cost	0	0
	Safety tools and implementations that are required will be kept adequately near blasting site at the time of charging.	Provision made in OHS part	0	0

	Line Drilling all along the boundary to reduce the PPV from blasting activity and implementing controlled blasting.	Provision made in Operating Cost	0	0
	Proper warning system before blasting will be adopted and clearance of the area before blasting will be ensured.	Blowing Whistle by Mining Mate / Blaster / Competent Person	0	0
	Provision for portable blaster shed	Installation of portable blasting shelter	0	0
	NONEL Blasting will be practiced to control Ground vibration and fly rocks	Rs. 30/- per 6 tons of blasted material	0	0
	Total Noise Environment		0	0
Water Environment	Water Management	Provision for garland drain @ Rs. 10,000/- per hectare with maintenance of Rs. 5,000/- per annum	18700	9350
	Total Water Environment	t	18700	9350

Waste Management	Waste management (Spent Oil, Grease etc.,)	Provision for domestic waste collection and disposal through authorized agency (capital cost, recurring cost for collection /disposal).	25000	20000
		Installation of dust bins	5000	2000
	Bio toilets will be made available outside mine lease on the land of owner itself	Provision made in Operating Cost	0	0
	Total Waste Management	t	30000	22000
Implementation of EC, Mining Plan & DGMS Condition	Size 6' X 5' with blue background and white letters as mentioned in MoM Appendix II by the SEAC TN	Fixed display board at the quarry entrance as permanent structure	10000	1000
	Total Implementation of EC & I	Mining	10000	1000
Occupational Health	Workers will be provided with Personal Protective Equipment	Provision of PPE @ Rs. 4000/- per employee with recurring based on	88000	22000

and Safety		wear and tear (say, @ Rs. 1000/- per employee)		
	Health checkup for workers will be provisioned	IME & PME Health checkup @ Rs. 1000/- per employee	0	22000
	First aid facility will be provided	Provision of 2 Kits per Hectare @ Rs. 2000/-	0	7480
	Mine will have safety precaution signages, boards.	Provision for signages and boards made	10000	2000
	Barbed Wire Fencing to quarry area will be provisioned.	Per Hectare fencing Cost @ Rs. 2,00,000/- with Maintenance of Rs 10,000/- per annum	374000	18700
	No parking will be provided on the transport routes. Separate provision on the south side of the hill will be made for vehicles /HEMMs. Flaggers will be deployed for traffic management	Parking area with shelter and flags @ Rs. 50,000/- per hectare project and Rs. 10,000/- as maintenance cost	93500	18700
	Installation of CCTV cameras in the mines and mine entrance	Camera 4 Nos, DVR, Monitor with internet facility	30000	5000

	Implementation as per Mining Plan and ensure safe quarry working	Mines Manager (1 st Class / 2 nd Class / Mine Foreman) under regulation 34 / 34 (6) of MMR, 1961 and Mining Mate under regulation 116 of MMR,1961 @ 40,000/- for Manager & @ 25,000/- for Foreman / Mate	0	780000
	Total Occupational Health and	Safety	595500	875880
Development of Green Belt	Green belt development - 500 trees per hectare (200 Inside Lease Area & 300 Outside Lease Area)	Site clearance, preparation of land, digging of pits / trenches, soil amendments, transplantation of saplings @ 200 per plant (capital) for plantation inside the lease area and @ 30 per plant maintenance (recurring))"	74800	11220
		Avenue plantation @ 300 per plant (capital) for plantation outside the lease area and @ 30 per plant maintenance (recurring)	168300	16830

	Total Development of Green	Belt	243100	28050
Mine Closure Activity	Closure includes 10% of the amount allott fencing, and garland drainage (Rule 27 in N 2 lakhs per hectare or minimum amount	ICDR 2017 for Cat B mines will pay	0	63580
Green fund	G.O.(Ms). No.23, Dated: 28.09.2021	Section IVA of TNMMCR 1959 (@10% of Seigniorage Fee) (Seigniorage Fee for granite waste = Rs. 265 and for granite recovery = Rs. 3133)	5883172	0
	Total EMP Budget		7759172	1144880 (Exclude. Mine Closure Cost)

I st Year	II nd Year	III rd Year	IV th Year	V th Year (Including Mine Closure Cost)	Total Recurring Cost	Total EMP Cost
1144880	1202124	1262230	1325342	1455189	6389765	14148937

Table 10.11 Estimation of Overall EMP Budget after Adjusting 5% Annual Inflation

In order to implement the environmental protection measures, an amount of Rs.7759172 as capital cost and Rs.1144880 as recurring cost/annum is proposed considering present market price considering present market scenario for the proposed project. After the adjustment of 5% inflation per year, the total recurring cost over 5 years is Rs.6389765 and the overall EMP cost for 5 years will be Rs.14148937, as shown in Table 10.11.

10.10 CONCLUSION

Various aspects of mining activities were considered and related impacts were evaluated. Considering all the possible ways to mitigate the environmental concerns Environmental Management Plan was prepared and fund has been allocated for the same. The EMP is dynamic, flexible and subjected to periodic review. For project where the major environmental impacts are associated, EMP will be under regular review. Senior Management responsible for the project will conduct a review of EMP and its implementation to ensure that the EMP remains effective and appropriate. Thus, the proper steps will be taken to accomplish all the goals mentioned in the EMP and the project will bring the positive impact in the study area.

CHAPTER XI SUMMARY AND CONCLUSION

11.0 INTRODUCTION

This EIA report was prepared in compliance with ToR obtained vide Letter No. SEIAA-TN/F.No.10214/SEAC/ToR-1559/2023 dated 27.09.2023. by considering two proposed quarries and two existing quarries in a cluster with the total extent of 8.78.5 hectares in Jagadevipalayam Village, Bargur Taluk, Krishnagiri District and Tamil Nadu. Cluster area was calculated as per MoEF & CC Notification S.O. 2269(E) Dated 1st July 2016. Baseline monitoring studies were carried out during the period of October–December, 2023.

11.1 PROJECT DESCRIPTION

The proposed project deals with excavation of multi colour granite which is primarily used as flooring stone in construction projects. The method adopted for granite excavation is a mechanized open cast mining method involving formation of benches with 5 m height and 5 m width. The proposed project area is located between latitudes from 12°28'42.19792"N to 12°28'49.68820"N and longitudes from 78°21'38.32342"E to 78°21'45.51566"E in Jagadevipalayam Village, Bargur Taluk, Krishnagiri District, Tamil Nadu. The project site is a Government land with the extent of 1.87.0ha leased for the project proponent, Tmt.M.Sadhana Colour Granites. The proponent had applied for quarry lease on 07.11.2020 to extract granite and obtained the precise area communication letter issued by Industries (MME.2) Department, Secretariat Chennai Rc.no.901/MME.2/2021-1, dated.26.02.2021. Based on the precise area communication letter, mining plan was prepared. The mining plan thus prepared was approved by Director of Geology and Mining, Chennai (Rc.No.6943/MM4/2020, dated:12.05.2023).

According to the approved mining plan, about 14031 m³ of granite will be mined up to the depth of 30m (15m AGL + 15m BGL) in the first five years. Of the total quantity, 14031 m³ of granite is marketable and the rest is stockpiled as wastes. To achieve the estimated production, 4 jack hammers, 2 compressors, 2 diamond wire saws, 1 Line drilling machinery 1 excavator, and 2 tippers will be deployed. To operate the machineries and to extract the granite, about 22 persons will be employed. At the end of the quarry life, about 1.04.00 ha of land would have been utilized for quarrying, 0.43.86 ha of land for waste dump, 0.02.00 ha for infrastructures, 0.04.0 ha for roads, 0.30.00 ha for green belt development, and the remaining 0.03.14 ha would have been left as unutilized area.

11.2 DESCRIPTION OF THE ENVIRONMENT

The baseline monitoring studies were carried out during October through December, 2023 to assess the existing environmental conditions in the study area. For the purpose of the EIA studies, project area was considered as the core zone and area outside the project area up to 5 km radius from the periphery of the project site was considered as buffer zone. Baseline Environmental data has been collected for land, water, noise, ecology, socio-economy, and traffic.

11.2.1 Land Environment

Land Use and Land Cover (LU/LC) map, as shown in Figure 3.3 was prepared using Sentinel II image for the study area of 5 km radius. Totally, eight LULCs were mapped. The areal extent of each LULC is provided in Table 3.2. Of the total area, mining area covers only 12.83 ha of which lease area of 1.87.0 ha contributes only about 0.02%.

11.2.2 Soil Characteristics

Physical Characteristics

The soil samples in the study area show loamy textures varying between silty clay loam, silty loam and sandy loam. pH of the soil varies from 6.2 to 7.8 indicating slightly acidic to slightly alkaline nature. Electrical conductivity of the soil varies from 45 to 560 μ s/cm Water Content ranges between 1.2 and 5.9%.

Chemical Characteristics

Nitrogen ranges between 0.8 and 1.4 mg/kg. Phosphate ranges between 0.03 and 0.09%. Potassium ranges between 0.018 and 0.055% Calcium ranges between <1.0 and <1.0 mg/kg. Organic matter content ranges between 3.1 and 9.4 %.

11.2.3 Water Environment

Surface Water

Mattur River, Bargur River and Kumaranganapalli Lakes are the three prominent surface water resources present in the study area. These are ephemeral in nature, which convey water only after rainfall events. Three surface water samples, known as SW1, SW2 and SW3 were collected from the three surface water bodies to assess the baseline water quality. Table 3.6*a* summarizes surface water quality data of the three samples.

Results for surface water samples in the Table 3.6*a* indicate that the physical, chemical and biological parameters, and heavy metals are within permissible limits in comparison with standards of IS10500:2012.

Ground Water

Five groundwater samples were collected from bore wells and analyzed for physicochemical conditions, heavy metals and bacteriological contents in order to assess baseline quality of ground water. Results for ground water samples indicate that all the physical, chemical and biological parameters and heavy metals are within permissible limits in comparison with standards of IS10500:2012.

11.3 AIR ENVIRONMENT

Site Specific Meteorology

Site specific meteorology during the study period was recorded by an automated weather station. According to the onsite data, the temperature in October, 2023 varied from 15.33 to 30.28° C with the average of 23.83° C; in November, 2023 from 12.49 to 29.24° C with the average of 22.0° C; and in December, 2023 from 14.02 to 27.78° C with the average of 21.06° C. In October, 2023, relative humidity ranged from 40.81 to 100 % with the average of 81.67%; in November, 2023, from 49.19 to 100 % with the average of 88.20%; and in December,2023, from 42.94 to 100 % with the average of 85.88%. The wind speed in October, 2023 varied from 0.52 to 7.68 m/s with the average of 2.56 m/s; in November, 2023 from 0.65 to 6.40 m/s with the average of 2.68 m/s; and in December, 2023 from 0.15 to 8.42 m/s with the average of 3.39 m/s. In October,2023, from 0.22 to 359.81° with the average of 90.53° ; and in December, 2023, from 0.76 to 357.83° with the average of 89.92° . In October,2023, surface pressure varied from 93.58 to 94.47kPa with the average of 94.08 kPa; in November, 2023, from 93.66 to 94.52kPa with the average of 94.05 kPa

Ambient Air Quality Results

As per the monitoring data, $PM_{2.5}$ ranges from 15.5 μ g/m³ to 21.5 μ g/m³; PM_{10} from 35.7 μ g/m³ to 43.5 μ g/m³; SO₂ from 11.9 μ g/m³ to 16.2 μ g/m³; NO₂ from 15.9 μ g/m³ to 22.3 g/m³. The concentration levels of the pollutants fall within the acceptable limits of NAAQS prescribed by CPCB

11.4 NOISE ENVIRONMENT

Noise levels recorded in buffer zone during day time varied from 39.5 to 45.8 dB (A) Leq and during night time from 35.9 to 43.3 dB (A) Leq. Thus, the noise level for industrial

and residential area meets the requirements of CPCB. The results are also depicted below in Figures 3.19 and 3.20.

11.5 BIOLOGICAL ENVIRONMENT

Biological assessment of the site was done to identify ecologically sensitive areas and whether there are any rare, endangered, endemic or threatened (REET) species of flora & fauna in the core area as well its buffer zone to be impacted. The study has also been designed to suggest suitable mitigation measures, if necessary, for protection of wildlife habitats and conservation of REET species if any. The study found that there is no endemic, endangered migratory fauna found in the area. This area is not also a migratory path of any faunal species. Hence, this small mining operation over short period of time will not have any significant impact on the surrounding flora and fauna.

11.6 SOCIO-ECONOMIC ENVIRONMENT

An attempt has been made to assess the impact of the proposed mining project on Socioeconomic aspect of the study area. The various attributes that have been taken into account are population composition, employment generation, occupational shift, household income and consumption pattern. Implementation of the Proposed Mine Project will generate both direct and indirect employment. Besides, mining operation will be legally valid and it will bring income to the state exchequer. At present seasonal agriculture is the main occupation of the people as more than half of the population depends on it. With the implementation of the proposed mining project the occupational pattern of the people in the area will change making more people engaged in mining-based activities rather in seasonal agriculture.

11.7 ANTICIPATED ENVIRONMENTAL IMPACTS AND MITIGATION MEASURES FOR PROPOSED PROJECT

The summary of anticipated adverse environmental impacts due to the proposed project and mitigation measures are given in Table 11.2.

Impact		Mitigation Measure
Lan	d Er	wironment
 Destruction of natural landscapes 	*	Mining will be carried out as per approved mine
 Changes in soil characteristics 		plan in scientific and systematic way
 Soil erosion and slope instability 	*	Safety Zone or Buffer area will be maintained
		and will not be mined and instead plantation
		will be carried out in the safety zone
	*	Barbed wire fencing will be provided all along
		the proposed mine boundary

Table 11.2 Anticipated Impact	s & Mitigation Measures
-------------------------------	-------------------------

Wat	 At conceptual stage, the land use pattern of the quarry will be changed into Greenbelt area and temporary reservoir Construction of garland Construction of garland drains all around the quarry pit and construction of settling traps at strategic location in lower elevations to prevent soil erosion due to surface runoff during rainfall and also to collect the storm water for various uses within the proposed area ter Environment
 ✤ Decrease in aquifer recharge and 	♦ Construction of garland drains all around the
 Decrease in aquifer recharge and increase in surface runoff; Disturbance to land drainage, overload and erosion of watercourses; Changes to the surface over which water flows; Changes to surface and groundwater resources quantity and quality due to stream blockage and contamination by particulate matter or waste; Contamination of aquifers due to removal of the natural filter medium. 	 quarry pit and construction of settling traps at strategic location in lower elevations to prevent soil erosion due to surface runoff during rainfall and also to collect the storm water for various uses within the proposed area De-silting will be carried out before and immediately after the monsoon season and the settling tank and drains will be cleaned weekly, especially during monsoons Domestic sewage from site office & urinals/latrines provided in project area will be discharged through septic tank followed by soak pit system. Tippers & HEMM will be washed in a designated area and the washed water will be routed through drains to a settling tank, which has an oil & grease trap, only clear water will
	be reused for greenbelt development.
Air	r Environment
✤ Generation of Fugitive Dust	✤ Haul roads will be well maintained by
 Dust will be generated mainly during excavation, loading &unloading activities. Gaseous pollutants will by generated mostly by the traffic. Reduction in visibility due to dust plumes. Coating of surfaces leading to 	 ensure that mud and dust deposits do not accumulate. To ensure that dust and debris is minimised on the access road, all the tipper drivers will be instructed to use water spray system on all the tyres and spray water on the loaded material that
 annoyance and loss of amenity. Physical and/or chemical contamination and corrosion. 	is provided at the compound area before leaving the site

 Increase in the concentration of suspended particles in runoff water. Coating of vagatation loading to 	 Speed restrictions will be imposed to avoid spillage of loaded materials upon the road and to reduce wear and tear of the road. Washly impositions of the condition of the
 Coating of vegetation leading to reduced photosynthesis, Inhibited growth, destroying of foliage, degradation of crops; 	Weekly inspections of the condition of the access road by competent person employed, and immediate action will be taken to address any potholes or damage to the road surface.
 Increase in health hazards due to inhalation of dust. 	Dust wetting agents can be mixed with the water applied to haul roads during hot, dry weather conditions to increase the duration that the road
	surface remains damp.Personal Protective Equipment's will be
	provided to all workers
	 All drilling rods used will have dust suppression
	systems fitted which injects water into the hole.
	Wet gunny bags will be used as a cover while drilling.
	\bullet The blast zone will be kept damp by the
	application of water from the rain gun fitted to
	the water tanker prior to each blast to control
	any fugitive dust emissions that could arise from
	the surface during detonation.A daily visual inspection shall be conducted by
	A daily visual inspection shall be conducted by the site manager who will keep a daily log of all process operations and site activities and note any malfunctions which could lead to abnormal
	emissions from the quarry operations.
	A site speed limit of 20 km/h will be set to minimise the potential for dust generation
	Weekly maintenance programme to identify machinery due for maintenance, based on the number of hours it has been in operation.
	 Air filters are renewed after every 10°0 hours of
	use, unless otherwise indicated by an on-board
	computer system.
	✤ All site machineries & tippers will be serviced
	and maintained 6 months once and drivers will report any defects immediately to the site
	manager to enable repairs to be carried out
	promptly.
Noi	se & Vibration
 Annoyance and deterioration of the 	 Usage of sharp drill bits while drilling which
quality of life;	will help in reducing noise;

 Propelling of rocks fragments by blasting. 	 Secondary blasting will be totally avoided and hydraulic rock breaker will be used for breaking
 Shaking of buildings and people 	boulders;
due to blasting;	 Proper maintenance, oiling and greasing of
<i>C</i> ,	machines will be done every week to reduce
	generation of noise;
	 Provision of sound insulated chambers for the
	workers working on machines (HEMM)
	producing higher levels of noise;
	Silencers / mufflers will be installed in all
	machineries;
	 Green Belt/Plantation will be developed around
	the project area and along the haul roads. The
	plantation minimizes propagation of noise;
	 Personal Protective Equipment (PPE) like ear
	muffs/ear plugs will be provided to the
	operators of HEMM and persons working near
	HEMM and their use will be ensured though
Dialog	training and awareness.
	ical Environment
 Direct impacts include land clearance and excavation causing 	 Only some common herbs, shrubs and grass will be cleared. So, there will be no impact on
destruction of flora and fauna and	the biodiversity.
loss of habitats;	 Green belt development with suitable species
 Indirect impacts include habitat 	will enhance the biodiversity of the project area.
degradation due to noise, dust, and	✤ The core zone or buffer zone does not
human activity.	encompass any threatened flora or fauna
	species.
Socio-Eco	onomic Environment
✤ Health and safety of workers and	✤ The mining activity puts negligible change in
the general public;	the socio-economic profile.
\clubsuit Increase in traffic volumes and	✤ Around 22 local workers will get employment
sizes of road vehicles;	opportunities along with periodical training to
\clubsuit Economic issues, including the	generate local skills.
increase in employment	 New patterns of indirect employment/ income
opportunities;	will generate.
	 Regular health check-up camp.
	• Assistance to schools and scholarship to
	children will be provided.
	 A state of the state o
 Exposure to Dust Noise and Vibration Exposure 	
 Noise and Vibration Exposure Physical Hazards 	amenities like drinking water etc.
• Thysical Hazards	

 exposure appliances, such as dust masks, helmets, shoes, safety awareness programs, awards, posters, slogans related to safety etc. Training of employees for use of safety appliances and first aid in vocational training centre. Weekly maintenance and testing of all equipment as per manufacturers' guidelines. Pre placement and Yearly Medical Examination of all workers by a medical Officer First Aid facility will be provided at the mine
 slogans related to safety etc. Training of employees for use of safety appliances and first aid in vocational training centre. Weekly maintenance and testing of all equipment as per manufacturers' guidelines. Pre placement and Yearly Medical Examination of all workers by a medical Officer
 Training of employees for use of safety appliances and first aid in vocational training centre. Weekly maintenance and testing of all equipment as per manufacturers' guidelines. Pre placement and Yearly Medical Examination of all workers by a medical Officer
 appliances and first aid in vocational training centre. Weekly maintenance and testing of all equipment as per manufacturers' guidelines. Pre placement and Yearly Medical Examination of all workers by a medical Officer
 centre. Weekly maintenance and testing of all equipment as per manufacturers' guidelines. Pre placement and Yearly Medical Examination of all workers by a medical Officer
 Weekly maintenance and testing of all equipment as per manufacturers' guidelines. Pre placement and Yearly Medical Examination of all workers by a medical Officer
equipment as per manufacturers' guidelines. Pre placement and Yearly Medical Examination of all workers by a medical Officer
 Pre placement and Yearly Medical Examination of all workers by a medical Officer
Examination of all workers by a medical Officer
Officer
First Aid facility will be provided at the mine
site.
Close surveillance of the factors in working
environment and work practices which may
affect environment and worker's health by the
mine's manager employed.
 Working of mine as per approved mining plan
and environmental plans

11.8 ANALYSIS OF ALTERNATIVES

There are no alternatives suggested as the proposed mining area has the following advantages:

- ✤ The mineral deposit occurs in a non-forest area.
- * There is no habitation within the applied lease area; hence no R & R issues exist.
- There is no river, stream, nallas and water bodies in the or passing through the applied mine lease areas.
- ✤ Availability of skilled, semi-skilled and unskilled workers in this region.
- All the basic amenities such as medical, firefighting, education, transportation, communication and infrastructural facilities are accessible.
- Mine connectivity through road and rail is good.
- The proposed mining operations do not intersect the ground water level. Hence, no impact on ground water environment.

11.9 ENVIRONMENTAL MONITORING PROGRAM

Environmental Monitoring program will be conducted for various environmental components such as air quality, meteorology, water quality, water level monitoring, soil quality, noise level, vibration, and greenbelt as per conditions stipulated in Environmental Clearance Letter issued by SEIAA & Consent to Operate issued by TNPCB. For this

environmental monitoring program, Rs. **2,95,000** /- per annum will spent by the project proponent. The monitored data on air quality, water quality, noise levels and other environmental attributes will be periodically examined by the cluster mine management coordinator and Respective Head of Organization and submitted to Tamil Nadu State Pollution Control Board in the Compliance to CTO Conditions & environmental audit statements every year to MoEF & CC and Half-Yearly Compliance Monitoring Reports to MoEF & CC Regional Office and SEIAA.

11.10 ADDITIONAL STUDIES

Risk Analysis & Disaster Management Plan

The methodology for the risk assessment has been based on the specific risk assessment guidance issued by the Directorate General of Mine Safety (DGMS), Dhanbad, vide Circular No.13 of 2002, dated 31stDecember, and 2002. The DGMS risk assessment process is intended to identify existing and probable hazards in the work environment and all operations and assess the risk levels of those hazards in order to prioritize those that need immediate attention. Further, mechanisms responsible for these hazards are identified and their control measures set to time table are recorded along with pinpointed responsibilities.

In the unlikely event that a consequence has occurred, disaster management kicks in. This includes instituting procedures pertaining to a number of issues such as communication, rescue, and rehabilitation. These are addressed in the disaster management plan. Both, the RA and DMP, are living documents and need to be updated whenever there are changes in operations, equipment, or procedures Assessment is all about preventing accidents and taking necessary steps to prevent it from happening.

The Disaster Management Plan (DMP) is a guide, giving general considerations, directions, and procedures for handling emergencies likely to arise from planned operations. The DMP has been prepared on the basis of the Risk Assessment and related findings covered in the report.

Cumulative Studies

- The results on the cumulative impact of the proposed project on air environment of the cluster do not exceed the permissible limits set by CPCB for air pollutants.
- The cumulative results of noise for the habitation in consideration do not exceed the limit set by CPCB for residential areas for daytime.
- The proposed projects will allocate Rs.1360000/- towards CER as recommended by SEAC.

- The proposed projects will directly provide jobs to 49 local people, in addition to indirect jobs.
- The proposed two projects will plant about 2665 trees in and around the lease area.
- The proposed two projects will add traffic of 99 PCU per day to the nearby roads.

11.11 PROJECT BENEFITS FOR PROPOSED PROJECT

Various benefits are envisaged due to the proposed mine and benefits anticipated from the proposed project to the locality, neighbourhood, region and nation as a whole are:

- ✤ Direct employment to 22 local people
- Rain water harvesting structures to augment the water availability for irrigation and plantation and ground water recharge
- Creation of community assets (infrastructure) like school buildings, village roads/ linked roads, dispensary & health Centre, community Centre, market place etc.,
- Strengthening of existing community facilities through the Community Development Programme
- Skill development & capacity building like vocational training
- Awareness program and community activities, like health camps, medical aids, sports & cultural activities, plantation etc.,
- CSR activities mainly contributing to education, health, training of women self-help groups and infrastructure etc., will be taken up in the Jagadevipalayam Village. CSR budget is allocated.
- ✤ Rs. 600000 will be allocated for CER.

11.12 ENVIRONMENT MANAGEMENT PLAN

In order to implement the environmental protection measures, an amount of Rs.7759172 as capital cost and Rs.1144880 as recurring cost/annum is proposed considering present market price considering present market scenario for the proposed project. After the adjustment of 5% inflation per year, the total recurring cost over 5 years is Rs.6389765 and the overall EMP cost for 5 years will be Rs.14148937.

11.13 CONCLUSION

EIA study was performed as per the approved ToR. Various environmental attributes were studied relating with aspects of mining activities. The related impacts were identified and evaluated. Considering all the possible ways to mitigate the environmental concerns Environmental Management Plan was prepared and accordingly fund was allocated. The EMP

has been dynamic, flexible and subject to periodic review. CER activities were identified and for its time bound implementation, fund has been allocated.

The project will increase the revenue of the State Govt. as well as it will help in the social upliftment of the local community. The green belt development programme will help in increasing the green cover in the area. Thus, the proposed project is not likely to affect the environment or adjacent ecosystem in an adverse way.

The Mines Management will be responsible for the project review of EMP and its implementation to ensure that the EMP remains effective and appropriate. Thus, the proper steps will be taken to accomplish all the goals mentioned in the EMP and the project will bring the positive impact in the study area.

CHAPTER XII

DISCLOSURES OF CONSULTANT

The Project Proponent, **Tmt.M.Sadhana** has engaged **Geo Technical Mining Solutions**, a NABET accredited consultancy for carrying out the EIA study as per the ToR issued.

Address of the consultancy:

No: 1/213B Natesan Complex, Oddapatti, Dharmapuri – 636705, Tamil Nadu, India. Email:<u>info.gtmsdpi@gmail.com</u> Web: <u>www.gtmsind.com</u> Phone: 04342 232777.

The accredited experts and associated members who were engaged in this EIA study

are given below:

S.No.	Name of the expert	In house/ Empanelled	Sector	Functional Area	Category		
	Approved Functional Area Experts & EC						
1.	Dr. S. Karuppannan	EIA Coordinator (EC) In-house	1(a)(i)	Mining	В		
2.	Dr. M. Vijayprabhu	In-house FAE	1(a)(i)	HG, LU, GEO	В		
3.	Dr. J. Rajarajeswari	In-house, FAE	1(a)(i)	EB, SC	В		
4.	Dr. G. Prabakaran	In-house, FAE	1(a)(i)	SE	В		
5.	Dr. R. Arunbalaji	In-house, FAE	1(a)(i)	AP, AQ, NV	В		
6.	J.N. Manikandan	Empanelled FAE	1(a)(i)	RH, SHW, AP	В		
7.	Dr. S. Malar	In-house, FAE	1(a)(i)	WP	В		
8.	G. Umamaheswaran	In-house, FAE	1(a)(i)	HG, LU, GEO	В		
9.	S. Gopalakrishnan	In-house, FAE	1(a)(i)	HG, GEO	В		
10.	P. Venkatesh	In-house, FAE	1(a)(i)	AP	В		
11.	Dr.D.Kalaimurugan	In-house, FAE	1(a)(i)	SC	В		
	Ар	proved Functional A	rea Associa	tes			
12.	G. Prithiviraj	FAA	1(a)(i)	LU, HG	В		
13.	C. Kumaresan	FAA	1(a)(i)	NV	В		
14.	P. Vellaiyan	FAA	1(a)(i)	HG, GEO	В		
15.	P.Dhatchayini	FAA	1(a)(i)	AQ	В		
16.	V.Malavika	FAA	1(a)(i)	NV, SHW	В		
		Abbreviation	ns				

EC	EIA Coordinator	NV	Noise and Vibration
FAE	Functional Area Expert	SE	Socio Economics
FAA	Functional Area Associates	HG	Hydrology, ground water and water conservation
ТМ	Team Member	SC	Soil conservation
GEO	Geology	RH	Risk assessment and hazard management
WP	Water pollution monitoring, prevention and control	SHW	Solid and hazardous wastes
AP	Air pollution monitoring, prevention and control	MSW	Municipal Solid Wastes
LU	Land Use	ISW	Industrial Solid Wastes
AQ	Meteorology, air quality modelling, and prediction	HW	Hazardous Wastes
EB	Ecology and bio-diversity	GIS	Geographical Information System

DECLARATION BY EXPERTS CONTRIBUTING TO THE EIA & EMP

I, hereby, certify that I was a part of the EIA team in the following capacity that developed the EIA & EMP report.

Signature	:	apanz
Date	:	
Name	:	Dr. S. Karuppannan
Designation	:	EIA Coordinator
Name of the EIA Consultant Organization	:	Geo Technical Mining Solutions
Period of Involvement	:	Till date

We, the FAEs and FAAs hereby declare that information furnished in this EIA/EMP report for Tmt.M. Sadhana Colour granite project with the extent of 1.87.0 ha situated in the cluster with the extent of 8.78.5 ha in Jagadevipalayam Village, Bargur Taluk, Krishnagiri District and Tamil Nadu is true and correct to the best of our knowledge.

List of Functional Area Experts Engaged in this Project	
---	--

S. No.	Functional Area	Involvement	Name of the Experts	Signature
1	AP	 Identification of different sources of air pollution due to the proposed mine activity Prediction of air pollution and 	J.N. Manikandan	liblept
		propose mitigation measures / control measures	P. Venkatesh	P. Une

2	WP	 Suggesting water treatment systems, drainage facilities Evaluating probable impacts of effluent/waste water discharges into the receiving environment/water bodies and suggesting control measures. 	Dr. S. Malar	S. mahf.
3	HG	 Interpretation of ground water table and predict impact and propose mitigation measures. Analysis and description of aquifer Characteristics 	Dr. M. Vijay Prabhu	N. (20 mgn)
4	GEO	 Field Survey for assessing the regional and local geology of the area. Preparation of mineral and geological maps. Geology and Geo morphological analysis/description and Stratigraphy/Lithology. 	G.Gopala Krishnan	Bleep Poris 15
5	SE	 Revision in secondary data as per Census of India, 2011. Impact Assessment & Preventive Management Plan Corporate Environment Responsibility. 	Dr. G. Prabhakaran	Pralation
6	EB	 Collection of Baseline data of Flora and Fauna. Identification of species labelled as Rare, Endangered and threatened as per IUCN list. Impact of the project on flora and fauna. Suggesting species for greenbelt development. 	Dr.J. Rajarajeshwari	J. Cyt =
7	RH	 Identification of hazards and hazardous substances Risks and consequences analysis Vulnerability assessment Preparation of Emergency Preparedness Plan Management plan for safety. 	J.N. Manikandan	libert

8	LU	 Construction of Land use Map Impact of project on surrounding land use Suggesting post closure sustainable land use and mitigative measures. 	G.Uma Maheswaran	a umanility
9	NV	 Identify impacts due to noise and vibrations Suggesting appropriate mitigation measures for EMP. 	Dr.R. Arun Balaji	R filalizi
10	AQ	 Identifying different source of emissions and propose predictions of incremental GLC using AERMOD. Recommending mitigations measures for EMP 	Dr.R. Arun Balaji	R faligi
11	SC	• Assessing the impact on soil environment and proposed mitigation measures for soil conservation	Dr. D.Kalaimurugan	Diffinint
12	SHW	 Identify source of generation of non-hazardous solid waste and hazardous waste. Suggesting measures for minimization of generation of waste and how it can be reused or recycled. 	J.N. Manikandan	liblept

List of Functional Area Associate Engaged in this Project

S.No.	Name	Functional Area	Involvement	Signature
1	G. Prithiviraj	LU, HG	 Site visit with FAE Provide inputs & Assisting FAE for LU and HG 	GP-5-7.
2	C. Kumaresan	NV	 Assistance to FAE in both primary and secondary data collection Assistance in noise prediction modelling 	fracont - c
3	P. Vellaiyan	HG & GEO	 Field visits along with FAE Assistance to FAE in both primary and secondary data collection 	Approximit
4	P. Dhatchayini	AQ	 Site visit with FAE Assistance to FAE in collection of both primary and secondary data 	P. Dhatingin

5	V. Malavika	NV, SHW	 Site visit along with FAE Assistance in report preparation 	V-Hab
	DECI ARATI	ON RV THE F	IFAD OF THE ACCREDITED CON	SULTANT

DECLARATION BY THE HEAD OF THE ACCREDITED CONSULTANT ORGANIZATION

I, Dr. S. KARUPPANNAN, Managing Partner, Geo Technical Mining Solutions, hereby, confirm that the above-mentioned functional area experts and team members prepared the EIA/EMP report for Tmt.M. Sadhana Colour granite quarry project with the extent of 1.87.0 ha located within the cluster of 8.78.5 ha in Jagadevipalayam Village, Bargur Taluk, Krishnagiri District and Tamil Nadu is true and correct to the best of my knowledge. Signature :

Date	:	
Name	:	Dr. S. Karuppannan
Designation	:	Managing Partner
Name of the EIA Consultant Organization	:	Geo Technical Mining Solutions
NABET Certificate No & Issue Date	:	NABET/EIA/2124/SA 0184
Validity	:	Till April 02, 2024



THIRU.DEEPAK S.BILGI, I.F.S.

STATE LEVEL ENVIRONMENT IMPACT ASSESSMENT AUTHORITY-TAMILNADU 3rd Floor, Panagal Maaligai, No.1, Jeenis Road, Saidapet, Chennai - 600 015. Phone No. 044-24359973

Fax No. 044-24359975

TERMS OF REFERENCE (ToR)

Lr No.SEIAA-TN/F.No.10214/SEAC/ToR-1559/2023 Dated:27.09.2023.

To

Tmt.M.Sadhana,

W/o. Madhaiyan

No.2/A2, 3rd Cross,

Gopalakrishna Colony,

Krishnagiri Taluk,

Krishnagiri District-635001

Sir / Madam,

Sub: SEIAA, Tamil Nadu – Terms of Reference with public Hearing (ToR) for the Proposed Colour Granite Quarry over an extent of 1.87.0Ha at SF.No.366 (Part) of Jagadevipalayam Village, Bargur Taluk, Krishnagiri District, Tamil Nadu by Tmt. M. Sadhana- under project category – "B1" and Schedule S.No.1 (a) – ToR issued along with Public Hearing - preparation of EIA report – Regarding.

Ref: 1. Online proposal No.SIA/TN/MIN/435951/2023, dated:08.07.2023.

2. Your application submitted for Terms of Reference dated: 17.07.2023.

4. Minutes of the 407th SEAC meeting held on 07.09.2023.

5. Minutes of the 658th SEIAA meeting held on 26.09.2023 & 27.09.2023.

Kindly refer to your proposal submitted to the State Level Impact Assessment Authority for Terms of Reference.

The proponent, Tmt.M.Sadhana has submitted application for Terms of Reference (ToR) in Form-I, Pre- Feasibility report for Proposed Colour Granite Quarry over an extent of 1.87.0Ha at SF.No.366 (Part) of Jagadevipalayam Village, Bargur Taluk, Krishnagiri District, Tamil Nadu.

MEMBER SECRETARY SEIAA-TN

Page 1 of 22

Discussion by SEAC and the Remarks:-

Proposed Colour Granite Quarry over an extent of 1.87.0Ha at SF.No.366 (Part) of Jagadevipalayam Village, Bargur Taluk, Krishnagiri District, Tamil Nadu by Tmt. M. Sadhana - For Terms of Reference.

(SIA/TN/MIN/435951/2023, Dated: 08.07.2023)

The proposal was placed in the 407th SEAC Meeting held on 07.09.2023. The details of the project furnished by the proponent are given on the website (parivesh.nic.in).

The SEAC noted the following:

- The Project Proponent, Tmt.M.Sadhana has applied for Terms of Reference for the Proposed Colour Granite Quarry over an extent of 1.87.0Ha at SF.No. 366 (Part) of Jagadevipalayam Village, Bargur Taluk, Krishnagiri District, Tamil Nadu.
- The project/activity is covered under Category "B1" of Item 1(a) " Mining of mineral of the Schedule to the EIA Notification, 2006.
- 3. As per the mining plan the lease period is for 20 years. The mining plan is for the period of Five years & the production should not exceed 1,07,744m³ of ROM, 14,031m³ of Colour Granite @ 20% Recovery, 56,123m³ of Granite Waste @ 80%, 1560m³ of Topsoil & 36,030m³ of Weathered Rock with an ultimate depth of mining is 30m (15m AGL + 15m BGL) The annual peak production is 34,840m³ of ROM (2nd Year), 3119m³ Colour Granite @ 20% Recovery (1st Year), 12,475m³ of Granite Waste @ 80% (1st Year), 1560m³ of Topsoil (2nd Year) & 19380m³ of Weathered Rock (2nd year).

Based on the presentation made by the proponent, SEAC decided to recommend for grant of Terms of Reference (TOR) with Public Hearing, subject to the following TORs, in addition to the standard terms of reference for EIA study for non-coal mining projects and details issued by the MOEF & CC to be included in EIA/EMP Report:

- 1. The PP shall furnish ownership details of all survey numbers in EIA report.
- The PP shall submit the 'Action Plan' on the issues raised during the Public Hearing with budgetary provisions for the same.
- The PP shall submit the action plan for the controlled blasting measures so as to reduce the impacts due to the blasting operation in the proposed quarries within 1 km of the proposed quarry.
- 4. The PP shall submit a 'Conceptual Mining Plan' indicating the accessible ramp from the

MEMBER SECRETARY

surface to the pit bottom keeping the benches intact for the dimension as stipulated in the Approved Mining Plan.

- 5. The PP shall enumerate the structures located within 500 m radius of the proposed quarry with classifying the nature of buildings/structures & its age, number of occupants and their profession, distance of its existing location to the proposed quarry.
- 6. In the case of existing/operating mines, a letter obtained from the concerned AD (Mines) shall be submitted and it shall include the following:
 - Original pit dimension (i)
 - (ii) Quantity achieved Vs EC Approved Quantity
 - (iii) Balance Quantity as per Mineable Reserve calculated.
 - (iv) Mined out Depth as on date Vs EC Permitted depth
 - (v) Details of illegal/illicit mining
 - (vi) Violation in the quarry during the past working.
 - (vii) Quantity of material mined out outside the mine lease area
 - (viii) Condition of Safety zone/benches
 - (ix) Revised/Modified Mining Plan showing the benches of not exceeding 6 m height and ultimate depth of not exceeding 50m.
- 7. Details of habitations around the proposed mining area and latest VAO certificate regarding the location of habitations within 300m radius from the periphery of the site.
- 8. The proponent is requested to carry out a survey and enumerate on the structures located within the radius of (i) 50 m, (ii) 100 m, (iii) 200 m and (iv) 300 m (v) 500m shall be enumerated with details such as dwelling houses with number of occupants, whether it belongs to the owner (or) not, places of worship, industries, factories, sheds, etc with indicating the owner of the building, nature of construction, age of the building, number of residents, their profession and income, etc.
- The PP shall submit a detailed hydrological report indicating the impact of proposed quarrying 9. operations on the waterbodies like lake, water tanks, etc are located within 1 km of the proposed quarry.
- 10. The Proponent shall carry out Bio diversity study through reputed Institution and the same shall be included in EIA Report.
- 11. The DFO letter stating that the proximity distance of Reserve Forests, Protected Areas, Sanctuaries, Tiger reserve etc., up to a radius of 25 km from the proposed site.

MEMBER SECRETARY

Page 3 of 22

- 12. In the case of proposed lease in an existing (or old) quarry where the benches are not formed (or) partially formed as per the approved Mining Plan, the Project Proponent (PP) shall the PP shall carry out the scientific studies to assess the slope stability of the working benches to be constructed and existing quarry wall, by involving any one of the reputed Research and Academic Institutions - CSIR-Central Institute of Mining & Fuel Research / Dhanbad, NIRM/Bangalore, Division of Geotechnical Engineering-IIT-Madras, NIT-Dept of Mining Engg, Surathkal, and Anna University Chennai-CEG Campus. The PP shall submit a copy of the aforesaid report indicating the stability status of the quarry wall and possible mitigation measures during the time of appraisal for obtaining the EC.
- 13. However, in case of the fresh/virgin quarries, the Proponent shall submit a conceptual 'Slope Stability Plan' for the proposed quarry during the appraisal while obtaining the EC, when the depth of the working is extended beyond 30 m below ground level.
- 14. The PP shall furnish the affidavit stating that the blasting operation in the proposed quarry is carried out by the statutory competent person as per the MMR 1961 such as blaster, mining mate, mine foreman, II/I Class mines manager appointed by the proponent.
- 15. The PP shall present a conceptual design for carrying out only controlled blasting operation involving line drilling and muffle blasting in the proposed quarry such that the blast-induced ground vibrations are controlled as well as no fly rock travel beyond 30 m from the blast site.
- 16. The EIA Coordinators shall obtain and furnish the details of quarry/quarries operated by the proponent in the past, either in the same location or elsewhere in the State with video and photographic evidences.
- If the proponent has already carried out the mining activity in the proposed mining lease area after 15.01.2016, then the proponent shall furnish the following details from AD/DD, mines,
- 18. What was the period of the operation and stoppage of the earlier mines with last work permit issued by the AD/DD mines?
- 19. Quantity of minerals mined out.
 - · Highest production achieved in any one year
 - · Detail of approved depth of mining.
 - · Actual depth of the mining achieved earlier.
 - Name of the person already mined in that leases area.
 - · If EC and CTO already obtained, the copy of the same shall be submitted.

MBER SECRET

Lr No.SEIAA-TN/F.No.10214/SEAC/ToR-1559/2023 Dated:27.09.2023

- Whether the mining was carried out as per the approved mine plan (or EC if issued) with stipulated benches.
- 20. All corner coordinates of the mine lease area, superimposed on a High-Resolution Imagery/Topo sheet, topographic sheet, geomorphology, lithology and geology of the mining lease area should be provided. Such an Imagery of the proposed area should clearly show the land use and other ecological features of the study area (core and buffer zone).
- 21. The PP shall carry out Drone video survey covering the cluster, green belt, fencing, etc.,
- 22. The proponent shall furnish photographs of adequate fencing, green belt along the periphery including replantation of existing trees & safety distance between the adjacent quarries & water bodies nearby provided as per the approved mining plan.
- 23. The Project Proponent shall provide the details of mineral reserves and mineable reserves, planned production capacity, proposed working methodology with justifications, the anticipated impacts of the mining operations on the surrounding environment, and the remedial measures for the same.
- 24. The Project Proponent shall provide the Organization chart indicating the appointment of various statutory officials and other competent persons to be appointed as per the provisions of the Mines Act'1952 and the MMR, 1961 for carrying out the quarrying operations scientifically and systematically in order to ensure safety and to protect the environment.
- 25. The Project Proponent shall conduct the hydro-geological study considering the contour map of the water table detailing the number of groundwater pumping & open wells, and surface water bodies such as rivers, tanks, canals, ponds, etc. within 1 km (radius) along with the collected water level data for both monsoon and non-monsoon seasons from the PWD / TWAD so as to assess the impacts on the wells due to mining activity. Based on actual monitored data, it may clearly be shown whether working will intersect groundwater. Necessary data and documentation in this regard may be provided.
- 26. The proponent shall furnish the baseline data for the environmental and ecological parameters with regard to surface water/ground water quality, air quality, soil quality & flora/fauna including traffic/vehicular movement study.
- 27. The Proponent shall carry out the Cumulative impact study due to mining operations carried out in the quarry specifically with reference to the specific environment in terms of soil health, biodiversity, air pollution, water pollution, climate change and flood control & health impacts.

MEMBER SECRETARY SEIAA-TN

Page 5 of 22

Accordingly, the Environment Management plan should be prepared keeping the concerned quarry and the surrounding habitations in the mind.

- Rain water harvesting management with recharging details along with water balance (both monsoon & non-monsoon) be submitted.
- 29. Land use of the study area delineating forest area, agricultural land, grazing land, wildlife sanctuary, national park, migratory routes of fauna, water bodies, human settlements and other ecological features should be indicated. Land use plan of the mine lease area should be prepared to encompass preoperational, operational and post operational phases and submitted. Impact, if any, of change of land use should be given.
- 30. Details of the land for storage of Overburden/Waste Dumps (or) Rejects outside the mine lease, such as extent of land area, distance from mine lease, its land use, R&R issues, if any, should be provided.
- 31. Proximity to Areas declared as 'Critically Polluted' (or) the Project areas which attracts the court restrictions for mining operations, should also be indicated and where so required, clearance certifications from the prescribed Authorities, such as the TNPCB (or) Dept. of Geology and Mining should be secured and furnished to the effect that the proposed mining activities could be considered.
- 32. Description of water conservation measures proposed to be adopted in the Project should be given. Details of rainwater harvesting proposed in the Project, if any, should be provided.
- 33. Impact on local transport infrastructure due to the Project should be indicated.
- 34. A tree survey study shall be carried out (nos., name of the species, age, diameter etc.,) both within the mining lease applied area & 300m buffer zone and its management during mining activity.
- A detailed mine closure plan for the proposed project shall be included in EIA/EMP report which should be site-specific.
- 36. As a part of the study of flora and fauna around the vicinity of the proposed site, the EIA coordinator shall strive to educate the local students on the importance of preserving local flora and fauna by involving them in the study, wherever possible.
- 37. The purpose of Green belt around the project is to capture the fugitive emissions, carbon sequestration and to attenuate the noise generated, in addition to improving the aesthetics. A wide range of indigenous plant species should be planted as given in the appendix-1 in consultation with the DFO, State Agriculture University. The plant species with dense/moderate

198

MEMBER SECRETARY

canopy of native origin should be chosen. Species of small/medium/tall trees alternating with shrubs should be planted in a mixed manner.

- 38. Taller/one year old Saplings raised in appropriate size of bags, preferably ecofriendly bags should be planted as per the advice of local forest authorities/botanist/Horticulturist with regard to site specific choices. The proponent shall earmark the greenbelt area with GPS coordinates all along the boundary of the project site with at least 3 meters wide and in between blocks in an organized manner
- 39. A Disaster management Plan shall be prepared and included in the EIA/EMP Report for the complete life of the proposed quarry (or) till the end of the lease period.
- 40. A Risk Assessment and management Plan shall be prepared and included in the EIA/EMP Report for the complete life of the proposed quarry (or) till the end of the lease period.
- 41. Occupational Health impacts of the Project should be anticipated and the proposed preventive measures spelt out in detail. Details of pre-placement medical examination and periodical medical examination schedules should be incorporated in the EMP. The project specific occupational health mitigation measures with required facilities proposed in the mining area may be detailed.
- 42. Public health implications of the Project and related activities for the population in the impact zone should be systematically evaluated and the proposed remedial measures should be detailed along with budgetary allocations.
- 43. The Socio-economic studies should be carried out within a 5 km buffer zone from the mining activity. Measures of socio-economic significance and influence to the local community proposed to be provided by the Project Proponent should be indicated. As far as possible, quantitative dimensions may be given with time frames for implementation.
- 44. Details of litigation pending against the project, if any, with direction /order passed by any Court of Law against the Project should be given.
- 45. Benefits of the Project if the Project is implemented should be spelt out. The benefits of the Project shall clearly indicate environmental, social, economic, employment potential, etc.
- 46. If any quarrying operations were carried out in the proposed quarrying site for which now the EC is sought, the Project Proponent shall furnish the detailed compliance to EC conditions given in the previous EC with the site photographs which shall duly be certified by MoEF&CC, Regional Office, Chennai (or) the concerned DEE/TNPCB.

MEMBER SECRETARY SEIAA-TN

- 47. The PP shall prepare the EMP for the entire life of mine and also furnish the sworn affidavit stating to abide the EMP for the entire life of mine.
- 48. Concealing any factual information or submission of false/fabricated data and failure to comply with any of the conditions mentioned above may result in withdrawal of this Terms of Conditions besides attracting penal provisions in the Environment (Protection) Act, 1986.

No		Tamil Name	Tamil Name
1	Aegle marmelos	Vilvam	มีตั้งอนบ่
2	Adenaanthera pavonina	Manjadi	லஞ்சாழ,
3	Albizia lebbeck		ஆனைக்குன்றிமணி
4	Albizia amara	Vaagai	6317 627 65
5	Baulunia purpurea	Usil	உசல்
6	Bauhinia racemosa	Mantharai	மந்தாரை
7		Aathi	ுக்கி
8	Baultinia tomentos	Iruvathi	Boarss
9	Buchanania axillaris	Kattuma	காட்டுமா
10	Borassus flabellifer	Panai	List) 800
11	Butea monosperma	Murukkamaram	முருக்கமரம்
-	Bobax ceiba	Ilavu, Sevvilavu	Benal
12	Calophyllum inophyllum	Punnai	risgenet
13	Cassia fistula	Sarakondrai	சர க்கொன்றை
14	Cassia roxburghii	Sengondrai	செங்கொன்றை
15	Chloroxylon sweitenia	Purasamaram	
16	Cochlospermum religiosum	Kongu, Manjalllavu	Litter white
17	Cordia dichotoma		கோங்கு, மஞ்சள் இலவு
18	Creteva adansoni	Naruvuli	கருவுளி.
19	Dillenia indica	Mavalingum	மாவிலங்கம்
20	Dillema pentagyna	Uva, Uzha	B
21	Diospyro sebenum	SiruUva, Sitruzha	சிறு உசா
22	Diospyro sepenum	Karungali	கருங்காலி
23	Diospyro schloroxylon	Vaganai	6017-35-677-6777
24	Ficus amplissima	Kalltchi	4.00 Dec
25	Hibiscus tiliaceou	Aatrupoovarasu	ஆற்றப்புவரசு
	Hardwickia binata	Aacha	-458T
26	Holoptelia integrifolia	Aayili	ஆயா மரம். ஆயிலி
27	Lannea coromandelica	Odhiam	அதியம்
28	Lagerstroemia speciosa	Foo Marudhu	
29	Lepisanthus tetraphylla	Neikottaimaram	புமருது
30	Limonia acidissima	Vila maram	நெய் கொட்டடை மரப்
1	Litson glutinos	Pisinpattai	விலா மரம்
2	Madhuca longifolia	Ширра	அரம்பா பிசின்பட்டை
3	Manilkara hexandra		இலுப்பை
4	Mimusops elengi	UlakkaiPaalai	உலக்கை பாலை
5	Mitragyna parvifolia	Magizhamaram	மகிழமரம்
6	Morinda pubescens	Kadambu Nuna	هدشن
7	Morinda citrifolia	the second se	Theorem
8	Phoenix sylvestre	Vellai Nuna	Southement Distant
9	Pongamia pinnat	Eachai	THEODO
-		Pungam	LIMAD

Appendix -I List of Native Trees Suggested for Planting

AEMBER SECRETARY SEIAA-TN

40	Preuna molliosima	Munnai	(Lospensores)
41	Premna serratifolia	Narumunnai	நலு முன்னை
42	Premna tomentosa	Malaipoovarasu	ധങ്ങം പ്രഖനം.
43	Prosopis cinerea	Vanni maram	வன்னி மரம்
44	Pterocarpus marsupium	Vengai	Cardona
45	Pterospermum canescens	Vennangu, Tada	கொண்ணாங்கு
46	Pterospermum xylocarpum	Polavu	LINE
47	Puthranjiwa roxburghi	Karipala	கறியாலா
48	Salvadora persica	Ugaa Maram	SHEET LOTLD
49	Sapindus amarginatus	Manipungan, Soapukai	மணிப்பங்கன் சோப்புக்காய
50	Saraca asoca	Asoca	Astur
51	Streblus asper	Piray maram	பிராய் மரம்
52	Strychnos nuxvomic	Yetti	எட்டி
53	Strychnos potatorum	Therthang Kottai	BEERTHE GENESSE
54	Syzygium cumini	Naval	BTOUGO
55	Terminalia belleric	Thandri	தான்றி
56	Terminalia arjuna	Ven marudhu	வெண் மகுது
57	Toona ciliate	Sandhana vembu	சந்தன வேம்பு
58	Thespesia populnea	Puvarasu	CTEN14
59	Walsuratrifoliata	valsura	607604.97
00	Wrightia tinctoria	Veppalai	Gencillateneu
61	Pithecellobium dulce	Kodukkapuli	Gargaaningen

Discussion by SEIAA and the Remarks:-

The proposal was placed in the 658th Authority meeting held on 26.09.2023 & 27.09.2023. The authority noted that this proposal was placed for appraisal in 407th meeting of SEAC held on 07.09.2023, the committee has furnished its recommendations for granting ToR with Public hearing subject to the conditions stated therein. After detailed discussions, the Authority accepts the recommendation of SEAC and decided to grant **Terms of Reference (ToR) along with Public Hearing** under cluster for undertaking the combined Environment Impact Assessment Study and preparation of separate Environment Management Plan subject to the conditions as recommended by SEAC & normal conditions in addition to the conditions in **'Annexure B'** of this minute.

Annexure 'B'

Cluster Management Committee

- Cluster Management Committee shall be framed which must include all the proponents in the cluster as members including the existing as well as proposed quarry.
- The members must coordinate among themselves for the effective implementation of EMP as committed including Green Belt Development, Water sprinkling, tree plantation, blasting etc.,
- The List of members of the committee formed shall be submitted to AD/Mines before the execution of mining lease and the same shall be updated every year to the AD/Mines.

TEMBER SECRETARY

MEMBER SECRETARY SEIAA-TN

- 4. Detailed Operational Plan must be submitted which must include the blasting frequency with respect to the nearby quarry situated in the cluster, the usage of haul roads by the individual quarry in the form of route map and network.
- 5. The committee shall deliberate on risk management plan pertaining to the cluster in a holistic manner especially during natural calamities like intense rain and the mitigation measures considering the inundation of the cluster and evacuation plan.
- 6. The Cluster Management Committee shall form Environmental Policy to practice sustainable mining in a scientific and systematic manner in accordance with the law. The role played by the committee in implementing the environmental policy devised shall be given in detail.
- The committee shall furnish action plan regarding the restoration strategy with respect to the individual quarry falling under the cluster in a holistic manner.
- 8. The committee shall furnish the Emergency Management plan within the cluster.
- The committee shall deliberate on the health of the workers/staff involved in the mining as well as the health of the public.
- 10. The committee shall furnish an action plan to achieve sustainable development goals with reference to water, sanitation & safety.
- 11. The committee shall furnish the fire safety and evacuation plan in the case of fire accidents.

Impact study of mining

- 12. Detailed study shall be carried out in regard to impact of mining around the proposed mine lease area covering the entire mine lease period as per precise area communication order issued from reputed research institutions on the following
 - a) Soil health & soil biological, physical land chemical features .
 - b) Climate change leading to Droughts, Floods etc.
 - c) Pollution leading to release of Greenhouse gases (GHG), rise in Temperature, & Livelihood of the local people.
 - d) Possibilities of water contamination and impact on aquatic ecosystem health.
 - e) Agriculture, Forestry & Traditional practices.
 - f) Hydrothermal/Geothermal effect due to destruction in the Environment.
 - g) Bio-geochemical processes and its foot prints including environmental stress.
 - h) Sediment geochemistry in the surface streams.

MÉMBÉR SECRETARY SEIAA-TN

Agriculture & Agro-Biodiversity

- 13. Impact on surrounding agricultural fields around the proposed mining Area.
- 14. Impact on soil flora & vegetation around the project site.
- 15. Details of type of vegetations including no. of trees & shrubs within the proposed mining area and. If so, transplantation of such vegetations all along the boundary of the proposed mining area shall committed mentioned in EMP.
- 16. The Environmental Impact Assessment should study the biodiversity, the natural ecosystem, the soil micro flora, fauna and soil seed banks and suggest measures to maintain the natural Ecosystem.
- Action should specifically suggest for sustainable management of the area and restoration of ecosystem for flow of goods and services.
- The project proponent shall study and furnish the impact of project on plantations in adjoining patta lands, Horticulture, Agriculture and livestock.

Forests

- The project proponent shall detailed study on impact of mining on Reserve forests free ranging wildlife.
- The Environmental Impact Assessment should study impact on forest, vegetation, endemic, vulnerable and endangered indigenous flora and fauna.
- The Environmental Impact Assessment should study impact on standing trees and the existing trees should be numbered and action suggested for protection.
- 22. The Environmental Impact Assessment should study impact on protected areas, Reserve Forests, National Parks, Corridors and Wildlife pathways, near project site.

Water Environment

23. Hydro-geological study considering the contour map of the water table detailing the number of ground water pumping & open wells, and surface water bodies such as rivers, tanks, canals, ponds etc. within 1 km (radius) so as to assess the impacts on the nearby waterbodies due to mining activity. Based on actual monitored data, it may clearly be shown whether working will intersect groundwater. Necessary data and documentation in this regard may be provided, covering the entire mine lease period.

24. Erosion Control measures.

MEMBER SECRE

MEMBER SECRETARY SEIAA-TN

- 25. Detailed study shall be carried out in regard to impact of mining around the proposed mine lease area on the nearby Villages, Water-bodies/ Rivers, & any ecological fragile areas.
- The project proponent shall study impact on fish habitats and the food WEB/ food chain in the water body and Reservoir.
- 27. The project proponent shall study and furnish the details on potential fragmentation impact on natural environment, by the activities.
- 28. The project proponent shall study and furnish the impact on aquatic plants and animals in water bodies and possible scars on the landscape, damages to nearby caves, heritage site, and archaeological sites possible land form changes visual and aesthetic impacts.
- 29. The Terms of Reference should specifically study impact on soil health, soil erosion, the soil physical, chemical components and microbial components.
- The Environmental Impact Assessment should study on wetlands, water bodies, rivers streams, lakes and farmer sites.

Energy

31. The measures taken to control Noise, Air, Water, Dust Control and steps adopted to efficiently utilise the Energy shall be furnished.

Climate Change

- 32. The Environmental Impact Assessment shall study in detail the carbon emission and also suggest the measures to mitigate carbon emission including development of carbon sinks and temperature reduction including control of other emission and climate mitigation activities.
- 33. The Environmental Impact Assessment should study impact on climate change, temperature rise, pollution and above soil & below soil carbon stock.

Mine Closure Plan

34. Detailed Mine Closure Plan covering the entire mine lease period as per precise area communication order issued.

EMP

- 35. Detailed Environment Management Plan along with adaptation, mitigation & remedial strategies covering the entire mine lease period as per precise area communication order issued.
- 36. The Environmental Impact Assessment should hold detailed study on EMP with budget for Green belt development and mine closure plan including disaster management plan.

MEMBER SECRETARY

Risk Assessment

37. To furnish risk assessment and management plan including anticipated vulnerabilities during operational and post operational phases of Mining.

Disaster Management Plan

38. To furnish disaster management plan and disaster mitigation measures in regard to all aspects to avoid/reduce vulnerability to hazards & to cope with disaster/untoward accidents in & around the proposed mine lease area due to the proposed method of mining activity & its related activities covering the entire mine lease period as per precise area communication order issued.

Others

- 39. The project proponent shall furnish VAO certificate with reference to 300m radius regard to approved habitations, schools, Archaeological sites, Structures, railway lines, roads, water bodies such as streams, odai, vaari, canal, channel, river, lake pond, tank etc.
- 40. As per the MoEF& CC office memorandum F.No.22-65/2017-IA.III dated: 30.09.2020 and 20.10.2020 the proponent shall address the concerns raised during the public consultation and all the activities proposed shall be part of the Environment Management Plan.
- 41. The project proponent shall study and furnish the possible pollution due to plastic and microplastic on the environment. The ecological risks and impacts of plastic & microplastics on aquatic environment and fresh water systems due to activities, contemplated during mining may be investigated and reported.

A. STANDARD TERMS OF REFERENCE

- Year-wise production details since 1994 should be given, clearly stating the highest production 1) achieved in any one year prior to 1994. It may also be categorically informed whether there had been any increase in production after the EIA Notification 1994 came into force, w.r.t. the highest production achieved prior to 1994.
- A copy of the document in support of the fact that the Proponent is the rightful lessee of the 2) mine should be given.
- All documents including approved mine plan, EIA and Public Hearing should be compatible 3) with one another in terms of the mine lease area, production levels, waste generation and its management, mining technology etc. and should be in the name of the lessee.
- All corner coordinates of the mine lease area, superimposed on a High Resolution Imagery/ topo 4)

MEMBER SECRE

Page 13 of 22

sheet, topographic sheet, geomorphology and geology of the area should be provided. Such an Imagery of the proposed area should clearly show the land use and other ecological features of the study area (core and buffer zone).

- 5) Information should be provided in Survey of India Topo sheet in 1:50,000 scale indicating geological map of the area, geomorphology of land forms of the area, existing minerals and mining history of the area, important water bodies, streams and rivers and soil characteristics.
- 6) Details about the land proposed for mining activities should be given with information as to whether mining conforms to the land use policy of the State; land diversion for mining should have approval from State land use board or the concerned authority.
- 7) It should be clearly stated whether the proponent Company has a well laid down Environment Policy approved by its Board of Directors? If so, it may be spelt out in the EIA Report with description of the prescribed operating process/procedures to bring into focus any infringement/deviation/violation of the environmental or forest norms/ conditions? The hierarchical system or administrative order of the Company to deal with the environmental issues and for ensuring compliance with the EC conditions may also be given. The system of reporting of non-compliances / violations of environmental norms to the Board of Directors of the Company and/or shareholders or stakeholders at large, may also be detailed in the EIA Report.
- 8) Issues relating to Mine Safety, including subsidence study in case of underground mining and slope study in case of open cast mining, blasting study etc. should be detailed. The proposed safeguard measures in each case should also be provided.
- 9) The study area will comprise of 10 km zone around the mine lease from lease periphery and the data contained in the EIA such as waste generation etc. should be for the life of the mine / lease period.
- 10) Land use of the study area delineating forest area, agricultural land, grazing land, wildlife sanctuary, national park, migratory routes of fauna, water bodies, human settlements and other ecological features should be indicated. Land use plan of the mine lease area should be prepared to encompass preoperational, operational and post operational phases and submitted. Impact, if any, of change of land use should be given.
- Details of the land for any Over Burden Dumps outside the mine lease, such as extent of land area, distance from mine lease, its land use, R&R issues, if any, should be given.
- 12) Certificate from the Competent Authority in the State Forest Department should be provided.

nali

MEMBER SECRET

confirming the involvement of forest land, if any, in the project area. In the event of any contrary claim by the Project Proponent regarding the status of forests, the site may be inspected by the State Forest Department along with the Regional Office of the Ministry to ascertain the status of forests, based on which, the Certificate in this regard as mentioned above be issued. In all such cases, it would be desirable for representative of the State Forest Department to assist the Expert Appraisal Committees.

- 13) Status of forestry clearance for the broken up area and virgin forestland involved in the Project including deposition of Net Present Value (NPV) and Compensatory Afforestation (CA) should be indicated. A copy of the forestry clearance should also be furnished.
- 14) Implementation status of recognition of forest rights under the Scheduled Tribes and other Traditional Forest Dwellers (Recognition of Forest Rights) Act, 2006 should be indicated.
- 15) The vegetation in the RF / PF areas in the study area, with necessary details, should be given.
- 16) A study shall be got done to ascertain the impact of the Mining Project on wildlife of the study area and details furnished. Impact of the project on the wildlife in the surrounding and any other protected area and accordingly, detailed mitigative measures required, should be worked out with cost implications and submitted.
- 17) Location of National Parks, Sanctuaries, Biosphere Reserves, Wildlife Corridors, Ramsar site Tiger/ Elephant Reserves/(existing as well as proposed), if any, within 10 km of the mine lease should be clearly indicated, supported by a location map duly authenticated by Chief Wildlife Warden. Necessary clearance, as may be applicable to such projects due to proximity of the ecologically sensitive areas as mentioned above, should be obtained from the Standing Committee of National Board of Wildlife and copy furnished.
- 18) A detailed biological study of the study area [core zone and buffer zone (10 km radius of the periphery of the mine lease)] shall be carried out. Details of flora and fauna, endangered, endemic and RET Species duly authenticated, separately for core and buffer zone should be furnished based on such primary field survey, clearly indicating the Schedule of the fauna present. In case of any scheduled-I fauna found in the study area, the necessary plan along with budgetary provisions for their conservation should be prepared in consultation with State Forest and Wildlife Department and details furnished. Necessary allocation of funds for implementing the same should be made as part of the project cost.
- Proximity to Areas declared as 'Critically Polluted' or the Project areas likely to come under the 'Aravali Range', (attracting court restrictions for mining operations), should

MEMBER SECRETA

MEMBER SECRETARY SEIAA-TN

Page 15 of 22

also be indicated and where so required, clearance certifications from the prescribed Authorities, such as the SPCB or State Mining Department should be secured and furnished to the effect that the proposed mining activities could be considered.

- 20) Similarly, for Coastal Projects, a CRZ map duly authenticated by one of the authorized agencies demarcating LTL. HTL, CRZ area, location of the mine lease with respect to CRZ, coastal features such as mangroves, if any, should be furnished. (Note: The Mining Projects falling under CRZ would also need to obtain approval of the concerned Coastal Zone Management Authority).
- 21) R&R Plan/compensation details for the Project Affected People (PAP) should be furnished. While preparing the R&R Plan, the relevant State/National Rehabilitation & Resettlement Policy should be kept in view. In respect of SCs /STs and other weaker sections of the society in the study area, a need based sample survey, family-wise, should be undertaken to assess their requirements, and action programmes prepared and submitted accordingly, integrating the sectoral programmes of line departments of the State Government. It may be clearly brought out whether the village(s) located in the mine lease area will be shifted or not. The issues relating to shifting of village(s) including their R&R and socio-economic aspects should be discussed in the Report.
- 22) One season (non-monsoon) [i.e. March-May (Summer Season); October-December (post monsoon season); December-February (winter season)]primary baseline data on ambient air quality as per CPCB Notification of 2009, water quality, noise level, soil and flora and fauna shall be collected and the AAQ and other data so compiled presented date-wise in the EIA and EMP Report. Site-specific meteorological data should also be collected. The location of the monitoring stations should be such as to represent whole of the study area and justified keeping in view the pre-dominant downwind direction and location of sensitive receptors. There should be at least one monitoring station within 500 m of the mine lease in the pre-dominant downwind direction. The mineralogical composition of PM10, particularly for free silica, should be given.
- 23) Air quality modeling should be carried out for prediction of impact of the project on the air quality of the area. It should also take into account the impact of movement of Vehicles for transportation of mineral. The details of the model used and input parameters used for modeling should be provided. The air quality contours may be shown on a location map clearly indicating the location of the site, location of sensitive receptors, if any, and the habitation. The wind roses showing pre-dominant wind direction may also be indicated on the map.

208

MEMBER SECRETARY

Lr No.SEIAA-TN/F.No.10214/SEAC/ToR-1559/2023 Dated:27.09.2023

- 24) The water requirement for the Project, its availability and source should be furnished. A detailed water balance should also be provided. Fresh water requirement for the Project should be indicated.
- 25) Necessary clearance from the Competent Authority for drawl of requisite quantity of water for the Project should be provided.
- 26) Description of water conservation measures proposed to be adopted in the Project should be given. Details of rainwater harvesting proposed in the Project, if any, should be provided.
- 27) Impact of the Project on the water quality, both surface and groundwater, should be assessed and necessary safeguard measures, if any required, should be provided.
- Based on actual monitored data, it may clearly be shown whether working will intersect 28) groundwater. Necessary data and documentation in this regard may be provided. In case the working will intersect groundwater table, a detailed Hydro Geological Study should be undertaken and Report furnished. The Report inter-alia, shall include details of the aquifers present and impact of mining activities on these aquifers. Necessary permission from Central Ground Water Authority for working below ground water and for pumping of ground water should also be obtained and copy furnished.
- 29) Details of any stream, seasonal or otherwise, passing through the lease area and modification / diversion proposed, if any, and the impact of the same on the hydrology should be brought out.
- Information on site elevation, working depth, groundwater table etc. Should be provided both in 30) AMSL and bgl. A schematic diagram may also be provided for the same.
- 31) A time bound Progressive Greenbelt Development Plan shall be prepared in a tabular form (indicating the linear and quantitative coverage, plant species and time frame) and submitted, keeping in mind, the same will have to be executed up front on commencement of the Project. Phase-wise plan of plantation and compensatory afforestation should be charted clearly indicating the area to be covered under plantation and the species to be planted. The details of plantation already done should be given. The plant species selected for green belt should have greater ecological value and should be of good utility value to the local population with emphasis on local and native species and the species which are tolerant to pollution.
- Impact on local transport infrastructure due to the Project should be indicated. Projected increase 32) in truck traffic as a result of the Project in the present road network (including those outside the Project area) should be worked out, indicating whether it is capable of handling the incremental load. Arrangement for improving the infrastructure, if contemplated (including action to be taken

MEMBER SECRETARY

Page 17 of 22

by other agencies such as State Government) should be covered. Project Proponent shall conduct Impact of Transportation study as per Indian Road Congress Guidelines.

- 33) Details of the onsite shelter and facilities to be provided to the mine workers should be included in the EIA Report.
- 34) Conceptual post mining land use and Reclamation and Restoration of mined out areas (with plans and with adequate number of sections) should be given in the EIA report.
- 35) Occupational Health impacts of the Project should be anticipated and the proposed preventive measures spelt out in detail. Details of pre-placement medical examination and periodical medical examination schedules should be incorporated in the EMP. The project specific occupational health mitigation measures with required facilities proposed in the mining area may be detailed.
- 36) Public health implications of the Project and related activities for the population in the impact zone should be systematically evaluated and the proposed remedial measures should be detailed along with budgetary allocations.
- 37) Measures of socio economic significance and influence to the local community proposed to be provided by the Project Proponent should be indicated. As far as possible, quantitative dimensions may be given with time frames for implementation.
- 38) Detailed Environmental Management Plan (EMP) to mitigate the environmental impacts which, should inter-alia include the impacts of change of land use, loss of agricultural and grazing land, if any, occupational health impacts besides other impacts specific to the proposed Project.
- 39) Public Hearing points raised and commitment of the Project Proponent on the same along with time bound Action Plan with budgetary provisions to implement the same should be provided and also incorporated in the final EIA/EMP Report of the Project.
- 40) Details of litigation pending against the project, if any, with direction /order passed by any Court of Law against the Project should be given.
- 41) The cost of the Project (capital cost and recurring cost) as well as the cost towards implementation of EMP should be clearly spelt out.
- 42) A Disaster management Plan shall be prepared and included in the EIA/EMP Report.
- 43) Benefits of the Project if the Project is implemented should be spelt out. The benefits of the Project shall clearly indicate environmental, social, economic, employment potential, etc.
- 44) Besides the above, the below mentioned general points are also to be followed:-
 - Executive Summary of the EIA/EMP Report

MEMBER SECRETA

- b) All documents to be properly referenced with index and continuous page numbering.
- c) Where data are presented in the Report especially in Tables, the period in which the data were collected and the sources should be indicated.
- d) Project Proponent shall enclose all the analysis/testing reports of water, air, soil, noise etc. using the MoEF&CC/NABL accredited laboratories. All the original analysis/testing reports should be available during appraisal of the Project.
- Where the documents provided are in a language other than English, an English translation should be provided.
- f) The Questionnaire for environmental appraisal of mining projects as devised earlier by the Ministry shall also be filled and submitted.
- g) While preparing the EIA report, the instructions for the Proponents and instructions for the Consultants issued by MoEF&CC vide O.M. No. J-11013/41/2006-IA. II(I) dated 4th August, 2009, which are available on the website of this Ministry, should be followed.
- h) Changes, if any made in the basic scope and project parameters (as submitted in Form-I and the PFR for securing the TOR) should be brought to the attention of MoEF&CC with reasons for such changes and permission should be sought, as the ToR may also have to be altered. Post Public Hearing changes in structure and content of the draft EIA/EMP (other than modifications arising out of the P.H. process) will entail conducting the PH again with the revised documentation.
- As per the circular no. J-11011/618/2010-IA. II(I) dated 30.5.2012, certified report of the status of compliance of the conditions stipulated in the Environment Clearance for the existing operations of the project, should be obtained from the Regional Office of Ministry of Environment, Forest and Climate Change, as may be applicable.
- j) The EIA report should also include (i) surface plan of the area indicating contours of main topographic features, drainage and mining area, (ii) geological maps and sections and (iii) sections of the mine pit and external dumps, if any, clearly showing the land features of the adjoining area.

In addition to the above, the following shall be furnished:-

<u>The Executive summary of the EIA/EMP report in about 8-10 pages should be prepared</u> incorporating the information on following points:

- 1. Project name and location (Village, District, State, Industrial Estate (if applicable).
- 2. Process description in brief, specifically indicating the gaseous emission, liquid effluent and

MEMBER SECRETARY SEIAA-TN

Page 19 of 22

solid and hazardous wastes.

- 3. Measures for mitigating the impact on the environment and mode of discharge or disposal.
- 4. Capital cost of the project, estimated time of completion.
- The proponent shall furnish the contour map of the water table detailing the number of wells located around the site and impacts on the wells due to mining activity.
- 6. A detailed study of the lithology of the mining lease area shall be furnished.
- 7. Details of village map, "A" register and FMB sketch shall be furnished.
- Detailed mining closure plan for the proposed project approved by the Geology of Mining department shall be shall be submitted along with EIA report.
- 9. Obtain a letter /certificate from the Assistant Director of Geology and Mining standing that there is no other Minerals/resources like sand in the quarrying area within the approved depth of mining and below depth of mining and the same shall be furnished in the EIA report.
- EIA report should strictly follow the Environmental Impact Assessment Guidance Manual for Mining of Minerals published February 2010.
- Detail plan on rehabilitation and reclamation carried out for the stabilization and restoration of the mined areas.
- 12. The EIA study report shall include the surrounding mining activity, if any.
- 13. Modeling study for Air, Water and noise shall be carried out in this field and incremental increase in the above study shall be substantiated with mitigation measures.
- 14. A study on the geological resources available shall be carried out and reported.
- 15. A specific study on agriculture & livelihood shall be carried out and reported.
- 16. Impact of soil erosion, soil physical chemical and biological property changes may be assumed.
- 17. Site selected for the project Nature of land Agricultural (single/double crop), barren, Govt./ private land, status of is acquisition, nearby (in 2-3 km.) water body, population, with in 10km other industries, forest, eco-sensitive zones, accessibility, (note - in case of industrial estate this information may not be necessary)
- 18. Baseline environmental data air quality, surface and ground water quality, soil characteristic, flora and fauna, socio-economic condition of the nearby population
- Identification of hazards in handling, processing and storage of hazardous material and safety system provided to mitigate the risk.
- 20. Likely impact of the project on air, water, land, flora-fauna and nearby population
- 21. Emergency preparedness plan in case of natural or in plant emergencies

ali EMBER SECRE

Lr No.SEIAA-TN/F.No.10214/SEAC/ToR-1559/2023 Dated:27.09.2023

- 22. Issues raised during public hearing (if applicable) and response given
- 23. CER plan with proposed expenditure.
- 24. Occupational Health Measures
- 25. Post project monitoring plan
- The project proponent shall carry out detailed hydro geological study through intuitions/NABET Accredited agencies.
- 27. A detailed report on the green belt development already undertaken is to be furnished and also submit the proposal for green belt activities.
- The proponent shall propose the suitable control measure to control the fugitive emissions during the operations of the mines.
- A specific study should include impact on flora & fauna, disturbance to migratory pattern of animals.
- 30. Reserve funds should be earmarked for proper closure plan.
- 31. A detailed plan on plastic waste management shall be furnished. Further, the proponent should strictly comply with, Tamil Nadu Government Order (Ms) No.84 Environment and forests (EC.2) Department dated 25.06.2018 regarding ban on one time use and throw away plastics irrespective of thickness with effect from 01.01.2019 under Environment (Protection) Act, 1986. In this connection, the project proponent has to furnish the action plan.

Besides the above, the below mentioned general points should also be followed:-

- a. A note confirming compliance of the TOR, with cross referencing of the relevant sections / pages of the EIA report should be provided.
- b. All documents may be properly referenced with index, page numbers and continuous page numbering.
- c. Where data are presented in the report especially in tables, the period in which the data were collected and the sources should be indicated.
- d. While preparing the EIA report, the instructions for the proponents and instructions for the consultants issued by MoEF & CC vide O.M. No. J-11013/41/2006-IA.II (I) dated 4th August, 2009, which are available on the website of this Ministry should also be followed.
- e. The consultants involved in the preparation of EIA/EMP report after accreditation with Quality Council of India (QCI)/National Accreditation Board of Education and Training (NABET) would need to include a certificate in this regard in the EIA/EMP reports prepared by them and

MEMBER SECRETAR

Page 21 of 22

MEMBER SECRETARY

data provided by other organization/Laboratories including their status of approvals etc. In this regard circular no F. No.J -11013/77/2004-IA-II(I) dated 2nd December, 2009, 18th March 2010, 28th May 2010, 28th June 2010, 31st December 2010 & 30th September 2011 posted on the Ministry's website http://www.moef.nic.in/ may be referred.

- After preparing the EIA (as per the generic structure prescribed in Appendix-III of the EIA Notification, 2006) covering the above mentioned points, the proponent willtake further necessary action for obtaining environmental clearance in accordance with the procedure prescribed under the EIA Notification, 2006.
- The final EIA report shall be submitted to the SEIAA, Tamil Nadu for obtaining Environmental Clearance.
- The TORs with public hearing prescribed shall be <u>valid for a period of three vears</u> from the date of issue, for submission of the EIA/EMP report as per OMNo.J-11013/41/2006-IA-II(I) (part) dated 29th August, 2017.

Copy to:

- The Additional Chief Secretary to Government, Environment & Forests Department, Govt. of Tamil Nadu, Fort St. George, Chennai - 9
- The Chairman, Central Pollution Control Board, Parivesh Bhavan, CBD Cum-Office Complex, East Arjun Nagar, New Delhi 110032.
- The Member Secretary, Tamil Nadu Pollution Control Board, 76, Mount Salai, Guindy, Chennai-600 032.
- The APCCF (C), Regional Office, MoEF & CC (SZ), 34, HEPC Building, 1st & 2nd Floor, Cathedral Garden Road, Nungambakkam, Chennai -34.
- Monitoring Cell, IA Division, Ministry of Environment, Forests & CC, Paryavaran Bhavan, CGO Complex, New Delhi 110003
- 6. The District Collector, Krishnagiri District.
- 7. Stock File.

From

Dr. S.Vediappan, M.Sc.,Phd., Deputy Director, Dept of Geology and Mining, Krishnagiri. To

Tmt.M.Sadhana, No.2/A2, 3rd Cross, Gopalakrishna Colony, Krishnagiri.

Roc.No.1049/2020 /Mines dated: 22.05.2023.

Sir,

- Sub: Mines and Minerals Krishnagiri District Colour Granite – Bargur Taluk – Jagadevipalayam Village – S.F.No.366 (Part) over an extent of 1.87.0 of Government land – obtained approved mining plan - Tender Cum Auction conducted – Tmt.M.Sadhana declared as highest tenderer - Details of quarries situated within 500 mts radial distance – Requested by the lessee – Details furnished - reg.
- Ref: 1. The District Collector, Krishnagiri, Roc. No.1049/2020/Mines, dated: 03.12.2020.
 - Mining plan approved by Commissioner of Geology and Mining letter Rc.No. 6943/MM4/2020 Dated: 12.05.2023.
 - 3. Tmt.M.Sadhana, letter dated: 22.05.2023.

kind attention is invited to the reference cited.

2) Tender Cum Auction conducted for Granite leases in Krishnagiri District including for quarrying Colour Granite over an extent of 1.87.0 hects of Government lands in S.F.No.366 (Part) of Jagadevipalayam Village, Bargur Taluk, Krishnagiri district for a period of 20 years under the provisions of Rule 8 (A) of Tamil Nadu Minor Mineral Concession Rule 1959. In this connection the highest tender granted by Tmt. M. Sadhana declared as successful tenderer directed to submit approved mining plan approved and Environmental clearance vide the Govt. letter dated: 26.02.2021

3) Accordingly, the tenderer has obtained approved Mining Plan for the 1st five years from the Commissioner of Geology and Mining, vide letter dated: 12.05.2023.

D-Drive-Mines	Department – Granite 500mts	S	ystem ()01
---------------	-----------------------------	---	---------	-----

4) In this connection, the details of quarries situated within 500mts for the subject quarry requested by the tenderer vide letter dated: 22.05.2023 to furnish the same before SEIAA in orders to get Environmental Clearance.

5) As requested by the tenderer the details of quarries situated within 500m radius is furnished as follows:

SI No	Name of the lessee	GO.No. & Dated	Village & Taluk	S.F No.	Extent in Het	Lease period.	Last Permit Obtained
1.	Thiru. K. Sekaran, S/o. P.P.Kaverichetty, No. 25A, Red Hills road, Aishwaryam, kolathur, Krishnagiri	G.O.(3D)No. 16, Ind (MME.2) dept dated: 2.7.2012	Jagadevi palayam Village, Bargur	367/1N1, 362/2N2(P) 367/2O1 (P)	1,10.50	13.07.2012 to 12.07.2032	12.09.2018
	Thiru. V.Venu, S/o. B.C. Venkatappan, No. 80, 1 st cross, 5 th main 373/3, Krishnagiri road, Krishnagiri.	G.O.(3D)No. 42, Ind (MME.2) dept dated: 27.11.2015	Jagadevi palayam Village, Bargur	5	2.35.0	16.12.2015 to 15.12.2035	14.08.2020

I. Details of Existing quarries.

II. Details of abandoned/Old quarries.

S1. No.	Name of lessee	the	GO.No. Dated	86	Village Taluk	85	S.F No.	Extent in Het	Lease period.
1.						- Nil -			

D-Drive-Mines Department – Granite 500mts | System 001

III. Details of other	Proposed/applied	quarries
-----------------------	------------------	----------

Sl. No.	Name of the lessee	GO.No. & Dated	Village & Taluk	S.F No.	Extent in Het	Lease period.
1.	Tmt.M.Sadhana, No.2/A2, 3 rd Cross, Gopalakrishna Colony, Krishnagiri.		Jagadevi palayam Village, Bargur	366(Part)	1.87.0	Instant Proposal (Mining plan approved)
2.	M/s. Pranita Granites, No.62/33, pilikuthi street, Gugai, Salem.	-	Pasinayanap alli, bargur	10 (part)	3.46.0	Mining Plan forwarded to CGM.

stre 02

Deputy Director, Dept of Geology and Mining, Krishnagiri.

Copy to :-

The Chairman, Tamil Nadu State Environment Impact Assessment Authority, 3rd Floor, Panakal Maligai, No. 1 Jeenes Road, Saidapet, Chennai -15.

3 D-Drive-Mines Department – Granite 500mts | System 001

COMMISSIONERATE OF GEOLOGY AND MINING

From

Thiru J.Jayakanthan, I.A.S., Commissioner of Geology and Mining, Industrial Estate, Guindy, Chennai - 600 032. To

Tmt. M.Sadhana, No.2/A2, 3rd Cross, Gopalakrishna Colony, Krishnagiri District – 635 001.

Rc.No. 6943/MM4/2020 Dated 12 .05.2023

Sir,

- Sub: Mines and Minerals Minor Mineral Granite -Krishnagiri District – Tender Cum Auction for Granite quarries conducted under the provisions of rule 8(A) of TNMMCR 1959 on 07.11.2020 – Colour Granite quarry area over an extent of 1.87.0 heets of Government land in S.F.No.366 (Part) in Jagadevipalayam Village, Bargur Taluk, Krishnagiri District - Precise area communicated to the highest bidder Tmt.M.Sadhana – Draft Mining Plan submitted for approval – forwarded by the Deputy Director, Geology and Mining, Krishnagiri for passing suitable orders – Approval accorded.
- Ref: 1. Krishnagiri District Gazette Extraordinary issue in English No. 20, 38 and Tamil No.35 & 53 dated: 09.10.2020 & 29.10.2020.
 - Application of the Tmt.M.Sadhana, No.2/A2, 3rd Cross, Gopalakrishna Colony, Krishnagiri dated: 07.11.2020 and three others.
 - The District Collector, Krishnagiri, Roc. No.1049/2020/Mines, dated: 03.12.2020.
 - The Principal Secretary to Government, Industries (MME.2) Department, Secretariat, Chennai -600009 Lr.No.901/ MME.2/2021-1, dated: 26.02.2021.
 - Draft Mining Plan Submitted by Tmt.M.Sadhana, No.2/A2, 3rd Cross, Gopalakrishna Colony, Krishnagiri dated: 07.05.2021 at district office.
 - 6. Writ Petition filed by Thiru. A. Chellakumar before Hon'ble High Court Madras in W.P.No. 16060/2020:
 - Writ Petition filed by Thiru. R. Thamaraiselvan before Hon'ble High Court Madras in W.P.No. 13811/2020. 218

 The Deputy Director, Geology and Mining, Krishnagiri Rc.No.1049/2020/Mines dt.5.5.2023 received on 8.5.2023.

-000-

Kind attention invited to the above references cited.

2) In the reference 7th cited, the applicant Tmt.M.Sadhana has submitted the mining plan for approval on 7.5.2021 at district office for the quarry lease applied for quarrying Colour Granite over an extent of 1.87.0 hect of Government land in S.F.No.366 (Part) in Jagadevipalayam village, Bargur Taluk, Krishnagiri District for a period of 20 years under rule 8-A of Tamil Nadu Minor Mineral Concession Rules, 1959.

3) The Deputy Director (G&M), Krishnagiri district in the reference 8th cited has forwarded the mining plan for first five years period submitted by applicant Tmt.M.Sadhana for approval stating the following,

- Tender Cum Auction was conducted in Krishnagiri District on 07.11.2020 for Colour granite quarry area situated over an extent of 1.87.0 hect of Government land in S.F.No.366 (Part) in Jagadevipalayam village, Bargur Taluk, Krishnagiri District. Tmt.M.Sadhana, had offered a highest bid/tender amount of Rs.2,30,00,000/- as one time lease amount. Hence necessary proposals had been forwarded by the District Collector to the Government through the Commissioner of Geology and Mining, Chennai for grant of Colour granite quarry lease infavour of the highest bidder Tmt.M.Sadhana over the subject area for a period of 20 years vide letter dated: 03.12.2020.
- ii. The Government after detailed examination has issued precise area vide letter dated: 26.02.2021 for the proposed grant of Colour granite quarry lease infavour of the highest bidder over an extent of 1.87.0 hect in Government land in S.F.No.366 (Part) in Jagadevipalayam village, Bargur Taluk, Krishnagiri District and directed the highest bidder Tmt.M.Sadhana to remit the balance amount of Rs. 2,05,00,000/- (Rupees Two Crore Five Lakhs only) within one month from the date of receipt of the communication after deducting the EMD of Rs. 25,00,000/-

already remitted by the applicant and directed to submit the approved mining plan and Environment Clearance.

- iii. Tmt.M.Sadhana, have stated vide letter dated:05.04.2021 that they received the communication letter from Government on 25.03.2021 and had submitted the balance amount for Rs. 2,05,00,000/- through the Challen dated: 24.03.2021 to this office and the same had been remitted to the Govt. account.
- iv. In response to the Government letter, the applicant had submitted 6 copies of draft mining plan duly prepared by the qualified person for approval on 07.05.2021 and resubmitted the mining plan on 10.05.2021 after carried out corrections with a request to grant additional time for the submission of mining plan due to covid-19 pandemic and lockdown in the entire country.
- The representation was forwarded by the District Collector vide letter dated: 02.07.2021 and the orders from the Government is awaited.
- vi. Further, the Commissioner of Geology and Mining, Chennai vide letter dated 05.01.2023 has instructed to forward all the pending mining plans and scheme of mining plan to commissionerate immediately for taking further action.
- vii. The draft mining plan submitted by the applicant have been verified by the Assistant Geologist (Mines) with reference to field conditions. The draft Mining Plan has been prepared by the Qualified person. The details such as Geological Reserves, Mineable Reserves, Year wise production and Development programme have been incorporated in the draft Mining Plan. The Special conditions imposed in the precise area communication are also incorporated in the draft mining plan.
- viii. The year wise production quantity mention in the mining plan is given as detailed below.

Year	Rom (m ³)	Recovery @ 20 % (m ³)	Granite Waste @ 80 % (m ³)	Top Soil/ Overburden (m ³)	Weathered Rock in (m ³)
1st Year	32244	3119	12475	N 7 7	16650

Total	107744	14031	56123	1560	36030
5 th year	11720	2344	9376		
4 th year	13740	2748	10992	*	-
3 rd year	15200	3040	12160		15-17 ⁵
2 nd year	34840	2780	11120	1560	19380

ix. Further, other quarries situated within 500 mts radial distance are as follows.

Sl. No	Name of the Lessee and address	GO No & Date	Taluk & Village	S.F.No.	Extent in Hects	Period of lease
1	Tmt.M.Sadhana, No.2/A2, 3 rd Cross, Gopalakrishna Colony, Krishnagiri.		Jagadevi palayam Village, Bargur	366(Part)	1.87,0	Instant Proposal
2.	M/s. Pranita Granites, No.62/33, pilikuthi street, Gugai, Salem.	-	Pasinayan apalli, bargur	10 (part)	3.46.0	Mining Plan forwarded to CGM.
3.	Thiru. K. Sekaran, S/o. P.P.Kaverichetty, No. 25A, Red Hills road, Aishwaryam, kolathur, Krishnagiri	G.O.(3D)No. 16, Ind (MME.2) dept dated: 2.7.2012	Jagadevi palayam Village, Bargur	367/1N1, 362/2N2(P) 367/2O1 (P)	1.10.50	13.07.2012 to 12.07.20232
4.	Thiru. V.Venu, S/o. B.C. Venkatappan, No. 80, 1 st cross, 5 th main 373/3, Krishnagiri road, Krishnagiri.	G.O.(3D)No. 42, Ind (MME.2) dept dated: 27.11.2015	Jagadevi palayam Village, Bargur	5	2.35.0	16.12.2015 to 15.12.2035
		Total			11.43.5	

x. There are no archeological monuments within 300mts radius and no Wildlife Sanctuaries within the 1.00 km radius.

 xi. Finally, the Deputy Director, Geology and Mining, Krishnagiri has recommended and forwarded the six copies of Mining Plan submitted by the applicant Tmt.M.Sadhana in respect of S.F.No. 366 (P) over an extent 1.87.00 hects of Jagadevipalayam village for passing suitable orders, subject to the condition that,

a. A safety distance of 7.5 meters should be provided to the adjacent patta lands and should not cause any hindrance to them while quarrying and transportation.

b. A safety distance of 10 meters should be provided to the Government Poramboke land in S.F.no. 366(p) on the western side of the lease area and to the Government land in S.F.no. 10 (P) of pasinayanapalli village on the northern side of the lease area.

xii. The Deputy Director, Geology and Mining, Krishnagiri has further stated that since the Commissioner of Geology and Mining, Chennai is the competent authority for approval of mining plan in respect of Granite as contemplated under Rule 12 of Granite Conservation and Development Rules-1999, the mining plan submitted by the applicant is recommended and forwarded to the Commissioner of Geology and Mining for passing suitable orders by granting extension of time limit for the submission of approved mining plan.

4) The mining plan is in accordance with the precise area communicated for grant of lease to the subject area. Based on the report of the Deputy Director (G&M), Krishnagiri district, the Mining plan submitted by Tmt.M.Sadhana is hereby approved subject to the following conditions in addition to the conditions stipulated in the precise area communication issued by the Government:

- A safety distance of 7.5 meters should be provided to the adjacent patta lands and should not cause any hindrance to them while quarrying and transportation.
- ii. A safety distance of 10 meters should be provided to the Government Poramboke land in S.F.no. 366(p) on the western side of the lease area and to the Government land in S.F.no. 10 (P) of pasinayanapalli village on the northern side of the lease area.
- iii. The applicant should obtain prior environmental clearance from the competent authority and also subject to outcome of the Hon'ble High Court order in W.P.9304/2021 dated: 19.04.2021 the case is pending before the Hon'ble High Court of Madras.

- iv. The applicant should obey the final orders if any to be passed by the Hon' ble High Court of Madras in connection with the pending writ petitions filed against the Tender Cum Action conducted for the grant of quarry leases in Govt land in respect of Granite.
- v. This mining plan is approved without prejudice to any other Law applicable to the quarry lease from time to time whether such Laws are made by the Central Government, State Government or any other authority.
- vi. The approval of the mining plan does not in any way imply the approval of the Government in terms of any other provisions of the Mines and Minerals (Development and Regulation) Act 1957, or any other connected laws including Forest (Conservation) Act, 1980, Forest Conservation Rules, 1981, Environment Protection Act, 1980' Indian Explosives Act, 1884 (Central Act IV of 1884) and the rules made there under and the Tamil Nadu Minor Mineral Concession Rules, 1959.
- vii. This mining plan including Progressive mine closure plan is approved without prejudice to any other order or direction from any court of competent jurisdiction.
- viii. Provisions of the Mines Act, 1952 and the Rules and Regulations made there under including submission of notice of opening, appointment of manager and other statutory officials as required under Mines Act, 1952 shall be complied with.
- ix. Provisions made under Mines and Minerals (Development & Regulation) Act, 1957, MMDR Amendment Act, 2015 and Granite conservation and Development Rules, 1999 made there under shall be complied with.

- x. Granite waste materials should be dumped within the quarry lease area and should not be dumped outside the boundary of the lease area.
- xi. No hindrance should be caused to the adjacent pattadhars and public while quarrying and transportation of minerals from the subject area.
- xii. Environmental Clearance should be obtained from the authority in respect of the subject area as per rule 42 of the Tamil Nadu Minor Mineral Concession Rules, 1959 and as per the notification of the Ministry of Environment and Forest and any other clearances if any.
- xiii. The four boundaries of the applied area are fixed and the quarrying activity should be restricted within the area granted on lease.
- xiv. The applicant should fence the lease granted area with barbed wire before the execution of lease deed as follows: -

> The pillar post shall be firmly grounded with concrete foundation of height not less than 2mts with a distance between two pillars shall not be more than 3mts.

> The applicant shall incorporate the DGPS readings for the entire boundary pillars of the area and the same should be clearly shown in the mining plan.

> A soft copy of the digitized map with DGPS readings should be submitted in the CD to the Deputy Director (G&M), Krishnagiri.

- xv. Barbed wire fencing or Compound wall should be erected all along the boundary of the lease granted area.
- xvi. The applicant should use mild explosives during quarrying.
- xvii. The applicant should ensure that while starting the quarry work, all the quarry workers working under their control are registered in the Labour Welfare Board and also enrolled in the ongoing insurance scheme. 224

- xviii. The conditions mentioned in G.O. (Ms) No.79, Industries (MMC.1) Department, dated 06.04.2015 should be complied with.
- xix. The applicant should comply with the conditions stipulated in the Government of India, Ministry of Mines order No.11/02/2020, dated 14.01.2020 issued as per the orders of the Hon'ble Supreme Court of India dated 08.01.2020 that, "the mining leaseholders shall after ceasing mining operations, undertake re-grassing the mining area and any other area which may have been disturbed due to this mining activities and restore the land to a condition which is fit for growth of fodders, flora and fauna etc."
- xx. The applicant shall submit scheme of mining, mine closure plan and other statutory requirements within the time stipulated for submission of the above, as per rules.
 - xxi. If any violation is found during quarrying operation, the penal provisions of the Tamil Nadu Minor Mineral Concession Rules, 1959 and other rules and act in force will attract.
 - xxii. As per rule 12 (v) of the Mineral (other than Atomic and Hydro Carbons Energy Minerals) Concession Rules, 2016, the applicant shall at his own expense, erect, maintain and keep in repair all boundary pillars.
 - xxiii. Quarrying activity should be carried out from 07.00 AM to 05.00 PM only.
 - xxiv. A Green belt should be constructed to prevent sound and air pollution due to the proposed quarrying activity by planting at least 500 seedlings of Neem and Pungan all around the area.

- xxv. The applicant may use mild explosives during quarrying, and storing of explosives if required, by obtaining valid licence under Explosive Act and Rules.
- xxvi. If any violation is found during quarrying operation, the penal provisions of Tamil Nadu Minor Mineral Concession Rules, 1959 and other rules and act in force will attract.
- xxvii. Child labour should not be engaged in the quarry works and the quarry workers should be enrolled in the insurance scheme through the Labour Department.
- xxviii. The applicant should carry out DGPS survey and erection of RCC boundary pillars as per the norms stipulated in the EOI notification in Rc.No.2921/MM4/2019 dated.01.02.2018 and subsequent corrigendum dated 13.08.2019 through the empanelled agencies.
- xxix. The applicant should follow the mining method during the quarrying operation as mentioned in the mining plan.

Encl: Two copies of Approved Mining Plan

Commissioner of nd Mining

Copy Submitted to:

The Additional Chief Secretary to Government, Industries, Investment Promotion and Commerce Department, Secretariat, Chennai-600009.

Copy to

1. The District Collector, Krishnagiri District.

MINING PLAN

FOR

۲

۲

۲

۲

۲

۲

۲

۲

۲

۲

JAGADEVIPALAYAM VILLAGE COLOUR GRANITE MINING LEASE WITH

PROGRESSIVE QUARRY CLOSURE PLAN

Government Land/Opencast, Semi-Mechanized Mining/Non-Forest/Non-Captive use-'B2' Category

Lease period 20 Years from the date of lease execution (For the ensuring mining plan prepared for the period of first five years)

(Prepared under rule 12 & 13 of Granite Conservation and Development Rules, 1999)

LOCATION OF THE LEASE AREA

STATE	:	TAMILNADU
DISTRICT	:	KRISHNAGIRI
TALUK		BARGUR
VILLAGE	:	JAGADEVIPALAYAM
S.F.NO'S	1	366 (Part)
EXTENT		1.87.0 HECTARES

ADDRESS OF THE APPLICANT

Tmt.M.Sadhana

No.2/A2, 3rd Cross,

Gopalakrishna Colony,

Krishnagiri District - 635 001

PREPARED BY

Dr.S.KARUPPANNAN.M.Sc., Ph.D.,

RQP/MAS/263/2014/A GEO TECHNICAL MINING SOLUTIONS (A NABET Accredited & ISO Certified Company) No: 1/213 -B, Ground Floor, Natesan Complex, Oddapatti, Collectorate Post office, Dharmapuri -636705. Tamil Nadu. Mob. : +91 9443937841, +917010076633,

E-mail: <u>info.gtmsdpi@gmail.com</u>, Website: <u>www.gtmsind.com</u>

0 032 +

	CONTENTS	*6.000
Sl. No.	Description	Page No.
×.	Certificates	5-8
	Introductory notes	9
1.0	General	13
2.0	Location and Accessibility	14
	PART-A	
3.0	Geology and Mineral reserves	16
4.0	Mining	23
5.0	Blasting	29
6.0	Mine drainage	31
7.0	Stacking of mineral rejects and disposal of waste	32
8.0	Uses of mineral	32
9.0	Others	33
10.0	Mineral processing / Beneficiations	34
	PART-B	
11.0	Environmental management plan	36
12.0	Progressive mine closure plan	42
13.0	Financial assurance	45
14.0	Certificates	45
15.0	Plan and sections, etc	45
16.0	Any other details intend to furnish by the applicant	45
17.0	CSR Expenditure	46

•

•

•

•

•

•

 \circ

•

•

•

•

ANNEXURES

•

•

•

•

•

•

•

•

•

•

SI. No.	Description	Annexure No.
1.	Copy of Tender Gazette notification	I
2.	Copy of principal secretary to Government of Tamil Nadu communication letter	п
3.	Copy of FMB (Field Measurement book)	ш
4.	Copy of Village map	IV
5.	Copy of "A" register	v
6.	Copy of DFO letter	VI
7.	Photo copy of the applied lease area	VII
8.	Copy of ID proof of the authorized signatory	VIII
9.	Copy of RQP Certificate	IX

KNWN9+COMA

600 US

LIST OF PLATES							
Sl. No.	Description	Plate No.	Scale				
1	Key map	I	Not no scatterinal-so				
2	Location plan	I-A	Not to scale				
3	Toposheet map	I-B	1:1,00,000				
4.	Satellite image for 1km radius	I-C	1: 10000				
5	Environmental and land use plan for 1km Radius	I-D	1: 10000				
6	Lease plan	п	1:1000				
7	Surface plan	ш	1:1000				
8	Geological plan	IV	1:1000				
9	Geological sections	IVA	Sections HOR 1:1000				
10	Year wise development and Production plan	v	VER 1:500 1:1000				
11	Year wise development and Production sections	VA	Sections HOR 1:1000 VER 1:500				
12	Quarry layout and Land use pattern plan	VI	1:1000				
13	Progressive quarry closure plan	VII	1:1000				
14	Progressive quarry closure sections	VIIA	Sections HOR 1:1000 VER 1:500				
15	Conceptual plan	VIII	1:1000				
16	Conceptual sections	VIIIA	<u>Sections</u> HOR 1:1000 VER 1:500				

•

•

•

•

•

•

•

•

•

•

•

•

•

Tmt.M.Sadhana, No.2/A2, 3rd Cross, Gopalakrishna Colony, Krishnagiri District – 635 001



CONSENT LETTER FROM THE APPLICANT

The Mining Plan in respect of Colour granite quarry lease in S.F.No's. 366 (Part) of Government Poramboke land, over an extent of 1.87.0hectares in Jagadevipalayam Village, Bargur Taluk, Krishnagiri District, Tamil Nadu State has been prepared by

Dr. S. KARUPPANNAN. M.Sc., Ph.D. Regn. No. RQP/MAS/263/2014/A (Under rule 13 (1) of Granite Conservation and Development Rules, 1999)

We request "The Commissioner, Department of Geology and Mining, Guindy, Chennai-600032" to make further correspondence regarding modifications of the mining plan with the said recognized qualified person on this following address,

> Dr. S.KARUPPANNAN.M.Sc.,Ph.D., RQP/MAS/263/2014/A GEO TECHNICAL MINING SOLUTIONS (A NABET Accredited & ISO Certified Company) No: 1/213-B, Ground Floor, Natesan Complex, Oddapatti, Collectorate Post office, Dharmapuri-636705 Ph: +91 9443937841 E-mail: info.gtmsdpi@gmail.com, Website: www.gtmsind.com

We hereby undertake that all modifications so made in the Mining Plan by the Recognized Qualified Person may be deemed to have been made with my knowledge and consent and shall be acceptable to me and binding on me in all respects.

Place: Krishnagiri, TN

18 col

Signature of the applicant (M.Sadhana)

Date:

Tmt.M.Sadhana, No.2/A2, 3rd Cross, Gopalakrishna Colony, Krishnagiri District – 635 001

DECLARATION

The mining plan in respect of Colour granite quarry lease in S.F.No's. 366 (Part) of Government Poramboke land, over an extent of 1.87.0hectares in Jagadevipalayam Village, Bargur Taluk, Krishnagiri District, Tamil Nadu State have been prepared with my consultation and I have understood and agree the contents to implement in accordance with the Granite Conservation & Development Rules, 1999.

Place: Krishnagiri, TN

Date:

~ M. Sedhahar. Signature of the applicant

CYNALS)

(M.Sadhana)

Dr. S.KARUPPANNAN.M.Sc.,Ph.D., RQP/MAS/263/2014/A GEO TECHNICAL MINING SOLUTIONS (A NABET Accredited & ISO Certified Company) No: 1/213-B, Natesan Complex, Oddapatti, Collectorate Post office, Dharmapuri-636705 Ph: +91 9443937841, 7010076633 E-mail: info.gtmsdpi@gmail.com, Website: www.gtmsind.com

۲

۲

1

۲

۲

۲

۲

۲

۲

۲

۲

۲

۲

۲

۲

CERTIFICATE

This is to certify that, the provisions of under rule 12 & 13 of Granite Conservation and Development Rules, 1999 have been observed in the Mining Plan in respect of Colour granite quarry lease in S.F.No's. 366 (Part) of Government Poramboke land, over an extent of 1.87.0hectares in Jagadevipalayam Village, Bargur Taluk, Krishnagiri District, Tamil Nadu State prepared to Tmt.M.Sadhana, Krishnagiri -635 001, Tamil Nadu State.

Wherever specific permission / exemptions / relaxations or approvals are required, the applicant will approach the concerned authorities of State and Central governments for granting such permissions etc.


Place: Dharmapuri, TN Date:

Signature of the Recognized Qualified Person

Dr.S. KARUPPANNAN, M.Sc.Ph.D., ROP/MAS/263/2014/A GEO TECHNICAL MINING SOLUTIONS 1/213-B, Ground Flow, Maresan Complex, Collectorate Post Office Monapatti Dharmapuri-636705, Tamit Manu-odia

GUINDY,

Dr. S.KARUPPANNAN.M.Sc.,Ph.D., RQP/MAS/263/2014/A GEO TECHNICAL MINING SOLUTIONS (A NABET Accredited & ISO Certified Company) No: 1/213-B, Natesan Complex, Oddapatti, Collectorate Post office, Dharmapuri-636705 Ph: +91 9443937841 E-mail: info.gtmsdpi@gmail.com, Website: www.gtmsind.com



CERTIFICATE

I certified that the preparation of the mining plan in respect of Colour granite quarry lease in S.F.No's. 366 (Part) of Government Poramboke land, over an extent of 1.87.0hectares in Jagadevipalayam Village, Bargur Taluk, Krishnagiri District, Tamil Nadu State prepared to **Tmt.M.Sadhana**, Krishnagiri -635 001, Tamil Nadu State, covers all the provisions of mines act, rules and regulations etc., made therein and if any specific permissions required the applicant should approach "**The Director General of Mines and Safety**", **Bangalore -560 034**. The standards prescribed by DGMS with respect to mines health will be strictly implemented.

Place: Dharmapuri, TN

Date:

۲

0

۲

0

۲

۲

۲

۲

۲

۲

D

Signature of the Recognized Qualified Person Dr. S. KARUPPANNAN, M.Sc., Ph.D., ROP/MAS/263/2014/A GEO TECHNICAL MINING SOLUTIONS 1/213-B, Ground Floor, Natesan Complex, Collectorate Post Office, Oddapatti, Dharmapuri - 636705. Tamil Nadu, India. MINING PLAN

FOR

JAGADEVIPALAYAM VILLAGE COLOUR GRANITE MINING LE SE WITH PROGRESSIVE QUARRY CLOSURE PLAN

Lease Period 20 Years from the date of lease execution (For the ensuring mining plan prepared for the period of first five years)

(Prepared under rule 12 & 13 of Granite Conservation and Development Rules, 1999)

INTRODUCTORY NOTES:

•

1. Introduction: The Mining plan with progressive quarry closure plan is prepared for Tmt.M.Sadhana, residing at No.2/A2, 3rd Cross, Gopalakrishna Colony, Krishnagiri District-635 001 and filed with application for new proposal has requested to grant the quarrying lease for Colour granite in S.F.No's. 366 (Part), over an extent of 1.87.0hectares of Jagadevipalayam Village, Bargur Taluk, Krishnagiri District, Tamil Nadu State. Special publication Rc.No.90/2017 (Mines) dated 09.10.2020 for eligible Govt Poramboke land quarry lease through tender cum action published in the Krishnagiri district gazette notification English No: 20 and Tamil No.35 dated 09.10.2020. On behalf of District Collector, the special officer appointed by district collector had conducted the tender opening dated on 02.11.2020 and the auction held on 07.11.2020, Tmt.M.Sadhana of Krishnagiri district has requested the highest bid amount.

The proposal of the District Collector, Krishnagiri forwarded to the Commissioner of Geology and mining dated 03.12.2020. In this connection the Commissioner of Geology and mining, Chennai has filed the proposal on 22.01.2021 and 08.02.2021.

2. Letter of Principal Secretary of Tamil Nadu: The Principal Secretary to Government of TamilNadu has directed to the applicant Tmt.M.Sadhana through his precise area communication letter Rc.No.901/MME.2/2021-1, Dated 26.02.2021, to furnish approved mining plan through the Commissioner of Geology and Mining within a period of 3 months as per 8-A of the TamilNadu Minor Mineral Concession Rules, 1959 and to produce Environmental Clearance obtained from competent authority for the quarrying lease Colour granite at Tamil Nadu

State, Krishnagiri District, Bargur Taluk, Jagadevipalayam Village in S.F. (Part) over an extent of 1.87 Ohectares has grant of quarrying lease for (9-(Twenty)) years under rule 8-A of Tamil Nadu Minor Mineral Concession (9-(1959), subject to the following conditions: -

۲

0

۲

0

0

0

0

۲

0

0

0

۲

0

0

۲

۲

0

۲

0

۲

۲

0

۲

۲

۲

- A safety distance of 7.5 meters should be provided to the adjacent para lands and should not cause any hindrance to them while quarrying and transportation.
- 2) A safety distance of 10 meters should be provided to the Government Poramboke land in S.F.No.366 (P) on the western side of the lease area and to the Government land in S.F.No.10(P) of Pasinayanapalli village on the Northern side of the lease area.
- All conditions stipulated in the District Gazette Extra ordinary notification English No.20 and Tamil No.35 dated 09.10.2020 should be adhered by the Tender applicant.
- Environmental clearance should be obtained from the state Level Environmental Impact Assessment Authority before grant of quarry lease as per rule 42 of the Tamil Nadu Minor Mineral Concession Rules, 1959.
- 5) The applicant should fence the lease granted area with barbed wire before the execution of lease deed as follows:-
 - The pillar post shall be firmly grounded with concrete foundation of height not less than 2 meters with a distance between two pillars shall not be more than 3 meters.
 - The applicant shall incorporate the DGPS readings for the entire boundary Pillars of the area and the same should be clearly shown in the mining plan.
 - A soft copy of the digitized map with DGPS readings should be submitted in the CD form to the Assistant Director (i/c), Krishnagiri.
- The District Administration and Geology and Mining Department should ensure the conditions imposed in G.O.(Ms).No.79, Industries Department, dated 06.04.2015.
- 7) As per Rule 12(V) of minerals (other than Atomic & Hydrocarbons Energy Minerals) concession Rules, 2016, the applicant shall at her own expenses erect, maintain and keep in repair all the boundary pillars.
- 8) The applicant should use mild explosives during quarrying.
- 9) Child Labourers should not be engaged in quarry works.

10) If any violation is found during quarrying operation, the penal provisions of the Tamil Nadu Minor Mineral Concession Rules, 1959 and other rules and act in force will attract.

- 11) The applicant should ensure that while starting the quarry work, all the quarry workers under her control are registered in the Labour Welfare Board and also enrolled in the ongoing insurance scheme.
- 12) The District Collector, Krishnagiri shall obtain a sworn-in-affidavit from the applicant containing the above conditions before execution of lease deed and also ensure that the instructions issued in Government letter No.12789/ MMB2/2002-7, Industries Department, dated 09.01.2003 are complied with.
- 13) The grant of quarry lease to the applicant in the applied area will be based on the judgement of Hon'ble High court of Madras in W.P.No.18317 of 2020 and W.P.No.16060/2020 and W.M.P.No.19999 of 2020.
- Preparation and Submission of Mining Plan: The Mining Plan with progressive quarry closure plan is prepared under rule 12 & 13 of Granite Conservation and Development Rules, 1999 and the conditions mentioned in the Principal Secretary of Tamil Nadu letter No. 901/MME.2/2021-1, Dated 26.02.2021.
- 4. <u>Geological Resources and Mineable Reserves</u>: Geological resource of colour granite is estimated as 6491133m³ including the resources of safety zone and block in benches. Of which, Colour granite is 129823m³ in recovery of 20% and granites rejects of 519290m³ (Refer Plate No's IV & IVA). Mineable reserves of Colour granite are estimated is 225308m³ by deducting the reserve safety zone, block in benches from the total Geological resources of which, Colour granite is 45062m³ on recovery of 20% and granites rejects of 180246m³ up to a depth of 45m which is 15m (R.L.474-459m) above ground level and 30m (R.L.459-429m) below ground level (Refer Plate No's.VIII & VIIIA).
- 5. <u>Proposed Production Schedule</u>: Total proposed production of Colour granite is 70154m³. Of which Colour granite is 14031m³ in recovery of 20% and rejects of granites is 56123m³ of 80% up to a depth of 30m which is 15m (R.L.474-459m) above ground level and 15m (R.L.459-444m) below ground level (Refer Plate No's.V & VA) for the first 5 years plan period. Average production will be 2806m³ of Colour granite per year.

6. Environmental sensitivity of the proposed lease area: -

۲

۲

0

۲

0

۲

۲

۲

۲

۲

0

۲

0

۲

۲

0

۲

- i) Interstate Boundary: No interstate boundary within around 10 radius periphery of proposed lease area.
- Wildlife Protection Act, 1972: There is no wild life animal sanctuary within radius of 10Kms from the project site area under the Wildlife (Protection) Act. 1972.
- iii) Indian Reserve Forest Act, 1980: There is no reserve forest within 1km radius. The nearest reserve forest is Thogarapalli RF is situated about 2.35km away from the southwestern side and Bargur RF is situated about 6.50km away from northern side respectively.
- iv) CRZ Notification, 2019: There is no sea coastal zone area found periphery of 10km radius lease area and this project site doesn't attract CRZ Notification, 2019.

7) Environmental measures will be adopted during mining operation: -

- Wet drilling method is adopted to control dust emissions. Delay detonators and shock tube initiation system for blasting will be used so as to reduce vibration and dust.
- Drilling and blasting will be done only either by licensed explosive agent or by the proponent after obtaining required approvals from Competent Authorities.
- iii) The following measures are to be implemented to reduce Air Pollution during transportation of mineral
 - a. Roads will be graded to mitigate the dust emission.
 - b. Water will be sprinkled at regular interval on the main road and other service roads to suppress dust
- iv) No tree-felling will be done in the leased area, except only with the permission from competent Authority.
- v) During quarrying operation should not disturb the nearby water bodies and agricultural activities surrounding site.
- vi) The quarrying activity in no way should disturb the Wildlife habitat, free migratory movement of the wildlife nor disturb the wildlife in any way.
- vii) Noise Control in blasting, control of fly rock missiles and vibration by doing peak particle velocity with in standard as prescribed by the DGMS and MOEF.
- viii) Any other conditions stipulated by other Statutory/Government authorities will be complied

	Name of the applicant	Tmt.M.Sadhana
96		No 2/42 2nd Group
	Applicant address	No.2/A2, 3rd Cross,
		Gopalakrishna Colony,
	District	Krishnagiri (3)
	State	TamilNadu
	Pin code	635 001
	Phone	+91 9994882044
	Fax	
	Gram	
	Telex	
	E-mail	spnkgranites22@gmail.com
	Status of the applicant	
	Private individual	Private individual
	Cooperative Association	
	Private company	
	Public Company	
	Public Sector Undertaking	
	Joint Sector Undertaking	
	Other (pl. specify)	
	Mineral(s) Which are occurring in the area and which the applicant intends to	Colour granite
	mine	
	Period for which the mining lease	Mining lease granted for the period of 20
	granted/renewed/proposed to be applied	(Twenty) years under rule 8-A of Tamil
		Nadu Minor Mineral Concession Rules.
		1959
e.	Name of the RQP preparing the Mining	
e	Plan	Dr. S.KARUPPANNAN.M.Sc.,Ph.D.,
	Address	GEO TECHNICAL MINING SOLUTIONS
		(A NABET Accredited & ISO Certified Company)
		No: 1/213-B,
		Natesan Complex, Oddapatti,
		Collectorate Post office,
		Dharmapuri-636705 Website: <u>www.gtmsind.com</u>
	Phone	+91 9443937841, 7010076633
	Fax	Nil
	c-mail	
	Telex	info.gtmsdpi@gmail.com Nil
	Registration Number	RQP/MAS/263/2014/A
	Date of grant/renewal	16.12.2014
	Valid upto	
		15.12.2024
1	Name of the prospecting agency	The Commissioner, Department of Geology and Mining

•

•

•

•

•

•

•

•

•

	Address	Thiru. Ve.Ka.Industrial Estate, Guinds & Chennai-600032
	Phone	
g.	Reference No. and date of consent letter from the state government	The Principal Secretary to Government, Industries- Government of Tamilnade Letter. No. 901/MME.2/2021-1, Dated
	5	26.02.2021

2.0 LOCATION AND ACCESSIBILITY:

•

•

•

•

Details of the Area:	: Refer plate no: IA & IB
District & State	: Krishnagiri, Tamil Nadu
Taluk	: Bargur
Village	: Jagadevipalayam
Khasra No./ Plot No./ Block Range/Felling Series etc. :	: 366 (Part)
Lease area (hectares)	: 1.87.0hectares
Whether the area is recorded to be in forest (please specify whether protected, reserved etc)	 The proposed lease area is recorded a Govt Poramboke land. Copy of 'A register is enclosed. (Ref. Annexure No V)
Ownership / Occupancy	: Govt of Tamilnadu (Ref. Annexure No. V).
Existence of Public Road / Railway line if any nearby and approximate distance	 Exploited materials shall be transported through the village approach road is situated on the southeast side. There is no SH road situated around 5km radius. NH-77 road situated about 2.59km radius away from the southwes side which is connecting Krishnagiri - Uthangarai No Railway line is found around 5km radius.

.

	Toposheet No. with latitude and longitude				 Toposheet No. 57 L/07 Latitude: 12° 28' 42.19792" 100 12° 28' 49.68820" 100 longitude: 78° 21' 38.32342 78° 21' 45.51566" 100 			
D	DGPS Geo-Coordinates of the lease boundary:							
1 223	Γ	Pillar ID	Latitud	NAME OF COMPANY OF THE OWNER		Longitude		
		1				78° 21' 42.02501" E		
		2	12° 28' 46.43	263"	'N 7	78° 21' 41.69574	f" E	
		3	12° 28' 42.19	792"	'N 7	78° 21' 45.51566	5" E	
	4		12° 28' 43.5491			78° 21' 40.12823		
	-	5	12° 28' 45.77			/8° 21' 38.32342		
		6	12° 28' 47.66			/8° 21' 39.92715		
1.157.2	ind use gricultural,	e pattern , Grazing, Bar	(Forest, ren etc.)	:	It is a dry	and virgin la	ind.	
the	boundaries and existing and proposed access routs. It is preferred that the area to be marked on a survey of India topographical map or a cadastral map or forest map as the case may be. However if none of these are available, the area should be shown on an accurate sketch map on scale of 1 : 5000. RASTRUCTURE AND COMMUNICATION:							
or the the be on	a cadastr e case may ese are av shown on scale of 1	al map or for y be. Howeve vailable, the d an accurate 1 : 5000.	rest map as r if none of area should sketch map	ATI	ION:			
or the the be on	a cadastr e case may ese are av shown on scale of 1 STRUCTU	al map or for y be. Howeve vailable, the d an accurate 1 : 5000.	rest map as r if none of wea should sketch map	ATI		Distance	Direction	
or the the be on FRAS	a cadastr e case may ese are av shown on scale of 1 STRUCTU De	al map or for y be. Howeve vailable, the d an accurate : 5000. URE AND CO	rest map as r if none of wea should sketch map	Plac		Distance 1.43Km	Direction North	
or the be on IFRAS	a cadastr e case may ese are av shown on scale of 1 STRUCTU De Nearest	al map or for y be. Howeve vailable, the d an accurate : 5000. URE AND CO escription	rest map as r if none of wea should sketch map <u>OMMUNIC</u> Kondap	Plac	ce			
or the the be on VFRAS S.No a.	a cadastr e case may ese are av shown on scale of 1 STRUCTU De Nearest	al map or for y be. Howeve vailable, the d an accurate : 5000. URE AND CO escription post office	rest map as r if none of wea should sketch map OMMUNIC	Plac	ce	1.43Km	North	
or the be on VFRAS S.No a. b.	a cadastr e case may ese are av shown on scale of 1 STRUCTU De Nearest Nearest Nearest	al map or for y be. However pailable, the d an accurate : 5000. URE AND CO escription post office police station fire station medical facili	rest map as r if none of wea should sketch map OMMUNIC MONDIC Bargur Bargur Bargur	Plac anay	ce yanapalli	1.43Km 7.2km 7.37km 4.9Km	North North	
or the be on IFRAS S.No a. b. c.	a cadastr e case may ese are av shown on scale of 1 STRUCTU De Nearest Nearest	al map or for y be. However pailable, the d an accurate : 5000. URE AND CO escription post office police station fire station medical facili	rest map as r if none of wea should sketch map OMMUNIC MONDIC Bargur Bargur Bargur ty Jagadev	Plac anay ipala	ce yanapalli	1.43Km 7.2km 7.37km	North North North	
or the be on S.No a. b. c. d.	a cadastr e case may ese are av shown on scale of 1 STRUCTU De Nearest Nearest Nearest Nearest	al map or for y be. However pailable, the d an accurate : 5000. URE AND CO escription post office police station fire station medical facili	rest map as r if none of area should sketch map OMMUNIC MONDANIC Bargur Bargur ty Jagadev Kondapa	Plac anay ipala anay	ce yanapalli ayam	1.43Km 7.2km 7.37km 4.9Km	North North North West	
or the be on S.No a. b. c. d. e.	a cadastr e case may ese are av shown on scale of 1 STRUCTU De Nearest Nearest Nearest Nearest Nearest	al map or for y be. However vailable, the d an accurate 1 : 5000. URE AND CO escription post office police station fire station medical facili school	rest map as r if none of area should sketch map OMMUNIC MONDANIC Bargur Bargur ty Jagadev Kondapa	Plac anay ipala anay arai	ce yanapalli ayam	1.43Km 7.2km 7.37km 4.9Km 1.43Km	North North North West North	
or the be on FRAS S.No a. b. c. d. e. f.	a cadastr e case may ese are av shown on scale of 1 STRUCTU De Nearest Nearest Nearest Nearest Nearest	al map or for y be. However vailable, the of an accurate 1 : 5000. URE AND CO escription post office police station fire station medical facili school railway station port facility	rest map as r if none of nea should sketch map OMMUNIC Kondapa Bargur Bargur ty Jagadev Kondapa n Kakanka	Plac anay ipala anay arai	ce yanapalli ayam	1.43Km 7.2km 7.37km 4.9Km 1.43Km 17.6km	North North North West North Southeast	
or the be on FRAS S.No a. b. c. d. c. d. e. f. g.	a cadastr e case may ese are av shown on scale of 1 STRUCTU De Nearest Nearest Nearest Nearest Nearest Nearest Nearest	al map or for y be. However vailable, the of an accurate 1 : 5000. URE AND CO escription post office police station fire station medical facili school railway station port facility	rest map as r if none of nrea should sketch map OMMUNIC Kondapa Bargur Bargur ty Jagadev Kondapa n Kakanka Chennai	Plac anay ipala anay arai	ce yanapalli ayam	1.43Km 7.2km 7.37km 4.9Km 1.43Km 17.6km 220.4km	North North North West North Southeast Northeast	
or the be on FRAS S.No a. b. c. d. c. d. e. f. g. h.	a cadastr e case may ese are av shown on scale of 1 STRUCTU De Nearest Nearest Nearest Nearest Nearest Nearest Nearest	al map or for y be. However vailable, the of an accurate y 5000. URE AND CO escription post office police station fire station medical facili school railway station port facility airport DSP office	rest map as r if none of nrea should sketch map OMMUNIC Kondapa Bargur Bargur ty Jagadev Kondapa n Kakanka Chennai Salem	Plac anay ipala anay arai	ce yanapalli ayam	1.43Km 7.2km 7.37km 4.9Km 1.43Km 17.6km 220.4km 82.8km	North North North West North Southeast Northeast South	
or the be on FRAS S.No a. b. c. d. c. d. e. f. g. h. i.	a cadastr e case may ese are av shown on scale of 1 STRUCTU De Nearest 1 Nearest 1 Nearest 1 Nearest 1 Nearest 1	al map or for y be. However vailable, the of an accurate y 5000. URE AND CO escription post office police station fire station medical facili school railway station port facility airport DSP office	rest map as r if none of nrea should sketch map OMMUNIC Kondapa Bargur Bargur ty Jagadev Kondapa n Kakanka Chennai Salem Bargur	Plac anay ipala anay arai	ce yanapalli ayam	1.43Km 7.2km 7.37km 4.9Km 1.43Km 17.6km 220.4km 82.8km 7.2km	North North North West North Southeast Northeast South	
or the be on FRAS S.No a. b. c. d. c. d. e. f. g. h. i.	a cadastr e case may ese are av shown on scale of 1 STRUCTU De Nearest 1 Nearest 1 Nearest 1 Nearest 1 Nearest 1	al map or for y be. However vailable, the of an accurate y 5000. URE AND CO escription post office police station fire station medical facili school railway station port facility airport DSP office	rest map as r if none of nrea should sketch map OMMUNIC Kondapa Bargur Bargur ty Jagadev Kondapa n Kakanka Chennai Salem Bargur Bagimar	Plac anay ipala anay arai nur	ce yanapalli ayam yanapalli	1.43Km 7.2km 7.37km 4.9Km 1.43Km 17.6km 220.4km 82.8km 7.2km 0.52km	North North North West North Southeast Northeast South North North	

•

•

•

•

•

•

PART – A

3.0 GEOLOGY AND MINERAL RESERVES:

۲

۲

۲

۲

0

0

۲

۲

۲

۲

۲

۲

۲

۲

۲

۲

۲

۲

۲

۲

۲

۲

۲

(a) Briefly describe the topography and general geology and local/mine geology of the mineral deposit including drainage pattern:

(i) Topography	 The applied lease area exhibits an elevated topography which is elevation difference of 15m. The highest elevation observed in lease area is 474m AMSL, whereas the lowest elevation is 459m AMSL. The slope is towards southeast and falls in Toposheet no.57-L/07.
----------------	--

(ii) General Geology of the District:-

The geological formations of the district belong mainly to Archaean age along with rock of Proterozoic age. The former is re-presented by Khondalite Group of rocks, Charnockite Group of rocks, Migmatites Complex, Sathyamangalam Group of rocks, while the latter is represented by Alkaline rocks. The Khondalite Group includes garnet sillimanite gneiss and quartzite which occur as small patches. The migmatite complex includes garnetiferous quartzo feldspathic gneiss and hornblends biotite gneiss, the former exposed on the western part of the district. The Sathyamangalam Group includes fuchsite quartzite, sillimanite mica schist and amphibolites. The Bhavani Group in this area includes fissile hornblende-biotite gneiss, granitoid gneiss and pink migmatite. Amphibolites with barbed ferruginous quartzite and associated quartzo-feldspathic rocks (Champion Gneiss) represent the Kolar group and are found west and southwest of Veppanapalli. Following this there are basic intrusions occurring as dykes. The Charnockite Group occupies a major part of the south-west portion of this district with small bands of garnetiferous quartzo-feldspathic gneiss, Granite gneiss and dolerite dykes. The North-East and Northern part of the district mainly consist of granite gneiss with small patches of Pink Migmatite, hornblende-biotite gneiss and dolerite dykes. The Eastern part of the district consists of Epidote-Hornblende Gneiss, Ultra Mafics, Syenite and Carbonatite. The Alkaline Complex is represented by epidote-hornblende gneiss, ultramafics, syenite and carbonatite and these are distributed in the eastern part of the district. Innumerable basic dykes and felsites, quartz, barites and pegmatite veins form part of the Alkali Complex.

Age	Group	Rock Formation
Recent to Sub recent		Top Soil (1-2m Thick)
Archaean to Lower Proterozoic	Kolar group	Quartzo-feldspathic gness Granite gneiss and dolerite dykes
Archaean	Charnockite Group	Migmatites Complex, Garnetiferous quartzo feldspathic gneiss, hornblends biotite gneiss, Charnockite.
	Khondalite	

(iii)

۲

۲

0

۲

۲

۲

0

0

۲

۲

۲

0

۲

۲

0

0

۲

۲

۲

۲

۲

۲

۲

۲

Local / Mine Geology of the Mineral Deposit: -

a) Topography of the proposed lease area:

The applied lease area exhibits an elevated topography which is elevation difference of 15m. The highest elevation observed in the lease area is 474m AMSL, whereas the lowest elevation is 459m AMSL. The slope is towards southeast side.

The topsoil is obtained about 1m, 0-3m weathered rock and a Colour starts from 3 to 45m (R.L.459 - 429m) from below the ground level as respectively. The Surface plan showing elevation, outcrops, contour, accessibility road and Geological map was prepared of the proposed lease area.

This colour granite is commercially called as "**Paradiso**" and Petrologically called as "**Migmatite**" which is widely used for slabs, Tiles and Monuments after cutting and polishing. The area of mining lease comprised of Migmatite, a type of colour granite with light colour and good wave patterns. Massive outcrop of colour granite is found of the lease area, partly covered by red soil concealing the outcrops. Granite on northeastern side is appeared. The rate of recovery is taken as 20% based on filed geological and structural aspects. The strike of the granite body is trending in N30°E-S30°W direction and dips vertical.

b) Mode of origin:

Colour granite is an intrusive igneous rock with large grains (minerals) easily seen by the naked eye. An intrusive rock means that molten rock cooled within the crust and was never expelled as molten rock. The gradual cooling of molten rock is imperative to create the large crystals of a singular mineral that we see in granites. With time, there is differential lithification or solidifying of molten rock dependent on chemical makeup, this allows for different types of minerals to form at different periods of time and alter the final resulting granite. Therefore, the size of individual grains is proportional to how slowly the molten rock was cooled. Extrusive rocks cool during a volcanic eruption and allow no time for orientation of minerals, creating a homogenous looking rock with no discernible grains.

c) Physiography of the rocks:

۲

۲

۲

۲

۲

۲

۲

0

0

۲

۲

0

۲

۲

۲

۲

Colour granite is a variation of pink potassium feldspar abundant pranite, where the k-feldspar takes on a redder than pinker color. Also, you can get redcoloring from iron oxide in hematite grains or inclusion within feldspar, essentially the same process that makes rusted metal ruby red colored.

d) Mineral composition of rocks:

The mineral constituents are biotite, quartz, orthoclase feldspar and less plagioclase feldspar. The biotite is fine grained and other minerals are medium grained. The graphic texture and intergrowth of quartz and feldspar indicates that younger intrusive were invaded into the preexisting country rock, which preferably would have been a biotite gneiss (Peninsular Gneisses). Xenolith of schistose rock are also found along the contact of granite band. Therefore, it is clear from the regional flow structure and texture of Xenolith, the rock would be a type of

Migmatite. Flowage structure and texture of rock indicates deep seated metamorphism at high temperature and pressure. Dimensional cutting and polishing of these type of hard and compact rocks exhibits an attractive pinkish and grey shades of background with attractive wave patterns. It is a part of peninsular gneisses migmatised by younger intrusive. It is commercially called as "Colour granite" by the buyers in view of its wave pattern of accessory minerals.

Order of superposition of the proposed lease area,

	Age	Group	Rock Formation
	Recent to Sub recent		Topsoil-Morum (1m thick)
	Archaean to Lower Proterozoic		Migmatite (Red Multi) granite, Biotite gneiss
(iv)	Drainage Pattern		ter bodies like rivers, pond, etc., adius of 50m. The drainage is sub- l.

(b) <u>The topographic plan of the lease area prepared on a scale of 1 :1000 or 1: 2000 with</u> <u>contour interval of 3 to 10m depending upon the topography of the area should be</u> <u>taken as the base plan for preparation of geological plan. The details of exploration</u> <u>already carried out including evidences of mineral existence should be shown on the</u> <u>geological plan:</u> Topographic Plan of lease area – Plate IB prepared on a scale of 1,00,000 Geological Plan – Plate No. IV (1:1000 Scale)

(i) Present status:

RQP along with hydrogeologists and DGPS team of Geotechnical Mining School Dharmapuri analyzed the lease area for mining plan preparation. The proposed lease area is a fresh lease grant and the area exhibits outcrops well exposed on the Western side and has strike of the granite body is trending in N30°E-S30°W direction with steep dip.

(ii) Surface Plan:

Surface plan showing elevation, contours, outcrops and accessibility road was prepared at the scale of 1: 1000, as shown in Plate No.III.

(iii) Geological sections should be prepared at suitable intervals on a scale of 1: 1000 / 1: 2000:

Longitudinal and transverse geological cross sections were prepared at the horizontal scale of 1: 1000 and at the vertical scale of 1:500, as shown in Plate No. IVA.

(c) <u>Broadly indicate the Year wise future programme of exploration, taking into</u> <u>consideration the future production programme planned in next five years as in table</u> <u>below: -</u>

Year	No. of boreh oles	Total meterage	No. of Pits and Dimensions	No. of Trenches and Dimensions
First	N.A			N.A
Second	N.A		612	N.A
Third	N.A			N.A
Fourth	N.A		***	N.A
Fifth	N.A		***	N.A
Total				

Since, its proved by State Geological Department, The Commissioner of Geology and Mining, Thiru.Ve.Ka. Industrial Estate, Guindy, Chennai-600032. Its massive homogeneous parent rock. Hence exploration proposal is not required to this mining project. (d) <u>Indicate geological and recoverable reserves and grade, duly supported by standard method of estimation and calculations along with</u> <u>required sections (giving split up of various categories i.e. proved, probable, possible). Indicate cut-off grade. Availability of resources</u> should also be indicated for the entire leasehold.

The geological resources were computed by cross section method with respect to the boundaries of the lease area. In this method, the lease area was divided into two cross sections (longitudinal and transverse) to calculate the volume of material up to the depth of 45m which is 15m (R.L.474-459m) above ground level and 30m (R.L.459-429m) below the ground level. The longitudinal and transverse cross sections were assigned XY-AB, XY-CD. Using the cross-sectional method, total reserve is estimated to be **708238m³** including the resources of safety zone, weathered rock and topsoil. Of which, colour granite is **129823m³** in recovery of 20%, granites rejects of **519290m³** and the residual topsoil & weathered rocks is **59125m³** (Refer Plate No's. IV & IVA).

The residual topsoil is obtained 1m, weathered rock is 0-3m thick from the slope of the area and a colour granite starts from 3-45m (R.L.471-429m) surface level as respectively. (Refer plate no's. IV & IVA).

Section	Bench	length in (m)	Width in (m)	Depth in (m)	Rom in (M ³)	Geological Resource in M ³	Colour Granite20% Recovery in M ³	Granite Waste 80% in M ³	Residual Top Soil in M ³	Weathered Rock in M ³
	1	64	123	3	23616	72.00			1997	23616
	1	46	59	2	5428	5428	1086	4342		
	П	61	98	5	29890	29890	5978	23912	****	****
	111	64	123	5	39360	39360	7872	31488		
	IV	64	123	5	39360	39360	7872	31488		
XY-AB	v	64	123	5	39360	39360	7872	31488	++++	****
	VI	64	123	5	39360	39360	7872	31488		7.11
	VII	64	123	5	39360	39360	7872	31488	****	
	VIII	64	123	5	39360	39360	7872	31488	****	(O+C)
	IX	64	123	5	39360	39360	7872	31488	++-+	1151
		TOTAL			334454	310838	62168	248670	0	28616

240


	Residual	85	37	1	3145	10.000			3145	
	I	116	93	3	32364		****			32364
	1	15	30	2	900	900	180	720	7.7.7.5	
	11	35	61	5	10675	10675	2135	8540		
	Ш	51	74	5	18870	18870	3774	15096		
XY-CD	IV	82	93	5	38130	38130	7626	30504	50000	
	v	116	93	5	53940	53940	10788	43152		4.8.9.1
	VI	116	93	5	53940	53940	10788	43152		A.8:15.
	VII	116	93	5	53940	53940	10788	43152		
	VIII	116	93	5	53940	53940	10788	43152	****	****
	IX	116	93	5	53940	53940	10788	43152	2222	
	1	TOTAL			373784	338275	67655	270620	3145	32364
	GR	AND TOT	AL		708238	649113	129823	519290	3145	55980

(e) Indicate mineable reserves by slice plan / level plan method, as applicable, as per the proposed mining parameters.

The Mineable reserves are estimated is 225308m³ by deducting the reserve safety zone, block in benches from the total Geological resources. Of which, colour granite is 45062m³ on recovery of 20% and granites rejects of 180246m³ up to a depth of 45m which is 15m (R.L.474-459m) above ground level and 30m below ground level (R.L.459-429m). The commercially viable colour granite has been prepared on 1: 1000 scale and sections are prepared in a scale of 1:1000 in horizontal axis and 1:500 as vertical axis (Refer plate no's. VIII & VIIIA).

Section	Bench	length in (m)	Width in (m)	Depth in (m)	Rom in (M ³)	Mineable Reserves in M ³	Colour Granite 20% Recovery in M ³	Granite Waste 80% in M ³	Residual Top Soil in M ³	Weathered Rock in M ³
	I	54	106	3	17172		1470.			17172
İ	1	46	59	2	5428	5428	1086	4342	3332	
15.1.0°	11	51	83	5	21165	21165	4233	16932	4494	1414.94
XY-AB	III	46	91	5	20930	20930	4186	16744	3333	
	IV	41	81	5	16605	16605	3321	13284		COMM
	v	36	71	5	12780	12780	2556	10224		S

	GR	AND TOT.	AL		268892	225308	45062	180246	1560	42024
		TOTAL			151942	125530	25106	100424	1560	24852
	IX	82	12	5	4920	4920	984	3936		
	VIII	87	22	5	9570	9570	1914	7656	11101	****
	VII	92	32	5	14720	14720	2944	11776	*****	
	VI	97	42	5	20370	20370	4074	16296	*****	****
	V	102	52	5	26520	26520	5304	21216	19445	
XY-CD	IV	82	62	5	25420	25420	5084	20336	1225	5444
	Ш	51	57	5	14535	14535	2907	11628		
	11	35	49	5	8575	8575	1715	6860	11.11	1.510
	1	15	30	2	900	900	180	720	HANNER:	1.185
	I	109	76	3	24852	30406	36 M	3666	*****	24852
	Residual	78	20	1	1560			5933	1560	3493)
		TOTAL			116950	99778	19956	79822	0	17172
	IX	16	31	5	2480	2480	496	1984		
	VIII	21	41	5	4305	4305	861	3444	88.55	1.1.1.1
	VII	26	51	5	6630	6630	1326	5304		****
	VI	31	61	5	9455	9455	1891	7564	8865C	33355



4. MINING:

۲

۲

۲

۲

۲

۲

۲

۲

0

(a) Briefly describe the existing / proposed method for developing / working the deposit with all design parameters.

(Note: In case of pocket deposits, sequence of development/working may be indicated on the same plan)

It is a fresh lease. Under the regulation 106 of the Metalliferous Mines **Regulations** 1961 all open cost working methods of hard rock are used and it should be properly benched and sloped. The bench height should not exceed 5m and the bench width should not be less than the bench height. The slope of the benches should not exceed 45° from horizontal.

(b) Indicate quantum of development and tonnage and grade of production expected pit wise as in table below.

Total proposed production of colour granite is **70154m³**. Of which colour granite is **14031m³** in recovery of 20% and rejects of granites is **56123m³** of 80% up to a depth of 30m which is 15m (R.L.474-459m) above ground level and 15m below ground level (R.L.459-444m) (Refer Plate No's.V & VA) for the first 5 years plan period. Average production will be **2806m³** of colour granite per year.

Year	Pit No.(s)	Topsoil/ Overburden (m ³)	ROM (m ³)	Saleable colour granite(m ³) @ 20%	Granite rejects(m ³) @ 80%	Weathered rock in (m ³)	Side burden (m ³)	Colour granite to Overburden ratio
First	I		32244	3119	12475	16650		1:9.33
Second	I	1560	34840	2780	11120	19380		1: 11.53
Third	I		15200	3040	12160		-	1:4
Fourth	I		13740	2748	10992			1:4
Fifth	I		11720	2344	9376			1:4
Total		1560	107744	14031	56123	36030		1: 6.67

(c) Composite plans and Year wise sections (In case of 'A' class mines):

Not applicable. It is a "B" class mine

.

					YEAF	RWISE PR	ODUCTION	Ň			
Year	Section	Bench	length in (m)	Width in (m)	Depth in (m)	Rom in (M ³)	Mineable Reserves in M ³	Colour Granite20% Recovery in M ³	Granite Waste 80% in M ³	Residual Top Soil in M ³	Weathered Rock in M ³
		1	54	69	3	11178	3322	2229			11178
	XY-AB	I	46	22	2	2024	2024	405	1619		
		П	34	41	5	6970	6970	1394	5576		6446
I		I	24	76	3	5472					5472
	XY-CD	I	15	15	2	450	450	90	360		Contract Co
		11	30	41	5	6150	6150	1230	4920		
			TOTAL			32244	15594	3119	12475	0	16650
		Residual	78	20	Ĩ	1560			110	1560	000
		I	85	76	3	19380					19380
п	XY-CD	П	5	41	5	1025	1025	205	820	591093 574789	
11		III	15	49	5	3675	3675	735	2940	****	202
		IV	40	46	5	9200	9200	1840	7360		
			TOTAL			34840	13900	2780	11120	1560	19380
	XY-AB	III	29	44	5	6380	6380	1276	5104		
Ш	XY-CD	Ш	36	49	5	8820	8820	1764	7056	(4994) 70744	
			TOTAL			15200	15200	3040	12160	0	0
	XY-AB	IV	24	34	5	4080	4080	816	3264	****	
IV	XY-CD	IV	42	46	5	9660	9660	1932	7728		
_			TOTAL			13740	13740	2748	10992	0	0
	XY-CD	V	42	36	5	7560	7560	1512	6048		
		VI	32	26	5	4160	4160	832	3328	4.00	
	I		TOTAL			11720	11720	2344	9376	0	ALCONC.
		GRAND	TOTAL			107744	70154	14031	56123	1560	30030

(d) Attach supporting composite plan and section showing pit layouts, dumps stacks of sub-grade mineral, if any, etc.

۲

۲

۲

۲

۲

۲

۲

۲

۲

۲

۲

۲

۲

۲

۲

0

Composite plan not prepared in this proposed lease area. It is "B₂" called ory of mine. (e) Indicate proposed rate of production when the mine is fully developed, and the expected life of the mine and the year from which effected:

The proposed production is 234m³/month. At this rate of production, the expected life of quarry is calculated for production details are given as below: -

Mineable reserves of Colour granite (20%)	=	45062m ³
First five years production	=	14031m ³
Yearly production for first five years	=	2806m ³
Remaining mineable reserves for Colour granite	Ξ	31031m ³

The regular working of the quarry and its production depends upon the demand in the market. The market is always fluctuating and flexible one. Accordingly, there is a possibility to increase or decrease the production. The year wise production, anticipated life of quarry etc., are only a tentative figure.

- (f) Attach a note furnishing a conceptual mining plan for the entire lease period (for "B" category mines) and upto the life of the mine (for "A" category mines) based on the geological, mining and environments considerations:
 - (i) <u>Time frame of completion of mineral exploration for core program in leasehold</u> <u>area: Give broad description identified potential areas to be covered in the given</u> <u>time frame:</u>

Consider the indefinite depth the colour granite deposit is proved beyond the workable limits about a depth of 45m which is 15m (R.L.474-459m) above ground level and 30m below ground level (R.L.459-429m).

(ii) Whether ultimate pit limit has been determined and demarcated on Conceptual plan: -

The ultimate pit limit has been determined and demarcated in the conceptual plan and sections (Refer plate no's.VIII & VIIIA).

Bench	Bench R.L	Period	Overburden/ Mineral	L (m)	W (m)	D (m)
I	R.L.474-471m		Weathered rock	54	106	3
Ι	R.L.471-469m	i a	Colour Granite	46	59	2
П	R.L.469-464m		Colour Granite	51	83	5
ш	R.L.464-459m	First 5 years	Colour Granite	46	91	5
IV	R.L.459-454m	- more grant	Colour Granite	41	81	5
v	R.L.454-449m	1 1	Colour Granite	36	71	5
VI	R.L.449-444m		Colour Granite	31	61	5

GEO	13	51	26	Colour Granite	Barris da tarres	R.L.444-439m	VII
Ĩ.	\$ 15	41 /	21	Colour Granite	Remaining lease period	R.L.439-434m	VIII
i.	3 5	31	16	Colour Granite	lease period	R.L.434-429m	IX
	345m	Total					
	121	1			JLTIMATE PIT I		
CHEN	(max)	W (m)	L (m)	Overburden/ Mineral	Period	Bench R.L	Bench
	1	20	78	Residual Topsoil		Slope	Residual
1	3	76	109	Weathered rock		R.L.474-471m	1
Ī	2	30	15	Multi colour		R.L.471-469m	I
1	5	49	35	Multi colour	17	R.L.469-464m	II
1	5	57	51	Multi colour	First 5 years	R.L.464-459m	III
	5	62	82	Multi colour		R.L.459-454m	IV
	5	52	102	Multi colour		R.L.454-449m	v
	5	42	97	Multi colour		R.L.449-444m	VI
	5	32	92	Multi colour		R.L.444-439m	VII
	5	22	87	Multi colour	Remaining	R.L.439-434m	VIII
	5	12	82	Multi colour	lease period	R.L.434-429m	IX
	45m	Total					

been examined for adequacy of land and suitability of long-term use in the event of continuation of mining activity: -

The Colour granite rejects (up to 80%) and weathered rock are $92153m^3$ ($56123m^3 + 36030m^3$) will be removed and dumped in the Northern side of the lease area average dimensions of (L86m X W51m X H 12.8m) for the period of five years. The topsoil is $1560m^3$ will be removed and stacked for earth bund in the lease hold area to prevent inherent entry of cattle's and human as per rules 106, Metalliferous Mines Regulations, 1961. If Colour granite may be unsold will be keep within the lease boundary.

(iv) <u>Whether back filling of pits after recovery of mineral upto techno-economically</u> <u>feasible depth envisaged. If so, describe the broad features of the proposal: -</u>

No immediate proposal for back filling as the granite deposit is still persisting at deeper level.

(v) Whether post mining land use envisaged: -

Open Cast Mines:

g.

۲

۲

۲

۲

۲

0

۲

0

It is a Government land. At the end of mining activities over the quarry pit may be utilized for storage of rain water reservoir used for irrigation purposes.

i)Describebrieflygiving:The mining operation is opencast semi-
mechanized method adopted on single shift
basis only. Under the regulation 106 of the
Metalliferous Mines Regulations, 1961 in all

252

	open cost workings in hard rock, the benefices and sides should be properly benched and sloped. The bench height should not exceed 5m and the bench width should not le schan the bench height. The slope of the benches should not exceed 45° from horizontal.
ii) Describe briefly the layout of mine workings, the layout of faces and sites for disposal of overburden/waste. A reference to the plans enclosed under 4(b) and 4(d) will suffice	 The Colour granite is proposed to quarry at 5m bench height & width conventional open cast method. i) Drill hole diameter 32mm ii) Depth and inclination of drill hole: generally drilled vertically in an alignment, however in primary cutting in the absence of sheet joints to bottom level, horizontal holes also are drilled. iii) Spacing and burden: The spacing will be about 0.1m to 0.3m from hole to hole and burden goes up to 1.6m for the splitting of the rock. The intrusive body will be tackled with latest technology by deploying diamond wire saw cutting for obtaining the good recovery factor of sizeable blocks.
a. Details of Topsoil/ Overburden	The topsoil is 1560m³ will be removed and stacked for earth bund in the lease hold area to prevent inherent entry of cattle's and human as per rules 106, Metalliferous Mines Regulations, 1961.
b. Colour granite waste and side burden waste: -	

•

•

•

•

•

•

27 | Page

Type No Dia of hole (mm) Size/Capacity Make Motive power Jack Hammers 4 32mm Compressor Jack Hammers 4 32mm Compressor Jack Hammers 2 Diesel/ Compressors 2 Diesel/ D). Cutting equipment's: - i. Diamond wire saw machine = 2 nos ii. Line drilling machinery = 1nos Type No H.P Size/Capacity Make Motive power Dissel 1 Diesel Diesel Dissel Type No H.P Size/Capacity Make Motive power Excavator 1 Diesel Diesel Diesel Type No H.P Size/Capacity Make Motive power H.P. Type Nos Size / Capacity Make Motive power H.P. Tipper 2				may be unsold w 5oundary.	ill be kee _l	o within the lease
Being a fresh quarry, opencast semi- mechanized methods of hurther adopted. Deployment of drills, compressors, excavators, tipper, Diamond wire saw, and line drilling machineries are deployed depending upon the size of the quarry, rate of production, etc. There will not continue or regular work to the above machinery. Hence, most of the quarry operations engage this equipment on hire basis. Drilling and cutting equipment: Being a fresh quarry operations engage this equipment on hire basis. Drilling and cutting equipment: Boing of hole (mm) Size/Capacity Make Motive power Jack Hammers 4 32mm Compressor Air Compressors 2 Air Compressors 2 Diesel/ Electrical b). Cutting equipment's: - i. Diamond wire saw machine = 2 nos iii. Line drilling machinery = lnos (JLoading Equipment: (a) Haulage and Transport Equipment: - (a) Haulage within the mining leasehold: Type No Size/Capacity Make Motive power H.P. Type No Size/Capacity Make Motive power H.P. (a) Haulage within the mining leasehold: Type N	Underground Mi	nes:	:	It is an open cast	quarry op	eration on
TypeNo sDia of hole (mm)Size/CapacityMakeMotive powerJack Hammers432mmCompressor 	Being a f adopted. Deployn saw, and line dri quarry, rate of p above machinery. hire basis. Drilling and cutt	resh q nent o lling n roducti Henco ing eq	uarry, open of drills, con nachineries a ion, etc. The e, most of th uipment:	npressors, excava are deployed dep ere will not conti	ators, tipp ending up inue or re	er, Diamond wir oon the size of th gular work to th
Add Hammers 4 32mm Air Compressors 2 Diesel/ Electrical b). Cutting equipment's: - Diamond wire saw machine 2 nos Line drilling machinery = 1nos (1) Loading Equipment: (1) Loading Equipment: Type No H.P Size/Capacity Make Motive power Excavator 1 Diesel 2) Haulage and Transport Equipment: - (a) Haulage within the mining leasehold: Type Nos Size / Capacity Make Motive power H.P. Tipper 2 Diesel Diesel Whether the dumpers are fitted with exhaust conditioner should be indicated: The dump is not used in this quarry area, hence it's a small B2 category mine. b) Transport from mine head to the destination Describe briefly the transport is The hired tipper and excavator will be 		No	Dia of) Size/Capacit	y Mak	e
Compressors 2 Electrical b). Cutting equipment's: - Diamond wire saw machine = 2 nos Line drilling machinery = 1 nos (1) Loading Equipment: (2) Haulage and Transport Equipment: - (a) Haulage within the mining leasehold: (b) Trapper 2 (c) Haulage in this quarry area, hence it's a small B2 category mine. (c) Transport from mine head to the destination (c) Describe briefly the transport : (c) Describe briefly the transport : (c) The hired tipper and excavator will be 	Jack Hammers	4	32mm			
 b). Cutting equipment's: - Diamond wire saw machine = 2 nos Line drilling machinery = 1nos c) Loading Equipment: c) Loading Equipment: c) Haulage and Transport Equipment: - (a) Haulage within the mining leasehold: Type Nos Size / Capacity Make Motive power H.P. Tipper 2 Diesel Whether the dumpers are fitted with exhaust conditioner should be indicated: The dump is not used in this quarry area, hence it's a small B2 category mine. b) Transport from mine head to the destination Describe briefly the transport : The hired tipper and excavator will be 	Comprosore					D:1/
Excavator 1 Diesel 2) Haulage and Transport Equipment: - (a) Haulage within the mining leasehold: Type Nos Size / Capacity Make Motive power H.P. Tipper 2 Diesel Whether the dumpers are fitted with exhaust conditioner should be indicated: The dump is not used in this quarry area, hence it's a small B2 category mine. b) Transport from mine head to Tipper will be used for transport. The destination The hired tipper and excavator will be 	Construction of the second second	1.1227-2	 's: -			1.3-233166767254000
2) Haulage and Transport Equipment: - (a) Haulage within the mining leasehold: Type Nos Size / Capacity Make Motive power H.P. Tipper 2 Diesel Whether the dumpers are fitted with exhaust conditioner should be indicated: The dump is not used in this quarry area, hence it's a small B2 category mine. b) Transport from mine head to the destination : Tipper will be used for transport. b) Describe briefly the transport : The hired tipper and excavator will be	b). Cutting equip i. Dia ii. Lir (1) Loading Equip	amond ne drill	wire saw ma ing machine	ry = lr	ios	Electrical
(a) Haulage within the mining leasehold: Type Nos Size / Capacity Make Motive power H.P. Tipper 2 Diesel Whether the dumpers are fitted with exhaust conditioner should be indicated: The dump is not used in this quarry area, hence it's a small B2 category mine. b) Transport from mine head to the destination : Tipper will be used for transport. b. Describe briefly the transport : The hired tipper and excavator will be	b). Cutting equip i. Dia ii. Lir (1) Loading Equip Type	amond ne drill	wire saw ma ing machine	ry = lr	ios	Electrical
Tipper 2 Diesel Whether the dumpers are fitted with exhaust conditioner should be indicated: The dump is not used in this quarry area, hence it's a small B2 category mine. B2 b) Transport from mine head to the destination : Tipper will be used for transport. b) Describe briefly the transport : The hired tipper and excavator will be	b). Cutting equip i. Dia ii. Lir (1)Loading Equip Type	oment' amond ne drill oment:	wire saw maing machine	ry = lr	ios	Electrical Motive power
Whether the dumpers are fitted with exhaust conditioner should be indicated: The dump is not used in this quarry area, hence it's a small B2 category mine. b) Transport from mine head to the destination : Tipper will be used for transport. c. Describe briefly the transport : The hired tipper and excavator will be	 b). Cutting equip i. Dia ii. Lin (1) Loading Equip (1) Loading Equip (1) Excavator (2) Haulage and T (a) Haulage with 	oment' amond ne drill oment: Ne 1 Fransport	wire saw ma ing machine • H.P • • ort Equipme e mining leas	ry = 11 Size/Capacity 	Make	Electrical Motive power Diesel
indicated: The dump is not used in this quarry area, hence it's a small B2 category mine. b) Transport from mine head to the destination : Tipper will be used for transport. c. Describe briefly the transport : The hired tipper and excavator will be	b). Cutting equip i. Dia ii. Lin (1) Loading Equip Type Excavator 2) Haulage and T (a) Haulage with Type	oment' amond he drill oment: No fransport thin the Nos	wire saw ma ing machine • H.P • • ort Equipme e mining leas	ry = 11 Size/Capacity 	Make Motive po	Electrical Motive power Diesel ower H.P.
the destination Describe briefly the transport : The hired tipper and excavator will be	b). Cutting equip i. Dia ii. Lin (1) Loading Equip (1) Loading Equip (1) Loading Equip (2) Haulage and (1) (a) Haulage with (a) Haulage with (b) Type Tipper	oment' amond he drill oment: No fransport thin the Nos 2	wire saw ma ing machine • H.P • • ort Equipme e mining leas Size / Capac	ry = 11 Size/Capacity nt: - sehold: sity Make 	Make Motive po Diese	Electrical Motive power Diesel wer H.P
· · · · · · · · · · · · · · · · · · ·	 b). Cutting equip i. Dia ii. Lin (1) Loading Equip (2) Loading Equip (2) Haulage and Ta (3) Haulage and Ta (4) Haulage and Ta (5) Haulage and Ta (1) Loading Equip (2) Haulage and Ta (3) Haulage and Ta (4) Haulage and Ta (5) Haulage and Ta (4) Haulage and Ta (5) Haulage and Ta (4) Haulage and Ta (5) Haulage and Ta (5) Haulage and Ta (6) Haulage and Ta (7) Haulage and Ta (8) Haulage and Ta (9) Haulage and Ta (9) Haulage and Ta (9) Haulage and Ta (1) Haulage and Ta (1) Haulage and Ta (1	oment' amond he drill oment: Nos 1 <i>Fransp</i> thin the Nos 2 dump dump	wire saw ma ing machiner o H.P ort Equipme e mining leas Size / Capac ers are fitt o is not used	ry = 1 Size/Capacity mt: - sehold: sity Make red with exhaus in this quarry a	Make Motive po Diese st conditu	Electrical Motive power Diesel ower H.P. ioner should be e it's a small B2
	 b). Cutting equip i. Dia ii. Lin (1) Loading Equip Type Excavator 2) Haulage and D (a) Haulage with Type Tipper Whether the indicated: The category mine. (b) Transport to the destination 	oment' amond he drill oment: No 1 Transp thin the Nos 2 dump dump	wire saw ma ing machiner o H.P ort Equipme e mining leas Size / Capac ers are fitt o is not used nine head to	ry = 1 Size/Capacity <i>Int: -</i> schold: ity Make <i>ity Make</i> <i>ity Make</i> <i>it</i>	Make Motive po Diese st conditu rea, hence be used fo	Electrical Motive power Diesel ower H.P. ioner should be e it's a small B2 r transport.

•

•

•

•

•

•

•

•

•

•

•

•

						on the day basis er market scenario.	118
	d. Ore transp hired truck		/: own trucks /	•		pers and hydraulic y production purpo	sales
			o which ore is g to and from	1.000		cavated Colour d to Required buye	9
	f. Details of	hauling	/ transport equip	m	ent:		
	Туре	Nos	Size / Capacity	1	Make	Motive power	H.P.
	Nil	Nil	Nil	Ţ	Nil	Nil	Nil
	(3) Miscellar	neous:		1			
	Describe brief deposit not co	A STATISTICS AND A STATE OF	All Colors and an and a state of the second second	and	l machinerio	es related to the mi	ning of the
	(A) Operation	C. 830940 EM	H.18977949	:		ing operation is nanized method.	opencast,
	(B) Machineries deployed				excavators and line deployed the quarr There will	ent of drills, co s, tipper, Diamond drilling machin depending upon t y, rate of produc not continue or re- ve the machinery.	wire saw, neries are he size of ction, etc.
BLASTING: a) Broad blasting parameters like changes delay, maximum number of holes black firing, etc. Blasting pattern: It is an Eco-friendly				iste	ed in a roui	nd, manner and se	equence of
	Diamond wire splitting within	e saw cu n the sh	itting method is eet rock is affect	ad ted	opted by th by diamon	ne applicant. Now d wire-sawing, wh ides, chemical pow	a day, the ich largely
	as "Rock breal effects of blas	king Po ting are	wder" [Ca (OH) avoided and her	2] a nce	are also use diamond v	d for splitting. Mai vire cutting will su	ny adverse bstantially
		A 214 T 1 1 1 1 1 1 1 1 1 1 1 1 1 1 1 1 1 1	NINCE Drimary	cut	ting compri	ising splitting from	Contractor Charles (Charles View)

•

•

•

•

•

•

•

•

•

•

• • •

	lved. Hence, there will not any adverse effects and vibration due to this type ining operation.
	mical Blasting Method: The Colour granite operations should not be
cond	fucted with any blasting. This will totally damage the possible output by
indu	cing cracks in the rock. For this reason, Chemical explosives are not
	process. Inserted the rock is split with help of chemical powder which is and e
	under of the rock. The process is as under long jack hammer holes of around 3
to 6	meters are drilled in close spacing. The spacing is generally 5 to 10mm after
the e	entire line is drilled, it is plugged to prevent any foreign materials entering the
hole	, later two vertical and one bottom cut are made with slotters and wire saw
mac	hines. After these operations are complete, the holes are loaded with chemical
gene	erates a crack which is through the holes drilled. The crack is expanded any
hydr	aulic bags are used to pull the rock.
c) 1	Miscellaneous:-
	Apart from the above, the following tools and tackles already provided by
appl	icant in quarry leased area for quarry operations.
a) H	for operation:
1.	Drill rods 0.4m, 0.5, 0.6m, 0.75m, 1.65m, 2.25m, 3m and 3.6m.
2.	Steel alloy chains of sufficient length of 12mm, 16mm, 18mm sizes.
3.	"D' Shackles to link the chain length,
4.	Rubber hose of required length,
5.	Hose clamps to link the compressor delivery hoses,
6.	Feather and wedges of 6" and 12" sizes, utilized for splitting the block from
	the mother rock. This is an important tool in the operation of the quarry.
7.	Crow bars,
8.	Spades,
9.	Sludge hammer,
10	Iron pans,
11.	Pitcher hammer,
12	Chisels,
13	Consumables, such diesel, Hydraulic oil, etc
d) \	Whether secondary blasting is : Not applicable

e) Storage of explosives (like capacity and type of explosive magazine)	 1. The applicant is advised to engote 0 an authorized explosive apency to carry out blasting. 2. The blasting time at a day is proposed to be 4.0 PM to 50 PM. 3. First aid box will be kept ready at all the time. 4. Necessary precautionary announcement will be carried out before the blasting operation.
6. MINE DRAINAGE	
a) Likely depth of water table based on observations from nearby wells and water bodies	 The ground water table is reported as of 65m in summer and 60m in rainy season from the ground level which was predicted by observation of adjacent bore wells around the lease area.
b) Workings expected to be m above / reach below water table by the year 	 Ultimate mining depth is 30m below ground level. So, the present mine lease will be proposed above the water table and hence, quarrying may not affect the ground water.
c) Quantity and quality of water likely to be encountered, the pumping arrangements and places where the mine water is finally proposed to be discharged	 The ground water may not rise immediately in this type of mining. However, the rain water percolation and collection of water from the seepage will be less than 300 Lpm and it will be pumped out periodically by diesel powered centrifugal pump of 7.5 H.P. Motor. The quality of water is potable and it is not contaminated with any hazardous things.

0

0

0

•

0

•

•

0

•

•

0

•

•

•

۲

•

•

۲

•

۲

•

۰

•

•

•

•

•

•

۲

0

0

0

0

۲

0

		riefly the nature and ts likely to be generate								
	Year	Topsoil (m³)	We	athered rock (m ³)	Granite waste (m ³)					
	First			16650	12475					
	Second	1560		19380	11120					
	Third				12160					
	Fourth				10992					
	Fifth				9376					
	Total	1560		36030	56123					
	with propose	en for disposal of waste d justification		will be dumped on lease area. The Colour granite	and weathered rock the north side of the waste (up to 80%)					
3.	configuration of dumps ale for the stacki be indicated	6	P s	(56123m ³ + 36030 and dumped in the lease area avera (L86m X W51m 2 period of five years As per G.O (M (MME.1) Dep 09.05.2022. The capable of being s blocks that shall be equal to or less that as to be used as production of man	ock are 92153m³ m ³) will be removed northern side of the ge dimensions of X H 12.8m) for the s. s)No.94, Industries eartment Dated: granite waste not sold as dimensional e reduced to the size an 15cm X 10cm, so road metal or for ufactured sand (M- her useful purposes.					
		USES OF MINERAL:								
	mineral (sale	riefly the end-use of th to intermediary parties onsumption, expor)	s,	The quarried Colou used to make floors	r granite blocks are , monuments etc.					
	b) Indicate	physical and chemica	1 :	The materials prod	luced at this quarry					
	specifications	stipulated by buyers		32 52 25	which is used in counter tops and					

•

•

•

•

•

•

•

•

•

	c) Give details in case blending of : different grades of ores is being practiced or is to be practiced at the mine to meet specifications stipulated by buyers.	Countertops, monuments, morale exterior - interior wall and floor applications, fountains, pool and wall capping, stairs, window sills and other design projects. The properties of granite which are normally valued for exploitation are compressive strength, tensile strength, density, p-wave velocity, etc. For marketability, other requirements like colour, texture, granularity, size, water absorption, porosity, hardness, moisture content, etc. are also essential. No blending process is involved in quarry. Blocks approved for export are shipped from harbor to exporter's designations.
9.	OTHERS Describe briefly the following a) Site services	Infrastructure required for such mines like office, stores, canteen, first aid station, shelter latrine and bath rooms have been provided as per the 106 Metalliferous Mines Regulations, 1961 as a welfare amenity for quarry laborers. No manual mine or stack of spares, lubricant and fuels are required to be maintained at the mine site. Approach road is available from the mine road to the site.
	Regulations, 1961 & under the Mines	the provisions of Metalliferous Mines Act, 1952, whenever the workers are have a qualified Mining Mate to keep all

•

•

	The following man po	wer is p	rop	oosed for quarrying	Colour granite dram	g			
the five	e years period the sam	me manpower will be utilize for this Mining Plan sed production and to comply the provisions of the							
neriod	to achieve the propose								
20		and provident and to comply the provident of the							
DGMS	norms.								
1.	Highly Skilled	Quarry	M	anager	INo.	MAI			
		Mines	Fo	rman	1No				
			_	al Engineer	lNo				
		and the state of t	0.001113	nt cum & admin	1No.				
2.	Skilled	the second se	All Property lies	ving Operator	1No				
		11-57-2-07		ing Operator	1 Nos.				
				Operator	2 No.				
3.	Semi – skilled	Driver	_	Greaser's	1No 1 No				
4.	Unskilled	Cutter	5, (Jiedsel S	4Nos				
<u></u>	Oliskilled	and the second second	or	/ Labours	8 Nos				
		1.10000		Total =	22Nos				
MINE	RAL PROCESSING	BENEF	[C]	710225110					
/benefic size and concent	iation. This should it grade of feed mater								
tailings plant (qu propose	ain the disposal meth or waste from the pro- uantity and quality of t d to be discharged, si of tailing pond, toxic tailings, if any, with p	cessing ailings ze and : effect	:	any other process water to be drawn Some stagnation of will be used for a haul roads. There	used for quarrying o sing except drinking from public sources of rain water in the pi drilling and spraying fore, need for tailing s. But tailing contro	t p			

•

•

•

•

c) A flow sheet or schematic diagram of the processing procedure should be attached.	: Not applicable
 d) Specify quantity and type of chemicals to be used in the processing plant. 	: Not applicable
 e) Specify quantity and type of chemicals to be stored on site / plant. 	: Not applicable
f) Indicate quantity (KLD per day) of water required for mining and processing and sources of supply of water. Disposal of water and extent of recycling.	 Drinking is 0.3KLD, utilized water is 1.0KLD, Dust suppression is 1.0KLD and Green Belt is 1.0KLD. Minimum quantity of water 3.3KLD per day has to be maintained as per the Mines Rules, 1960. It is proposed to make an own borewell for providing uninterrupted supply of RO drinking water, dust suppression and Green belt development. The sewage water to a tune of 1.0KLD generated from the mine office toilet and mine labour toilet will be diverted to the septic tank followed by soak pit.
26	

			PA	<u> RT – B</u>		Solution
8	RONMENTAI	1.5			11	MINOS
11.1	Existing lan quarrying /p	d use patter itting, dumpi	n in ng,	dicating th roads, proc	n with regard to the follo e area already degraded essing plant, workshop, to e pattern is given as below	due to ownship
	Provide Statement	-	-			
	SI. No.		nd L	and shares a	Present area (Hect.	.)
	1.	Under quar		g area	Nil	
		Infrastructu	re		Nil	
	3	Roads			Nil	
	4	Unutilized			1.87.0	
	6	Waste dum Green Belt	Р		Nil	
	0	and the second se	tal	-	Nil 1.87.0	
				presently proposed below the affect the area. It is well for p RO drink Green belt	from general ground level the quarrying of Colour general ground is 30 e ground level. Hence, it we ground water depletion proposed to make an ow providing uninterrupted su ing water, dust suppress t development.	ranite is m from will not of this vn bore pply of ion and
1.3	Flora and Fai	ina	:	No other lease are botanical	to major flora found in the valuable trees are noticed a. Further, neither flo- interest nor fauna of zoo noticed in this area.	l in the ora of
1.4	Quality of	air, ambient	:	Air or dus	st expected to be generate	d from
	noise level an			drilling pr excavation	rocess, hauling roads, pla 1 etc, will be suppress wetting of land by	aces of sed by

•

•

•

•

•

•

•

•

•

•

•

•

•

	In this quarry, the machinery operations like jack hammer drilling compression and excavators will generate sound pollution. The sound level should be within the limits of 58dBA. To minimize this sound pollution within the permissible limits, the machinery will be operated at different places and time. The sound pollution can be reduced periodical maintenance of the mining equipment. However, periodical noise level monitoring will be carried out every six months around the quarry site.
11.5 Climatic conditions	 The climate of Krishnagiri district is comparatively more pleasant than that of the surrounding districts due to general dryness of atmosphere and appreciable drop in temperature in the monsoon season. The year may be divided into four season namely dry season from January to March, summer season April and May, southwest monsoon season from June to Sept. and northeast monsoon season from June to Sept. and northeast monsoon season from June to Sept. and northeast monsoon season from June to During summer season (April to May) the maximum temperature is about 37°C, and the mean daily minimum temperature of about 25°C in the plains. The day temperature increases gradually from January onwards. The lowest temperature is reached in January when the mean daily minimum is about 19°C. However, in higher areas i.e., Hosur, Thally and Krishnagiri taluks day and night temperature are lower by about 2 to 3°C.

•

•

•

•

•

•

1.6		Human Settlement: The nearest Villages are found in the buffer zone with perpendicion as per 2011 census.								
	S. No	Village		Direction	Distance in Km	Population				
	1	Bagimanur		NW	0.52km	1653				
	2	Kappalvadi		NE	2.5km	1880				
	3	Thogarapalli		S	2.9km	4179				
	4	Jagadevipalayam		W	3.23km	6747				
1.7	Public buildings, places of : worship and monuments			places of spec	ure like reside ial interest like etc., are found	archeological				
1.8	Attach plans showing the locations of sampling stations			quality Ambie are periodical months once) guidance of M	Ambient air of ent noise level ly tested for ev around 5km rad MoEF and EIA covering DGM	and vibration very season (6 dius as per the A Notification				
1.9	fall unde & C	area (partly or fully) under notified area r Water (Prevention ontrol of Pollution), 1974			area not fall t ater (Preventior t, 1974					
Mining	an Ei g and l pto con Land pitting impac	nvironmental Impact beneficiation on envir aceptual plan period for area indicating the a g, dumping, roads, wor Due to quarrying and t in the form i.e. chan t of the land use patter	onn ar '/ area ksh ex ge	nent on the fo I' category min likely to be op, processing ploitation of t in the ground	<i>llowing over t</i> nes): <i>degraded due</i> <i>plant, townshi</i> he Colour Gra profile, pits, a	<i>to quarrying /</i> <i>to quarrying /</i> <i>ip etc:</i> unite, there will nd dumps. The				

•

•

•

•

	SI. No.		Lan	d Use	Area in use during the quarrying period (nect)				
	1.	Under Qua	arryin	g Area	1.04.00				
	2	Infrastruct	ure		0.02.00				
	3	Roads			0.04.00				
	4	Waste dun			0.43.86				
	5	Rock		psoil+ Weathered	0.30.00				
	6	Unutilized	_		0.03.14				
			To	tal =	1.87.0				
ii).	Air Quality	/	:	drilling process excavation etc.	pected to be generated from , hauling roads, places of , will be suppressed by g of land by water spraying.				
ii).	Water Qua	lity		tested to NAB	from the open/bore wells was L approved lab to assess , colour, Specific gravity, etc.				
v).	Noise Leve	els	a	by drilling and explosives, and minimum. How	our granite will be carried out blasting by using low power hence, noise will be very ever, periodical noise level be carried out every six months v site.				
v).	Vibration I (due to blas	AND CONTRACTORY CONTRACTORY		wire saw cutting applicant. Now a sheet rock is affe which largely rec granite mining. called as " Rock I are also used f effects of blast diamond wire cut the recovery. Sin splitting from th diamond wire-sa drilling or blastin	dly quarry operation, Diamond g method is adopted by the days, the splitting within the cted by diamond wire-sawing, duces the use of explosives in Besides, chemical powder breaking Powder " [Ca(OH) ²] or splitting. Many adverse ing are avoided and hence ting will substantially increase ce primary cutting comprising he sheet rock is affected by wing there will not be any og involved. Hence, there will ffects and vibration due to this				

•

•

•

•

•

•

•

•

•

•

•

39 | ₽ a g ∈

			type of mining operation. The maximum peak particles velocity will be recoded using mini seismograph devises as per the guidance of MoEF and EIA Notification 2006 and algorithm covering DGMS norms.
vi).	Water Regime		No major river or any other water bodies are found around 50m radius.
vii).	Socio-Economics		 To provide Employment opportunities of the nearby villagers. For the cultural development of the nearby villagers.
viii).	Historical monuments etc.	10	There are no historical monuments, etc found around 10km radius.

•

•

c) Attach an Environmental Management Plan (supported by appropriate plans and sections) defining the time bound action proposed to be taken with sequence & timing in the following areas (or diagrams should be used) :

i).	Temporary storage and utilization of topsoil	•	The topsoil is 1560m³ will be removed and stacked for earth bund in the lease hold area to prevent inherent entry of cattle's and human as per rules 106, Metalliferous Mines Regulations, 1961.
ii).	Year wise proposal for reclamation of land affected by abandoned quarries and other mining activities during first five years (and upto conceptual plan period for 'A' category mines) clarifying the extent of back filling and re- contouring and / or alternative use of unfilled / partially filled excavations / road sides / slopes and mine. In case abandoned quarries/ pits are proposed to be used as		The ultimate mining is proposed to an up to depth of 45m from surface level (R.L.474-429m) has been envisaged as workable depth for safe & economic mining during the lease period. The mined-out area will be fenced on top of open cast working with S1 fencing. No immediate proposals for closure of pit as the Colour granite persist still at deeper

	reservoir, their size, water holding capacity and proposal for utilization of such water be given.		level					
iii).	<i>conceptus</i> <i>plants w</i> <i>hectares.</i> 7.5m greenbelt	al plan period ith name of	<i>for 'A' c</i> species to school an ative spec	<i>ategory i</i> <i>be affo</i> d nearest ties of N	nines) ind rested und panchayat eem, Pung	<i>icating th</i> <i>der differ</i> road to b gan and o	e number of ent areas in e utilized for	
	Year	Place	Area in Sq.m	No.of Plants	Rate of survival 80% 80%	Rate	Amount in Rs	
	First	Lease Boundary Approach road and Nearby Village Pond	3000	330 500		@100 Rs Per sapling	33,000/-	
	Third	Village Road Schools		300	80%	Total	30,000/- 1,13,000/-	
iv).	dumps alo managem first five	ion and vegeta ong with waste ent Year wise e years (and al plan period mines).	dump for the upto	and w (56123n and dum lease ard X W51n five yea removed lease ho of cattle Metallife Colour	eathered n ³ + 36030 nped in th ea average n X H 12 rs. The top I and stacked Id area to s's and hun- erous Mine	rock ar Om ³) will e northern dimensio .8m) for to soil is 15 ed for eart prevent in man as po s Regulat ay be un	(up to 80%) e 92153m ³ be removed a side of the ms of (L86m the period of 60m ³ will be h bund in the aherent entry er rules 106, ions, 1961. If sold will be	
v).	Measures sedimenta courses.	to control ero tion of	osion / : water		erosion g activity.	takes pl	ace in this	
		t and dispos		Test Transfer				

•

	water from mine.		require any treatment before Asc harging into the natural courses.
vii).	Measures for minimizing adverse effects on water regime.	1	There is no water to be pumped out will be very pure and portable and therefore will will not affect any water regime surrounding the quarry.
viii).	Protective measures for ground vibrations / air blast caused by blasting,	:	It is a small B2 category opencast, semi mechanized mining and no heavy machinery will be used. The only smooth blasting is proposed, therefore no change for ground vibration or noise from the quarry.
ix).	Measures for protecting historical monuments and for rehabilitation of human settlements likely to be disturbed due to mining activity.	•	No historical monuments and for rehabilitation of human settlements doesn't to be disturbed during mining activity.
x).	Socioeconomic benefits arising out of mining.	-	The nearest villages are will get employment benefits.

d). Monitoring schedules for different environmental components after the commencement of mining and other related activities. (for 'A' category mines only)

Not applicable. It is B2 category quarry

12.0 PROGRESSIVE MINE CLOSURE PLAN:

.

•

•

12.1	Steps proposed for phased restoration, reclamation of already mined out area.		The present mining is proposed depth is 30m. Which is 15m above ground level (R.L.474-459m) and 15m (R.L.459m- 444m) below ground level. The mined- out area will be fenced on top of opencast working with S1 fencing to arrest the entry of cattle's and public in to the quarry site.
12.2	Measures to be under taken on mine closure as per Act & Rules	*	Measures will be taken as per the Acts and Rules. The quarried pit will be

			fenced by Barbed wire fencing Green belt development at the rate of 110 prees will be proposed. No immediate proposals for closure of pit as the Colour granite persist still at deeper level.
12.3	Mitigation measures to be undertaken for safety and restoration/ reclamation of the already mined out area	102	The quarry lease is a fresh mining lease for 20 years lease period.
12.4	Mine closure activity		The mined-out area will be fenced on top of opencast working with S1 fencing. Low lying areas with water logging will be used for rain water storage. No immediate proposals for closure of pit as the Colour granite persist still at deeper level.
12.5	Safety and security	2	Safety measures implement to the prevent access to surface opening excavations will be taken as Metalliferous Mines Regulations, 1961, it is a small open cast mining method adopted. Safety provisions like helmet, goggles, safety shoes, Dust mask, Ear muffs etc have to be provided as per the circulars and amendments made for Mine labours under the guidance of DGMS being a mechanized operation.
12.6	Disaster management and Risk Assessment	*	Open cast mining method is adopted in this quarry. If the benches are made with proposed height and width no risk will be there. Even then if any minor or major accident happens the quarry staffs having First aid facilities with first aid box with all necessary medicine and stretches etc., to give first aid treatment at the site and

•

•

•

•

•

•

•

•

•

			will arrange immediately the vehicle to reach nearest hospital, if any disaster happens the applicant is capable to meet such eventualities. At the time of any accident during mining activity, proposal of first aid facility at quarry and one vehicle always ready at quarry site.
12.7	Care and maintenance during temporary discontinuance	99A	During temporary discontinuance the working place will be fenced completely and a board of discontinuance will be changed on the main entrance of the working place. One watch man will be kept on the quarry area for security purposes also look after the survival of the plants.
12.8	Economic repercussions of closure of quarry and man power entrenchments	*	During the five years mining period the employment potential will be generated, general financial status and socio- economic conditions of approx. 22 labours will be improved. During the next five-year compensations will be given as per rules.

•

•

•

12.9 Proposed Financial Estimate / Budget for (EMP) Environment Management:

A	Fixed Asset Cost: 1. Land Cost	3	Rs. 2,30,00,000/-				
	2. Labour Shed		Rs. 2,50,000/-				
	3. Sanitary Facility	1	Rs. 2,00,000/-				
	4. Fencing	:	Rs. 2,70,000/-				
	5. Other expenses (Security guard, bin, etc)	1	Rs. 5,00,000/-				
	Total	4	Rs. 2,42,20,000/-				
В	B. Machinery cost		Rs. 25,00,000/- (Hire Basis)				
C	Total Expenditure of EMP cost (for five years)						
	1. Drinking Water Facility	1	Rs. 2,00,000/-				
	2. Sanitary facility & Maintenance		Rs. 1,50,000/-				
	3. Permanent water sprinkler	:	Rs. 3,00,000/-				

44 | Page

	4. Afforestation and maintenance	12	Rs. 1,50,000/-	Of GEO
	5. Safety Kits	1	Rs. 2,00,000/-	199
	6. Provision of tyre washing facility	1	Rs. 1,00,000/-	
	7. Blasting materials with blast mat cost		Rs. 2,50,000/-	
	8. Environment monitoring	1	Rs. 20,00,000/-	1/5
	Total	4	Rs. 33,50,000/-	500 02.*?
Е	Total Project Cost (A+B+C)	1	Rs. 3,00,70,000/-	<u> </u>

13.0 FINANCIAL ASSURANCE:

Not applicable, it is a small B2 Colour granite quarry.

14.0 CERTIFICATES:

0

0

0

0

0

۲

۲

۲

0

٢

0

0

0

0

0

۲

All required certificates are enclosed.

15.0 PLAN AND SECTIONS, ETC:

Plan and Sections are submitted along with mining plan.

16.0 ANY OTHER DETAILS INTEND TO FURNISH BY THE APPLICANT

- Care and precautionary measures will be taken for the safety of workers as per Rules and Acts.
- (ii) The applicant will endeavor every attempt to quarry the Colour granite economically without any wastage and to improve the environment and ecology.
- (iii) The Mining Plan with progressive quarry closure plan is prepared by incorporating the conditions stipulated in the precise area communication issued by Principal Secretary of Tamil Nadu, vide letter Rc.No. 901/MME.2/2021-1, Dated 26.02.2021,
 - (iv) Total proposed production of colour granite is 70154m³. Of which colour granite is 14031m³ in recovery of 20% and rejects of granites is 56123m³ of 80% upto a depth of 30m which is 15m (R.L.474-459m) above ground level and 15m below ground level (R.L.459-444m) (Refer Plate No's.V & VA) for the first 5 years plan period. Average production will be 2806m³ of colour granite per year.

۲

۲

۲

0

۲

۲

۲

0

0

0

۲

•

۲

0

۲

0

۲

۲

۲

۲

0

۲

0

0

۲

0

۲

۲

CSR (Corporate Social responsibility) shall provide by the applicant @ 50% of average net profit of the company for the last three financial years to the nearby village on the Ministry has notified the amendments in section 135 of the Act as well lifthe CSR Rules on 22nd January 2021 as circular no. CSR-05/01/2021-CSR-MCA dated 25th August 2021.

Place: Dharmapuri, TN

Date:

FR OF

Signature of the Recognized Qualified Person Dr.S.KARUPFANNAN, M.Sc., Ph.D., ROP/MAS/263/2014/A **GEO** TECHNICAL MINING SOLUTIONS 1/213-B, Ground Floor, Natesan Complex Collectorate Post Office, Oddapatti, Dharmapuri - 636705, Tamil Nadu, India.

This Mining Plan is Approved Subject to the Conditions/Stipulation Indicated in the Mining Plan Approval Letter No./ 6943/MM4/20 Dated 12 105/23.

COMM

GEOLOGY AND MINING. GUINDY, CHENNAI-600 032.

2	ANNEXURE -
	С выВірвл Сі энда 2020
	கிருஷ்ணகிரி மாவட்ட அரசிதற் கிருஷ்ணகிரி மாவட்ட அரசிதற் கிருஷ்ணகிரி, அக்டோபர் 9, 2020 [எண் 35
	[சார்வரி, புரட்டாசி 23 – திருவள்ளுவர் ஆண்டு 2051] மாவட்ட ஆட்சியர் அறிவிக்கைக ந.க. என். 90/2017/(கனிமம்), நாள்: 09.10.2020/ [கிருஷ்ணகிரி மாவட்டத்தில் அரசு புறம்போக்கு நிலங்களில் உள்ள குவாரிகளிலிருந்து கருப்பு / பல வண்ண கிரானைட் கற்கள் வெட்டி எடுத்துக் கொள்ள 1959ம் ஆண்டு தமிழ்நாடு சிறுகனிம சலுகை விதி 8(A)-ன்படி குவாரி குத்தகை உரிமம் வழங்குதல் குறித்த விண்ணப்பங்கள் வரவேற்பதற்கான அறிவிக்கை].
	டென்டர் விண்ணப்பங்கள் பெற கடைசி நாள் / நோம் : 31/10/2020, பற்பகல் - 4.00 யலைச் பலர பொது ஏலம் நடத்துதல் மற்றும் டெண்டர் விண்ணப்பங்களை பிரித்து பரிசீலிக்கும் நாள் 1. கிருஷ்ணகிரி மாலட்டத்தில் அரசு பறம்போக்கு நிலத்தில் அமைந்துள்ள கிராணைட் குவாரிகளிலிருந்து கிரானைட் கற்கள் வெட்டி எடுக்க தமிழ்நாடு சிறு கனிம் சலுகை விதிகள் 1959ல் அரசாணை எண்:103 தொழிற்(எம்.எம்.சி.1) துறை நாள்:13.07.1996 மற்றும் தமிழ்தாடு அரசிதழ் சிறப்பு வெளியீடு எண்:337 நாள்:13.07.1996-ன் பாகம் III(1)-Aல் சேர்க்கப்பட்டு பின்பு திருத்தங்கள் செய்யப்பட்ட விதி 8(அ):ன்படி டெண்டருடன் இணைந்த பொது ஏல முறையில் குவாரி குத்தகை வழங்குதல் தொடர்பாக மூடிமுத்திரையிடப்பட்ட டெண்டர் விண்ணப்பங்கள் தமிழக அரசு சார்பாக கிருஷ்ணகிரி மாவட்ட ஆட்சியரால் கிருஷ்ணகிரி மாவட்ட ஆட்சியர் அலுவலகத்தில் தரைதள அறை எண்:30ல் உள்ள புவியியல் மற்றும் கரங்கத் துறை உதவி இயக்குநர் அலுவலக கடிகாரத்தில் உள்ள நேரப்படி 31.10.2020 அன்று மாலை 4.00 மணி வரை தனி நபர்கள் (Individuals) / நிறுவனங்கள் (Companies) / பங்குதாரர் நிறுவனம் (Partnership firm) ஆகியோரிடமிருந்து வாற்றுகள் குன்து வ
	2. இந்த அறிவிக்கையின்படி விண்ணப்பிக்கப்படும் ஒப்பந்தப்புள்ளி (டெண்டர்) விண்ணப்பம் 1959 ஆம் ஆண்டு தமிழநாரு சிறுகளிமச் சலுகை விதிகளின் பின்இணைப்பு VI-அ-ல் குறிப்பிடப்பட்டுள்ள படிலத்தில் இருக்க வேண்டும். மாதிரி விண்ணப்பப்படிவம் இந்த மாவட்ட அரசிதழ் சிறப்பு வெளியீட்டின் இணைப்பில் பிரசுரிக்கப்பட்டுள்ளது. இணைப்பில் பிரசுரிக்கப்பட்டுள்ள படிவம் VI-அ-ன்படி பூர்த்தி செய்து அனுப்பப்படாத விண்ணப்பங்கள் மற்றும் குறிப்பிடப்பட்டுள்ள சட்டப்பூர்வமான இணைப்புகளுடன் சமர்ப்பிக்கப்படாத ஒப்பந்தப்புள்ளி (டெண்டர்) விண்ணப்பங்கள் ஏற்றுக் தொண்டி மூல் நாகு
	கொள்ள பட்டமாட்டாது. 3. ஒப்பந்தப்புள்ளி விண்ணப்பம் அனுப்புவதற்கு முன்/ஏலத்தில் கலந்து கொள்வதற்கு முன் இம்மாவட்ட அரசிதழ் அறிவிக்கையுடன் இணைக்கப்பட்டுள்ள பட்டியலில் கண்ட சம்மந்தப்பட்ட குவாரியை விண்ணப்பதாரர்கள் நேரில் கனிமத்தின் தரம் மற்றும் இருப்பு ஆகியவற்றை தனது சொந்த செலவிலேயே பார்வையிட்டு கொள்ள வேண்டும். டெண்டர்/பொது ஏலம் முடிவில் கிரானைட் குவாரி குத்தகை உரிமம் ஒதுக்கீடு செய்யப்படின் விண்ணப்பதாரர்கள் தேவையான அணுகு சாலை வசதிகளுடன் கூடிய கட்டமைப்பு வசதிகள் மற்றும் பிற வசதிகளை தங்களது சொந்த செலவில் ஏற்படுத்திக் கொள்ள வேண்டும்.
D	138C/10 (B) 9.Gev.35-1. [1]
D	
	273
5	4

E

0

0

0

0

0

0

0

0.0000

0

0

0

0

0

4.

(அ) ஒவ்வொரு குவாரிக்கும் இந்த அரசிதழின் பிற்சேர்க்கையில் பிரசுரிக்கப்பட்டுள்ள இணைப்பு VI- மீதி காணும் மாதிரி விண்ணப்படிவத்தின்படி அரசிதழில் / தினசரி நாளிதழில் வெளியிடப்பட்ட விளம்பரத்தின்படி குவாரிபட்டியலில் கண்டுள்ள இனங்களுக்கு தனித்தனி விண்ணப்பங்களில் கிருஷ்ணகிரி மாவட்ட ஆட்சியருக்கு முகவரியிட்டு விண்ணப்பிக்க வேண்டும். அறிவிப்பு செய்யப்பட்டுள்ள அரசிதழில் கண்டுள்ள நிபந்தனைகள் பின்பா பாத்தி செய்யப்பட்ட ஒப்பந்தப்புள்ளி (டெண்டர்) விண்ணப்பங்களை அனைத்து இணைப்புகளுடன் கவரில் கைத்து மூன் முத்திரையிட்டு மாவட்ட ஆட்சித் தலைவர் கிருஷ்ணகிரி என்ற விலாசமிட்டு நேரிவோ அல்லது ஒப்பகை பெறத்தக்க பதிவஞ்சல் மூலமாகவோ மாவட்ட ஆட்சித் தலைவர் கிருஷ்ணகிரி என்ற விலாசமிட்டு நேரிவோ அல்லது ஒப்பகை பெறத்தக்க பதிவஞ்சல் மூலமாகவோ மாவட்ட ஆட்சியர் அலுவலக வளாக தரைதளத்தில் அறை எண்.30-ல் உள்ள புவியியல் மற்றும் சுரங்கத்துறை, உதவி இயக்குநர் அலுவலகத்தில் 2020ம் ஆண்டு அக்டோபர் திங்கள் 31-ம் நாள் மாலை 4.00 மணிக்குள் கிடைக்கும்படி அனுப்பப்பட வேண்டும். "டெண்டர் விண்ணப்பும் அடங்கிய கவரின் மீது விண்ணப்பிக்கும் குவாரியின் விவரம் மற்றும் அட்டவணையில் குறிப்பிட்டுள்ள குவாரியின் வரிசை எண் போன்றவற்றை தவறாமல் குறிப்பிட வேண்டும்". விண்ணப்பதாரரின் பெயர் மற்றும் முகவரி விவரங்களை விண்ணப்ப் படிவம் அடங்கிய உறையின் மீது தெளிவாக குறிப்பிடப்பட வேண்டும்.

NER OF G

(ஆ) ஒப்பந்தப்புள்ளி (டெண்டர்) விண்ணப்பத்துடன் கீழ்கண்டவற்றை இணைத்து அனுப்ப வேண்டும்.

- (i) திருப்ப வழங்க இயலாத விண்ணப்பக் கட்டணமாக ரூ.5000/- (ரூபாய் ஐந்தாமிரம் மட்டும்)-க்கான கிருஷ்ணகிரி மாவட்ட அரசு கருவூலத்தில் செலுத்தியதற்கான கருவூல செலுத்து சீட்டு இணைக்கப்பட வேண்டும். (விண்ணப்ப கட்டணமானது ஏதேனும் ஒரு தேசிய மயமாக்கப்பட்ட வங்கி / கூட்டுறவு வங்கி கிளையில் மாவட்ட ஆட்சியர் கிருஷ்ணகிரி என்ற பதவியின் பெயரில் கேட்பு வரைவோலையாகவோ (டிமாண்ட் டிராப்ட்) பெற்றும் விண்ணப்பத்துடன் இணைக்கலாம்.
- (ii) பிணை வைப்புத்தொகை (Earnest money deposit) ரூ.25,00,000/- (ரூபாய் இருபத்தைந்து இலட்சம் மட்டும்)-க்கான கேட்பு வரைவோலை மாவட்ட ஆட்சியர் கிருஷ்ணகிரி மாவட்டம் அவர்களின் பதவியின் பெயரில் பெற்று இணைக்கப்பட வேண்டும்.
- (iii) மாநிலத்தில் உள்ள மாவட்ட வாரியாக கனிம வாரியாக விண்ணப்பதாரர் / ஏலதாரர் நேரடியாகவோ அல்லது பங்குதாரராகவோ தொடர்புள்ள குவாரிகள் பற்றிய கீழ்கண்ட விவரங்களை ஆணை உறுதி வாக்குமூலம் (அபிடவிட்) மூலம் தெரிவிக்க வேண்டும்.
 - (1) அனுபவத்திலிருக்கும் குவாரி குத்தகை அனுமதி பற்றி விவரம்
 - (2) ஏற்கனவே விண்ணப்பித்து இதுவரை அனுமதி வழங்கப்படாத குவாரி குத்தகை அனுமதி பற்றிய விவரம்
 - (3) தற்போது உடனிகழ்வாக விண்ணப்பிக்கும் குவாரி குத்தகை அனுமதி விவரம்.
- (iv) விண்ணப்பதாரருக்கு கனிம குத்தகையுள்ள பகுதியின் மாவட்ட ஆட்சியரிடமிருந்து செல்லத்தக்க சுரங்கவரி நிலுவை இல்லா சான்றிதழ் கனிம சட்ட விதிமுறைகளில் குறிப்பிடப்பட்டுள்ள இணைப்பு VIII-ல் உள்ள படிவத்தில் ராயல்டி, சீனியரேஜ் கட்டணம், குத்தகை தொகை, முடக்கு வரி, மேற்பரப்பு வாடகை, பரப்பு வரி, அபராத தொகை அல்லது விதிமுறைகளின்படி இதர நிலுவைகள் ஆகியவை ஏதுமில்லை என்பதற்கான சான்று இணைக்கப்படவும் அல்லது குவாரி/சுரங்க உரிமம் ஏதும் தமிழ்நாடு மாநிலத்தில் இல்லை எனில் ஆணை உறுதி ஆவணமும் இணைக்கப்பட வேண்டும்.
- (v) வருமானவரி தொடர்பான கீழ்க்கண்ட விவரங்களுடன் ஆணையறுதி வாக்குமூலத்தில் இணைக்கப்படவேண்டும்.
 - (1) நாளது வரை வருமான வரி கணக்கு தாக்கல் செய்யப்பட்ட விவரம்
 - (2) விதிக்கப்பட்ட வருமானவரி செலுத்தப்பட்டதற்கான சான்று
 - (3) வருமானவரிச் சட்டம் 1961 அல்லது மத்திய அரசால் அறிவுறுத்தப்பட்டவாறு சுய கணக்கீட்டின்படி வருமான வரி செலுத்தப்பட்ட விவரம்.
- இ) இவ்வாறு விண்ணப்பிக்கப்படும் விண்ணப்பத்தில் குத்தகை உரிமம் பெறுவதற்கு விண்ணப்பதாரரால் செலுத்தப்படவுள்ள அதிக பட்ச குவாரி குத்தகை தொகையினை குறிப்பிட்டிருக்க வேண்டும்.

(ஈ) அனைத்து விண்ணப்பங்களும் அரசிதழ் / விளம்பரத்தில் குறிப்பிடப்பட்டுள்ள முகவரிக்கு குறிப்பட்ட நாள் மற்றும் நேரத்திற்குள் வந்தடைய வேண்டும்.

۲

۲

۲

1

00000

0

۲

۲

۲

٢

۲

۲

(ஆ)

- பற்றும் நேரத்தும்குள் வந்தாகம் பேர்டியாக அனுப்பப்படின் 1959ம் ஆண்டு தமிழ்நாடு சிறுகளிம் சலுகை இது 5. (அ) டெண்டர் விண்ணப்பங்கள் நேரடியாக அனுப்பப்படின் 1959ம் ஆண்டு தமிழ்நாடு சிறுகளிம் சலுகை இத , i z gG-IX-ல் கண்டுள்ள படிவத்தில் ஒப்புகை சீட்டு வழங்கப்படும். டெண்டர் விண்ணப்பம் பதிவஞ்சல் மூலம் அனுப்பப்படின் பெறப்பட்ட நாளிலிருந்து மூன்று தினங்களுக்குள் மேற்படி படிவத்தில் ஒப்புகை சீட்டு பதிவஞ்சலில் (ஒப்புகை அட்டையுடன்) அனுப்பிவைக்கப்படும். அஞ்சல் போக்குவரத்தில் ஏற்படும் தாமதம் / தவறும் விண்ணப்பங்களுக்கு / தகவலகளுக்கு மாவட்ட ஆட்சியர் எவ்வகையிலும் பொறுப்பு அல்ல.
 - (ஆ) செய்தித்தாள் மூலமாகவோ, மாவட்ட அரசிதழ் மூலமாகவோ, அறிவிப்பு செய்யப்படாத குவாரிகளுக்கு ஏதாவது ஒப்பந்தப்புள்ளி விண்ணப்பங்கள் கிடைக்கப் பெற்றால் அவையாவும் முதிர்ச்சி அடையாத விண்ணப்பமாக கருதப்பட்டு மாவட்ட ஆட்சியரால் உடனடியாக நிராகரிக்கப்படும். குறித்த காலக்கெடுவிற்குள் வந்து சேராத விண்ணப்பங்கள் காலவரையறை கடந்த விண்ணப்பமாக கருதப்பட்டு அவையாவும் மாவட்ட ஆட்சியரால் நிராகரிக்கப்படும். மேற்கூறப்பட்ட நிபந்தனைகளை பூர்த்தி செய்யாத ஏல / டெண்டர் விண்ணப்பங்கள் நிராகரிக்கப்படும். ஏலம் / டெண்டரில் கலந்து கொள்ளவும் அனுமதிக்கப்படமாட்டார்கள். அவ்வாறு நிராகரிக்கப்படும் விண்ணப்பங்களுடன் வங்கி வரைவோலைகள் இருப்பின் பெறப்பட்ட ஏழு நாட்களுக்குள் விண்ணப்பம் மட்டும் நிறுத்திவைக்கப்பட்டு வங்கி வரைவோலை பதிலஞ்சல் மூலம் விண்ணப்பதாரருக்கு திரும்ப அனுப்பி வைக்கப்படும்.

பொது ஏலம் மற்றும் டெண்டர் நடைமுறைகள்

- (அ) 1. குவாரி குத்தகை பெறுவது தொடர்பாக அறிவிப்பு / விளம்பரம் செய்யப்பட்டு டெண்டர் விண்ணப்பங்கள் கோரப்பட்ட இனங்களுக்கு வரப்பெற்ற டெண்டர் விண்ணப்பங்கள் திறக்கப்படும் முன் நடத்தப்படும் பொது ஏலத்தில் டேண்டர் விண்ணப்பதாரர்கள் மற்றும் பிணை வைப்பத்தொகை (Earnest money deposit) ரூ.25,00,000/-(ரூபாய் இருபத்தைந்து இலட்சம் மட்டும்) கேட்பு வரைவோலை மூலம் செலுத்தும் பொது ஏல விண்ணப்பதாரர்கள் விண்ணப்ப கட்டணம் மற்றும் குறிப்பிடப்பட்டுள்ள இணைப்புகளுடன் கூடிய விண்ணப்பம் சமர்ப்பித்தலுக்குட்பட்டு பொது ஏலத்தில் கலந்து கொள்ள அனுமதிக்கப்படுவர். அவ்வாறு ஏற்கனவே பிணைவைப்புத் தொகை செலுத்தி டெண்டர் மனு சமர்ப்பித்த விண்ணப்பதாரர்கள் பொது ஏலத்தில் கலந்து கொள்ள தனியே தொகை செலுத்த தேவையில்லை.
 - 2. ஏற்கனவே டெண்டர் விண்ணப்பம் கொடுத்தவர்கள் ஏலத்தில் கலந்துகொள்ள முடியாவிடில் அவருக்குப்பதிலாக அவரால் நியமிக்கப்பட்ட நியமனதாரர் ஒரு நபர் மட்டுமே நோட்டரிபப்ளிக் முன்பு விண்ணப்பதாரர் மற்றும் நியமிக்கப்பட்ட நபர் னக்யெழுத்துக்கள் சான்றுபெறப்பட்ட உறுதிமொழி ஆவணம் (அபிடவிட்) தாக்கல் செய்வதின் பேரில் ஏலத்தில் கலந்து கொள்ள அனுமதிக்கப்படுவார்கள்.
 - (i) மாவட்ட ஆட்சியர் அல்லது அவரால் அங்கீகாரம் வழங்கப்பட்டுள்ள அலுவலரால் மாவட்ட ஆட்சியர் அலுவலகத்தில் விண்ணப்பதாரர்கள் மற்றும் ஏலம் கோர வந்திருக்கும் நபர்களின் முன்னிலையில் ஒப்பந்தப்புள்ளி (டெண்டர்) விண்ணப்பங்கள் திறக்கப்படுவதற்கு முன்னர் குவாரிப் பட்டியலில் கண்டுள்ள வரிசைப்படி பொது ஏலம் நடத்தப்படும். பொது ஏலம் முடிவடைந்த பின்னர் மாவட்ட ஆட்சியர் அல்லது அவரால் அங்கீகாரம் வழங்கப்பட்டுள்ள அலுவலரால் வரப்பெற்ற அனைத்து டெண்டர் விண்ணப்பங்களும் பிரித்து ஆய்வு செய்யப்படும்
 - (ii) மூடி முத்திரையிட்டு வரப்பெற்ற டெண்டர் விண்ணப்பங்கள் ஆனூராகவுள்ள டெண்டர் விண்ணப்பதாரர்கள் அவரால் நியமனம் செய்யப்பட்ட நியமனதாரர் முன்னிலையில் பிரிக்கப்படும். டெண்டர் திறப்பு நாள் மற்றும் குறிப்பிட்ட நேரத்தில் டெண்டர் விண்ணப்பதாரர் அல்லது நியமனதாரர் இல்லரதிருக்கும் பட்சத்தில் அது டெண்டர் / பொது ஏல நடவடிக்கைகளை எவ்வகையிலும் கட்டுப்படுத்தாது.
 - (iii) டெண்டர் / பொது ஏலத்தில் மூன்றுக்கும் குறைவான டெண்டர் / பொது ஏலம் விண்ணப்பம் பெறப்படின் டெண்டர் / பொது ஏலம் நடவடிக்கைகள் ரத்து செய்யப்பட்டு ஒரு மாத காலத்திற்குள் மறு டெண்டர் நடத்த பரிந்துரை செய்யப்படும்.
 - (iv) குறிப்பிட்ட இனத்திற்கு பெறப்பட்ட டெண்டர் விண்ணப்பங்களின் எண்ணிக்கை விண்ணப்பதாரரின் பெயர் மற்றும் விண்ணப்பதாரால் குறிப்பிடப்பட்டுள்ள டெண்டர் தொகை விவரம் அங்கீகாரம் வழங்கப்பட்ட அலுவலரால் அறிவிக்கை செய்யப்படும் டெண்டர் நடவடிக்கைகள் முடிவு செய்யப்படும் முன் உயர்ந்தபட்ச ஏல தொகை மற்றும் டெண்டர் விண்ணப்பத்தில் குறிப்பிடப்பட்டுள்ள டெண்டர் தொகை, உயர்ந்த பட்ச தொகை குறிப்பிட்ட டெண்டர் / ஏலதாரர் விவரங்களும் அங்கீகாரம் வழங்கப்பட்ட அலுவலரால் அறிவிக்கை செய்யப்படும்.

275

i

SSION

(v) ஏலத்தில் கோரப்பட்ட உயர்ந்தபட்ச தொகையானது ஒப்பந்தப்புள்ளி (டெண்டர்) விண்ணப்பத்தில் குறிப்பிடப்பட்டுள்ள குத்தகை (டெண்டர்) தொகையை விடகுறைவாக இருந்து ஒப்பந்தப்புள்ளி (இப்பைர் விண்ணப்பங்கள் மூலமாக கோரப்படும் குத்தகை தொகைகள் இரண்டு அல்லது அதற்கும் விண்ணப்பதாரர்களால் ஒரே மாதிரியாக குறிப்பிடப்பட்டிருந்தால் மாவட்ட ஆட்சியர் அல்லது அவரால் அங்கீகாரம் அளிக்கப்பெற்ற அலுவலர் சம்பந்தப்பட்ட விண்ணப்பதாரர்களை மட்டும் அழைத்து சம்பந்தப்பட்ட குவாரிக்கு மட்டும் மறுகேட்பு மூலம் உயர் குத்தகை தொகை பெற நடவடிக்கை எடுக்கப்படும்.

4

GEOLOG

à

۲

0

0

۲

0

0

0

0

0

0

0

0

0

0

0

0

0

0-0

0

0

0

0 0 - 0 - 0 - 0 - 0 - 0 - 0 - 0

8)

(vi) அரசிதழில் குறிப்பிடப்பட்டுள்ள குவாரிகளுக்கு அதிக பட்ச டெண்டர் / ஏலத் தொகை உறுதி செய்து அறிவிக்கை செய்யபட்ட பின்னர் மீதமுள்ள டெண்டர் / ஏலதாரர்களிடமிருந்து பெறப்பட்ட பிணை வைப்புத் தொகை வருகைபுரிந்துள்ளவர்களிடம் உரிய ஒப்புகை சான்று பெற்று திரும்ப வழங்கப்படும் அல்லது ஒப்பந்தப்புள்ளி திறக்கும் சமயத்தில் ஆஜரில் இல்லாத நபருக்கு பதிவஞ்சல் மூலம் வங்கி வரைவோலைகள் தனியே அனுப்பி வைக்கப்படும். உயர்ந்தபட்ச டெண்டர் / ஏலத் தொகை குறிப்பிட்ட விண்ணப்பதாரருக்கு குவாரி குத்தகை உரிமம் வழங்கப்படின் அவரால் செலுத்தப்பட்ட பிணைவைப்புத் தொகை குத்தகை தொகையில் ஈடுசெய்து கொள்ளப்படும்.

7) குவாரி குத்தகை தொடர்பான ஒப்பந்தபுள்ளி / ஏல நடவடிக்கைகள் முடிவுற்ற பின்னர் பெறப்பட்ட அனைத்து விண்ணப்பங்களும் மாவட்ட ஆட்சியரால் புவியியல் மற்றும் கரங்கத் துறை இயக்குநர், சென்னை மூலமாக அரசுக்கு அனுப்பி வைக்கப்படும். மாவட்ட ஆட்சியரால் அனுப்பப்படும் முன்மொழிவுகள் பெறப்பட்டவுடன் இயக்குநர், புவியியல் மற்றும் சுரங்கத் துறை, சென்னை அவர்களது பரிந்துரைகளுடன் அரசுக்கு அனுப்பி வைக்கப்படும்.

- (அ) (i) குவாரி குத்தகை உரிமம் வழங்குவது தொடர்பாக புவியியல் மற்றும் சுரங்கத்துறை இயக்குநரிடமிருந்து பரிந்துரைகள் பெறப்பட்டவுடன் மாநில அரசால் அதிகபட்ச ஏல கேட்புத்தொகை அல்லது உயர்ந்த பட்ச ஒப்பந்தத் தொகை குறிப்பிட்ட விண்ணப்பதாரருக்கு குவாரி குத்தகை வழங்கப்படுவது தொடர்பான அறிவிப்பரணை அல்லது தகுதியான பரப்பு குறித்த அறிவிப்பு அனுப்பிவைக்கப்படும்.
 - (ii) அரசிடமிருந்து குவாரி குத்தகை வழங்குவது தொடர்பான தகுதியான பரப்பு என்பதற்கான உறுதியாணை கிடைக்கப்பெற்ற ஒரு மாத காலத்திற்குள் மீதமுள்ள குத்தகை தொகையினை மாவட்ட கருவூலத்தில் செலுத்தியதற்கான அசல் சலானை சமர்ப்பிக்க வேண்டும். 1999-ம் ஆணிடு கிரானைட் பாதுகாப்பு மற்றும் மேம்படுத்துதல் லிதி 12-ல் குறிப்பிட்டுள்ளவாறு அங்கீகரிக்கப்பட்ட கரங்க திட்டம் மூன்று மாத காலத்திற்குள் பெற்று அரசுக்கு அனுப்பிவைக்க வேண்டும்.
 - (iii) அரசிடமிருந்து பெறப்பட்ட கடிதத்தில் குறிப்பிடப்பட்டுள்ள காலத்திற்குள் விண்ணப்பதாரர்களால் மீதமுள்ள குத்தகை தொகை செலுத்த தலறும் பட்சத்தில் ஏற்கனவே செலுத்தப்பட்ட தொகை பறிமுதல் செய்யப்படுவதுடன் ஏற்கனவே அனுப்பப்பட்ட அரசு கடிதமானது ரத்து செய்யப்பட்டதாக கருதப்படும். விண்ணப்பதாரர்களால் மீதமுள்ள குத்தகை தொகை உரிய காலத்திற்குள் செலுத்தப்பட்டு 1999-ம் ஆண்டு கிரானைட் பாதுகாப்பு மற்றும் மேம்படுத்துதல் விதி 12-ல் குறிப்பிட்டுள்ளவாறு அங்கீகரிக்கப்பட்ட சுரங்க திட்டம் சமர்ப்பிக்க இயலாத விண்ணப்பதாரரின் ஏற்கதக்க காரணம் ஏதும் இருப்பின், அங்கீகரிக்கப்பட்ட சுரங்கத் திட்டம் சமர்ப்பிக்க இயலாத விண்ணப்பதாரரின் ஏற்கதக்க காரணம் ஏதும் இருப்பின், அங்கீகரிக்கப்பட்ட சுரங்கத் திட்டம் சமர்ப்பிக்க இயலாத விண்ணப்பதாரரின் ஏற்கதக்க காரணம் ஏதும் இருப்பின், அங்கீகரிக்கப்பட்ட சுரங்கத் திட்டம் சமர்ப்பிக்க கால நீட்டிப்பிற்கு விண்ணப்பதாரர் விண்ணப்பிக்கலாம். அவ்வாறான விண்ணப்பம் அரசுக்கு பெறப்பட்ட உடன் விண்ணப்பதாரரால் செலுத்தப்பட்ட மீதமுள்ள குத்தகை தொகை செலுத்தப்பட்ட விவரத்தினை உறுதி செய்து குறிப்பிடப்பட்டுள்ள காரணங்கள் திருப்திகரமாக உள்ளதாக கருதப்படின் மேலும் முன்று மாத கால அவகாசத்திற்கு மேற்படாமல் அரசால் நீட்டித்து அனுமதிக்கப்படும், காலதீட்டிப்பு செய்யப்பட்டு அனுமதிக்கப்பட்ட காலத்திற்குன் அங்கீகரிக்கபட்ட கரங்கத் திட்டம் விதிகளின்படி பெற்று சமர்பிக்க தவறும் பட்சத்தில் விண்ணப்பதாரர்களால் செலுத்தப்பட்ட தொகை பறிமுதல் செய்யப்படுவதுடன் ஏற்கனவே அனுப்பப்பட்ட அரசு கடிதமானது ரத்து செய்யப்பட்டதறாக கருதப்படும்.
 - (iv) விண்ணப்பதாரர்கள் 1959ம் ஆண்டு தமிழ்நாடு சிறுகனிம விதி 42-ன்படி தகுதிவாய்ந்த அமைப்பிடமிருந்து பெறப்பட்ட சுற்றுச்சூழல் அனுமதி ஆணையினை மாநில அரசால் குறிப்பிடப்பட்ட காலவரையறைக்குள் பெற்று சமர்ப்பிக்கவும் வேண்டும்.

(v) மனுதாரர் தனது குத்தகை வழங்க உத்தேசிக்கப்பட்ட பகுதிக்கு ஒருர் மாவட்ட வன அலுவலரின் தடையின்மை சான்று பெற்று சமர்ப்பிக்க வேண்டும் (vi) அரசு கடிதத்தின்படி விண்ணப்பதாரரால் 1999-ம் ஆண்டு கிரானைட் பாதுகாப்பு மற்றும் மேம்படுத்துதல் விதி 12-ன்படி அங்கீகரிக்கபட்ட சுரங்கத் திட்டம் மற்றும் 1959ம் ஆண்டு தமிழ்நாடு சேதனிம் சலுகை விதி 42-ன்படி தகுதிவாய்ந்த அமைப்பிடமிருந்து பெறப்பட்ட சுற்றுச்சூழல் அனுமதி ஆணை இறும் மாலட்ட வன அலுவலரின் தடையின்மை சான்று ஆகியவை பெற்று சமர்ப்பிக்கப்பட்ட பின்னர் குலாரி குத்தனை உரிம ஆணை அரசால் வழங்கப்படும்.

GEOLOGY AND

- (ஆ) விண்ணப்பதாரர்களால் குறிப்பிடப்பட்டுள்ள அதிகபட்ச தொகையானது திருப்திகரமானது இல்லை என்றோ அதிக தொகை குறிப்பிட்ட விண்ணப்பதாரரின் டெண்டர் உறுதிசெய்வது கனிம வளர்ச்சிக்கு உகந்ததாக இருக்காது என அரசால் கருதப்படின் குவாரி குத்தகை உரிமம் விண்ணப்பதாரருக்கு வழங்க மறுத்து உரிய காரணங்களுடன் அரசால் ஆணை அனுப்பிலைக்கப்படும்.
- (இ) அரசிடமிருந்து உறுதி ஆணை பெறப்பட்ட நாளிலிருந்து ஒருமாத காலத்திற்குள் அல்லது மாவட்ட ஆட்சியரால் மேலும் அனுமதிக்கப்படும் 30 (முப்பது) நாட்களுக்கு மிகாமல் உள்ள காலத்திற்குள் விண்ணப்பதாரால் மாவட்ட ஆட்சியருடன் குவாரி குத்தகை ஒப்பந்த ஆவணம் நிறைவேற்றப்படும். குவாரி குத்தகை ஒப்பந்த ஆவணத்துடன் மாவட்ட ஆட்சியர் மற்றும் விண்ணப்பதாரரால் கையொப்பமிடப்பட்ட குத்தகை வழங்கப்பட்ட பரப்பின் விவரம் குறிக்கப்பட்ட வரைபடம் இணைத்து குறிப்பிடப்பட்ட நாள்/நேரத்தில் குவாரி குத்தகை ஒப்பந்த ஆவணம் நிறைவேற்றப்படும்.
- (ஈ) அரசால் குவாரி குத்தகை ஆணை விண்ணப்பதாரருக்கு வழங்கப்பட்ட பின்னர் விண்ணப்பதாரரால் குத்தகை வழங்கப்பட்ட பரப்பின் விவரம் குறிக்கப்பட்டு கையொப்பமிடப்பட்ட வரைபடம் சமர்பிக்க தவறினாலோ, குத்தகை ஒப்பந்த ஆவணம் நிறைவேற்ற தேவையான முத்திரைதாட்கள் சமர்ப்பிக்க தவறினாலோ அல்லது குறிப்பிடப்பட்ட காலத்திற்குள் குத்தகை ஒப்பந்த பத்திரம் நிறைவேற்ற தவறினாலோ அரசால் வழங்கப்பட்ட குத்தகை ஆணையினை ரத்து செய்து உத்திரவிடுவதுடன் அவரால் செலுத்தப்பட்ட அனைத்து தொகையும் பறிமுதல் செய்யப்படும். அவ்வாறு ரத்து செய்து உத்திரவிடுவதுடன் அவரால் சேலுத்தப்பட்ட அனைத்து தொகையும் பறிமுதல் செய்யப்படும். அவ்வாறு ரத்து செய்து உத்திரவிடுவதுடன் அவரால் சேலுத்தப்பட்ட அனைத்து தொகையும் பறிமுதல் செய்யப்படும். அவ்வாறு ரத்து செய்யப்பட்ட குவாரி குத்தகை பகுதிக்கு இரண்டு அல்லது அதற்கும் மேற்பட்ட விண்ணப்பதாரர்கள் இருப்பின் ரத்து செய்யப்பட்ட குவாரி குத்தகை பகுதிக்கு இரண்டு அல்லது அதற்கும் மேற்பட்ட விண்ணப்பதாரர்கள் இருப்பிட்ட விண்ணப்பதாரருக்கு அரசால் மேற்கண்ட உட்கூறு (அ மற்றும் ஆ)-ல் குறிப்பிடப்பட்டுள்ளவைகளுக்கு உட்பட்டு கு வாரி குத்தகை உரிமம் வழங்கப்படும். அரசால் அறிவிப்பு ஆணை அனுப்பப்பட்ட அடுத்த அதிகபட்ச டெண்டர்/ கேட்டித் தொகை குறிப்பிட்டவரிடஙிருந்து 15 தினங்களுக்குள் சம்மதம் கடிதம் கோரப்படும்.

குவாரி பணி மேற்கொள்வதற்கான நிபந்தனைகள்

 (அ). குவாரி குத்தகை வழங்கப்பட்ட காலத்திற்கு குத்தகை ஒப்பந்த ஆவணம் நிறைவேற்றப்பட்ட நாள் குவாரி குத்தகை துவக்க நாளாக இருக்கும்.

(ஆ). குவாரி குத்தகை ஒப்பந்தம் நிறைவேற்றப்படும் முன் டெண்டர் / ஏல விண்ணப்பங்கள், அரசால் உறுதி ஆணையில் தெரிவிக்கப்பட்ட குத்ததை தொகையில் 20% தொகையினை பிணை வைப்புத் தொகையாக செலுத்த வேண்டும்.

(இ). குவாரி குத்தகை உரிமம் தொடர்பாக செலுத்தப்படும் ஒருமுறை குத்தகை தொகையினை தவிர இவ்விதிகளின் இணைப்பு (II)ல் குறிப்பிடப்பட்டுள்ளவாறு குத்தகைதாரர்கள் அவ்வப்போது வெட்டி எடுக்கும் / உபயோகிக்கும் கனிம் அளவிற்கு உரிய விகிதத்தில் கனிம வரி அல்லது முடக்குவரி இதில் எது அதிகமோ அதனை செலுத்த வேண்டும். ஒருமுறை குத்தகை தொகை மற்றும் கனிம வரி அல்லது முடக்குவரி அவற்றில் அதிகமான தொகை மற்றும் அரசால் அவ்வப்போது அறிலிக்கப்படும் இதர வரிகளையும் குத்தகைதாரர் செலுத்த வேண்டும். கனிம வரி அல்லது முடக்குவரி இவற்றுள் எது அதிகமோ அதனை செலுத்த தவறும் போது குவாரி குத்தகை உரிமம் இரத்து செய்யப்படும். குத்தகைத்தாரர்கள் முதல் குத்தகை ஆண்டிற்கான முடக்கு வரியினை குவாரி குத்தகை ஒப்பத்த ஆவணம் நிறைவேற்றப்படுவதற்கு முன்னரும் அடுத்து வரும் ஆண்டுகளுக்கான முடக்கு வரியினை ஒவ்வொரு ஆண்டும் குத்தகை ஷாலம் துவங்கும் 30 நாட்களுக்குள்ளும் செலுத்த வேண்டும். குத்தகைதாரர்கள் குத்தகை வழங்கப்பட்ட பகுதியிலிருந்து வெட்டி எடுத்துச் செல்லும் கிரானைட் கற்துண்டுகளுக்கு வழித்தடசானற்ற கோரி விண்ணப்பிக்கும் போது செலுத்தப்பட வேண்டிய கனிமவரிக்கு, குத்தகைதாரர்களால் ஏற்கனவே செலுத்தப்பட்ட முடக்குவரி உள்ள வரை ஈடு செய்து கொள்ளப்படும்.

138C/10 (@) @.Ga.35-2.

0

0

0

0

۲

0

0000

0

0

0

0

0

۲

0

0

۲

0

۲

0

0

0

0

۲

0

0

0

0

0

۲

0

0

0

0

0

0

0

0

0

۲

0

0

0

(ஈ). குவாரி குத்தகை ஒப்பந்த ஆவணம் நிறைவேற்றப்பட்ட பின்னர் குவாரி குத்தகைக்கு வியிட்ட பலத்தின் எண், குவாரி குத்தகை செய்ய விடப்பட்ட பரப்பு ஆகியன குறித்து எவ்வித தாவாவும் செய்ய குத்தல்க் உரிமைதாரருக்கு கிடையாது.

FOLOG

- (உ). குவாரி குத்தகை ஒப்பந்தபத்திரத்தில் குறிப்பிடப்பட்டுள்ள நாளில் குத்தகை உரிமம் முடிவடைவதுடன் குத்தகை காலம் எவ்வகையிலும் நீட்டிக்கப்பட மாட்டாது.
- (ஊ). எந்தவொரு குத்தகைதாரரும் குவாரி குத்தகை ஒப்பந்த ஆவணம் நிறைவேற்றப்படும் முன்னர் குவாரி பகுதியில் குவாரி பணி தொடங்க கூடாது. குத்தகைதாரர்கள் குவாரி குத்தகை ஒப்பந்த காலம் முடிவுற்ற பின்னர் குவாரி பகுதியில் எவ்வித பணிகளும் தொடரக்கூடாது. மேற்கண்ட நிபந்தனைகளை மீறினாலோ அல்லது புறம்பாகவோ குவாரி பணி அல்லது கனிமம் எடுத்துச் செல்வது என்பது, கள்ளத்தனமாக கனிமம் வெட்டி எடுத்தல், எடுத்துச் செல்லுதல் என கருதப்பட்டு குத்தகைதாரர் மீது பிற நடவடிக்கைகளுக்கு குந்தகமின்றி சட்ட விதிகளின்படி தண்ட நடவடிக்கை மேற்கொள்ளப்படும்.
- (எ). குத்தகைதாரர் தனக்கு ஒதுக்கீடு செய்யப்பட்ட பகுதியில் மட்டும் குவாரி பணி செய்து மாவட்ட ஆட்சியர் (அ) அவரால் அங்கீகாரம் வழங்கப்பட்ட அலுவலரிடமிருந்து இசைவாணைசீட்டு மற்றும் நடைச்சீட்டு பெற்ற பின்னரே கனிமங்களை எடுத்துச் செல்ல வேண்டும்.
- (ஏ). குவாரி குத்தகை உரிமம் வழங்கப்பட்ட பகுதியில் அனுமதிக்கப்பட்ட கனிமம் மட்டுமே வெட்டி எடுக்கப்பட வேண்டும் இதர கனிமங்கள் / மதிப்பு மிக்க உலோகங்கள் ஏதேனும் கண்டறியப்படின் குவாரி பணி உடனடியாக நிறுத்தப்பட்டு மாவட்ட ஆட்சியர் / அரசுக்கு தெரியப்படுத்தப்பட வேண்டும்.
- (ஐ). குத்தகைதாரர் தனக்கு வழங்கப்பட்ட குத்தகை உரிமத்தினை 1959ம் ஆண்டு தமிழ்நாடு சிறுகனிம் சலுகை விதி 36-F-ல் குறிப்பிடப்பட்டுள்ளவாறு உரிமை மாற்றம், உள்குத்தகை, அடமானம் அல்லது வேறு எந்த வகையிலும் அரசின் முன் அனுமதியின்றி குத்தகை மாற்றம் செய்ய கூடாது.
- (ஒ). குவாரி பகுதியிலிருந்து வெட்டி எடுக்கப்பட்ட மற்றும் வெளியேற்றப்பட்ட கனியுங்களின் அளவுகள் மற்றும் இதர விவரங்கள் குறித்து சரியான கணக்குகள் குத்தகைதாரர்களால் பராமரிக்கப்பட வேண்டும். குத்தகைதாரரால், அரசு / இயக்குநர் புவியியல் மற்றும் சுரங்கத் துறை / மாவட்ட ஆட்சியர் அவர்களால் அங்கீகாரம் அளிக்கப்பட்ட அலுவலர்கள் குவாரியினை ஆய்வு செய்ய அனுமதிக்கவும், மேலும் கணக்குகள் மற்றும் பதிவேடுகளை ஆய்வு செய்து சரிபார்க்கவும் அவரால் கோரப்படும் தகவல்கள் / குவாரி பற்றிய அறிக்கைகள் (Returns) குத்தகைதாரரால் வழங்கப்பட வேண்டும்.
- 10- (அ) குவாரி குத்தகைதாரர்கள் குவாரி பணியினை திறம்படவும் அறிவியல் பூர்வமாகவும், தொழிலாளர்களின் பாதுகாப்பு, கனிமவன அபிவிருத்தி மற்றும் சுற்றுச்சூழல் பாதுகாப்பு ஆகியவற்றை கருத்தில் கொண்டு குவாரி பணி மேற்கொள்ள வேண்டும்.
 - (ஆ) குவாரி குத்தகை வழங்கப்பட்டுள்ள பகுதிக்குள் உள்நுழையவும், மற்றும் ஆய்வு செய்யும் பணிக்காகவும், உட்கூறு (அ)-ல் குறிப்பிட்டுள்ள இதர பணிக்காகவோ மத்திய/மாநில அரசுகளால் இயற்றப்பட்ட சட்ட விதிகளை கடைபிடித்தலை கண்காணிக்கும் பொருட்டும் மாநில அரசு அல்லது இயக்குநர் புவியியல் மற்றும் சுரங்கத் துறை (அ) மாவட்ட ஆட்சியரால் அங்கீகாரம் அளிக்கப்பட்ட அலுவலர்களை குத்தகைதாரர் அனுமதிக்க வேண்டும்.
- 11. இவ்விதிகளின் கீழ் வழங்கப்படும் குவாரி குத்தகை உரிமமானது, குவாரி குத்தகை காலத்தில் குத்தகைதாரின் திருப்திகரமான செயல்பாடுகளை பூர்த்தி செய்ததற்கு உட்பட்டும் மற்றும் 1959ம் ஆண்டு தமிழ்நாடு சிறு கனிம சலுகை விதிகளில் குறிப்பிடப்பட்டுள்ள இதர விதிகளுக்கு உட்பட்டும் 20 ஆண்டுகளுக்கு மிகாமல் குத்தகை உரிமம் புதுபிக்கப்படலாம்.

12. நிபந்தனைகள்

- குவாரி குத்தகைக்கு விடப்படும் பகுதியின் குத்தகை காலம் விதிகளின்படி 20(இருபது) ஆண்டுளுக்கு மட்டுமே ஆகும்.
- 2. அரசால் அறிவிக்கப்பட்ட அதிகபட்ச டெண்டர்/ ஏல கேட்புதாரர் பெயரிலேயே குவாரி குத்தகை உரிமம் வழங்கப்படும்.
- குவாரி குத்தகை ஒப்பந்த ஆவணம் நிறைவேற்றப்படுவதற்கு முன் குவாரி தொடர்பான பணிகள் ஏதும் மேற்கொள்ள கூடாது.

 சிறைவேற்றப்பட்ட குவாரி குத்தகை ஒப்பந்த ஆவணம் குத்தகைதாரரின் சொந்த செலவில் பதிவு செய்து சியிப்பு வேண்டும்.

0

0

۲

0

0

0

• • •

0

•

•

0

0

0

0

0

0

0

0

۲

0

0

۰

۲

FOLOG

- குவாரி பணியின் போது அருகில் உள்ள பட்டாதாரர்களுக்கும் / பொதுமக்களுக்கும் எவ்வித இடையூறும் ஏற்படுத்த கூடாது.
- குத்தகைதாரர் புல வரைப்படத்தின்படி தனக்கு ஒதுக்கிடு செய்யப்பட்ட பகுதியில் மட்டும் ஆக்கிரமிப்பு ஏதுமின்றி குவாரி பணி செய்ய வேண்டும்.
- 7. குத்தகைதாரர் குவாரி குத்தகை இடத்தில் குத்தகை உரிமம் குறித்த புல எண், குத்தகை வழங்கப்பட்ட ஆண்டு, குத்தகைதாரர் விவரம் மற்றும் குத்தகை காலம் போன்ற விவரங்கள் அடங்கிய பதாகையினை மாவட்ட ஆட்சியர், இயக்குநர் புவியியல் மற்றும் சுரங்கத் துறை அவர்களுக்கு திருப்தி அளிக்கும் வகையில் குத்தகை காலம் முழுவதும் நிறுவி பராமரித்து வரவேண்டும்.
- குவாரி குத்தகை வழங்கப்பட்டுள்ள இடத்திற்கு சென்று வர பொது போக்குவரத்து சாலையிலிருந்து அணுகுபாதை வசதியினை குத்தகைதாரர் தனது சொந்த செலவில் ஏற்படுத்திக்கொள்ள வேண்டும்.
- 9. குத்தகைதாரர் 1957 ஆண்டு சுரங்கங்களும் கனிமங்களும் (முறைபடுத்துதல் மற்றும் மேம்ப்டுத்துதல்) சட்டம், 1961-ம் ஆண்டு உலோகம் சார்ந்த சுரங்க வரையறை மற்றும் 1980-ம் ஆண்டு வனபாதுகாப்பு சட்டம், 1981-ம் ஆண்டு வனபாதுகாப்பு விதிகள், 1980-ம் ஆண்டு சுற்றுச்சூழல் பாதுகாப்பு சட்டம், 1981-ம் ஆண்டு சுற்றுச்சூழல் பாதுகாப்பு விதிகள், 1884-ம் ஆண்டு இந்திய வெடிமருற்றுகள் சட்டம் (மத்திய சட்டம் IV / 1884) மற்றும் 1959ஆம் ஆண்டு தமிழ்நாடு சிறுகனிம சலுகை விதிகள் ஆகியவற்றில் கண்டுள்ள சரத்துகளுக்கு கட்டுப்பட்டவர் ஆவர்.
- 10. குவாரி குத்தகைக்கு வழங்கப்பட்டுள்ள பகுதியில் பணிதுவங்கும் முன்னர் குவாரி பகுதியினை சுற்றியுள்ள அனைத்து பகுதித்ளிலும் சிவப்பு வண்ண கொடியுடன் கூடிய எல்லை குறிக்கும் தூண்கள் DGPS அளவு கொண்டு நிறுவப்பட்டு குத்தகை கால முழுமைக்கும் நல்ல முறையில் பராமரித்து வரவேண்டும்.
- குவாரி குத்தகை அனுமதிக்கப்பட்டுள்ள பகுதியின் அருகிலுள்ள பட்டா நிலங்களுக்கு 7.5 மீட்டர் பாதுகாப்பு இடைவெளியும் அரசு பறம்போக்கு நிலங்களுக்கு 10 மீட்டர் பரதுகாப்பு இடைவெளியும் விட்டு குவாரி பணி மேற்கொள்ளப்பட வேண்டும்.
- 12. வெட்டி எடுக்கப்படும் கனிமங்களின் விவரம் குறித்த பதிவேடு முறையாக பராமரிக்கப்பட வேண்டும்.
- 13. குவாரி வழங்கப்பட்ட பகுதியினை ஒட்டியுள்ள பகுதியில் காணப்படும் கட்டுமானங்கள், குடியிருப்புகள், மின்/தொலைபேசி கம்பி வழித்தடங்கள், புகைவண்டி இருப்பு பாதை, நீர்வழித்தடங்கள், தேசிய நெடுஞ்சாலை மற்றம் இதர பொது உபயோக இடங்களுக்கு குறைந்த பட்சம் 50 மீட்டர் பாதுகாப்பு இடைவெளியும், அருகில் உள்ள கிராம சாலைகளுக்கு .10 மீட்டர் பாதுகாப்பு இடைவெளியும் விடப்பட்டு குத்தகை காலம் முழுமைக்கும் பராமரிக்கப்பட வேண்டும்.
- 14. குவாரி பகுதியில் குவாரி பணி மேற்கொள்ள துவங்கும் முன் சுரங்க மேலாளர் மற்றும் சுரங்க மேட் ஆகியோர் நியமனம் செய்யப்படுவதுடன் அவர்கள் முன்னிலையிலேயே குவாரி பணிகள் மேற்கொள்ளப்பட வேண்டும்.
- 15. குவாரி பணி துவங்கப்படுவத/ தொடர்பான அறிவிப்பு இயக்குநர், கரங்க பாதுனப்பு, பெங்களூரு அவர்களுக்கு அனுப்ப்பட வேண்டும்.
 - 16. குவாரி பகுதியில் விபத்து ஏதும் ஏற்படின் அதனை உடனடியாக இயக்குநர், சுரங்க பாதுகாப்பு, பெங்களூரு மற்றும் மரவட்ட ஆட்சியர் அவர்களுக்கு தெரியபடுத்தப்படுவதுடன் குவாரி பணியில் ஏதேனும் விதிமீறல்கள் இருப்பின் அதற்கு குத்தகைதாரரே முழுபொறுப்பாவார்.
 - குத்தகைதாரரால் குவாரி பணி துவங்கும் முன்னர் தமிழ்நாடு மாசகட்டுப்பாட்டு வாரியத்திடமிருந்து குவாரி நிறுவதல் மற்றும் இயக்குதல் தொடர்பான இசைவானை பெற்றுக் கொள்ள வேண்டும்.
 - 18. தமிழ்நாடு மாசுகட்டுப்பாட்டு வாரியத்தால் விதிக்கப்படும் நிபந்தனைகளை குத்தகைதாரர் தவறாது கடைபிடிக்க வேண்டும்.
 - சுற்றுச் சூழல் ஆணையம் மற்றும் தமிழ்நாடு மாசுகட்டுப்பாட்டு வாரியத்தால் வழங்கப்படும் அனுமதி ஆணைகள் உரிய காலத்தில் தவறாது புதுப்பிக்கப்பட வேண்டும்.
 - குவாரி குத்தகை வழங்கப்படும் பகுதியில் குத்தகை ஒப்பந்த பத்திரம் நிறைவேற்றப்படும் முன்னர் கனிமங்கள் வெட்டி எடுக்கப்பட்டது ஏதும் கண்டறியப்படின் குத்தகை ஒப்பந்த பத்திரம் ரத்து செய்யப்படுவதுடன் குற்றவியல் நடவடிக்கைகள் மேற்கொள்ளப்படும்.

GEOLOGY PLO MUNIC

E.

£.

8

அரசால் வழங்கப்படும் குவாரி குத்தகை உரிம காலம் எக்காரணம் கொண்டும் நீட்டிக்கப்படமாட்டாது.

۲

۲

0000

0

۲

۲

۲

۲

۲

0

22. நடைமுறையில் உள்ள மற்றும் அரசால் அவ்வப்போது விதிக்கப்படும் விதிகளின்படி குவாரி குத்தகைதாரர் தகுந்த பாதுகாப்பு இடைவெளியுடன் மற்றும் அரசால் அறிவுறுத்தப்படும் உரிய பாதுகாப்பு நெறிமுறைகளையும் தனது சொந்த செலவில் ஏற்படுத்திக் கொள்ள வேண்டும்.

13. சிறப்பு நிபந்தனைகள்

- டெண்டர் / ஏல விண்ணப்பங்களை முழுமையாகவோ / பகுதியாகவோ, அரசு /அரசு அலுவலர்களுக்கு எவ்வித பொறுப்புகளுமின்றி ஏற்றுக் கொள்ளவோ / நிராகரிக்கவோ அரசுக்கு முழு உரிமையுண்டு.
- டெண்டர் / ஏல கேட்புகளை ஏற்றுக் கொள்வது. என்பது அரசுக்கு உரித்தானதாகும் உயர்ந்தபட்ச அவ்வது எந்த ஒரு டெண்டர் / ஏல விண்ணப்பத்தையும் ஏற்றுக் கொள்ள வேண்டிய நிர்பந்தம் அரசுக்கு இல்லை.
- டெண்டர் / பொது ஏலக் கேட்பில் கலந்து கொள்ளும் விண்ணப்பதாரர்கள் அனைவரும் இந்திய அரசின் வருமான வரித்துறையினரால் வழங்கப்பட்ட நிரந்தர கணக்கு எண் (PAN) பெற்றிருக்க/பெற்றுக்கொள்ள வேண்டும்.
- 4. குவாரி குத்தகை உரிமம் உறுதி செய்யப்பட்ட டெண்டர் தொகை / ஏலதாரர் செலுத்தும் ஏல கேட்புத் தொகையில் 2% தொகையினை வருமான வரியாக உதவி இயக்குநர் அலுவலக வரி பிடித்த கணக்கு எண்:CHED05905E-ல் செலுத்தி உரிய செலுத்துச்சீட்டை புலியியல் மற்றும் சுரங்கத் துறை, உதவி இயக்குநரிடம் தாக்கல் செய்ய வேண்டும்.
- 5. குவாரி குத்தகை ஒப்பந்த ஆவணம் நிறைவேற்றப்பட்ட பின்னர் குத்தகைதாரர்கள் தங்களால் எடுத்துச் செல்ல வழித்தடச் சான்று கோரி விண்ணப்பிக்கும் போது மொத்த கிரானைட் கற்துண்டங்களின் அளவிற்கு செலுத்த வேண்டிய கனிம சீனியரேஜ் தொகையில் 2% தொகையினை வருமான வரியாக செலுத்த வேண்டும்.
- வழித்தடச்சான்று கோரி விண்ணப்பிக்கும் கிரானைட் கற்களின் அளவிற்கு செலுத்தும் சீனியரேஜ் தொகையில் 10% தொகையினை கிருஷ்ணகிரி மாவட்ட கனிமவன அறக்கட்டனை நிதியாக கிருஷ்ணகிரி பாரத மாநில வங்கி கிளையின் நடப்பு கணக்கு எண். 37243080996-ல் தவறாது செலுத்த வேண்டும்.
- மாலை 6.00 மணிக்கு மேல் காலை 6.00 மணி வரை கிரானனட் கற்துண்டங்களை எடுத்துச் செல்லக் கூடாது.
- 8. குத்தகைதாரர்கள் சட்டப்பூர்வமான மற்றும் தேவையான பாதுகாப்பு வழிமுறைகளை தவறாது கடைபிடிக்க வேண்டும்.
- குவாரி பணி செய்யும் போது கிடைக்கக்கூடிய கழிவுகற்களை குவாரி குத்தகை வழங்கப்பட்ட பகுதியிலேயே கொட்டி இருப்பு வைக்க வேண்டும்.
- மத்திய / மாநில அரசு சட்ட விதிகளின்படியும், அவ்வப்போது வெளியிடப்படும் வழிகாட்டு நெறிமுறைகளின்படியும் அங்கீகரிக்கப்பட்ட சுரங்கத் திட்டத்தின்படியே குலாரி பணி மேற்கொள்ளப்பட வேண்டும்.
- மேற்கூறிப்பிடப்பட்ட விதிமுறைகளின்படி குத்தகைதாரர்கள் சீராய்வு சுரங்க திட்டம் (Scheme of Mining), இறுதி சுரங்க முடிவு திட்டம் (Mine Closure Plan) மற்றும் இதர சட்டப்பூர்வமாக சுமர்ப்பிக்கப்பட வேண்டிய தேவையானவற்றை குறிப்பிட்டுள்ள உரிய காலவரையரைக்குள் சுயர்ப்பிக்க வேண்டும்.
- 12. குத்தகைதாரர்களால் 1999-ஆம் ஆண்டு கிரானைட் பாதுகாப்பு (ம) மேம்படுத்துதல் விதிகளின் படி அரையாண்டு மற்றும் ஆண்டுக்கு ஒரு முறை சமர்ப்பிக்கப்பட வேண்டிய படிவங்களான "F" (ம)"G"-ல் உரிய விவுரத்தினை குறித்த காலத்திற்குள் சமர்ப்பிக்க வேண்டும்.
- 13. குத்தகைதாரர்கள் அரசால் குத்தகை உறுதி ஆவணத்தில் குறிப்படப்பட்டுள்ள நிபந்தனைகள், சுற்றுச் சூழல் ஆணையத்தால் விதிக்கப்பட்டுள்ள நிபந்தனைகள், இயக்குநர் புவியியல் மற்றும் சுரங்கத் துறை, மாவட்ட ஆட்சியர், கிருஷ்ணகிரி ஆகியோர்களால் அவ்வப்போது வழங்கப்படும் வழிகாட்டுதல்கள் / நெறிமுறைகளின்படி குவாரி பணி மேற்கொள்ள வேண்டும்
- அரசு அமைப்புகள் (Government Authorities) இதர சட்டபூர்வ அமைப்புகளால் (Statuatory Authorities) விதிக்கப்படும் எந்த ஒரு நிபந்தனைகளுக்கும் குத்தகைதாரர் உடன்பட்டிருக்க வேண்டும்.

	OF S	EOLO	GY
13	3		1730 M
WISS	() 80
100	1		
வகைப்பாடு	am	7 HE	AN AN AN

d.

4

<i>லட்டம்</i> (2) பர்கூர் பர்கூர்	<i>கிராமம்</i> (3) பாசிநாயணப்பள்ளி	ө.ягат (4) 73(Р)	குவாரி குத்தகை வழங்க உள்ள பரப்பு ஹெக்டேர் (5)	(6)	
பர்கூர்	பாசிநாயணப்பள்ளி			(6)	
பர்கூர்	பாசிநாயணப்பள்ளி			100	(7)
பர்கூர்	1 marsh	11 (223 BYON 145	4.25.0	പന്ത്യാ	கருப்பு கிரானைட்
	குட்டூர்	362/1(P) BIT-1	1.02.0	கல்லாங்குத்து	கருப்பு கிரானைட்
பர்கூர்	குட்டூர்	362/1(P) BIT-2	1.42.0	<i>சுல்லாங்<u>குத்</u>து</i>	கருப்பு கிரானைட்
பர்கூர்	குட்டூர்	309(P)	1.64.0	சல்லாங்குத்து	கருப்பு கிரானைட்
பர்கூர்	குட்டூர்	397/1 & 404/1	2.80.0	தி.ஏ.த. கல்லாங்குத்து	கருப்பு கிரானைட்
- มา้าสาท้	பாசிநாயணப்பள்ளி	10(P)	3.46.0	தி.ஏ.த. பாறை	பலவண்ண கிரானைட்
uitenit	மோடிகுப்பம்	121(P)	2.52.0	தீ.ஏ.த.	பலவண்ண கிரானைட்
பர்கூர்	குளாமலை	333(P)	1.98.0	தீ.ஏ.த.	பலவ ண்ண கிரானைட்
பர்கூர்	ஐதொந்தம்கொத்தப் பன்னி	337/1 (P)	2.54.0	கரடு	பலவ ண்ண கிரானைட்
பர்கூர்	பளிகுண்டா	345(P) BIT-1	1.28.0	கல்லாங்குத்து	പலவண்ண കിന്നതണ്ட്
பர்கூர்	புளிகுண்டா	345(P) BIT-2	1.78.0	கல்லாங்குத்து	பலவ னர்கள கிரானைட்
பர்கூர்	ஜெகதேவிபாளையம்	366(P)	1.87.0	தி.ஏ.த. பாறை	പலவண்ண കിന്നതണ്ട്
போச்சம்பள்ளி	நாகோஜனஹள்ளி	609A(P) BIT-1	2.92.0	தீ.ஏ.த. மலை	பலவண்ண கிரானைப்
போச்சம்பள்ளி	நாகோஜனஹள்ளி	609A(P) BIT-2	4.10.0	தீ.ஏ.த. மலை	பலவண்ண கிரானைப்
போச்சம்பள்ளி	நாகோஜனஹள்ளி	609A(P) BIT-3	3.23.0	தீ.ஏ.த. மலை	പல ്ഞഞ കിന്നതങ്ങി
போச்சப்பள்ளி	நாகோஜனஹள்ளி	609A(P) BIT-4	1.80.0	தீ.ஏ.த. மலை	பலவண்ன கிரானைப
போச்சம்பள்ளி	நாகோஜனஹள்ளி	609A(P) BIT-5	1.54.0	தீ.ஏ.த. மலை	പலவண்ன കിന്നതങ്ങ
தேன்கனிக் கோட்டை	இருதுகோட்டை	1160/1 (Part)	1,09,0	போடுகால்	பலவண்ன கிரானைப
ளகிரி,		5. a B	ഖി	. ஜெயசந்திர ப	ானுரெட்டி. _{சியர்} ்
	பர்கூர் பர்கூர் பர்கூர் பர்கூர் பர்கூர் பர்கூர் பர்கூர் பர்கூர் போச்சம்பள்ளி போச்சம்பள்ளி போச்சம்பள்ளி போச்சம்பள்ளி போச்சம்பள்ளி போச்சம்பள்ளி போச்சம்பள்ளி போச்சம்பள்ளி போச்சம்பள்ளி தேன் கனிக் கோட்டை	பர்கூர் குட்டூர் பர்கூர் குட்டூர் பர்கூர் பாகிழாயணப்பள்ளி பர்கூர் மோடிகுப்பற் பர்கூர் கேளாமலை பர்கூர் குடுதார்தற்கொத்தப் பள்கூர் புளிகுண்டா பர்கூர் புளிகுண்டா பர்கூர் விகுண்டா பர்கூர் விகுண்டா பர்கூர் தொக்குவிபாளையற் போச்சம்பள்ளி நாகோஜனஹன்ளி போச்சம்பள்ளி நாகோஜனஹன்ளி போச்சம்பள்ளி நாகோஜனஹன்ளி போச்சம்பள்ளி நாகோஜனஹன்ளி போச்சம்பள்ளி நாகோஜனஹன்ளி	பர்கூர் அட்டூர் 309(P) பர்கூர் குட்டூர் 397/1 & 404/1 பர்கூர் போசிநாயணப்பள்ளி 10(P) பர்கூர் மோஒகுப்பற் 121(P) பர்கூர் மோஒகுப்பற் 333(P) பர்கூர் இதொர்தற்கொத்தப் 337/1 (P) பள்கூர் பளிகுண்டா 345(P) BIT-1 பர்கூர் புளிகுண்டா 345(P) BIT-2 பர்கூர் ஷெகதேவிபாளையற் 366(P) போச்சப்பள்ளி நாகோஜனஹள்ளி 609A(P) BIT-2 போச்சப்பள்ளி நாகோஜனஹள்ளி 609A(P) BIT-2 போச்சப்பள்ளி நாகோஜனஹள்ளி 609A(P) BIT-3 போச்சப்பள்ளி நாகோஜனஹள்ளி 609A(P) BIT-3 போச்சப்பள்ளி நாகோஜனஹள்ளி 609A(P) BIT-3	பர்கூர் குட்டூர் 309(P) 1.64.0 பர்கூர் குட்டூர் 397/1 & 404/1 2.80.0 பர்கூர் மாசிநாயணப்பள்ளி 10(P) 3.46.0 பர்கூர் மோடிகுப்பற் 121(P) 2.52.0 பர்கூர் குளாமலை 333(P) 1.98.0 பர்கூர் குரிதன்டன 345(P) BIT-1 1.28.0 பர்கூர் புளிகுண்டா 345(P) BIT-1 1.28.0 பர்கூர் டிளிகுண்டா 345(P) BIT-2 1.78.0 பர்கூர் ஷெகதேவிபாளையம் 366(P) 1.87.0 போச்சம்பள்ளி நாகோஜனஹன்ளி 609A(P) BIT-1 2.92.0 போச்சம்பள்ளி நாகோஜனஹன்ளி 609A(P) BIT-2 4.10.0 போச்சம்பள்ளி நாகோஜனஹன்ளி 609A(P) BIT-3 3.23.0 போச்சம்பள்ளி நாகோஜனஹன்ளி 609A(P) BIT-3 3.23.0 போச்சம்பள்ளி நாகோஜனஹன்ளி 609A(P) BIT-3 1.54.0 போச்சம்பள்ளி நாகோஜனஹன்ளி 609A(P) BIT-4 1.80.0	பர்கூர் குட்டூர் 309(P) 1.64.0 கல்லாங்குத்த பர்கூர் குட்டூர் 397/1 & 404/1 2.80.0 தீ.ஏ.த. கல்லாங்குத்த பர்கூர் மாஷிதாயணப்பள்ளி 10(P) 3.46.0 தீ.ஏ.த. மர்கூர் மோஷகுப்பற் 121(P) 2.52.0 தீ.ஏ.த. பர்கூர் குளாமலை 333(P) 1.98.0 தீ.ஏ.த. பர்கூர் ஜஷிதாந்தம்கொத்தப் 337/1 (P) 2.54.0 காடு பர்கூர் முறிகுண்டா 345(P) BIT-1 1.28.0 கல்லாங்குத்து பர்கூர் புளிகுண்டா 345(P) BIT-2 1.78.0 கல்லாங்குத்து பர்கூர் டிளிகுண்டா 345(P) BIT-2 1.78.0 கல்லாங்குத்து பர்கூர் டினிகுண்டா 366(P) 1.87.0 தீ.ஏ.த. பாறை போச்சம்பள்ளி நாகோஜனஹள்ளி 609A(P) BIT-2 4.10.0 தீ.ஏ.த. மலை போச்சம்பள்ளி நாகோஜனஹள்ளி 609A(P) BIT-2 4.10.0 தீ.ஏ.த. மலை போச்சம்பள்ளி நாகோஜனஹள்ளி 609A(P) BIT-3 3.23.0 தீ.ஏ.த. மலை மோச்சம்பள்ளி நாகோஜனஹள்ளி 609A(P) BIT-3 1.54.0 தீ.ஏ.த. மலை மோச்சம்பள்ளி நாகோஜனஹள்ளி 609A(P) BIT-5 1.54.0 தீ.ஏ.த. மலை

9

அட்டவணை கருப்பு / பலவண்ண கிரானைட் குவாரிகள் பட்டியல் கிருஷ்ணகிரி மாவட்டம்

தமிழ்நாடு எழுதுபொருள் மற்றும் அச்சுத்துறை ஆணையரால் சேலம் அரசினர் கிளை அச்சசுத்தில் அச்சிடப்பட்டு மாவட்ட ஆட்சியரால் வெளியிடப்பட்டது.

138C/10 (8) 6. Qa. 35-3.

1

......

0

.

I,

AND SSIMILO + CINOT AND SSIMILO + CINOT AND SSIMILO

2020

கிங்கள்

இணைப்பு VI-அ { விதி எண்.8(அ)-வைப் பார்க்கவும் }

கிரானைட் குவாரி குத்தகை உரிமத்திற்கான ஒப்பந்தப்பபுள்ளி/ஏல விண்ணப்பம (மூன்று பிரதிகளில் சமாப்பிக்கப்பட வேண்டும்)

நாள்:

அனுப்புரா:

பொரர்

உயர்திரு. மாவட்ட ஆட்சியர் அவர்கள், மாவட்ட ஆட்சியரகம், கிருஷ்ணகிரி.

அய்யா,

I.1959-ஆம் ஆண்டு தமிழ்நாடு சிறுவகை கனிமச் சலுகை விதிகளின், விதி எண்.8-(அ)-ன்படி நான்/நாங்கள் இந்த விண்ணப்பத்தினை மாவட்ட அரசிதழ் சிறப்பு வெளியீடு அறிவிக்கை எண்....... நாள்....... (அல்லது) செய்தித்தாள் விளம்பர நாள்ல் உள்ள வரிசை எண்............ல் குறிப்பிட்ட இடத்திற்கு விண்ணப்பிக்கிறேன் / விண்ணப்பிக்கின்றோம்.

1959-ஆம் ஆண்டு தமிழ்நாடு சிறுவகை களிமச் சலுகை விதிகளின் விதி எண்.8-(அ)-ன்படியும் மற்றும் இதர விதிகளின் படியும் குவாரி குத்தகை எனக்கு/எங்களுக்கு வழங்க வேண்டுமாய் கேட்டுக்கொள்கிறேன்/கொள்கிறோம். 🏾 🎆

II. திரும்ப வழங்கப்படாத விண்ணப்பக் கட்டணமான தொகை ரூ.5000/-(ரூபாய் ஐந்தாயிரம் மட்டும்) கீழே குறிப்பிட்ட கணக்குகளில் சலான் மூலம் செலுத்தப்பட்டது.

""0853 Non-ferrous Mining and Metallurgical Industries-102, Mineral concession Fees rent and Royalties-AA quarries and Minerals 2705- Non -Taxation Fee-Application D.P.Code.No.0853 00 102-AA-2752".

(அல்லது)

ரு.5000/- (ரூபாய் ஐந்தாயிரம் மட்டும்)-க்கான தேசியமயமாக்கப்பட்ட வங்கி அல்லது கூட்டுறவு வங்கியில் மாவட்ட ஆட்சியர் அவர்களின் பதவியின் பெயரில் கேட்பு வரைவோலை (Demand Draft) எடுக்கப்பட்டது.

III. தேவையான விவரங்கள் கீழே கொடுக்கப்பட்டுள்ளது.:-

 குவாரி குத்தகை வழங்க கோரிய மனு தாரரின் பெயர் மற்றும் முகவரி விவரங்கள்.



t

விண்ணப்பதாரர் தனி நபர்கள் (Individuals) / நிறுவனங்கள் (Companies) / பங்குதாரர் (IC) நிறுவனம் (Partnership firm) / இவற்றில் எதற்கு சொந்தமானது.

(ஆ) விண்ணப்பதாரர் தனிநபராக இருந்தால் அன்னாரது பெயர், எந்த நாட்டினர் மற்றும் முகவரி.

விண்ணப்பதாரர் /தனிப்பட்ட நிறுவனம் / பங்குதாரா **(())** நிறுவனம் சொந்தமானதாக இருந்தால் அவைகளின் இயக்குநர்கள், பங்குதாரர்கள்/ உறுப்பினர்கள் மற்றும் அவர்கள் எந்த நாட்டினர் என்பது பற்றிய விவரம் (தக்க ஆவணச் சான்று இணைக்கப்பட வேண்டும்).

விண்ணப்ப கட்டணம் செலுத்தியதற்கான விவரங்கள் : 2 (அ) (சலான்) எண் மற்றும் நாள் குறிப்பிட்டு, அசல் சலான் இணைக்கப்பட வேண்டும் (அல்லது) தேசிய மயமாக்கப்பட்ட வங்கி அல்லது கூட்டுறவு வங்கியில் மாவட்ட ஆட்சியர் அவர்களின் பதவியின் பெயரில் கேட்டி வரைவுவோலை (Demand Draft) எடுக்கப்பட வேண்டும் (அசல் கேட்பு வரைவோலை இணைக்கப்பட வேண்டும்) கேட்பு வரைவோலை நாள்.....குறிப்பிட வேண்டும். STOUDT.

0

0

۲

0

2.

(ஆ) பினை வைப்புத்தொகை (Harnest Money Deposit) செலுத்தியதற்கான விவரங்கள் (தொகை கேட்பு குறிப்பிட வரைவோலை எண். நாள வேண்டும். அசல் கேட்பு வரைவோலை இணைக்கப்படவேண்டும்).

விண்ணப்பதாரர் தமது ஆணை உறுதி வாக்கு மூலத்தில் கீழே குறிப்பிட்டபடி தகவல்கள் கொடுக்க வேண்டும்.

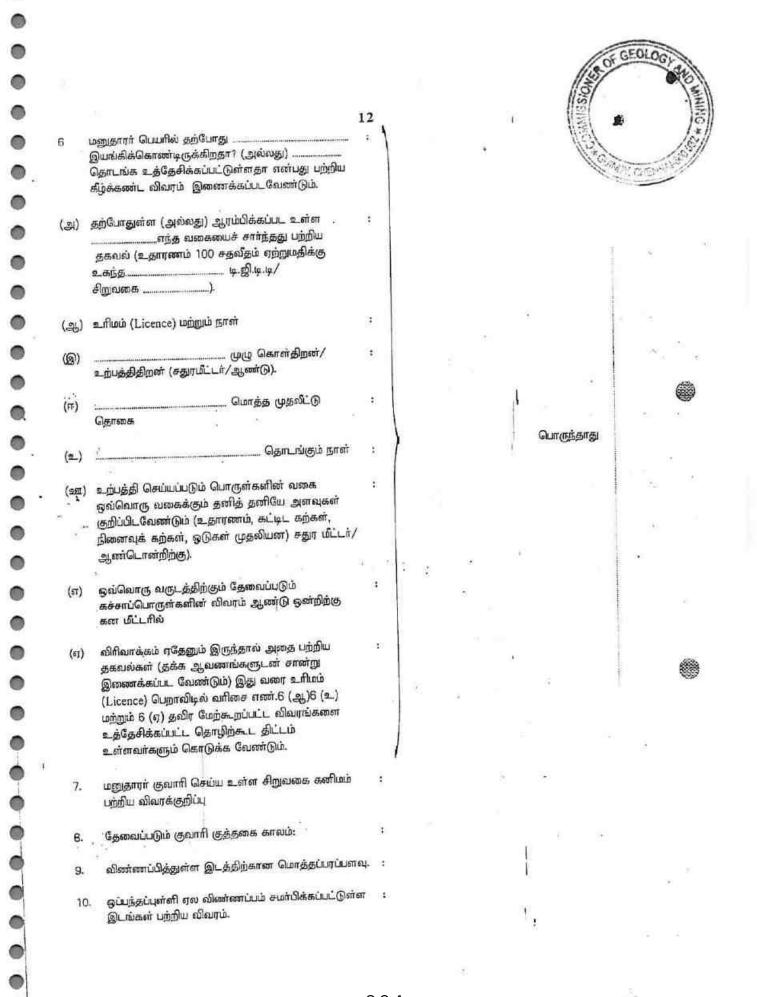
1

- மனுதாரர் நாளது தேதி வரை வருமானவரி விவர à 9 அறிக்கை சமர்பித்து விட்டாரா என்பது பற்றிய விவரம்.
- விண்ணப்பதாரருக்கு விதிக்கப்பட்ட வருமான வரியை : 1 al செலுத்தி விட்டாரா என்பது பற்றிய விவரம்.
 - 1961-ஆம் ஆண்டு வருமாளவரிச் சட்டபடி Q சுயமதிப்பீடு செய்ததின் அடிப்படையிலும் (அல்லது) மத்திய அரசின் மற்ற அறிவிப்புகளின்படியும் வருமான வரி செலுத்தப்பட்டுள்ளதா என்பது பற்றிய விவரம்.

சுரங்கக் குத்தகைக்கான சுரங்க வரி (அ) நிலுவையின்மைச் சான்றிதழ் இணைக்கப்பட்டுள்ளதா?

(ஆ) விண்ணப்பத் தேதியில் விண்ணப்பதாரர் குவாரி / : சுரங்கக் குத்தகை ஏதும் வைத்திராவிடில் அதற்கான உறுதிமொழி சான்றாவணம் இணைக்கப்பட்டுள்ளதா?

138C/10 (@) 8. Qau. 35-4.





மாவட்ட அரசிதழ் சிறப்பு வெளியீடு குவாரி பட்டியல் வ.எண்.

1

0

000000

۲

0

0

۲

۲

0

۲

0

QLU:

נהתנה:

மாவட்டம் வட்டம் கிராமம் .

2

13

3

.

4

11. குவாரி செய்யும் பொருட்டு குத்தகை முறையில் மேற்கண்ட இடத்தைப் பெறவேண்டிய மனுதாரர் கேட்கும் அதிகபட்ச ஒப்பந்தபுள்ளி தொகை (மேற்படி தொகையை என்ணால் மற்றும் எழுத்தால் எழுதவும்).

12 மாநிலத்தில் உள்ள மாவட்ட வாரியாக கனிம வாரியாக விண்ணப்பதாரர் / ஏலதாரர் நேரடியாகவோ அல்லது பங்குதாரராகவோ தொடர்புள்ள குவாரிகள் பற்றிய விவரங்கள் [அனுபவத்திலிருக்கும் குவாரி குத்தகை அனுமதி பற்றி விவரம், ஏற்கனவே விண்ணப்பித்து இதுவரை அனுமதி வழங்கப்படாத குவாரி குத்தகை அனுமதி பற்றிய விவரம், தற்போது உடனிகழ்வாக விண்ணப்பிக்கும் குவாரி குத்தகை அனுமதி விவரம், ஆணை உறுதி வாக்குமூலம் (அபிடவிட்) மூலம் தெரிவிக்க வேண்டும்].

 விண்ணப்பதாரரால் சமா்பிக்க விரும்பும் ஏனைய தகவல்கள் ஏதேனும் இருப்பின் அதன் விவரம்.

நான்/நாங்கள் இதன் மூலம் உறுதிப்படுத்துவது என்னவென்றால், மேற்கூறப்பட்ட அனைத்து தகவல்களும், சமர்பிக்கப்பட்ட ஆவணங்கள் சரியானது என்றும், மாவட்ட வன அலுவலர், (அல்லது) மாவட்ட ஆட்சியர் (அல்லது) அரசாங்கம் கேட்கும் அனைத்து தகவல்கள் மற்றும் காப்புத் தொகையையும் சமர்பிக்கின்றோம் என்று உறுதி கூறுகிறேன்/கூறுகின்றோம். குவாரி குத்தகை வழங்குவது குறித்து குவாரி பணி சம்பந்தமான அனைத்து நிபந்தனைகளையும் 1959-ஆம் ஆண்டு சிறுவகைக் கனிமச் சலுகை விதிகளில் குறிப்பிட்ட அனைத்து நிபந்தனைகள் மற்றும் சட்ட விதிகளையும் நான்/நாங்கள் நன்றாக அறிந்து கொண்டோம் என்று இதன் மூலம் தெரிவித்து உறுதி அளிக்கின்றோம்.

தங்கள் உண்மையுள்ள,

விண்ணப்பதாரர் கையொப்பம்.

ANNEXURE-



Letter No.901/MME.2/2021 - 1 , Dated 26.02.20

Industries (MME.2/ Spep

Secretariat, Chennar - 600 009

From

Thiru N. Muruganandam, I.A.S., Principal Secretary to Government.

To

۲

0

0

0

0

0

0

Tmt.M.Sadhana, No.2/A2, 3rd Cross, Gopalakrishna Colony, Krishnagiri - 635001.

Sir,

- Sub: Mines and Minerals Minor Mineral Colour Granite Jagadevipalayam Village – Bargur Taluk – Krishnagiri District – S.F.No.366 (Part) – Over an extent of 1.87.0 hectares of Government Poramboke land – Highest tender amount offered by Tmt.M.Sadhana, Krishnagiri – Precise Area Communicated – Balance Lease Amount – Approved mining Plan and Environmental Clearance – Called for.
- Ref: 1. Krishnagiri District Gazette Extraordinary issue in English No.20 and Tamil No. 35 dated:09.10.2020.
 - Application of Highest Tender of Tmt. M.Sadhana, Krishnagiri on 07.11.2020.

3. Proposal of the District Collector, Krishnagiri, in file V No.1049/2020 (Mines), dated 03.12.2020.

 From the Commissioner of Geology and Mining, File Rc. No.6943/MM4/2020, dated: 22.01.2021 and 08.02.2021.

I am directed to state that in the references third and fourth cited, the District Collector. Krishnagiri and the Commissioner of Geology and Mining have recommended to declare you as Successful tenderer and to grant quarry lease for quarrying of Colour Granite over an extent of 1.87.0 hectares of Government Poramboke land in S.F.No.366 (Part) in Jagadevipalayam Village of Bargur Taluk, Krishnagiri District for a period of 20 years under rule 8-A of the Tamil Nadu Minor Mineral Concession Rules, 1959.

//p.t.o//

I am directed to declare you as successful tenderer to grant quarry lease for quarrying of Colour Granite over an extent of 1 3.0 hectares of Government Poramboke land in S.F.No.366 (Part) in Jagadevipalayam Village of Bargur Taluk, Krishnagiri District for a period of 20 years under rule 8-A of the Tamil Nadu Minor Mineral Concession

EMNAL-6

-2-

2.

0

0

۲

0

0

0

0

Rules, 1959 subject to the outcome of W.P.No.18317 of 2020 and W.P.No.16060/2020 and W.M.P.No.19999 of 2020. The District Collector shall comply with the directions of the Hon'ble High Court of Madras in W.P.No.18317 of 2020 and W.P.No.16060/2020 and W.M.P.No.19999 of 2020 and undertake the activities mentioned in para 3 below strictly in compliance with the directions of the Hon'ble High Court of Madras.

13. In this connection, I am directed to request you to remit the balance lease amount of Rs.2,05,00,000/- in the District Treasury concerned and to submit the original challan to Government within a period of one month from the date of this communication and to submit the approved Mining Plan as per Rule 12 of Granite Conservation and Development Rules, 1999 through the Commissioner of Geology and Mining to Government within the period of 3 months from the date of receipt of this communication as per Rule 8-A(8)(a)(ii) of the Tamil Nadu Minor Mineral Concession Rules, 1959 and also to produce Environmental Clearance obtained from the Competent Authority for the above said area as per the conditions stipulated in the prescribed Act and Rules in addition to the following conditions:-

- 1) A safety distance of 7.5 meters should be provided to the adjacent patta lands and should not cause any hindrance to them while quarrying and transportation.
- A safety distance of 10 meters should be provided to the 2) Government Poramboke land in S.F.No.366(P) on the western side of the lease area and to the Government land in S.F.No.10(P) of Pasinayanapalli village on the Northern side of the lease area.
- All conditions stipulated in the District Gazette Extra ordinary 3) notification English No.20 and Tamil No. 35 dated 09.10.2020 should be adhered by the Tender applicant.
- 4) Environmental clearance should be obtained from the State Level Environmental Impact Assessment Authority before grant of guarry lease as per rule 42 of the Tamil Nadu Minor Mineral Concession Rules, 1959.
- 5) The applicant should fence the lease granted area with barbed wire before the execution of lease deed as follows: -
 - The pillar post shall be firmly grounded with concrete foundation of height not less than 2 meters with a distance between two pillars shall not be more than 3 meters.

The applicant shall incorporate the DGPS readings for the entire boundary Pillars of the area and the same should be clearly shown in the mining plan.

GEO

CHEMNAN

- A soft copy of the digitized map with DGPS readings should be submitted in the CD form to the Assessment Director (i/c), Krishnagiri.
- 6) The District Administration and Geology and Mining Department should ensure the conditions imposed in G.O.(Ms). No.79, Industries Department, dated 06.04.2015.

-3-

- 7) As per Rule 12(V) of Minerals (other than Atomic & Hydrocarbons Energy Minerals) Concession Rules, 2016, the applicant shall at her own expenses erect, maintain and keep in repair all the boundary pillars.
- The applicant should use mild explosives during quarrying.
- Child Labourers should not be engaged in quarry works.
- If any violation is found during quarrying operation, the penal provisions of the Tamil Nadu Minor Mineral Concession Rules, 1959 and other rules and act in force will attract.
- 11) The applicant should ensure that while starting the quarry work, all the quarry workers working under her control are registered in the Labour Welfare Board and also enrolled in the ongoing insurance scheme.
- 12) The District Collector, Krishnagiri shall obtain a sworn-inaffidavit from the applicant containing the above conditions before execution of lease deed and also ensure that the instructions issued in Government Letter No.12789/MMB2/ 2002-7, Industries Department, Dated: 9.1.2003 are complied with.
- 13) The grant of quarry lease to the applicant in the applied area will be based on the Judgment of Hon'ble High Court of Madras in W.P.No.18317 of 2020 and W.P.No.16060/2020 and W.M.P.No.19999 of 2020.

Yours faithfully,

24.2.2001

· Copy to:

0

۲

0

0

0

0

0

0

0

0

•

0

۲

0

0

0

0

۲

0

0

00000

۲

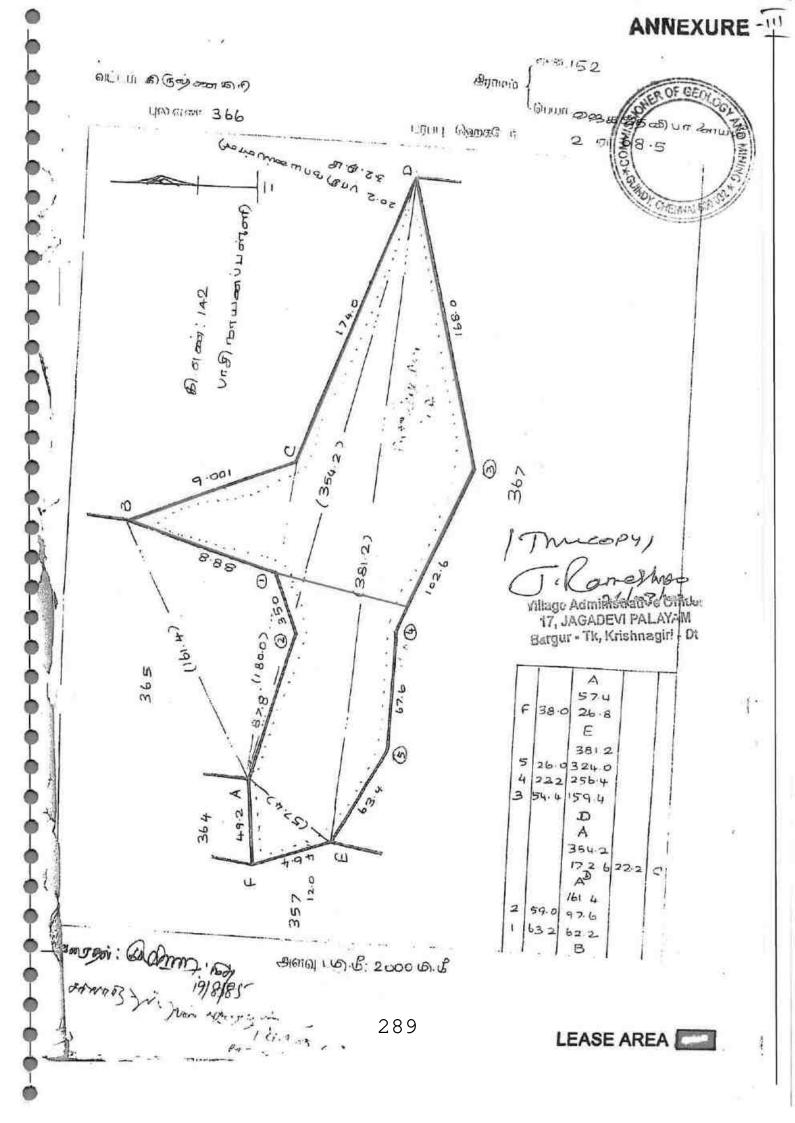
0

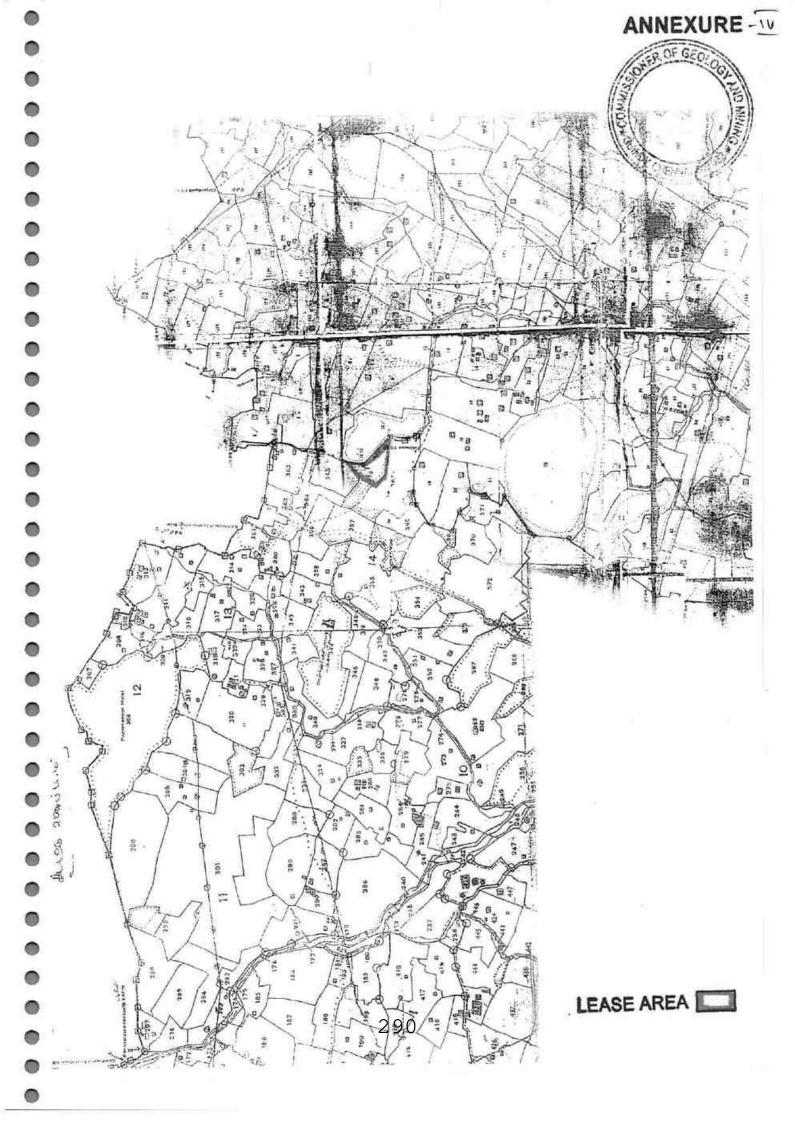
۲

for Principal Secretary to Government

- The Commissioner of Geology and Mining, Guindy, Chennai –600.032.
- ✓ The District Collector,

Krishnagiri. (for necessary followup action)







View A-Register Extract

District Name Taluk Name Village Name Survey No. Subdiv No. Old Survey No. Part Govt/Pri Soil Type(Pri-Sec) Soil Class Land Type Tax per Hectare Area(Hect-Ares) Total Tax Patta No. Remarks

0

0

Krishnagiri BARGUR JEGADEVIPALAYAM 366 366 P Government 0---0 Tharisu 0.0 2-68.50 0.0 0



R OF GEO

1010

1. 12B

<u> எமிற்றாடுவனத்துர</u>ை

STURIO

ניתגלווא ביום

•

0

0

日本には、日本市法学のなどはないので

•

۲

தகு பக் எஸ். மீல்கி இல்ல. வகையில் காப்பாளர். மத்திலி ஒருர் - 635 110. தொணைப்பி எண். 04344-262259. டெறுதல் மாவட்ட ஆட்சித் தலைவர், விருஷ்ணகிரி மாவட்டம், விருஷ்ணகிரி

வால் பெறவோ

5.6.1 cm 5279/2019-srd 15rd 27.11.2019

லு விகார கருட்டி கார்த்திகை 11. திருவர்களாக ஆல்(இ 2050)

MIN,

Quercier

. களிமங்களும் குவாரிகளும் – சிறுகணயம் – சிரானைட் கற்கள் – கிருஷ்ணகிரி மாவட்டத்தில் அரசு புறம்போக்கு நிலங்களில் உள்ள கிராணைட் சுற்கள் வெட்டியெடுக்க டெண்டருடன் இணைந்த ரலமுறையில் குலாரி குத்தகை வழங்குதல் குறித்து வனத்துறையின் தடையின்லைச் சான்று கோருதல் – வனத்துறை நோக்கிலான கருத்து தெரிவித்தல்–தொடர்பாக.

ບກຳສະດ

 மாவட்ட ஆட்சித் தலைவர், கிருஷ்ணகிரி மாவட்டம் ந.க.எண். 90/2017/களிலம் நாள்.20.05.2019.



 வனச்சாக அலுலன், தேன்கமில்லோட்டை சரகம் ந.வாண் 178/2019 காள் 13 11.2015.

 வனச்சரக அழுவலர், விருண்டி களி காகம் ரு.சு.எண்.560/2019 நாள்.25 பிரு.சு.

பார்வை 1–ல் கண்ட கிகுஷ்ணகிரி மாவட்ட ஆக் சக் தலைவர் அவர்களது கடிதத்தில், கிருஷ்ணகிரி மாலட்டத்தில் உள்ள அரசு புறம்பேக்கு மலங்களில் கிறாண்ட் கற்கள் வெட்டி எடுக்க டெண்பர் / பொது ஏலம் ரூடில் குத்தகைக்கு வருக்கு கைத்துறை நோக்கிலான கருத்து மற்றும் வளத்திறையில் தடைகிலாம் சான்று வருக்க பேல்கடி கேப்கப்பட்டுள்ளது.

மேற்படி மலு மீது நடவடிக்கை எடுக்கும் பொருட்டு, கிருஷ்வாகிரி வனச்சரக அஜுவரால் 25.11.2019ந்தேதியும் மற்றும் தேவ்கவிங்காட்டை வனச்சரசு அலுவலரால் 18.11.2019ந்தேதியும் சரசு பண்வாளர்களுடன் தவங்கை மேற்கொண்டு அறிக்கை சமர்ப்பித்துள்ளனர்.

கிருஷ்ணகிர் மற்றும் ஆட்களிகோட்டை வடைவை ஆறுவலர்கள் அறிக்கைகளின் அப்படையில், கிரானைட் கற்கள் வெட்டி எடுக்க டென்பர் / பொது ஏலம் மூலம் குத்தகைக்கு வரங்க அனுமதி கோரிடின்ள பகுதிகளை வள உயிரின் பரிப்பானால், ஏரசு பணியாளர்களுடன் தணிக்கை செய்யப்பட்டதில், எற்றுக்கு அட்டவலை டுல் உள்ள குவளிய் பகுதிகளுக்கு திரானைட் கற்கள் வெட்டி எழுக்க டால்பர் / பெழுப்பு பிற் குக்கைக்குவிட கீழ்கண்டவாறு இல்லறையைகத்தின் கருத்து புரியப்படுகில் கிராணைட் கற்குவாரி குத்தகை வழங்க ஒப்பந்தம் செய்வதற்கு (புக்கு deed agreement) முன்பு ஒவ்வொரு குவாரிப் பகுதிக்கும் தளித்தளியாக வளத்துகையின் நிபந்தனை மற்றும் குறிப்புகளுடன் முன் அனுமதி பெற்றப்பின் குவாரிப் பணி செய்யு^{1.5} பணி ஆணை (Work order) வழங்கப்பட வேண்டும்

۲

۲

۲

۲

۲

0

0

0

۲

0

۲

0

0

0

۲

0

۲

۲

0

۲

.

۲

0

0

۲

0

۲

·i)

ii)

(iii)

காவேரி வடக்கு வன உயிரின சரணாலயத்திற்கான Eco Sensitive Zone எல்லை நிர்ணயம் செய்ய பிரோபிக்கப்பட்டு ஆணை எதிர்நோக்கியுள்ள சூழலில், மேற்படி கிரானைட் கற்குவாரி குத்தகை கோரும் புலங்கள் காவேரி வடக்கு வன உயிரின சரணாலய எல்லையிலிருந்து 10 கி.மீ–க்குள் அமைந்திருப்பின் தேசிய வன உயிரின வாரியத்தின் முன் அனுமதி (National Board for Wildlife) பெறப்பட வேண்டும்.

மலைதன பாதுகாப்பு பரிந்துரை குழு (Hill Area Conservation Authority)–ன்படி அறிவிக்கை செய்யப்பட்ட கிராம எல்லைக்குள் கற்குவாரி பணி செய்ய அனுமதி கோரியுள்ள புலங்கள் அமைந்திருப்பின், மலைதள பாதுகாப்பு பரிந்துரை குழு (Hill Area Conservation Authority)–ன் கீழ் முன் அனுமதி பெறப்படவேண்டும்.

- iv) கிரானைட் கற்கள் வெட்டி எடுக்க டெண்டர் / பொது ஏலத்தில் குத்தகைக்குவிட அனுமதி கோரும் புலங்கள் வருவாய்த்துறை ஆவணங்களில் "**காடு" என** வகைப்படுத்தப்பட்ட புலங்களில் கற்குவாரிப் பணிசெய்ய அனுமதிக்கக் கூடாது.
- v) கிரானைட் கற்கள் வெட்டி எடுக்க டெண்டர் / பொது ஏலத்தில் குத்தகைக்குவிட அனுமதி கோரும் புலங்கள் தமிழ்நாடு வனச்சட்டம் 1882–ன் பிரிவு 4 மற்றும் 16-ன் கீழ்காப்பு நிலம் / காப்புக்காடு என அறிவிக்கை செய்யப்பட்ட புலங்களாக இருத்தல் கூடாது.
- vì) கிரானைட் கற்கள் வெட்டி எடுக்க டெண்டர் / பொது ஏலத்தில் குத்தகைக்குவிட அனுமதி கோரும் புலங்கள் தமிழ்நாடு வனச்சட்டம் 1882–ன் பிரிவு 26–ன் கீழ் அறிவிக்கை செய்யப்பட்ட புலங்களாக இருத்தல்கூடாது.
- vii) கிரானைட் கற்கள் வெட்டி எடுக்க டெண்டர் / பொது ஏலத்தில் குத்தகைக்குவிட அனுமதி கோரும் புலங்கள் காப்புக்காட்டின் எல்லைக்கு அருகில் அமைந்திருப்பின், Standing Orders of the Board of Revenue- volume – 1 Section III, Sub-Section 38 (III) வருவாய் வாரிய நிலை ஆணை தொகுப்பு 1, பிரிவு 3, உட்பிரிவு 38 (III)–ன்படி காப்புக்காட்டிற்கு அருகில் உள்ள நிலத்தில் இதர பயன்பாட்டிற்கு உட்படுத்த காப்புக்காட்டிற்கு அருகில் உள்ள நிலத்தில் இதர பயன்பாட்டிற்கு உட்படுத்த நடவடிக்கை மேற்கொள்ளப்படும் போது காப்புக் காட்டின் எல்லையிலிருந்து குறைந்தபட்சம் 60 மிட்டர் (3 Chain) தொலைவிற்கு அப்பாற்பட்டிருக்க வேண்டும் என்ற நிபந்தனையை கடைபிடிக்கப்பட வேண்டும்.
- நபந்தனை வி கைட்குர்கள் குடைக்குக்கை viii) அரசாணை (நிலை) எண்.79 தொழில் (கனிமம் 1) துறை நாள்.06.04.2015–ல் குறிப்பிட்டுள்ள நிபந்தனைகளை மாவட்ட நிர்வாகம் / கனிம வளத்துறை கவனத்தில் கொள்ளவேண்டும்.

அட்டவனை - 1

E GEO

15N

ர்களட் கற்கள் வெட்டி எடுக்க டெண்டருடன் இணைந்த எல்முறை வழங்க பரிந்தின் செய்யப்படும் குவாரிப் பகுதிகள் வியாம்

deed

۲

0

0

۲

۲

۲

۲

۲

۲

۲

۲

0

0

0

۲

0

SI.	/ Taluk	Village	Survey Number	Propoed area (In Ha)
1	BARGUR	PASINAYANAPALLI	10(P)	3.69.0 V
21	BARGUR	MODIKUPPAM	121(P) V	2.85.0
3	BARGUR	SHOOLAMALAI	333(P)	2.00.0 •
4	BARGUR	IKONDAM- KOTHAPALLI	337/1(P) Bit 2	2.54.0 V
5	BARGUR	PULIGUNDA	345(P) BIT-1	1.67.0 V
6 V	BARGUR	PULIGUNDA	345(P) BIT-2	1.78.0
7.	BARGUR	JAGADEVIPALAYAM	366(P)	1.87.0
8	BARGUR	PASINAYANAPALLI	73(P)	4.25.0 V
9	BARGUR	GUTTUR	309(P) V	2.50.0 V
10	BARGUR	GUTTUR	362/1(P) BIT-1 V	1.02.0 V
11	BARGUR	GUTTUR	362/1(P) BIT-2	1.62.0
12	BARGUR	GUTTUR	397/1 & 404/1	2.80.0 V
13	POCHAMPALLI	NAGOJANAHALLI	609A(P) BIT-1 V	2.92.0 🗸
14	POCHAMPALLI	NAGOJANAHALLI	609A(P) BIT-2	4.10.0 V
15		NAGOJANAHALLI	609A(P) BIT-3	3.23.0 √
16		NAGOJANAHALLI	609A(P) BIT-4	1.80.0 ∨
17	Ut NESS AUTOMOTION CONTACT	NAGOJANAHALLI	609A(P), BIT-5	. 1.54.0 🗸
18	In the second second second second	IRUDHUKOTTAI	1160	3.06.0

கீழ்கண்ட அட்டவணை 2–ல் குறிப்பிடப்பட்டுள்ள பகுதிகளில் குவாரிப் பணி செய்ய ெண்டருடன் இணைந்த ஏலமுறையில் விடுவதை தற்போது நிறுத்திவைக்கலாம் என்பதை தெரிவித்துக்கொள்கிறேன்.

211 อเลออสา - 2

<u>கீழ்கண்ட பகுதிகளில் கிரானைட் கற்கள் வெட்டி எடுக்க டெண்டருடன் இணைந்த ஏலமுறை</u> விடுவதை தற்போது நிறுத்திவைக்கலாம்

Taluk	Village	Survey Number	Propoed area (in Ha)
	Concernant en router son sons	NOTICE VEHICLES	

SI. No.	Taluk	Taluk Village		Propoed area (In Ha)	
1	BARGUR	MODIKUPPAM	143/2(P)	1.60.0	
2	BARSUR IKONDAM- 337/1(P) Bi KOTHAPALLI		337/1(P) Bit 1	2.96.0	
3	POCHAMPALLI	NAGOJANAHALLI	642(P)	1.00.0	
4	UTHANGARAI	KUNNATHUR	220/1 & 220/2	1.89.0	

			007	1.62.0
T		HANUMANTHA- PURAM	287	1.62.0
6	DENKANIKOTTAI	HANUMANTHA-	288/4	
-	DENKANIKOTTAL	THAVAKARAI	348(P) BIT-1	2.50.0
8	DENKANIKOTTAL		348(P) BIT-2	2.50.0
9	DENKANIKOTTA		348(P) BIT-3	ு வர் டெண்டர் / செ

۲

•

0

0

0

0

0

•

•

0

۲

• • • • • •

0

0

0

0

0

மேற்கண்ட அட்டவணை 1–ல் கண்ட இணங்களுக்கு மட்டும் டெண்டா / மொது எலத்தில் குத்தகைக்குவிட மட்டுமே தடையில்லாச் சான்று தற்போது அளிக்கப்படுகிறது. ஒவ்வொரு குவாரிப் பகுதிகளுக்கும் வனத்துறையின் மூலம் தனித்தனியாக தணிக்கை வேற்கொண்டு அதற்கேற்ப சட்ட திட்டங்களுக்கு உட்பட்டு, மாண்புமிகு உச்சநீதி மன்ற வேற்கொண்டு அதற்கேற்ப சட்ட திட்டங்களுக்கு உட்பட்டு, மாண்புமிகு உச்சநீதி மன்ற ஆணைகளை கடைபிடிக்க (Compensatory planting), மனித – வன விலங்கு மோதல்கள் மற்றும் மாசு கட்டுப்பாடு போன்றவற்றை கருத்தில்கொண்டு வனத்துறையின் கருத்துகள் மற்றும் நியந்தனைகளை பெற ஒவ்வொரு குத்தகைக்கும் தனித்தனியாக விண்ணப்பிக்க வேண்டும் என்பதை அன்புடன் தெரிவித்துக்கொள்கிறேன்.

தங்கள் அன்புள்ள, ஒம்/–தீபக் எஸ். பில்கி, வனஉயிரின காப்பாளர், ஒசூர் வனக்கோட்டம்.

112.15.2.111

Plulie



OF GE

PHOTOCOPY OF THE APPLIED LEASE ARE

۲

۲

0

۲

۲

۲

0

۲

•

0

•

۲

۲

•

۲

0

0

۲

•

•

0

۲

0

۲

۲

•

•

•

۲

•

•

۲

۲

0

0

۲

•

Field photos in respect of Colour granite quarry lease in S.F.No : 366(Part) of Government Poramboke land, over an extent of 1.87.0 hectares of Jagadovipalayam village, Bargur Taluk, Krishnagiri District, Tamil Nadu State belongs to Tmt.M.Sadhana.,



Fig.1 Photographs showing DGPS Survey of the base point



Fig.2 Photographs showing DGPS Survey of the rover unit



•

•

•

•

•

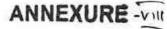
•

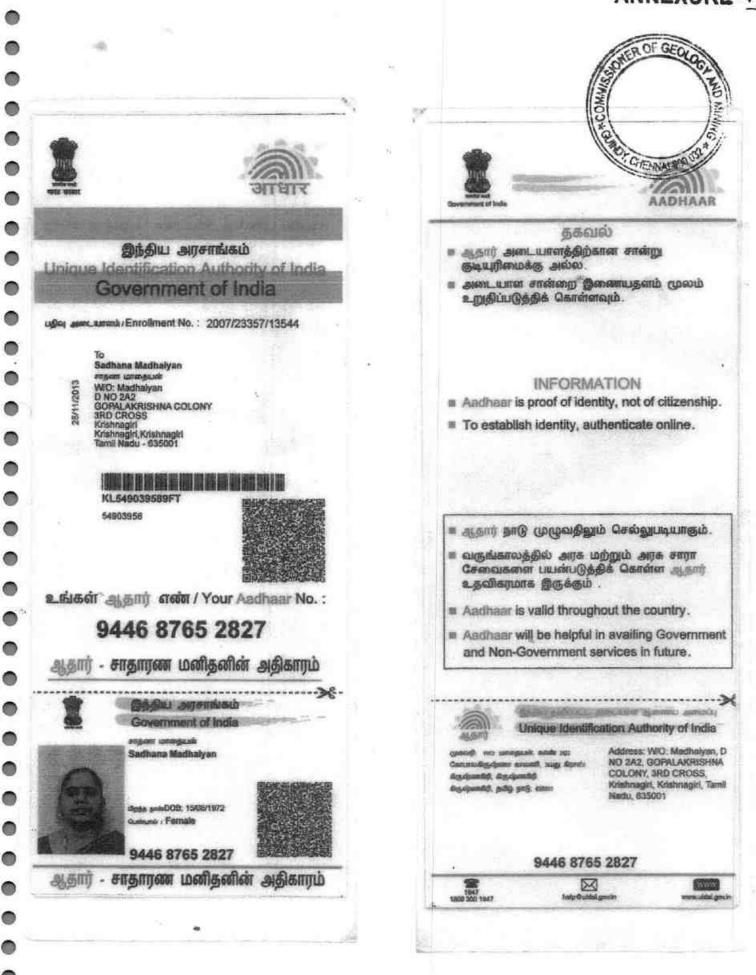
•


Fig.3 Photographs showing general view of the applied lease area



Fig.4 Photographs showing outcrops well exposed in the applied lease area







अर्हता प्राप्त व्यक्ति के रूप मेंमान्यता प्रमाण पत्र (खनिज रियायत नियमावली, 1960 के नियम 22सी के तहत) CERTIFICATE OF RECOGNITION AS QUALIFIED PERSON (Under Rule 22C of Mineral Concession Rules, 1960)

श्री एस. करुपण्नण, मॉग्गनीकाडू, मुत्तमंपटटी पोस्ट, बोम्मीडी वयॉ, ओमलूर तालुक, सेलम डीस्टीक्ट, तमिलनाडू – 635 301, जिनका फोटो और हस्ताक्षर ऊपर दिया हुआ है, तथा जिनहोंने अपनी अर्हता और अनुभव का संतोष जनक साक्ष्य दिया है, को खनन योजना तैयार करने हेतु खनिज रियायत नियमावली 1960 के नियम 22सी के तहत अर्हता प्राप्त व्यक्ति के रूप में मान्यता प्रदान की जाती है।

Shri S. Karuppannan, Manganikadu, Muthampatty (Post), Bommidi (Via), Omalur Taluk, Salem District, Tamilnadu – 635 301, whose **Photograph and signature** is affixed herein above, having given satisfactory evidence of his qualifications & experience hereby **RECOGNISED** under Rule 22C of the Mineral Concession Rule. 1960 as a Qualified Person to prepare Mining Plans.

उनकीपंजीयन संख्या है His registration number is

۲

۲

۲

۲

0

۲

0

۲

۲

0

۲

۲

۲

۲

۲

۲

۲

۲

۲

۲

۲

۲

۲

۲

۲

۲

۲

RQP /MAS/263/2014/A

यह मान्यता 10 वर्षों की अवधि के लिए मान्यता है जो दिनांक 15.12.2024 को समाप्त होगी। This recognition is valid for a period of 10 years ending on 15.12.2024.

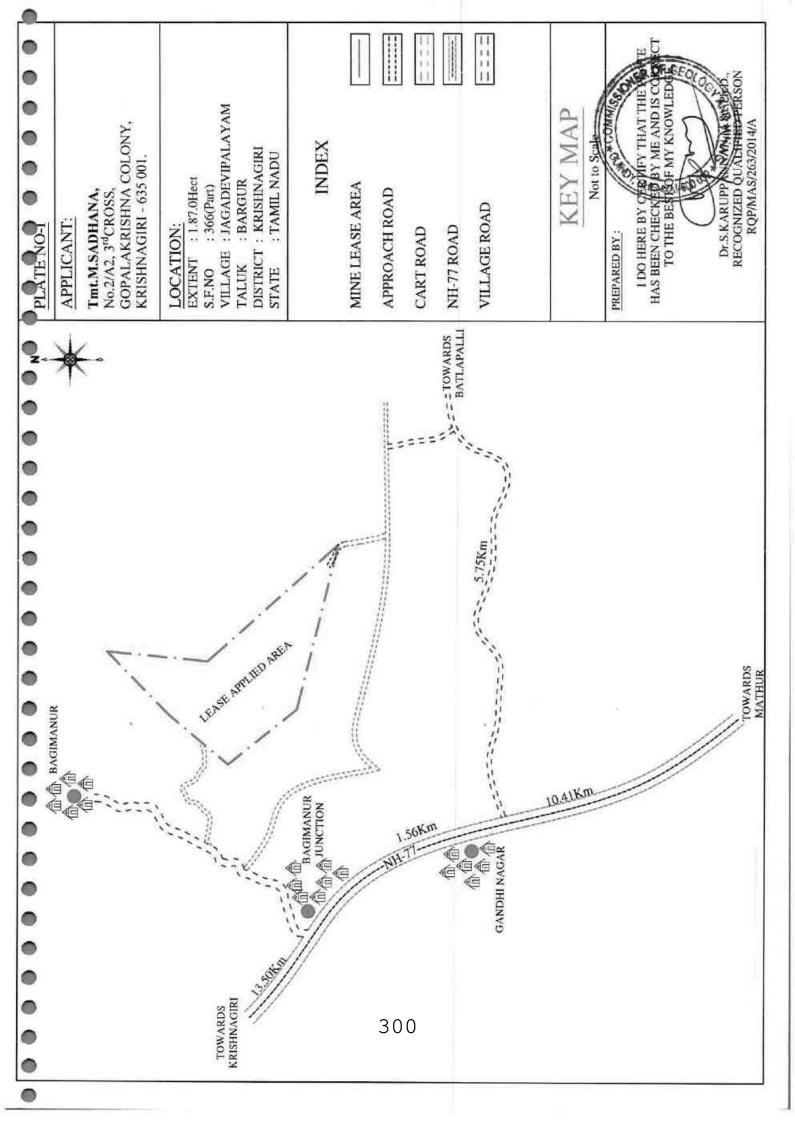
उनके द्वारा प्रस्तुत खनन योजना में गलत जानकारी / दस्तावेज पाए जाने की स्थिती में यह प्रमाण पत्र वापस लिया जाएगा / निरस्त किया जाएगा।

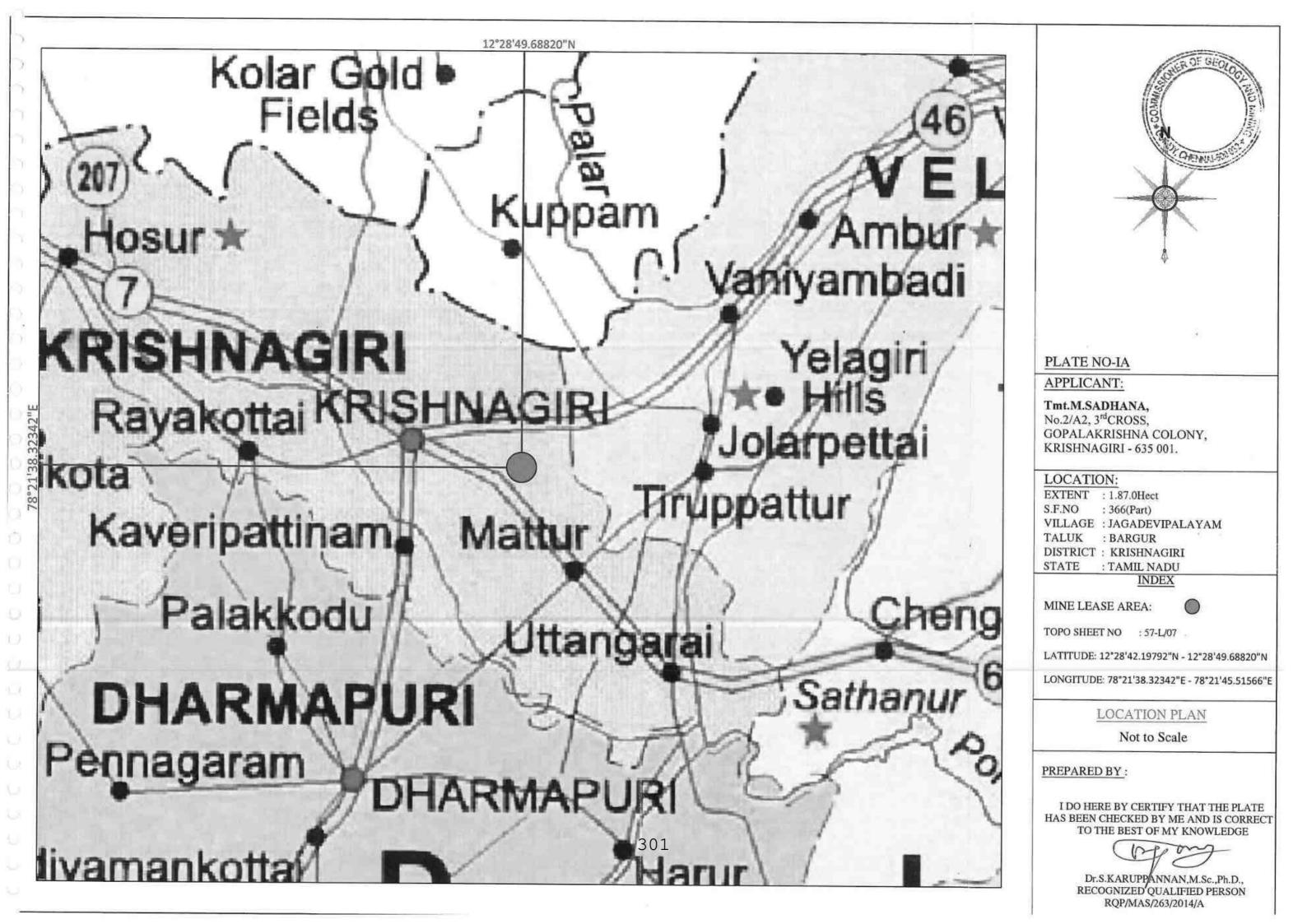
This certificate will liable to be withdrawn / cancelled in the event of furnishing the wrong information / documents in the Mining Plan submitted by him.

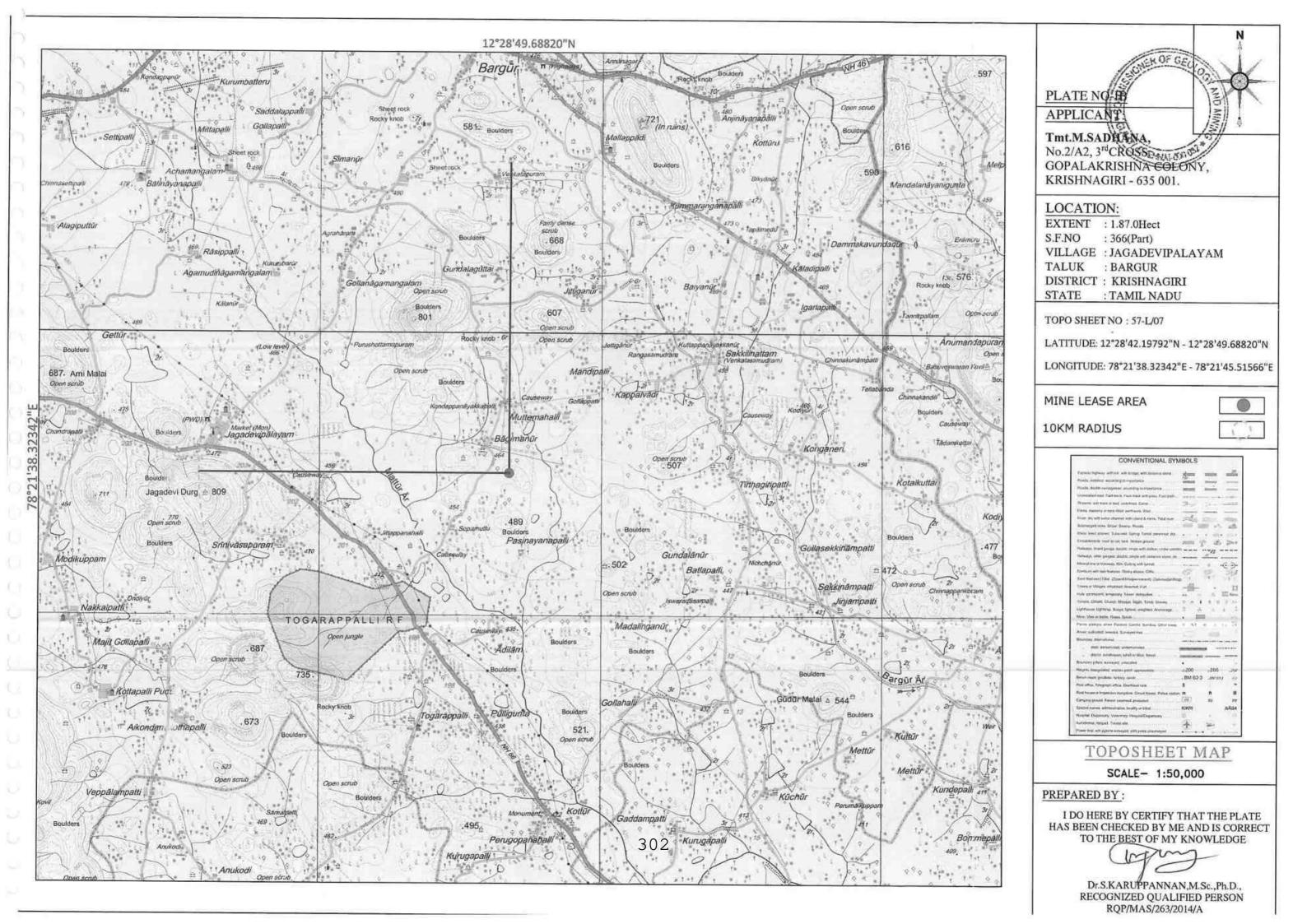
स्थान/ Place : Chennai दिनांक/ Date : 16.12.2014.

Jurail

क्षेत्रीय खाननियंत्रक / Regional Controller of Mines 299 भारतीय खानब्यूरो/ Indian Bureau of Mines चेन्नई क्षेत्र / Chennai Region



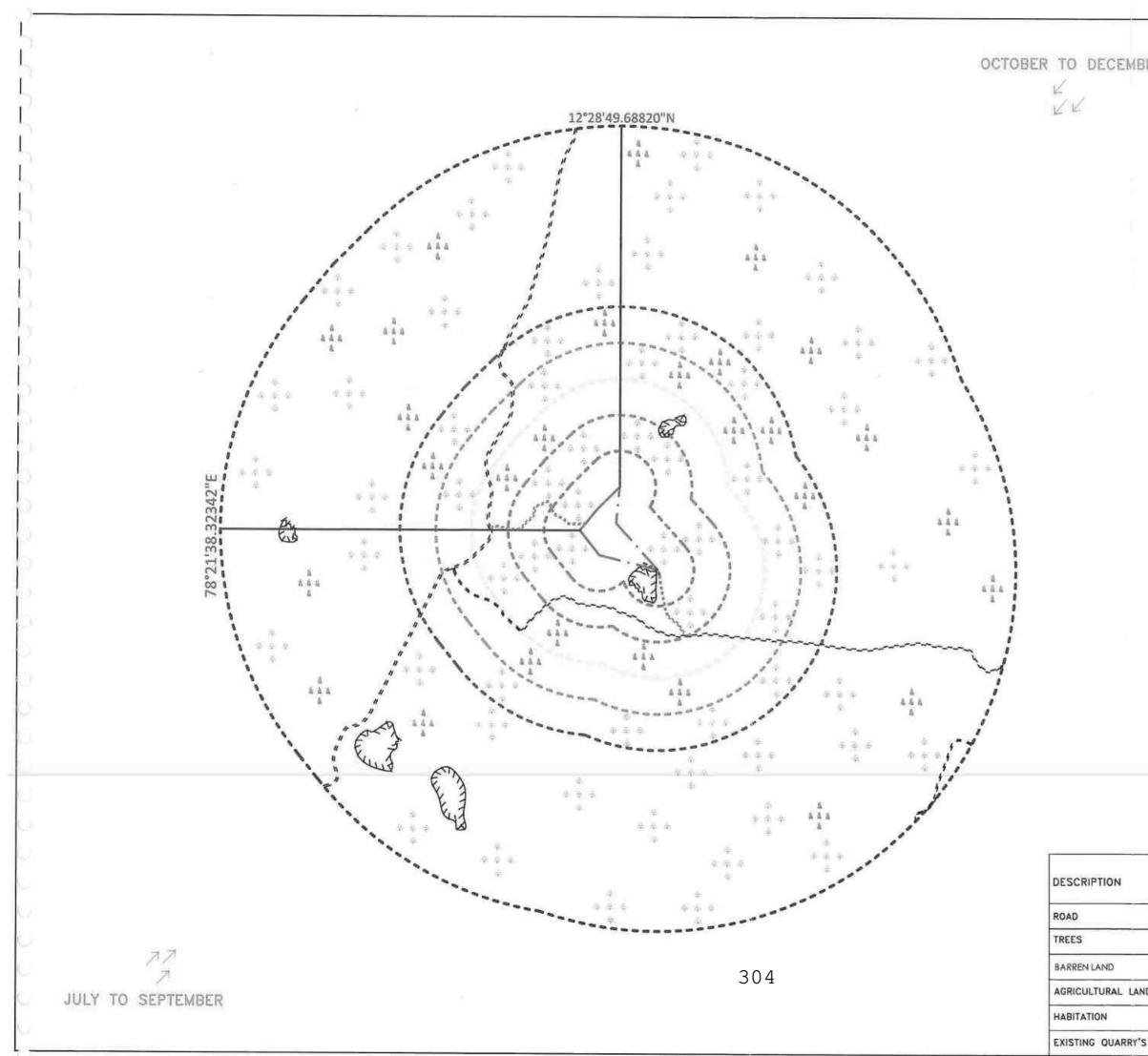




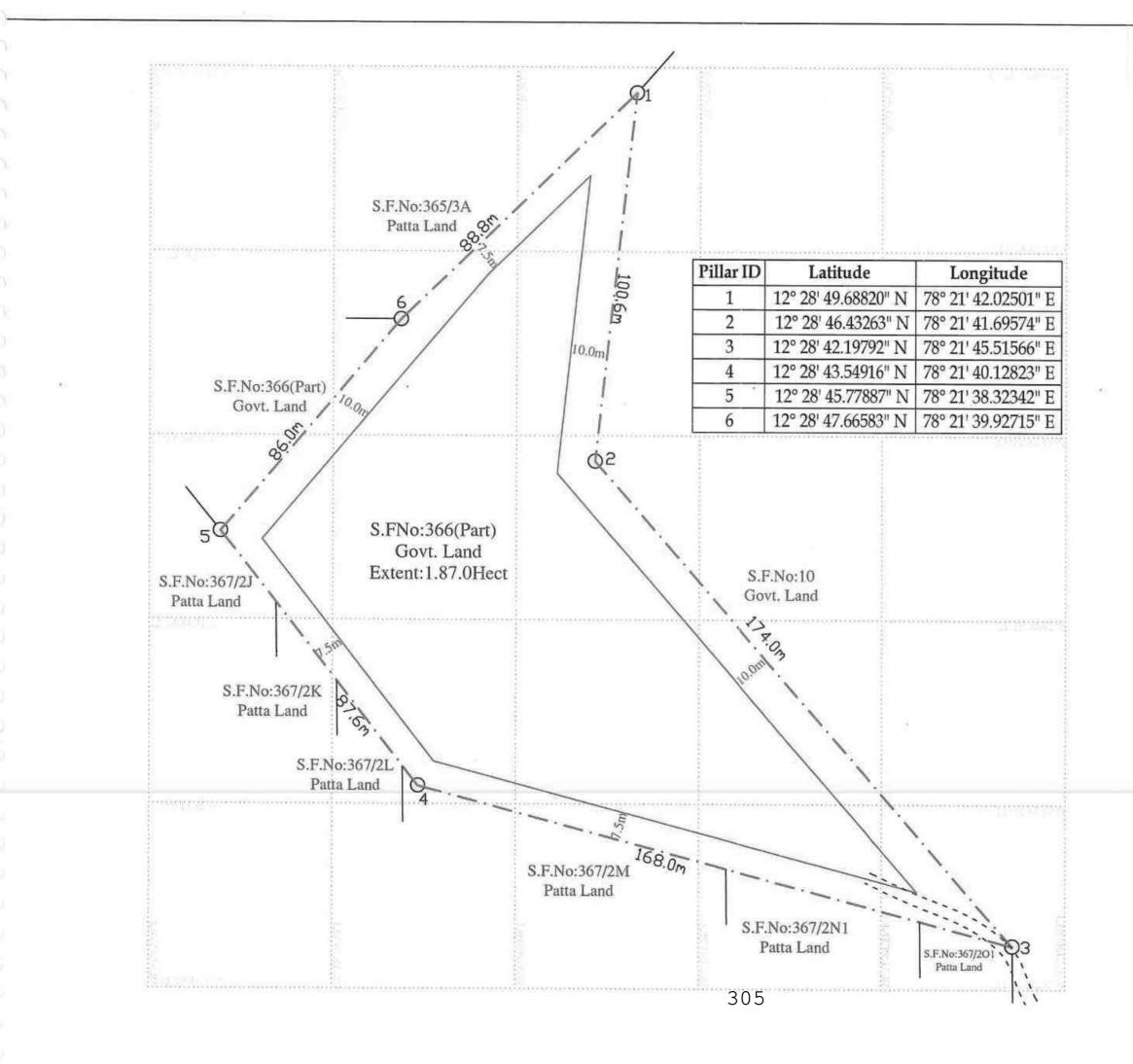


TOWARDS BAGIMANUR

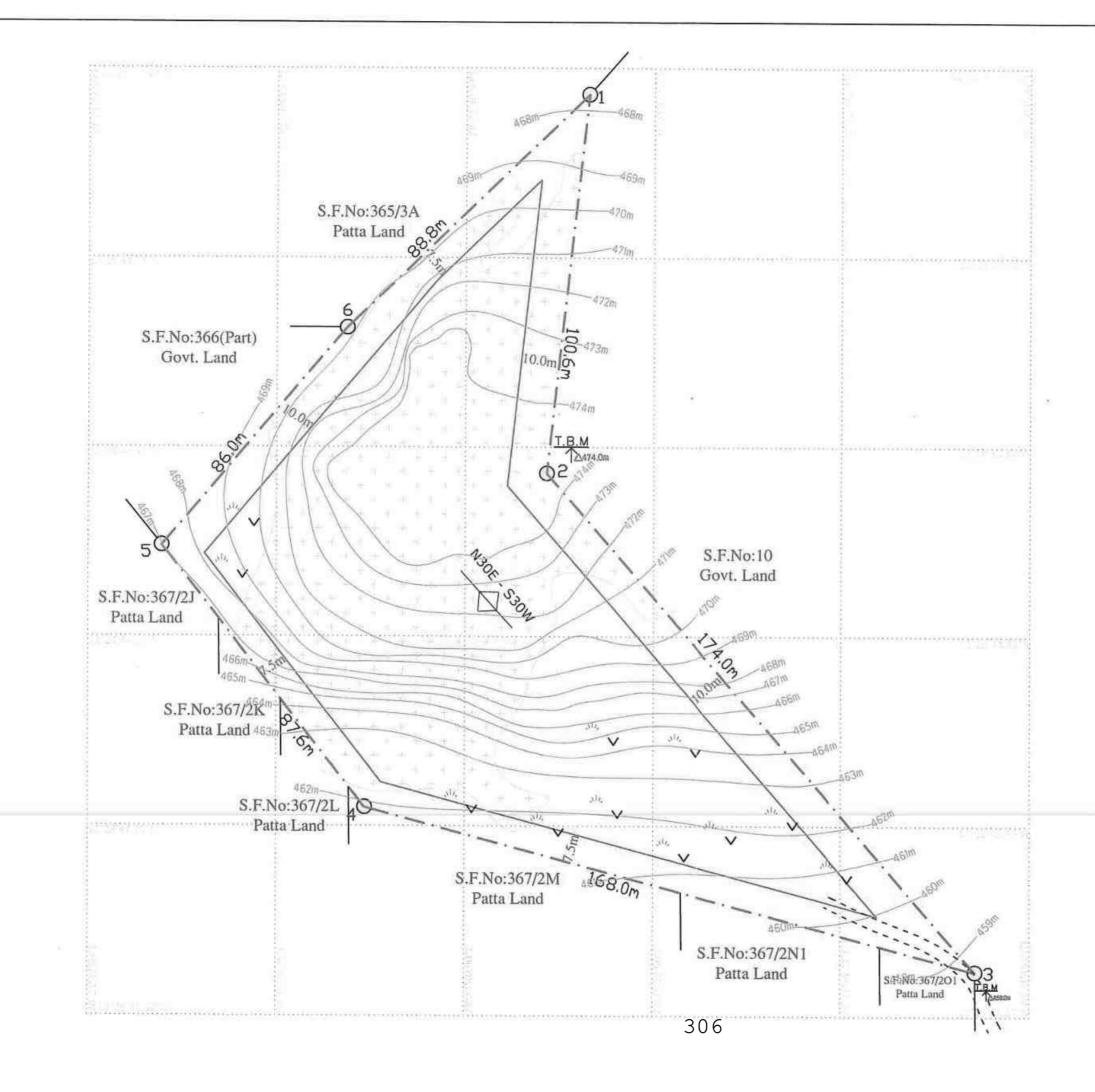
1	AND C	N
	PLATE NO-IC	
	Tmt.M.SADHANA No.2/A2, 3 rd CROSS, GOPALAKRISHNA COLON KRISHNAGIRI - 635 001.	
10-22-22-22-22-22-22-22-22-22-22-22-22-22	LOCATION: EXTENT : 1.87.0Hect S.F.NO : 366(Part) VILLAGE : JAGADEVIPALA TALUK : BARGUR DISTRICT : KRISHNAGIRI STATE : TAMIL NADU	YAM
	TOPO SHEET NO : 57-L/07	:*
27.5	LATITUDE: 12°28'42.19792"N - 1	2°28'49.68820"N
8	LONGITUDE: 78°21'38.32342"E -	78°21'45.51566"E
ilen.	INDEX	
	MINE LEASE AREA	
1	APPROACH ROAD	
	CART ROAD	
	VILLAGE ROAD	[]]]]
	100M RADIUS	(
	200M RADIUS	()
	300M RADIUS	
	400M RADIUS	\bigcirc
	500M RADIUS	0
	1000M RADIUS	0
	SATELLITE IMAGE F RADIUS SCALE- 1:10000	FOR 1KM
	PREPARED BY: I DO HERE BY CERTIFY TH HAS BEEN CHECKED BY ME A TO THE BEST OF MY KN Dr.S.KARUPPANNAN, RECOGNIZED QUALIFIE	ND IS CORRECT NOWLEDGE M.Sc., Ph.D., ED PERSON
	ROP/MAS/263/2014	VA I



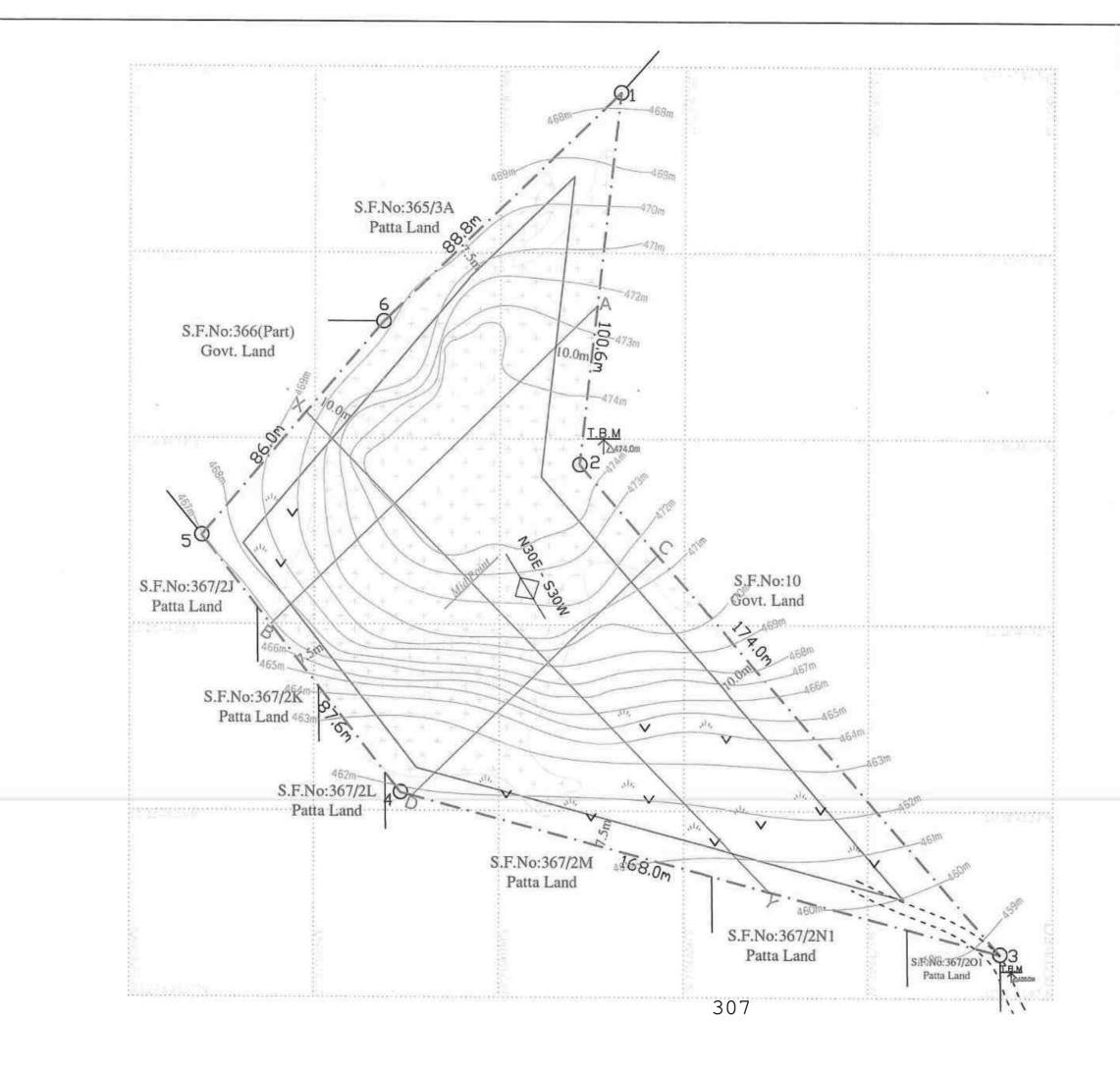
BEI	R	PLATE NO-ID APPLICANT Tmt.M.SADHAYA No.2/A2, 3"CROSS GOPALAKRISHNA COLONALIA SOPALAKRISHNA COLONALIA KRISHNAGIRI - 635 00T LOCATION: EXTENT : 1.87.0Heet S.F.NO : 366(Part) VILLAGE : JAGADEVIPALAYAM TALUK : BARGUR DISTRICT : KRISHNAGIRI STATE : TAMIL NADU TOPO SHEET NO : 57-L/07 LATITUDE: 12*28'42.19792"N - 12*28'49.68820"N LONGITUDE: 78*21'38.32342"E - 78*21'45.51566"E INDEX MINE LEASE AREA APPROACH ROAD CART ROAD VILLAGE ROAD 100M RADIUS 300M RADIUS 300M RADIUS 1000M RADIUS 1000M RADIUS 1000M RADIUS SHRUBS & TREES WIND DIRECTION EXISTING PIT
	AREA IN (%)	ENVIRONMENTAL AND LAND USE PLAN FOR IKM RADIUS SCALE- 1:10000
	05	PREPARED BY:
	15	I DO HERE BY CERTIFY THAT THE PLATE
	45	HAS BEEN CHECKED BY ME AND IS CORRECT TO THE BEST OF MY KNOWLEDGE
ND	20	67m
	8	Dr.S.KARURPANNAN,M.Sc.,Ph.D.,
s	7	RECOGNIZED QUALIFIED PERSON RQP/MAS/263/2014/A




 1					
N COMPALISON OF GEO	Solution 190				
PLATE NO-II					
APPLICANT:					
Tmt.M.SADHANA, No.2/A2, 3 rd CROSS, GOPALAKRISHNA COLONY, KRISHNAGIRI - 635 001.					
LOCATION: EXTENT : 1.87.0Hect S.F.NO : 366(Part) VILLAGE : JAGADEVIPALAYA TALUK : BARGUR DISTRICT : KRISHNAGIRI STATE : TAMIL NADU	М				
INDEX					
LEASE BOUNDARY					
SAFETY DISTANCE					
APPROACH ROAD	=====				
PILLAR STONES	0				
LEASE PLAN SCALE 1:1000					
Prepared By:					
I DO HEREBY CERTIFY THAT T HAS BEEN CHECKED BY ME AND TO THE BEST OF MY KNOW	IS CORRECT				
Dr.S.KARUPPANNAN,M.Sc. RECOGNIZED QUALIFIED PF RQP/MAS/263/2014/A	,Ph.D., ERSON				



	N OF GEOL N N OF GEOL N N OF GEOL	NUCL AND ADDRESS
	PLATE NO-III	
	APPLICANT:	
	Tmt.M.SADHANA, No.2/A2, 3 rd CROSS, GOPALAKRISHNA COLONY, KRISHNAGIRI - 635 001.	
	LOCATION: EXTENT : 1.87.0Hect S.F.NO : 366(Part) VILLAGE : JAGADEVIPALAYA TALUK : BARGUR DISTRICT : KRISHNAGIRI STATE : TAMIL NADU	١M
	INDEX	
	LEASE BOUNDARY	<u> </u>
	SAFETY DISTANCE	
	APPROACH ROAD	<u></u>
1	PILLAR STONES	0
	TEMPORARY BENCH MARKS	LB.M Deran
	SHRUBS	Str. Str. Str.
	CONTOUR LINES	-main
	OUTCROP	
	TOPSOIL	$\vee \vee \vee$
	STRIKE & DIP	
	SURFACE PLAN SCALE 1: 1000	N
	Prepared By: I DO HEREBY CERTIFY THAT T HAS BEEN CHECKED BY ME AND TO THE BEST OF MY KNOW Dr.S.KARUPPANNAN,M.Sc	IS CORRECT LEDGE
	RECOGNIZED QUALIFIED P RQP/MAS/263/2014/A	

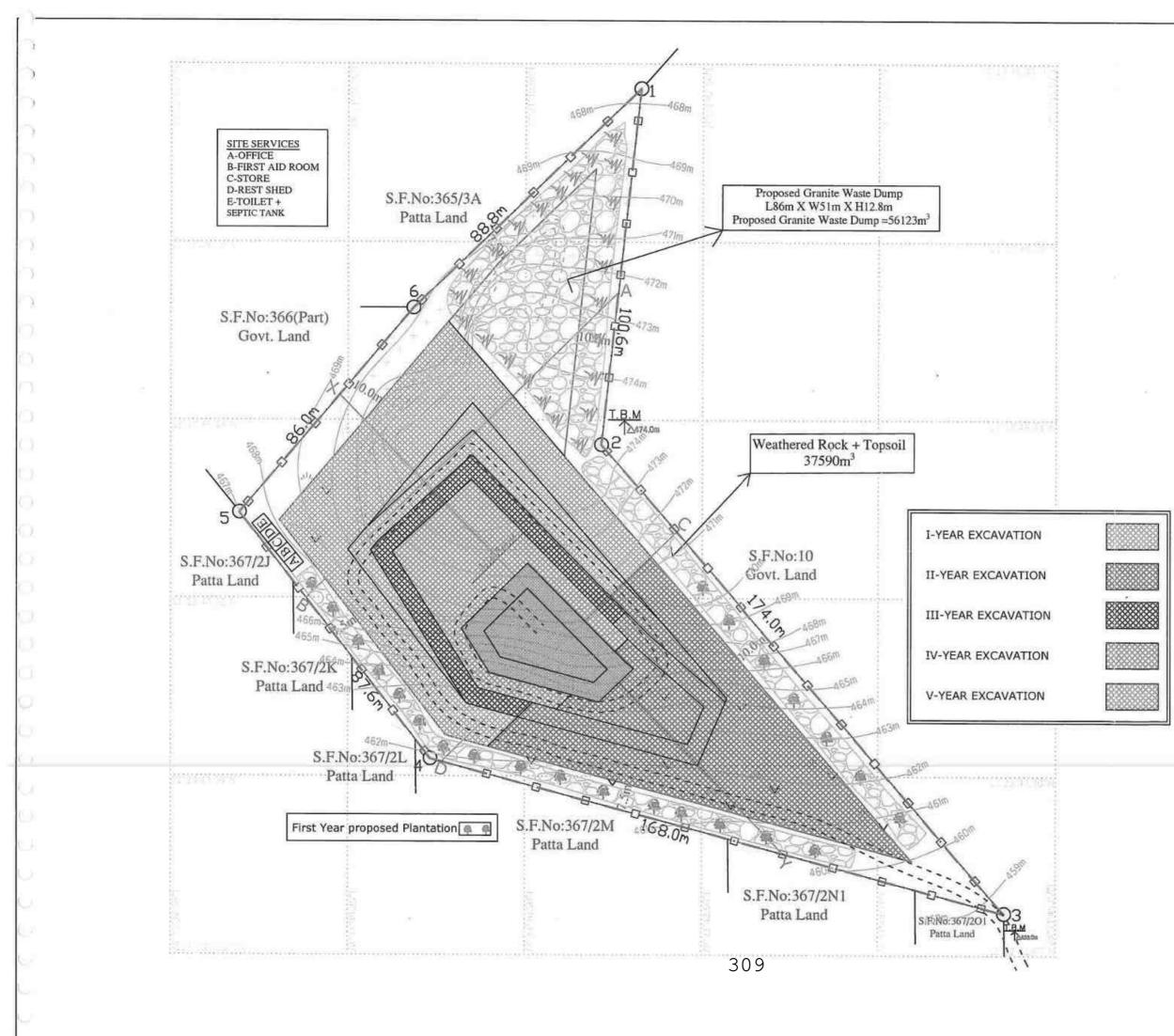


N	Ally COLUMN FOR
PLATE NO-IV	jê.
APPLICANT:	A
Tmt.M.SADHANA, No.2/A2, 3 rd CROSS, GOPALAKRISHNA COLONY KRISHNAGIRI - 635 001.	1 1
LOCATION: EXTENT : 1.87.0Hect S.F.NO : 366(Part) VILLAGE : JAGADEVIPALAY TALUK : BARGUR DISTRICT : KRISHNAGIRI STATE : TAMIL NADU	'AM
INDEX	
LEASE BOUNDARY	— · —
SAFETY DISTANCE	
APPROACH ROAD	
PILLAR STONES	
TEMPORARY BENCH MARKS	I.E.M Tostatos
SHRUBS	بالد عالي عالي
CONTOUR LINES	~04.J
OUTCROP	19866976
TOPSOIL	$\vee \vee \vee$
STRIKE & DIP	male traje
GEOLOGICAL P SCALE 1 : 1000	LAN
Prepared By: I DO HEREBY CERTIFY THAT HAS BEEN CHECKED BY ME AND TO THE BEST OF MY KNOW	D IS CORRECT
Dr.S.KARUPPANNAN,M.S RECOGNIZED QUALIFIED RQP/MAS/263/2014/A	c.,Ph.D., PERSON




		GE	OLOGIC/	L RESOU	RCES		5.10		
length in (m)	Width in (m)		Rom in (M ³)	Mineable Reserves in M ³	Colour Granite20% Recovery in M ³	Granit Western Stream	rop Soil in M ³	Weithered Kook in	
64	123	3	23616	Tanka .	146	131	1115	23616	
46	59	2	5428	5428	1086	0042	1111	32	
61	98	5	29890	29890	5978	9912	11.1	151	ŝ -
64	123	5	39360	39360	7872	340.98	2115	12.11	8
64	123	5	39360	39360	7872	308	2002	1211	
64	123	5	39360	39360	7872	31488	-	358/1	
64	123	3	39360	39360	7872	31488	CUDE	- //	
64	123	3	39360	39360	7872	31488			
64	123	5	39360	39360	7872	31488	1100	444.5	
64	123	5	39360	39360	7872	31488	2222		
TOTAL	1.007		334454	310838	62168	248670	0	23616	
85	37	1	3145				3145		
116	93	3	32364		++++	1414	3142	32364	
15	30	2	900	900	180	720	****	194.00	
35	61	5	10675				2215	(44474)	
51	74	5	18870	10675	2135	8540		12442	
82	93	5		18870	3774	15096		1122.22	
116	93	5	38130	38130	7626	30504		(11/12)	
		5	53940	53940	16788	43152	1111	32462	
116	93		53940	53940	10788	43152	1111	14442	
116	93	5	53940	53940	10788	43152	and a	12	
116	93	5	53940	53940	10788	43152		100.2	
116	93	5	53940	53940	10788	43152		and .	
TOTAL			373784	338275	67655	270620	3145	32364	
ND TOT	AL	*	708238	649113	129823	519290	3145	55980	£
2	1	2008-00	-		PLATE NO	<u>T:</u>			
OUND LEVEL. Mo.2/A2, 3 rd CROSS, GOPALAKRISHNA COLONY, KRISHNAGIRI - 635 001.									
D OLB RL 474.0m -469.0m D LOCATION: EXTENT : 1.87.0Hect S.F.NO : 366(Part) VILLAGE : JAGADEVIPALAYAM TALUK : BARGUR DISTRICT : KRISHNAGIRI STATE : TAMIL NADU									
L-4	64.0m					IND	EX		
-7 m	59.0m GL				LEASE BOUN				
*					SAFETY DIS	TANCE			
+	54.0m				TOPSOIL			N	/ VV
~ 4	49.0m			3	COLOUR GR.	ANITE		2 +	* *
~4	44.0m				WEATHEREI	O ROCK			
~ 4	39.0m				Contraction of the local division of the loc	DGICA LE sec-		CTION R 1:1000	S
~ 4	34.0m			-				R 1:500	
+	29.0m				Prepared By				
				1100	I DO HERE HAS BEEN CH TO THE	ECKED E	Y ME A		RRECT
								M.Sc.,Ph.D.	
						NIZED Q QP/MAS/		ED PERSO I/A	N

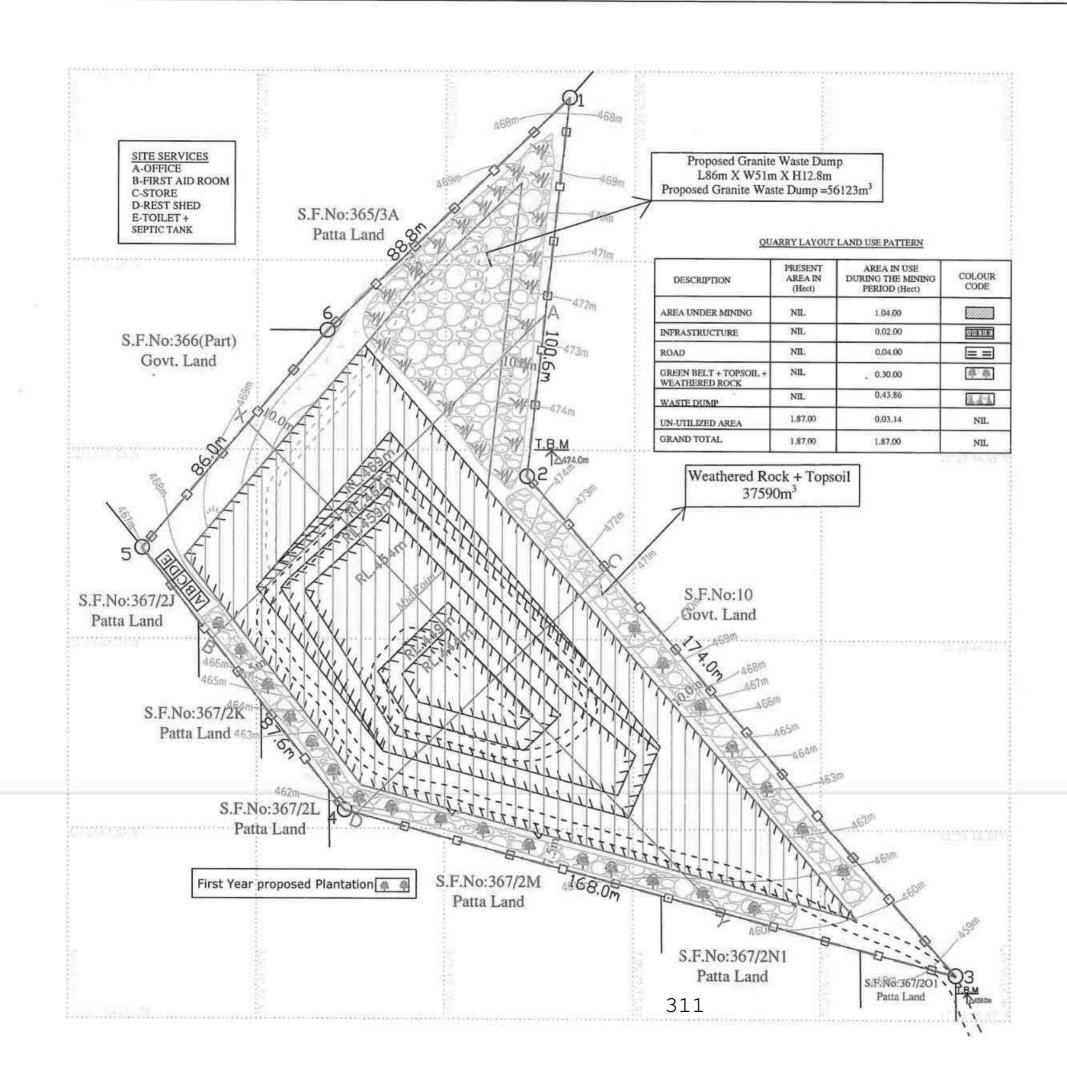
TOTAL



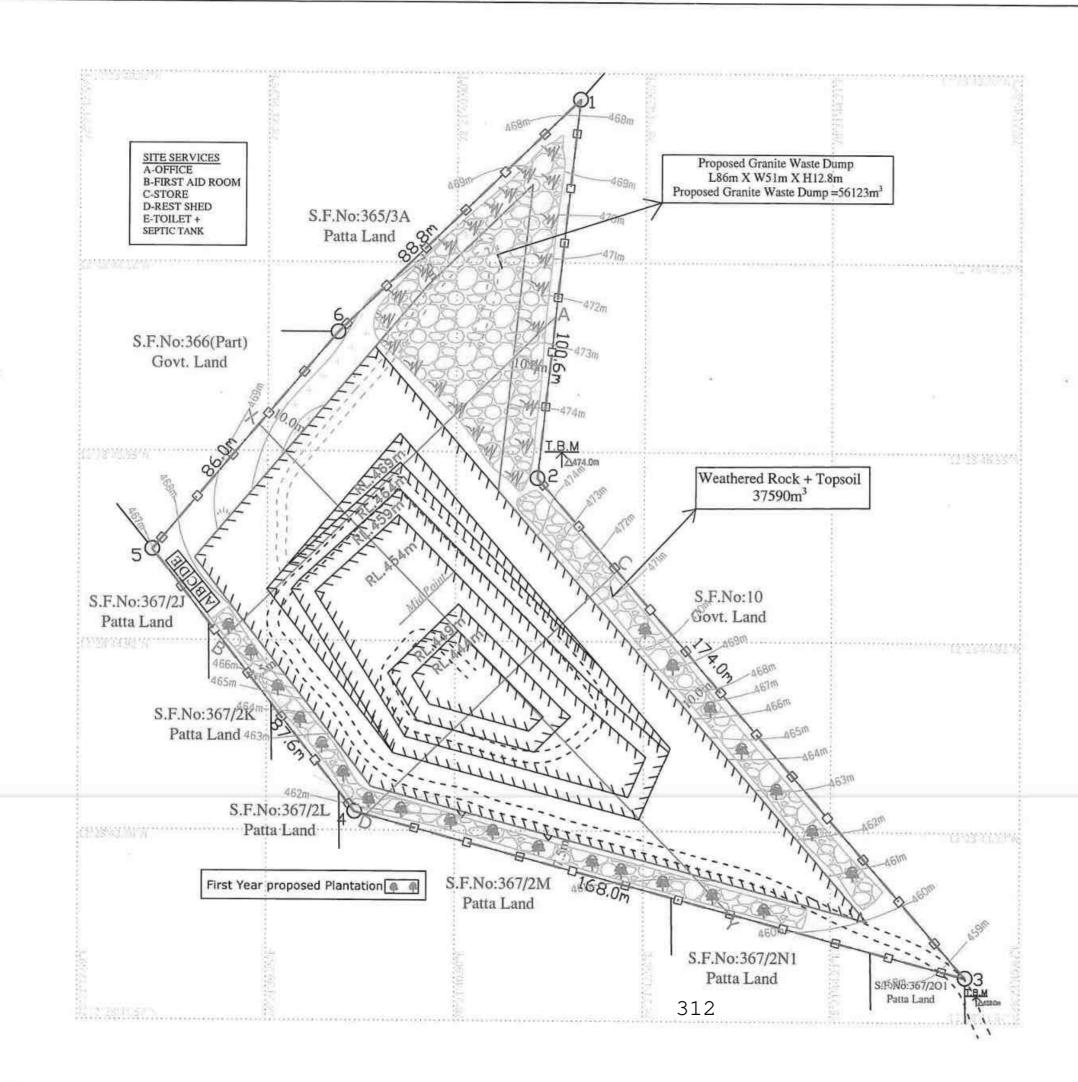
	SCHAR OF GEOLO	THE OWN PO
	PLATE NO V	
	PLATE NO-V	
	APPLICANT: Tmt.M.SADHANA, No.2/A2, 3 rd CROSS, GOPALAKRISHNA COLONY, KRISHNAGIRI - 635 001.	
	LOCATION: EXTENT : 1.87.0Hect S.F.NO : 366(Part) VILLAGE : JAGADEVIPALAYA TALUK : BARGUR DISTRICT : KRISHNAGIRI STATE : TAMIL NADU	М
	INDEX	
	LEASE BOUNDARY	
	SAFETY DISTANCE	
	APPROACH & HAUL ROAD	=====
	PILLAR STONES	0
	TEMPORARY BENCH MARKS	LB.M Taratas
	SHRUBS	34. 34. 34
	CONTOUR LINES	~~~~~~~~~~~~~~~~~~~~~~~~~~~~~~~~~~~~~~
	OUTCROP	(मेरेज्यस्य)
	TOPSOIL	$\vee \vee \vee$
_	DUMP ROAD	11211
1	PROPOSED DUMP	W SM
	FENCING	
	YEARWISE DEVELOPME PRODUCTION PLA (SCALE) Plan 1:10	AN
	Prepared By: I DO HEREBY CERTIFY THAT TH HAS BEEN CHECKED BY ME AND I TO THE BEST OF MY KNOWN	S CORRECT
	Dr.S.KARUPPANNAN,M.Sc., RECOGNIZED QUALIFIED PE RQP/MAS/263/2014/A	



CODUC	TION RESE	RVES	-	1		
Rom în (M ³)	Mineable Reserves	Colour Granite 20%	Granite Waste 80% in	Ton Soft	Weathered Rock in	
(M)	in M ³	Recovery in M3	M ³	milli	QFNEED	13
11178	0HAU	+10.4	1	3/	11178	16
2024	2024	405	161	1	1.2252	121
6970	6970	1394	55765	14444	1111	181
5472	460		119	844.85	5472	5
450	450	90 1230	360		1111	121
32244	6150 15594	3119	4920 5	20	16650	81
1560		4444		Gat		1
19380	10.0			C.C.W	时间的	
1025	1025	205	820	- 3444	in the	1
3675	3675	735	2940	145.4.	500	
9200	9200	1840	7360	1860		
34840 6380	13900 6380	2780	11120	1560	19380	
8820	8820	1764	5104			
15200	15200	3040	12160	0	0	1
4080	4080	816	3264		- 01+	
9660	9660	1932	7728		2144	
13740	13740	2748	10992	0	0	
7560	7560	1512	6048			
4160	4160	832	3328			
11720 107744	11720 70154	2344 14031	9376 56123	0	0 36030	
10/144	70134	19051	30143	1500	30030	
		PLATE NO	D-VA			
		APPLICAN	IT:	1		
		Tmt.M.SAD	LANA			
		No.2/A2, 3rd		T		
		GOPALAKI	USHNA	COLC	DNY,	
		KRISHNAG	IRI - 63	5 001.		
	-	LOCATION	V.			
		And the second se	the law and	1.2		
			1.87.0H			
		S.F.NO :	366(Part	t)		
		VILLAGE :	JAGAD	EVIPAL	LAYAM	
		TALUK :	BARGU	IR		
		DISTRICT :				
			TAMIL			
	H	STATE :		DEX		
		LEASE BOU	NDARY			
		SAFETY DIS	TANCE			
		TOPSOIL				$\vee \vee \vee$
		COLOUR GR	ANITE			* * * + ~ +
	4	WEATHERE	D ROCK	¢		
		PROPOSED	& ULTI	MATE	BENCH	الروية الروية
	1	DUMP				3-5-2
	2	(EARWIS		_		
		PROD	SEC- I	ON S HOR 1:1 R 1:500		INS
Z	0	Prepared By I DO HERI HAS BEEN CI TO TH	: EBY CEF HECKED	RTIFY T BY ME	HAT THE	CORRECT
2/5	they	(b	F5	7	-
NING		Dr.S.	KARUP	ANNAN	N.M.Sc.,Pl	1.D.,



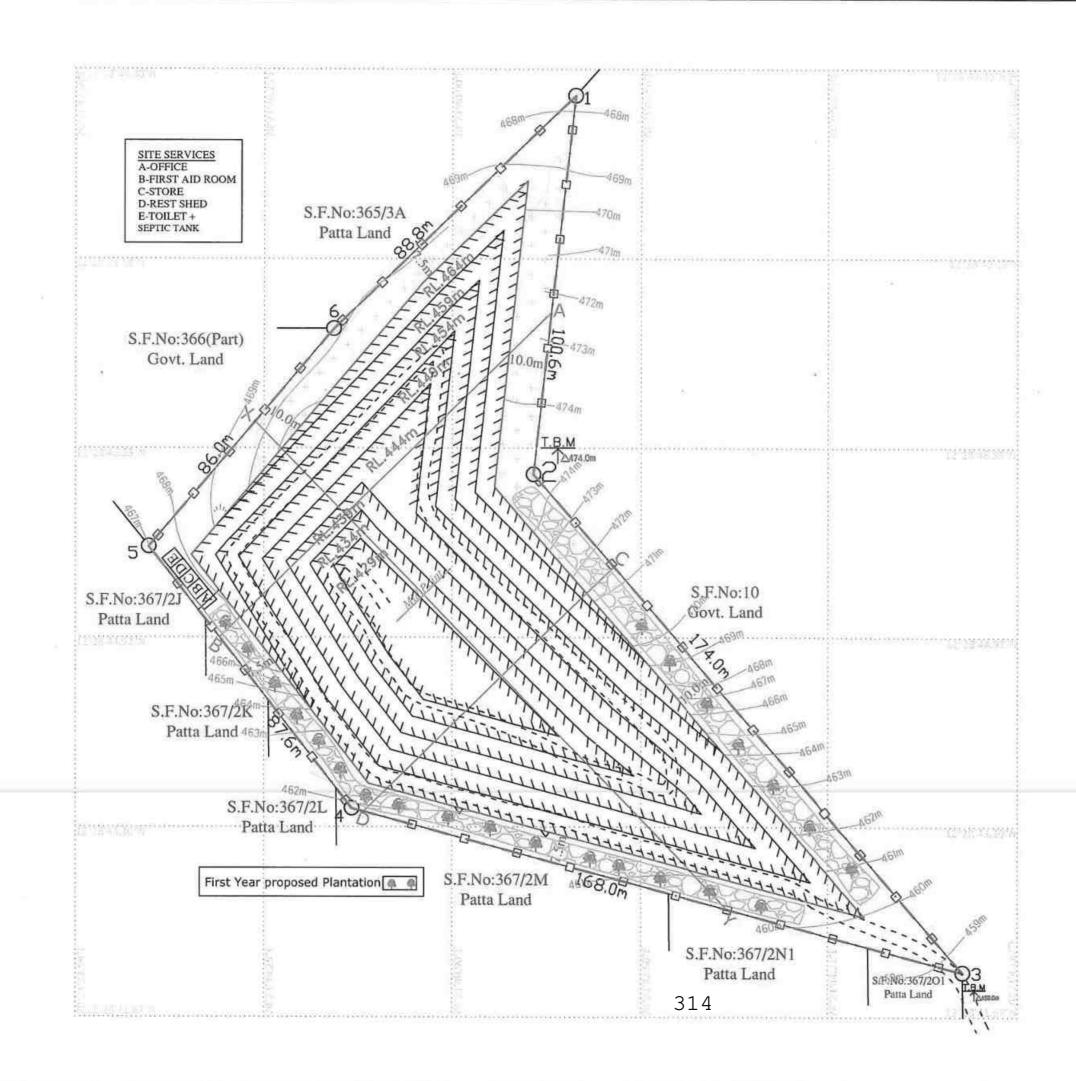
-	T/				
	PLATE NO-VI	A THOMAS			
	APPLICANT:				
	APPLICANT: Tmt.M.SADHANA, No.2/A2, 3 rd CROSS, GOPALAKRISHNA COLONY, KRISHNAGIRI - 635 001. LOCATION: EXTENT : 1.87.0Hect S.F.NO : 366(Part) VILLAGE : JAGADEVIPALAYA TALUK. : BARGUR DISTRICT : KRISHNAGIRI STATE : TAMIL NADU	М			
	INDEX				
	LEASE BOUNDARY	— · —			
	SAFETY DISTANCE				
	APPROACH & HAUL ROAD				
	PILLAR STONES	0			
	TEMPORARY BENCH MARKS	LB.M Douce			
	SHRUBS	Str. Str. Str.			
	CONTOUR LINES	~~~~~~~~~~~~~~~~~~~~~~~~~~~~~~~~~~~~~~~			
	OUTCROP	(REERS)			
	TOPSOIL				
	DUMP ROAD				
	PROPOSED DUMP	MSM			
	FENCING				
	PROPOSED BENCH				
	QUARRY LAYOUT & LA <u>PATTERN PLAN</u> SCALE 1 : 1000	ND USE			
	Prepared By:				
	I DO HEREBY CERTIFY THAT T HAS BEEN CHECKED BY ME AND TO THE BEST OF MY KNOW	IS CORRECT			
	mon				
	Dr.S.KARUPPANNAN,M.Sc RECOGNIZED QUALIFIED P RQP/MAS/263/2014/A	.,Ph.D., ERSON			
10	and the coloradian for the				



-	1	
	PLATE NO-VII APPLICANT:	DOX AND HAVE
	Tmt.M.SADHANA, No.2/A2, 3 rd CROSS, GOPALAKRISHNA COLONY, KRISHNAGIRI - 635 001.	
	LOCATION: EXTENT : 1.87.0Hect S.F.NO : 366(Part) VILLAGE : JAGADEVIPALAYA TALUK : BARGUR DISTRICT : KRISHNAGIRI STATE : TAMIL NADU	М
	INDEX	
	LEASE BOUNDARY	
	SAFETY DISTANCE	
	APPROACH & HAUL ROAD	
	PILLAR STONES	
	TEMPORARY BENCH MARKS	L.B.M Thitson
	SHRUBS	34, 34, 34,
	CONTOUR LINES	- 10 kg /
	OUTCROP	
	TOPSOIL	$\vee \vee \vee$
	DUMP ROAD	
	PROPOSED DUMP	MOM
	FENCING	
	PROPOSED BENCH	
	PROGRESSIVE QUA	
	CLOSURE PLAN PLAN SCALE 1:1000	
	Prepared By:	
	I DO HEREBY CERTIFY THAT T HAS BEEN CHECKED BY ME AND TO THE BEST OF MY KNOW	IS CORRECT
	Dr.S.KARUPPANNAN,M.Sc RECOGNIZED QUALIFIED P RQP/MAS/263/2014/A	


																			F	- //		1	ľ	T
																				Section	Bench	length in (m)	Width in (m)	I
																			ł		I	54	69	
																				3	<u>1</u> П	46	22 41	+
					17000	037			-												III IV	29 24	44 34	-
RL	<			tre			ALONG	<u>X-</u>)								V						TOTAL		Ť
RL 2 474.0m	_B	_	—54m-		MILL)-P0	<u>INT</u>									QLB	RL 474.0m				Residual 1	78 109	20	
450.0-	F	4		46m			m	~	~											XY-CD	I	15 35	15 41	+
469.Om-	3	~	-		n	-	-35m	~	1							F	469.0m			AI-CD	III IV	51 82	49 46	-
464.0m-	+ 1	+ ~ ~	~	011		_	0011		\geq							F	464.0m				V VI	42	36	ţ
GL459.0m_		+ +	+ -	29	9m			-51m		>	10		78			_			t	_		32 TOTAL	26	1
J⊑459.0m_		~ ~			24m				-82m		~	211		9		1 * 1	459.0m G	5	L	_	GR	AND TOT	FAL	_
454.0m-		+ 1	+			-			02111	-		¥.			_	4	454.0m			(9)				
5		~ + + +	+	~ +	+	2	-	-42m			~ +	~ +	~ +	$\tilde{+}$		~ +		1)						
449.0m-		~ ~		~	\sim	~		32m		~	~	~	N	~	~	~	449.0m							
444.0m-		+ 9		+	*	+		5211		+	+	+	*	+	t.	+	444.0m							
		+ +		+ 5	~ +	2 +	2 + 4	- +	+	~ +	+	~ +	~ +	~ +	~ +	*								
439.0m-		~ : •		~	~	2	~ ~		~	~	~	~	~	~	~	14	439.0m							
434.0m-		+ +		+	+	-	* *	÷	÷	10	+	+	+	+	+	+	434.0m							
		~ ~		\sim	100	~	PM - P	4 14							ev	~								
429.0m	·+	4 4	*	+	+		* 1	+	~ +	+	+ 2	2 +	2 +	+ ~	+	+	429.0m							
429.0m	- T.	+ 4	*	> † .	+	+		+	~ +				~ +		+	+		IND LI	EVEL]				
			, 335	+		+ TION		- +	+	+	+	+	~ +	+	+ GL	+		IND LI	EVEL]		0		
429.0m				+		+ TION	* +	- +	+	+		+	~+ + 474		+ GL	+	GROL	IND LI] D			Ĵm	
AT4.0m				+			* +		+	+	eLe RI	+ .0m		+ Om Om D	+ GL	+	GROL	I ALON	G C-1] D		QLB RL 474.0		
	B				SEC'		+ +		+	+	+	+ .0m		+	+ GL	+ = (GROU	ALON	G C-1]				
AT4.0m	B		Å?	*	SEC'		+ +	G A-	+	+	+ QL8,RL 474 -469	+ .0m	469	+ Om Om D	+ GL *	+ = (<u>SE</u>	GROU	I ALON	G C-1]		1.0.0)m	
469.0m	B 4 2 + 2		23 7 7	~ +	<u>SEC</u> 22m		+ +	G A-	+	+	+ BB RL 0LB RL 474 -469	+ .0m .0m	469 464	+ .0m .0m .0m	+ GL ~ + ~ +	+ = (<u>SE</u>	GROU	ALON	G C-I			-469.0	m)m	
469.0m			× + × + × +	2 + 2 + 2	<u>SEC</u> "		+ + ALON		+	+	+ QL8 RL 474 -469 -459	+ .0m .0m	469	+ .0m .0m .0m	+ GL * ~ + ~ + ~ +	+ = (<u>SE</u>	CTION	<u>ALON</u> 76m- 41m 49m	G C-I			-469.0 -464.0	m)m	
469.0m	B + 2 + + 2 + + +		2+ 2+	A + 2 + 2 +	<u>SEC</u> <u>22n</u> <u>~</u> + - + - +		+ + ALON -41m -41m -44r -34r	- +	+	+	+ QLB RL 474 - 469 - 459 - 454	+ .0m .0m .0m GL	469 464 GL459	+ .0m .0m .0m	+ GL ~ + ~ + ~ +	+ (SE 20m 		1 ALON 76m- 41m	G C-I			-469.0)m)m)m GL	
474.0m 469.0m 464.0m 454.0m 454.0m			2+ 2+	2 + 2 + 2	<u>SEC</u> "		+ + ALON	- +	+	+	+ QLB RL 474 -469 -469 -459 -454	+ .0m .0m .0m .0m GL .0m	469 464 GL 459 454	+ Om- .0m- .0m- .0m- .0m-	+ GL * ~ + ~ + ~ + ~ + ~ ~ + ~ ~ ~ ~ ~ ~ ~ ~	+ = (<u>SE</u>		<u>ALON</u> 76m- 41m 49m	G C-1			- 469.0 - 464.0 - 459.0 - 459.0)m)m)m GL)m	
469.0m 469.0m 464.0m	2 + 2 + 2 + 2 + 2 + 2 + 2 + 2 + 2 + 2 +		2+ 2+ 2+	2 + 2 + 2 + 2 + 2	SEC 22m ~+ + ~ + ~ + ~ +		+ + ALON -41m -44r -34r -24r	G A-	+ B B C C C C C C C C C C C C C C C C C	+ + + + + + + + + + + + + + + + + + + +	+ QLB RL 474 -469 -459 -454 -454	+ .0m .0m .0m .0m GL .0m	469 464 GL 459 454	+ .0m- .0m- .0m-	+ GL > + + + + + + + + + + + + + + + + + + +	+ (SE 20m 2+ 2+ 2+ 2+ 2+ 2+ 2+ 2+ 2+ 2+ 2+ 2+ 2+ 2+ 2+ 2+ 2		<u>41m</u> 41m 49m 46 36	G C-)		2 + 2 + 2	- 469.0 - 464.0 - 459.0 - 459.0 - 454.0)m)m)m GL)m	
474.0m 469.0m 464.0m 454.0m 454.0m	+ 2 + 2 + 2 + 2 +		×+ ×+ ×+ ×+ ×+	2 + 2 + 2 + 2 + 2 +	SEC 22m ~+ + ~+ + ~+		+ + ALON -41m -41m -44r -34r -24r -14r		+ B 	+ + + + + + + + + + + + + + + + + + + +	+ QL9 RL 474 -469 -469 -459 -454 -449 -444	+ .0m .0m .0m GM .0m	469 464 GL 459 454	+ 	+ GL + + + + + + + + + + + + + + + + + + +	+ (SE * + + + + + + + + + + + + + + + + + + +		<u>41m</u> 41m 49m 46 36	G C-1		2 + 2 + 2 + 2 + 2 + 2 + 2 + 2 + 2 + 2 +	- 469.0 - 464.0 - 459.0 - 459.0 - 454.0 - 449.0)m)m)m GL)m	
RL 474.0m 469.0m 464.0m 459.0m 454.0m 449.0m 444.0m				2 + 2 + 2 + 2 + 2	SEC 22m ~+ + ~ + ~ + ~ +		+ + ALON -41m -44r -34r -24r	G A-	+ B 	+ + + + + + + + + + + + + + + + + + + +	+ QLB RL 474 -469 -459 -454 -459 -454 -449	+ .0m .0m .0m .0m .0m .0m	469 464 GL459 454 449 444	+ .0m .0m .0m .0m .0m .0m .0m .0m	+ GL + + + + + + + + + + + + + + + + + + +	+ (SE 20m 2+ 2+ 2+ 2+ 2+ 2+ 2+ 2+ 2+ 2+ 2+ 2+ 2+ 2+ 2+ 2+ 2		<u>ALON</u> 76m- 41m 49m 46 	G C-)		2 + 2 + 2	-469.0 -464.0 -459.0 -454.0 -449.0 -444.0)m)m Om Om)m	
RL 474.0m 469.0m 464.0m 454.0m 454.0m 449.0m				2 + 2 + 2 + 2 + 2 + 2	<u>SEC</u> <u>22n</u> <u>+</u> + + + + + + + + + + + + +	2 + 2 + 2 + 2	+ + ALON -41m -41m -44r -34r -24r -14r ~ + -	G A-	+ B - - - - - - - - - - - - - - - - - -	+ + + + + + + + + + + + + + + + + + + +	+ QLB RL 474 -469 -459 -454 -459 -454 -449 -449 -449 -44	+ .0m .0m .0m .0m .0m .0m	469 464 GL459 454 449 444	+ 	+ GL 2 + 2 + 2 + 2 + 2 + 2 + 2 + 2 + 2 + 2 +	+ (SE 20m + + + + + + + + + + + + + + + + + + +		<u>ALON</u> -76m- -41m -49m -46 			2 + 2 + 2 + 2	-469.0 -464.0 -459.0 -454.0 -449.0 -444.0 -449.0)m)m Om Om)m	
RL 474.0m 469.0m 464.0m 459.0m 454.0m 449.0m 444.0m			2 + 2 + 2 + 2 + 2 + 2 + 2 + 2 + 2 + 2 +	2 + 2 + 2 + 2 + 2 + 2	<u>SEC</u> 		+ + ALON -41m -41m -44r -34r -24r -14r ~ +	G A-	+ + + + + + + + + + + + + +	+ + + + + + + + + + + + + + + + + + + +	+ PLB RL 474 -469 -469 -459	+ .0m .0m .0m .0m .0m .0m .0m .0m	469 464 GL459 454 449 444	+ Om- Om- Om- Om- Om- Om- Om- Om- Om-	+ GL 	+ (SE 20m * 2 + 2 + 2 + 2 + 2 + 2 + 2 + 2 + 2 + 2	CTION	<u>ALON</u> -76m- -41m -49m -46 			+ 2 + 2 + 2 + 2 + 2 + 2 + 2 + 2 + 2 + 2	-469.0 -464.0 -459.0 -454.0 -449.0 -444.0 -439.0)m)m)m GL)m)m)m	

			1	HER OF C		
ODUCT	ON D	ECED	10		E0.01	
(M ³) Re		eable crves M ³	Cobio Granite 20% Recovery til M ³	Granite Waste 80% in M ³		Weathered Rock in M ³
11178			101	L	19/1	11178
2024)24	405	CHELP OC	082	1944
6970 6380		070	1394	5376===		****
4080	-	80 80	1276 816	5104 3264		273.8
30632	-	454	3891	15563	0	11178
1560					1560	
24852						24852
450	4	50	90	360	++++	
7175	-	75	1435	5740	14970	2024
12495	-	495	2499	9996	****	2021
18860 7560	-	860 60	3772	15088 6048		++++
4160	17.57	60	832	3328	2009 2024	++
77112		700	10140	40560	1560	24852
107744	70	154	14031	56123	1560	36030
		LC EX S.F VII TA DIS ST/ LE. SAJ TO CO		0Hect Part) ADEVIP, GUR SHNAGI IIL NAD INDEX RY CE	RI	M
		PR	OPOSED & UL	TIMATE	BENCI	الرياليوا
		DU	MP			609
			SEC	ESSIVI URE S C-HOR VER 1::	ECTIC 1:1000	the second se
			pared By: I DO HEREBY O S BEEN CHECK TO THE BES OT.S.KARU RECOGNIZI ROP/M	ED BY M ST OF MY	IE AND I KNOW	S CORRECT LEDGE



v

_		
	N GEOL	A THE PARTY OF
	PLATE NO-VIII	
	APPLICANT:	
	Tmt.M.SADHANA, No.2/A2, 3 rd CROSS, GOPALAKRISHNA COLONY, KRISHNAGIRI - 635 001.	
	LOCATION: EXTENT : 1.87.0Hect S.F.NO : 366(Part) VILLAGE : JAGADEVIPALAYAN	м
0.0 - 10#01	TALUK : BARGUR DISTRICT : KRISHNAGIRI STATE : TAMIL NADU	î
	INDEX	
	LEASE BOUNDARY	
	SAFETY DISTANCE	
	APPROACH & HAUL ROAD	
	PILLAR STONES	0
	TEMPORARY BENCH MARKS	I.B.M Telerada
	SHRUBS	she she she
	CONTOUR LINES	~~~~~/
	OUTCROP	1035352
	TOPSOIL	$\vee \vee \vee$
	DUMP	MAN M
	FENCING	
	ULTIMATE BENCH	
	CONCEPTUAL PLAN (SCALE) PLAN 1:1000	
	Prepared By: I DO HEREBY CERTIFY THAT TH HAS BEEN CHECKED BY ME AND IS TO THE BEST OF MY KNOWL	S CORRECT
	Dr.S.KARUPPANNAN,M.Sc., RECOGNIZED QUALIFIED PE RQP/MAS/263/2014/A	



Depth in (m)	Rom in (M ³)	E RESERV Mineable Reserves in M ³	- Copoler Graute2076 Recovery in M ³	Granite Waste 80% in M ³	Residual Top Soil in Mar	Weathered Rock in M ³
3	17172	1971.2	目光し			1 17172
2	5428	5428	10885.	4342	15	11
5	21165	21165	42332	16932	151	£
5	20930	20930	4186	-16744-	5+11	
5	16605	16605	3321	A48288.0	12	
5	12780	12780	2556	10224	1	
5	9455	9455	1891	7564		
5	6630	6630	1326	5304	- 446	direct.
5	4305	4305	861	3444		Laws .
5	2480	2480	496	1984	0.00	132207
	116950	99778	19956	79822	0	17172
1	1560	Sec.	411.4	1225	1560	11111
3	24852	200.0	++++	10000	3322	24852
2	900	900	180	720	and a	14++1
5	8575	8575	1715	6860	177.6	1/2020
5	14535	14535	2907	11628	32220	(inter-
5	25420	25420	5084	20336	1222	1222
5	26520	26520	5304	21216	11 1122 1	
5	20370	20370	4074	16296		
5	14720	14720	2944	11776		
5	9570	9570	1914	7656		1++-1
5	4920	4920	984	3936		1111
	151942	125530	25106	100424	1560	24852
	268892	225308	45062	180246	1560	42024

PLATE NO-VIIIA	
APPLICANT:	
Tmt.M.SADHANA, No.2/A2, 3 rd CROSS, GOPALAKRISHNA COLO? KRISHNAGIRI - 635 001.	NY,
LOCATION: EXTENT : 1.87.0Hect S.F.NO : 366(Part) VILLAGE : JAGADEVIPALA TALUK : BARGUR DISTRICT : KRISHNAGIRI STATE : TAMIL NADU	ауам
INDEX	
LEASE BOUNDARY	
SAFETY DISTANCE	
TOPSOIL	V VV
COLOUR GRANITE	* * *
WEATHERED ROCK	
ULTIMATE BENCH	لحرجا
CONCEPTUAL SEC SEC - HOR 1:10 VER 1:500	
Prepared By: I DO HEREBY CERTIFY TH HAS BEEN CHECKED BY ME A TO THE BEST OF MY KI Dr.S.KARUPPANNAN, RECOGNIZED QUALIFI	M.Sc.,Ph.D.,

Fronto:-

BOBROONAM CONDEUE, URBROTELE, 20021EUE 17, Nassagenuronmue Domini Dane yorom: 366(P) A. 4m (UNMM) UNY! 1.87.00 20/20 3080 ADMMA. - හට බහාතු ගතර ගැනීය නිලාක්: කිතුකා ගති ගව ලිසීම HOD HODENS HORES 2 FOR Carefuly your monthom 68,00° 2ngy 2039 කණ නවvon adon. Coguy 4ME antes Rogto 2 wh Stryng Scond 300 ceci Strynom & Comuni, coga, · @ 400084 JON 280 0000, 40 19000 Doroandam Joi Door oron MMABBB 289 Jamoshoo Village Administrative Officer - Opensegon. 17-JAGADEVIPALAYAM Bargur-Tk, Krishnagiriri-Dt.

RAINWATER HARVESTING AND ARTIFICIAL RECHARGE STRUCTURES PROPOSED IN THE JAGADEVIPALAYAM VILLAGE COLOUR GRANITE PROJECT BARGUR TALUK, KRISHNAGIRI DISTRICT, TAMILNADU

1. INDRODUCTION

The proposed quarry project artificial recharge techniques are prepared for the project proponent, Tmt.M.Sadhana applied for colour granite quarry lease in the Government land falling in S.F.No.366 (Part) over an extent of 1.87.0 ha located in Jagadevipalayam Village, Bargur Taluk, Krishnagiri District and Tamil Nadu. The area lies between Latitudes from 12°28'42.19792"N to 12°28'49.68820"N and Longitudes from 78°21'38.32342"E to 78°21'45.51566"E. The rainwater harvesting techniques is adopted as per the as Dynamic Ground Water Resources of India (2017) of CGWB Regulations. Rainwater harvesting is a simple technique of catching and holding rainwater where its falls. Either, we can store it in tanks or we can use it to recharge groundwater depending upon the situation. The surface which directly receives the rainfall and provides water to the system is called catchment area. It can be a paved area like a terrace or courtyard of a building, or an un paved area like a lawn or open ground. A roof made of reinforced cement concrete (RCC), galvanized iron or corrugated sheets can also be used for water harvesting.

With the increase in demand of water, the water levels are bound to be affected; hence there is an urgent need to conserve the precious ground water resources by adopting rainwater harvesting & artificial recharge to ground water. This will help in maintaining the sustainability of existing tubewells & saving water for future generation. Due to increase in withdrawal of ground water from shallow aquifers than the natural recharge, the water levels in the area are being affected. In view of this there is an urgent need to conserve the precious ground water resources by artificial means adopting rainwater harvesting and artificial recharge to ground water. This will help in maintaining the sustainability of existing tubewells and also reduces the further decline in water levels of the area. In order to design best suitable artificial recharge structures, the proposal has been prepared. The management of project being environment conscious decided to adopt rain water harvesting and utilize the runoff generated due to rainfall for artificial recharge to ground water, by constructing recharge structures in the project area.

2. ESTIMATION OF RAINWATER COLLECTION AND RECHARGE:

The total water requirement for this project will be 3.3 KLD per day. The water will be sourced initially from outside agencies. Later based on the availability of rainfall conditions to collect rainwater $3\frac{1}{7}$

and design Artificial Recharge Structures like recharge pit, percolation pond, mine pit sump will be recommended to manage water management of this proposed project. There is no domestic effluent to be generated from the project. There is no major water seepage within the mine is expected as well as no waste dumps in this quarry. Based on the available information of the surrounding topography and availability of nearby area the garland drainage will be connected to settling tank and sediments will be trapped in the settling tanks and only clear water will be discharged to the green belt development and natural drainage. The geophysical investigations carryout within the lease boundary site suitability of ARS is proposed within the lease area is considered to have poor groundwater potential. The availability of water only secondary fractures in moderate quantity. Hence, ARS structures implemented to store more water in the underground to manage water needs throughout the mining operation. After complete the project the mining pit also acted recharge pit to develop water level in the surrounding area. The advantages of implementation of ARS structures is here under.

- ✤ Reduces urban flooding.
- ✤ Ease in constructing system in less time.
- Economically cheaper in construction compared to other sources, i.e. dams, diversion, etc.
- Rainwater harvesting is the ideal situation for those areas where there is inadequate groundwater supply or surface resources.
- Helps in utilizing the primary source of water and prevent the runoff from going into sewer or storm drains, thereby reducing the load on treatment plants.
- Recharging water into the aquifers which help in improving the quality of existing groundwater through dilution.

3. MAXIMUN WATER REQUIREMENT OF THE PROJECT:

Table.1. Water Requirement for the Project

Purpose	Quantity	Source
Dust Suppression	1.3 KLD	Water for domestic, dust suppression, and green belt
Green Belt Development	1.0 KLD	development purposes will be sourced from existing bore wells and drinking water from approved water
Drinking & Domestic	1.0 KLD	vendors.
Total	3.3 KLD	

Maximum man power requirement of the project is = 22 Nos Employee + 5 Nos of daily visitors

(As per the mining plan)

Water requirement of daily mining activity is = 3.3 KLD (Per day requirement) X 270

318

(Total No. of working days) X (22 Nos Employee + 5 (No of daily visitors)

- = 891 Cu.m/annum -270 Cu.m /annum (utilized drinking purpose)
- = 621 Cu.m /annum is accessed from water vendors.

4. DETERMINATION OF RECHARGE QUANTITY:

The rooftop surface area is nothing but the catchment area which receives rainfall. Catchment areas of the different buildings are measured. This measurement was done manually with the help of reinforced fiber tape which is the simplest technique known as tape survey. As per Dynamic Ground Water Resources of India (2017) of CGWB Regulations. The colour granite quarry located at. Jagadevipalayam Village, Bargur Taluk, Krishnagiri District and Tamil Nadu falls under Semi critical category, and most of the area is underlain by moderate quantity of ground water. Implementation of recharge mechanism shall ensure the balance between the discharge vis-a-vis recharge relationships of the aquifer system and improve in the ground water quality. The normal annual rainfall for the said area is 985 mm. Rain water harvesting structures proposed in the project premises by diverting the runoff that is generated from the rooftops, Paved, unpaved and green areas for recharging into the ground water system. The calculated the rooftop of all the buildings suited inside project, roads, green belt area are given in Table .2.

Description	Present Area (ha)	Area at the end of life of quarry (ha)
Area under quarry	Nil	1.04.00
Infrastructure	Nil	0.02.00
Roads	Nil	0.04.00
Unutilized	1.87.0	0.03.14
Waste Dump	Nil	0.43.86
Green Belt + Topsoil + Weathered Rock	Nil	0.30.00
Total	1.87.0	1.87.0

Table.2 Land use area category of proposed project

At Present about 1.04.00 ha of land is used for quarrying, at present 1.87.0 ha of land is unutilized, Whereas, at the end of the mine life, about 0.03.14 ha of land is unutilized; about 0.30.00 ha of land is used for green belt and 0.04.00 will be used for roads and 0.02.0 is used for infrastructure. The calculated value of recharge components is given in Table.3.

Table.3. Estimation of Quantum of runoff available through Rain water harvestingwithin the proposed project area

Particulars	Area (Sq.m)	Rainfall (m)	Runoff Coefficient* (Cum/Year)	Quantum of Run off available (Cu.m/Year)
1	2	3	4	5 (2*3*4)
Roof Top of building/Shed/	200	0.985	0.85	167
Road/Paved area	400	0.985	0.65	256
Open Land/Waste Dump	4700	0.985	0.20	926
Green Belt	3000	0.985	0.15	443
Total (sqm)	12068		Total Quantum of available runoff (cum/y)	1792

From the above computation, it is evident that a total quantum nearly of 1792 Cu.m/annum of rain water can be fruitfully harvested annually. The harvested rainwater from the rooftop area = 200 $(Sq.m) \ge 0.985 (m) \ge 0.85 (R.Co) = 167 Cu.m/annum fully utilized for drinking and domestic purposes through storage tank.$

The remaining quantity 1792 Cu.m/annum - 167 Cu.m/annum = 1625 Cu.m/annum used for recommendation of suitable recharge structures in the proposed project area.

5. IMPLEMENTATION RECHARGE STRUCTURES:

Rainwater Harvested can also be used for charging the groundwater aquifers through suitable structures like dug wells, borewells, recharge trenches and recharge pits. Various recharge structures are possible - some which promote the percolation of water through soil strata at shallower depth (e.g., recharge trenches, permeable pavements) whereas others conduct water to greater depths from where it joins the groundwater. At many locations, existing structures like dug wells, pits and tanks can be modified as recharge structures and also possible effective recharge structures constructed availability 320

of topography conditions need to construct any fresh structures. Some of the few commonly used recharging methods are recharging of dug wells and abandoned bore wells and availability empty land recommended percolation pond/pit, recharge troughs, recharge trenches, excess of runoff diverted in to nearest nallas and ponds in the down flow direction.

6. RAINWATER HARVESTING MEASURES

Following methods shall carry out the rainwater harvesting:

- 1. Roof top & paved area rainwater harvesting through existing bore wells as well as recharge pit of the proposed project area.
- 2. Natural groundwater recharge through adjacent to the streams / Pond etc.,

6.1. Rooftop Rainwater Runoff

The industrial roofs are of RCC finished with cement sand mortar. Most of the water can be collected with roof drains hence 85% rainwater can be available. About 15% of water is lost in evaporation etc. The water is collected through rainwater drains from rooftop. The roof should be finished to avoid percolation and should be cleaned every year before rains. The roof top rainwater & surface runoff rainwater shall be collected through existing rainwater drains.

6.2. Surface Runoff of Rainwater

The subsurface reservoirs are technically feasible alternative for storing surplus monsoon runoff. Wide spectrums of techniques are in vogue to recharge ground water reservoir. The artificial recharge techniques vary widely depending upon hydro geological studies of the area.

The maximum rate at which water can enter the soil at particular point depends upon infiltration capacity. The infiltration capacity depends upon soil type, moisture content, organic matter, vegetative cover, season, air entrapment, etc. The infiltration and percolation capacity are closely related. The infiltration takes place due to gravity but capillary force divert gravity water. The infiltration capacity of land formation is not suitable for surface percolation system hence for recharge of ground water reservoir through injection well system has been implemented. This system has improve both quality & quantity of water.

Runoff coefficient for rooftop area can be taken as 85%. Similarly, for cemented area it has been taken as 65%, for open land it can be taken as 20% and for green belt is taken as 15%.

Average runoff coefficient taken for the area is as under:

1. Average runoff coefficient for rooftop	= 85%
2. Average runoff coefficient for Paved area	= 65%
3. Average runoff coefficient for open land (alluvium)	= 20%
4. Average runoff coefficient for green belt	= 15%

7. ROOF TOP RAINWATER RUNOFF

The Industrial area has different buildings with RCC and V shaped roof to collect water from flat RCC roof drain pipes has been constructed. These drain pipes are connected to main rainwater collection pipes, provided with collection chambers. In case of V shaped roof rainwater is collected through gutters attached at the end of the roof and these gutters are connected to rainwater pipes. Total rainwater thus available is being diverted to recharge tube in storage tank through PVC pipes and passing through the filter pit. This stored water in storage tank managed throughout the year for drinking purposes and domestic purposes.

Average Rainwater Runoff Availability:

 $= A x R_f x A_v R_c$

Where,

A = Roof top area 200 Sq.m. $R_f = Rainfall = 0.985 m.$ (Average) Average rainwater runoff available = 200 (Sq.m) x 0.985(m) x 0.85 = 167 Cu.m. ------ (A)

8. BLACK TOPPED ROADS AND CEMENTED AREA

The project area has approach roads from entry gate to different buildings. The said roads are 8m, 6m, and 2m wide. The project area also has parking and other cemented portion. Slope of these cemented area and roads are maintained in such a way that the available runoff should move towards the open drains and this water is to be taken to the recharge tube wells. Total road and cemented area is about 400 sq.m. Taking 65% as runoff coefficient for paved area, the availability of water has been worked out as under

Average Rainwater Runoff Available from Paved Area:

$$=$$
 A x Rf x Av Rc

Where,

9. OPEN LAND

The total area of proposed project area is 8300 Sq.m. Out of which rooftop area is 200 Sq.m., paved area is 400 Sq.m. & green belt area is 3000 Sq.m. Balance open land area is 4700 Sq. m. Taking 20% as natural recharge coefficient for surrounding sandy loam area the expected recharge to underground aquifers is:

10. GREEN BELT AREA

The total area of proposed project area is 12068 Sq.m. Out of which rooftop area is 200 Sq.m., paved area is 400 Sq.m. & green belt area is 2523 Sq.m. Balance open land area is 8945 Sq. m. Taking 15% as natural recharge coefficient for surrounding sandy loam area the expected recharge to underground aquifers is:

Parks and gardens are abstracting huge quantity of groundwater for watering purpose and thus it should start harvesting rain water which would increase groundwater level.

11. TOTAL RAINWATER RECHARGE

$$= (B) + (C) + (D)$$

= 256 +926 + 443
= 1625 Cu.m------(E)
 323

Availability of all types of rooftop rainwater in the proposed area is fully utilized daily usage purposes, The storage tank, one of the easiest and most effective means of harvesting rainwater, are generally not more than 12 m length x 5 m width x 4 m depth tank capacity is 240 Cu.m capacity of underground storage tank constructed reused for daily drinking purposes. During the rainy seasons this tank is filled rainwater filtered through settling tank. Artificial storage structure (drinking water storage tank) recommended for this project site is shown in Fig.1.

12. RAINWATER RECHARGE OUTSIDE THE PROPOSED LEASE AREA:

Three numbers of percolation recharge pit 10 m length x 10 m width x 4 m depth (400 x 3 = 1200 Cu.m/annum) recommended three different locations within 2 Km radius of the proposed project. Through this artificial recharge structures rainwater collected and recharged in to the ground. Rainwater collected during the rainy seasons filtered through settling tank recharged specially designed recharge structure make it layout using pebbles or brick jelly and river sand covered properly below the recharge pit. It is enable to effective recharge during the rainfall seasons. The effective recharge of the newly proposed three recharge pit capacity is 1200 Cu.m x 0.4 runoff coefficient x 4 depth =1920 Cu.m/annum of rainwater recharged in to the ground. The designed recharge pit and cross section view is shown Fig.2.

Available rainwater quantity to recharge = 1625 Cu.m/annum -

Recharge pit Capacity is = 1920 Cu.m/annum

295 Cu.m/annum is excess recharge capacity pit available to manage additional rainfall recharge. The recommended recharge pit in three different suitable recharge site locations and also open land/Lake/Pond recharge site of the buffer zone area is given in Table.4 and Google image Fig.3.

S.No	Nama af tha ADS		Capacity of Recharge	Distance and
	Name of the ARS	Latitude/Longitude	Pit	Direction
	Recharge Pit -I	12°28'38.12"N	10 m x 10 m x 4 m	South
1		78°21'41.58"E	= 400 cu.m/annum	0.16 Km
	Recharge Pit -II	12°28'39.52"N	10 m x 10 m x 4 m	Southeast
L	1	324	I I	

Table.4. Recommended recharge pit and open land/Lake outside the lease area

2		78°21'50.13"E	= 400 cu.m/annum	0.16 Km
	Recharge Pit -III	12°28'45.06"N	10 m x 10 m x 4 m	East
3		78°21'51.83"E	= 400 cu.m/annum	0.27 Km
Total			= 1200 cu.m/annum	-
Quan	tum of Recharge =120	0 Cu.m x 0.4 runoff	1020	
	coefficient x 4 depth		= 1920 cu.m/annum	-

13. PIT WATER MANAGEMENT

This is newly proposed colour granite quarry there is no existing pit in this project. The rainwater collected from rooftop area directly stored in to the storage tank and used throughout year for the drinking and domestic purposes. The open land, green belt and other area water recharged through recharge pits during the rainfall seasons. The excess of rainwater filtered through settling tank and diverted to surrounding formers for agricultural usage.

14. OPEN LAND/LAKE/POND RECHARGE:

Mattur River, Bargur River and Kumaranganapalli Lakes are the three prominent surface water resources present in the study area. These are ephemeral in nature, which convey water only after rainfall events. As pert the surface and ground water movement towards southeastern and eastern part of the proposed project. The recharge possibility through recharge pit and open land/pond/lake. The area of the pond/Lake is located SSW, E and NE direction. Hence the excess of rainwater diverted nearby streams lakes and ponds.

15. TOTAL RECHARGE BY THE PROPOSED PROJECT:

Total extraction of groundwater 891 Cu.m/annum this water is fully utilized for drinking and domestic purposes. The total recharge through this project is 1625 Cu.m/annum - 891 Cu.m/annum (Extracted from ground) = 734 Cu.m/annum quantity recommended through recharge pit in 2Km radius of the this project area.

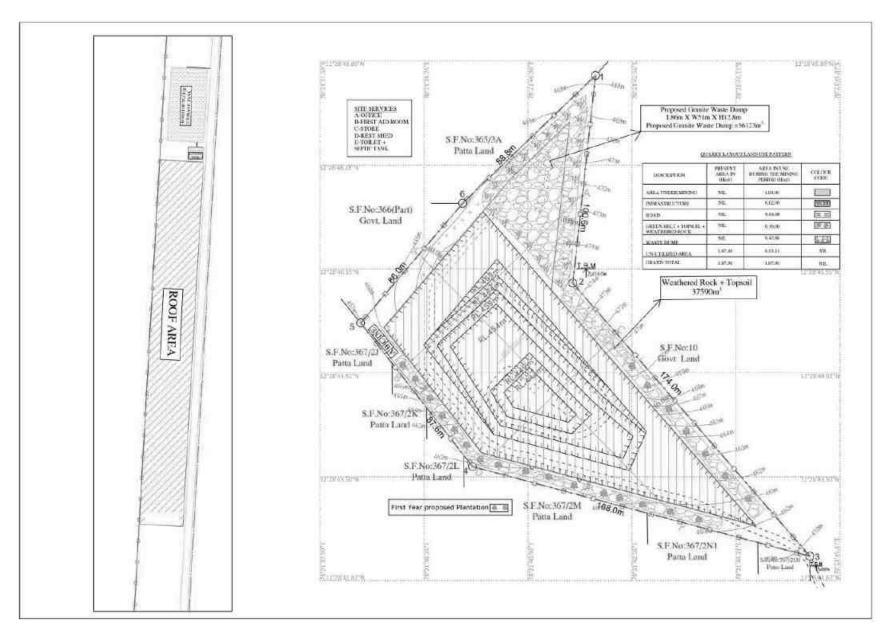


Fig.1 Artificial recharge structure (drinking water 32 age tank) recommended for the proposed project site.

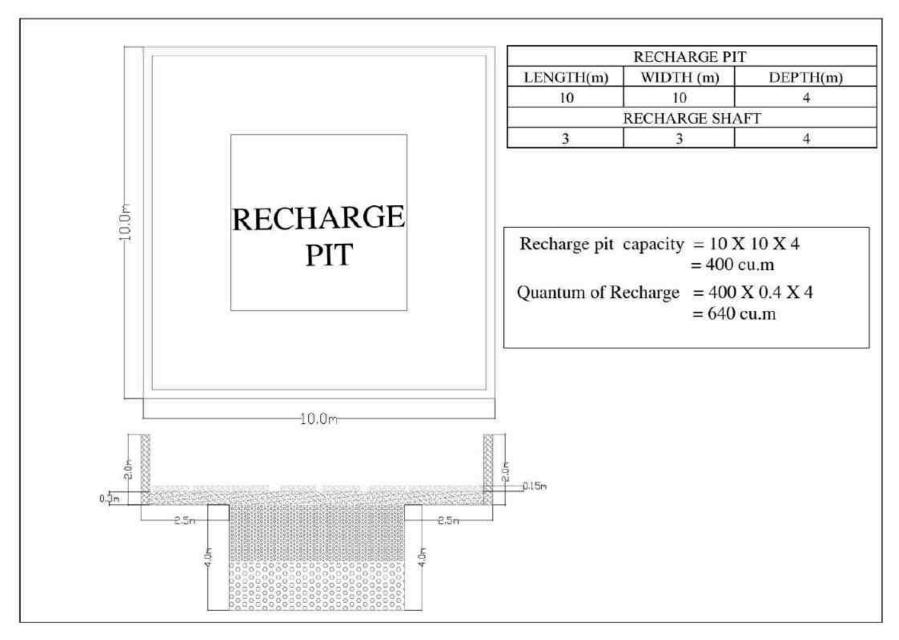


Fig.2 Recommended recharge pit dimension and cross section view of the recharge structures




Fig.3 Google image showing recommended artificial recharge pit and open land/Lake locations around the proposed project

Conclusion:

- Ground water extraction due this proposed project is only 3.3 KLD per day of ground water.
 Which is negligible when compared with the draft due to irrigation or other domestic use of the buffer zone.
- The study area mainly comprises of colour granite constitutes 80 % of the total lease area.
 The average annual rainfall is recorded in the year 2023 is 985 mm.
- Ground water in and around the study area occurs under semi confined and confined conditions. The movement of ground water is mainly controlled by secondary fracture of intermediate to deeper level.
- Total gross dynamic reserves calculated from rooftop area, paved area and green belt area is
 = 891Cu.m/annum Rain water collected 200 sq.m x 0.985 m x 0.85 is =167 Cu.m/annum of rainwater utilized drinking and domestic purpose.
- This mining activity extraction of groundwater 891 Cu.m/annum from the subsurface its is fully utilized for drinking and domestic purposes.
- Three numbers of recharge pit recommended capacity is (640 Cu.m/annum x 3=1920 Cu.m/annum 167 Cu.m/annum used for drinking and domestic purpose) = 1625 Cu.m/annum is recommended for recharge.
- This is newly proposed colour granite quarry there is no existing pit in this area. The total recharge through this project is 1625 Cu.m/annum 891 Cu.m/annum (Extracted from ground)
 = 734 Cu.m/annum excess of rainfall quantity recommended recharge pits in 2Km radius of this project area.
- Moreover, project area has implemented above said methods rainwater-harvesting measures, to mitigate any negative impact if any.



Geo Technical Mining Solutions

1/213B, Natesan Complex, Dharmapuri Salem Main Road, Oddapatti, Collectorate post office, Dharmapuri, Tamil Nadu-636705

The organization is accredited as **Category-A** under the QCI-NABET Scheme for Accreditation of EIA Consultant Organization, Version 3: for preparing EIA-EMP reports in the following Sectors –

S. No	Sector Description	Sector	Sector (as per)	
	Jettor Description	NABET	MoEFCC	Cat.
1	Mining of minerals including opencast/ underground mining	1	1 (a) (i)	B

Note: Names of approved EIA Coordinators and Functional Area Experts are mentioned in SAAC minutes dated September 13, 2022 posted on QCI-NABET website.

The Accreditation shall remain in force subject to continued compliance to the terms and conditions mentioned in QCI-NABET's letter of accreditation bearing no. QCI/NABET/ENV/ACO/23/2641 dated January 19, 2023. The accreditation needs to be renewed before the expiry date by Geo Technical Mining Solutions following due process of assessment.

0

0

0

۲

0

6

Sr. Director, NABET Dated: January 19, 2023 Certificate No. NABET/EIA/2124/SA 0184

Valid up to Dec 31, 2023 -19-

For the updated List of Accredited EIA Consultant Organizations with approved Sectors please refer to QCI-NABET website